**ID Number: 0809-0003** 

# **BASICS DATA**

ID Number	: <b>0809-</b>	0003	Year	Built: 1893	Da	ta Source:	Permit		
Number	Extended	Street			Qua	d Type of Addre	ess		
715		4th Street			NE	Current			
Name(s)				Туре	of Name	e			
Single Dw	elling, 715	4th Street, N.	.E.	Com	mon				
TaxCode1	TaxCode2	2 TaxCode3	Туре	Exp	lain				
0809/0003			Square/	Lot Cur	rent				
STATUS/		E/USE DATA							
	Type: Build		1	S	tatus Cur	rrent: Extant			
Desig. Stat	tus: Histo	oric		Q	uality:				
Purpose:	Resi	dential		C	ondition:	Good			
Function/U	se		Start	Source	Stop	o So	urce	Explain	
Residentia	al (Single-F	amily)	1893	Permit				Historic/Current	
CONSTR		ΑΤΑ							
Constructio	on Event	S	tart	Source	Stop	Source		Cost Source	
Orig Cons	truction	18	893	Permit				1500 Permit	
Constructio	on Event		Associa	tion		Associ	ated Na	me	
McIntosh,	J.N.		Builder			McInto	sh, J.N	•	
Orig Cons	truction		Owner			Brahle	r, Annie	<b>;</b>	
Constructio	on Notes:								
Construct	ed with 717	4th Street, N	I.E. from	the same per	mit (#03	15).			

## **PEOPLE/EVENTS DATA**

Racial Segregation Status:

# SETTING/SHAPE/SIZE DATA

Surroundings:	Urban	Cross Reference Notes:	
Streetscape:	Intact		
Relate to Othr Bldgs:			
Relate to Street:	Face on Setback Line		
Massing:	Vertical Box/rectang bay		
Footprint:	L-Shaped		
Number Stories:	2		
Bays Wide:	2		
Height:		Outbuilding Type	Contributing Status
Width:	15		
Depth/Length:	30		
SqFt:			
Volume:			
Lot Width			
Lot Depth/Length:		Outbuilding Notes:	
Lot SqFt:			
Acreage:			
Has Driveway:	]		

## STYLE/EXTERIOR DATA

#### **Queen Anne**

#### Exterior & Architectural Notes:

January 2010: Constructed in 1893, this two-story, two-bay Queen Anne-style single-family dwelling was one of two constructed by J. N. McIntosh from the same permit (#0315). Set on a solid brick foundation, this masonry structure has a stretcher-bond brick veneer. Capped by a shed roof, this dwelling features a molded metal cornice supported by a corbeled brick table. The façade (west elevation) features a two-story projecting bay. Fenestration of the façade consists of 1/1, double-hung, vinyl-sash windows with concrete sills and soldier-brick segmental arches. The main entry is located in the south bay of the first story and holds a single-leaf, paneled metal door with lights sheltered by a metal awning. The south (side) elevation has no fenestration. The east (rear) elevation has a two-story, two-bay ell. This brick structure has a parged east elevation. A shed roof caps the ell. An exterior-side parged brick chimney extends from the north (side) elevation. Fenestration consists of 1/1, double-hung, vinyl-sash windows and a single-leaf, paneled metal door.

#### Site Notes:

January 2010: This single-family dwelling is located east of 4th Street, N.E. and has a set back from the brick sidewalk of approximately fifteen feet. The north (side) elevation is attached to 717 4th Street, N.E. The front yard has been covered with concrete and is enclosed by a milled point fence. Brick steps lead to the main entry. The backyard is enclosed by a chain-link security fence.

## NOTABLE FEATURES DATA

Component

Feature

## **EXTERIOR MATERIALS DATA**

Roof Component	Material	Color	Treatment	Source
Sloped	Not Visible		Not Visible	
Wall Component	Material	Color	Treatment	Source
Facade	Brick		Stretcher Bond	
Structure Component	Material	Feature		Source
Foundation	Brick			
Walls	Brick			
Materials Notes:				

### WINDOW/DOOR/INTERIOR DATA

Window Location	Aperture Shape	Туре	Lights	Material	
Facade	Rectangular	Dbl-Hung	1/1	Vinyl	
Door Location	Aperture Shape	Туре	Pamels	Material	
Main Door	Rectangular	Single	Paneled	Metal/Glas	
Notable Interior Plan	n(s)		Notable Interior Feature(s)		

Interior Notes:

## PLAN/SURVEY/DESIGNATION DATA

Neighborhood: Subdivision: Ward/ANC:	Capitol Hill	Historic District(s)
Zoning: Contributing:		Designation Event(s)
Survey(s)		Level(s) of Investigation

Tuesday, June 25, 2013

## **PHOTOS - DIGITIZED**

Caption:

Path:

File:

Date::

Code::



Caption:



Path:	C:\Users\CHRS\Documents\CHRS
	Databases\F&G Street - 2 to 11th
	St\Database\Pictures\Square 0809\
File:	715_4th_Street_NE_facade_looking_NE.JPG

C:\Users\CHRS\Documents\CHRS Databases\F&G Street - 2 to 11th St\Database\Pictures\Square 0809\

Photog:

715\_4th\_Street\_NE\_facade\_looking\_E.JPG

R:

Fr:

Date::	Photog:		
Code::		R:	Fr:

Caption:



 Path:
 C:\Users\CHRS\Documents\CHRS Databases\F&G Street - 2 to 11th St\Database\Pictures\Square 0809\

 File:
 715\_4th\_Street\_NE\_side\_looking\_NE.JPG

 Date::
 Photog:

 Code::
 R:
 Fr:

# PHOTOS - B/W OR NON-DIGITIZED

Photo Code	Roll	Frame(s)	Date	Photographer	Caption	
MISCELLANEOU	S NOTES	DATA				
Notes:						

· · · · · · · · · · · · · · · · · · ·					
PERMIT DATA					
Permit Issue Date	Number Ty	/pe	Remarks		
08/22/1893	0315 B	uild			
Permit Notes:					

## **BIBLIOGRAPHIC DATA**

Short Citation	Туре	Date	Remarks	
D'hl's sussible Neters				
Bibliographic Notes:				
SIGNIFICANCE DATA				
Study Unit				

Date	Individual	Action
2/24/2010	Dayton (MSD), Maria	Record Updated
2/24/2010	Dayton (MSD), Maria	Record Created

# **ID Number: 0809-0814**

## **BASICS DATA**

ID Number:	0809-	0814	Year	Built: 1893	B Da	ta Source:	Permit		
Number E	xtended	Street			Qua	d Type of Ad	dress		
717		4th Street			NE	Current			
Name(s)				Ту	pe of Name	9			
Single Dwel	lling, 717 4	4th Street, N	N.E.	Co	ommon				
TaxCode1	TaxCode2	TaxCode	3 Туре	E	xplain				
0809/0814			Square	e/Lot C	urrent				
CTATUO/D									
STATUS/P Resource Ty			A		Status Cu	rrent: Extant			
Desig. Statu	•	•			Quality:				
Purpose:	Resid	dential			Condition:	Good			
Function/Use	e		Start	Source	s Stop	•	Source	Explain	
Residential	(Single-Fa	amily)	1893	Permit	:			Historic/Current	
CONSTRU	CTION D	ΔΤΔ							
Construction			Start	Source	Stop	Sourc	е	Cost Source	
Orig Constr	uction		1893	Permit	, î			1500 Permit	
Construction	Event		Associa	ation		Associated Name			
Orig Constr	uction		Builde	r		McIr	ntosh, J.N	۱.	
Orig Constr	uction		Owner			Brah	nler, Anni	e	
Construction	Notes:								
Constructed	d with 715	4th Street,	N.E. from	the same p	ermit (#03	15).			

## **PEOPLE/EVENTS DATA**

Racial Segregation Status:

Surroundings:	Urban	Cross Reference I	Notes:
Streetscape:	Intact		
Relate to Othr Bldgs	Attached		
Relate to Street:	Face on Setback Line		
Massing:	Vertical Box/rectang bay		
Footprint:	L-Shaped		
Number Stories:	2		
Bays Wide:	2	<u> </u>	
Height:		Outbuilding Type	Contributing Status
Width:	15		
Depth/Length:	30		
SqFt:			
Volume:			
Lot Width			
Lot Depth/Length:		Outbuilding Notes:	
Lot SqFt:			
Acreage:			
Has Driveway:			

Architectural Style(s)

#### **Queen Anne**

Exterior & Architectural Notes:

January 2010: Constructed in 1893, this two-story, two-bay Queen Anne-style single-family dwelling was one of two constructed by J. N. McIntosh from the same permit (#0315). Set on a solid brick foundation, this masonry structure has a stretcher-bond brick veneer. Capped by a shed roof, this dwelling features a molded metal cornice supported by a corbeled brick table. The façade (west elevation) features a two-story projecting bay. Fenestration of the façade consists of 1/1, double-hung, vinyl-sash windows with concrete sills. Some of the openings have soldier-brick segmental arches and one has a rowlock brick flat arch. The main entry, located in the south bay of the first story, contains a single-leaf, paneled metal door and a single-light transom. The east (rear) elevation has a two-story, two-bay ell. This brick structure has a parged east elevation. A shed roof caps the ell. An exterior-side parged brick chimney extends from the north (side) elevation. Fenestration consists of 1/1, double-hung, vinyl-sash windows and a single-leaf, paneled metal door.

#### Site Notes:

January 2010: This single-family dwelling is located east of 4th Street, N.E. and has a set back from the brick sidewalk of approximately fifteen feet. The north (side) elevation is attached to 719 4th Street, N.E. and the south (side) elevation to 715 4th Street, N.E. The front yard has been covered with concrete and brick and enclosed by a milled point fence. Concrete steps lead to the main entry. The backyard is partially enclosed by a chain-link security fence and a wood fence.

## **NOTABLE FEATURES DATA**

Feature

# EXTERIOR MATERIALS DATA

Roof Component	Material	Color	Treatment	Source	
Sloped	Not Visible		Not Visible		
Wall Component	Material	Color	Treatment	Source	
Facade	Brick		Stretcher Bond		
Structure Component	Material	Feature		Source	
Foundation	Brick				
Walls	Brick				
Materials Notes:					

# WINDOW/DOOR/INTERIOR DATA

	Aperture Shape	Туре	Lights	Material
Facade	Rectangular	Dbl-Hung	1/1	Vinyl
Door Location	Aperture Shape	Туре	Pamels	Material
Main Door	Rectangular	Single	Paneled	Metal

Interior Notes:

# PLAN/SURVEY/DESIGNATION DATA

Neighborhood: Subdivision:	Capitol Hill	Historic District(s)
Ward/ANC:		
Zoning:		Designation Event(s)
Contributing:		

## Capitol Hill F & G Streets (2010)

Level(s) of Investigation

# Permit Research Reconnaissance Survey

# **PHOTOS - DIGITIZED**

Caption	:								
Path:	Databases	s\F&G Stre	uments\CHR et - 2 to 11th			1.8			
File:			s\Square 080 facade_looki						
Date::	717_401_3	Photog:		IIIg_NE.JFC					
Code::		Thotog.	R:	Fr:	東京				
Caption	:								
Path:	Databases	s\F&G Stre	uments\CHR et - 2 to 11th s\Square 080						
File:			facade_looki			1 Jon A			
Date::		Photog:	_	_					
Code::			R:	Fr:	AL ENDER				
DUOTO	) ) ) ) ) ) ) ) ) ) ) ) ) ) ) ) ) ) )								
				.) Г		Dhataar		Conting	
Photo C	ode	Roll	Frame(s	5) L	Date	Photogr	apner	Caption	 
MISCE	LLANEOU		DATA						 
Notes:									
PERMI	T DATA								
Permit I	ssue Date		Number Ty	pe		Remarks			
08/22/18	893		0315 Bi	uild					
Permit N	Notes:								
BIBLIC	GRAPHIC	DATA							
Short Ci	itation			Туре		Date	Remarks		
Bibliogra	aphic Notes:								
SIGNIF		ΑΤΑ							

Study Unit		_	
Code	Criteria		

Date	Individual	Action
2/24/2010	Dayton (MSD), Maria	Record Updated
2/24/2010	Dayton (MSD), Maria	Record Created

# **ID Number: 0809-0017**

## **BASICS DATA**

ID Numbe	er: 080	9-0017	Year	Built: 1877	Data	a Source:	Permit		
Number	Extended	Street			Quad	Type of Addr	ess		
719		4th Stree	et		NE	Current			
Name(s)				Туре	of Name				
Rowhous	se, 719 4th	Street, N.E.	•	Com	mon				
TaxCode	1 TaxCod	e2 TaxCod	е3 Туре	Exp	lain				
0809/001	7		Square/	/Lot Cur	rent				
	S/PURPO	SE/USE DA	TA	S	tatus Curre	ent: <b>Extant</b>			
Desig. St		storic			uality:				
Purpose:	Ro	whouse		С	ondition:	Good			
Function/	Use		Start	Source	Stop	S	ource	Explain	
Resident	tial (Single	-Family)	1877	Permit				Historic/Current	
CONST	RUCTION	DATA							
Construct	tion Event		Start	Source	Stop	Source		Cost Source	

Construction Event	Start	Source	Stop	Source	Cost Source	
Orig Construction	1877	Permit			1000 Permit	
Construction Event	Asso	ciation		Associated	Name	
Orig Construction	Builder			Thompson, Archie		
Orig Construction	Owner			Thompson, Archie		
Construction Notes:						
One of eight rowhouses o	onstructed fro	m the same pe	ermit (#0346	).		

## **PEOPLE/EVENTS DATA**

Racial Segregation Status:

Surroundings:	Urban	Cross	Reference Notes:	
Streetscape:	Intact			
Relate to Othr Bldgs	: Row (1 of 8)			
Relate to Street:	Face on Setback Line			
Massing:	Row Building/Flat Front			
Footprint:	Rectangular			
Number Stories:	2			
Bays Wide:	2			
Height:		Outbuilding Ty	/pe	Contributing Status
Width:	14			
Depth/Length:	30			
SqFt:				
Volume:				
Lot Width				
Lot Depth/Length:		Outbuilding N	otes:	
Lot SqFt:				
Acreage:				
Has Driveway:				

## **STYLE/EXTERIOR DATA**

Architectural Style(s)

Italianate (Vernacular)

Exterior & Architectural Notes:

January 2010: Constructed in 1877 by Archie Thompson, this two-story, two-bay vernacular single-family dwelling was influenced by the Italianate-style and is one of eight rowhouses constructed from the same permit (#0346). Inspired by the Italianate style, this dwelling has a rectangular form with a rear ell. The masonry structure has a stretcher-bond brick veneer and is set on a solid brick foundation. A sloping roof caps the dwelling and includes an exterior-side brick chimney located on the north (side) elevation of the rear ell. A molded cornice projects from the façade (west elevation) and includes scrolled modillions set between molded brackets placed on a wide plain frieze. The southern bay of the first story holds a single-leaf, paneled metal door with lights set in a narrow, square-edge wood surround. Window openings hold 1/1, double-hung, vinyl-sash windows with rowlock brick sills and inoperable louvered shutters.

Site Notes:

January 2010: This single-family dwelling is located on the east side of 4th Street, N.E. and is set back approximately fifteen feet from the sidewalk. The south (side) elevation of the dwelling is attached to 717 4th Street, N.E. while the north (side) elevation is attached to 721 4th Street, N.E. The level front yard is enclosed by a hairpin and picket fence and includes a brick walkway extending from the sidewalk to the main entry. The rear of the property extends to an alley. The backyard is enclosed by a wood fence.

## **NOTABLE FEATURES DATA**

Component

Feature

## **EXTERIOR MATERIALS DATA**

Roof Component	Material	Color	Treatment	Source
Sloped	Not Visible		Not Visible	
Wall Component	Material	Color	Treatment	Source
Facade	Brick		Stretcher Bond	
Structure Component	Material	Feature		Source
Foundation	Brick			
Walls	Brick			
Materials Notes:				

### WINDOW/DOOR/INTERIOR DATA

Dbl-Hung	1/1	Vinyl
Туре	Pamels	Material
Single	Paneled	Metal/Glas
	Single	,,

Interior Notes:

## PLAN/SURVEY/DESIGNATION DATA

Neighborhood: Subdivision:	Capitol Hill	Historic District(s)
Ward/ANC:		
Zoning:		Designation Event(s)
Contributing:		

## Capitol Hill F & G Streets (2010)

Level(s) of Investigation

Permit Research Reconnaissance Survey

# **PHOTOS - DIGITIZED**

Caption:							
Path:	C:\Users\CHRS\D Databases\F&G S St\Database\Pictu						
File:	719_4th_Street_N	IE_facade_looking_E	E.JPG				
Date:: Code::	Phote		Fr:				
Caption:	,		· · ·	Ŧ			
Path: File: Date:: Code::	C:\Users\CHRS\D Databases\F&G S St\Database\Pictu	street - 2 to 11th ures\Square 0809\ IE_facade_looking_§ og:					
Caption:		κ.					
Path: File: Date:: Code::		street - 2 to 11th ures\Square 0809\ IE_rear_looking_W.J og:	IPG Fr:				
рнотс	DS - B/W OR NO	N-DIGITIZED					
Photo C	ode Roll	Frame(s)	Date	Photographer	Caption		
MISCE	LLANEOUS NOT						
	LLANEOUS NOT	ES DATA					
Notes:							
PERMI	T DATA						
Permit Is	ssue Date	Number Type		Remarks			
05/14/18	377	0346 Build					
Permit N	lotes:					1	

# **BIBLIOGRAPHIC DATA**

Short Citation	Туре	Date	Remarks	
Bibliographic Notes:				
SIGNIFICANCE DATA				
SIGNIFICANCE DATA Study Unit				

Date	Individual	Action
2/24/2010	Dayton (MSD), Maria	Record Updated
2/24/2010	Dayton (MSD), Maria	Record Created

# **ID Number: 0809-0018**

## **BASICS DATA**

ID Number:	0809-0	018	Year Built:	1877	Dat	ta Source:	Permit
Number Ex	xtended	Street		(	Quad	dType of Ad	dress
721		4th Street		I	NE	Current	
Name(s)				Type of N	ame	1	
Rowhouse,	721 4th St	reet, N.E.		Common			
TaxCode1	TaxCode2	TaxCode3	Туре	Explain			
0809/0018			Square/Lot	Current			
STATUS/P	URPOSE/	USE DATA					

Resource Type: Desig. Status:	Building Historic			atus Currer ality:	nt: Extant	
Purpose:	Rowhouse			ndition:	Good	
Function/Use		Start	Source	Stop	Source	Explain
<b>Residential (Sin</b>	gle-Family)	1877	Permit			Historic/Current

## **CONSTRUCTION DATA**

Construction Event	Start	Source	Stop	Source	Cost Source	
Orig Construction	1877	Permit			1000 Permit	
Construction Event	Asso	ciation		Associated	Name	
Orig Construction	Build	er		Thompson	, Archie	
Orig Construction	Owne	er	Thompson, Archie		, Archie	
Construction Notes:						
One of eight rowhouses constructed from the same permit (#0346).						

## **PEOPLE/EVENTS DATA**

Racial Segregation Status:

Surroundings:	Urban	Cross Reference I	Notes:
Streetscape:	Intact		
Relate to Othr Bldgs	C Row (1 of 8)		
Relate to Street:	Face on Setback Line		
Massing:	Row Building/Flat Front		
Footprint:	L-Shaped		
Number Stories:	2		
Bays Wide:	2	L	
Height:		Outbuilding Type	Contributing Status
Width:	14		
Depth/Length:	30		
SqFt:			
Volume:			
Lot Width			
Lot Depth/Length:		Outbuilding Notes:	
Lot SqFt:			
Acreage:			
Has Driveway:			

Architectural Style(s)

#### Italianate (Vernacular)

#### Exterior & Architectural Notes:

January 2010: Constructed in 1877 by Archie Thompson, this two-story, two-bay vernacular single-family dwelling is one of eight rowhouses constructed from the same permit (#0346). Inspired by the Italianate style, this dwelling has a rectangular form with a one-story rear ell. The masonry structure has a stretcher-bond brick veneer and is set on a solid brick foundation. A sloping roof caps the dwelling and includes an interior-side brick chimney on the north (side) elevation. A molded cornice projects from the façade (west elevation) and includes scrolled modillions set between molded brackets placed on a wide plain frieze. The southern bay of the first story holds a single-leaf, paneled wood door set in a narrow, square-edge wood surround. Window openings hold 1/1, double-hung, vinyl-sash windows with concrete sills and soldier-brick segmental arches. The rear of the main block has similar window fenestration. The one-story rear ell is constructed of brick and capped by a shed roof. An interior-brick chimney is located on the north (side) elevation of the ell. The stack is attached to the rear ell of 723 4th Street, N.E. Fenestration consists of 1/1, double-hung, vinyl-sash windows with soldier-brick segmental arches.

#### Site Notes:

January 2010: This single-family dwelling is located on the east side of 4th Street, N.E. and is set back approximately fifteen feet from the sidewalk. The south (side) elevation of the dwelling is attached to 719 4th Street, N.E. while the north (side) elevation is attached to 729 4th Street, N.E. The grassy, level front yard is enclosed by a chain-link fence and includes a brick walkway extending from the sidewalk to the main entry. The rear of the property extends to an alley. The backyard is enclosed by a wood fence and includes a mature tree.

## **NOTABLE FEATURES DATA**

Component

Feature

## EXTERIOR MATERIALS DATA

Roof Component	Material	Color	Treatment	Source	
Sloped	Not Visible		Not Visible		
Wall Component	Material	Color	Treatment	Source	
Facade	Brick		Stretcher Bond		
Structure Component	Material	Feature		Source	
Foundation	Brick				
Walls	Brick				
Materials Notes:					

### WINDOW/DOOR/INTERIOR DATA

Window Location	Aperture Shape	Туре	Lights	Material	
Facade	Rectangular	Dbl-Hung	1/1	Vinyl	
Door Location	Aperture Shape	Туре	Pamels	Material	
Main Door	Rectangular	Single	Paneled	Wood	
Notable Interior Plar	n(s)	1	Notable Interior Feature(s)		

Interior Notes:

## PLAN/SURVEY/DESIGNATION DATA

Neighborhood:	Capitol Hill
Subdivision:	
Ward/ANC:	
Zoning:	
• · · ·	

Historic District(s)

Designation Event(s)

Tuesday, June 25, 2013

Survey(s)

Capitol Hill F & G Streets (2010)

## **PHOTOS - DIGITIZED**

Caption	:					AND	
Path: File: Date:: Code::	Databases\ St\Database	HRS\Docum F&G Street e\Pictures\S reet_NE_fac Photog:	2 to 11th	_ <b>NE.JP</b> ( Fr:	L		
Caption	:						
Path:	Databases\ St\Databas	HRS\Docum F&G Street - e\Pictures\S	2 to 11th quare 0809\				
File:	721_4th_St		ade_looking	_SE.JP	G		
Date:: Code::		Photog:	R:	Fr:		and the state of the	
Caption Path:	C:\Users\C	HRS\Docum					
		F&G Street - e\Pictures\S					
File:	721_4th_St	reet_NE_rea	r_looking_W	I.JPG		L'AND	
Date::		Photog:	D.	<b>F</b>			
Code::			R:	Fr:			
рното	DS - B/W OI	r Non-Dig	ITIZED				
Photo C	ode	Roll	Frame(s)		Date	Photographer	Caption
MISCE			٨٣٨				
Notes:							
PERMI	T DATA						

Level(s) of Investigation

-

Permit Research **Reconnaissance Survey** 



Permit Note	es:				
BIBLIOG	RAPHIC DATA				
Short Citati	on	Туре	Date	Remarks	
Bibliograph	ic Notes:				
SIGNIFIC	ANCE DATA				
Study Unit					
Code	Criteria				

Date	Individual	Action
2/24/2010	Dayton (MSD), Maria	Record Updated
2/24/2010	Dayton (MSD), Maria	Record Created

# **ID Number: 0809-0019**

## **BASICS DATA**

ID Number:	0809-	0019	Yea	r Built: 18	877 Da	ata Source:	Permit	
Number E	xtended	Street			Qua	d Type of Ad	dress	
723		4th Street			NE	Current		
Name(s)					Type of Nam	е		
Rowhouse,	723 4th S	treet, N.E.		(	Common			
TaxCode1	TaxCode2	TaxCode	3 Туре		Explain			
0809/0019			Squar	e/Lot	Current			
STATUS/P	URPOSE	USE DAT	A					
Resource Ty	pe: Build	ding			Status Cu	rrent: Extant		
Desig. Status	s: Histo	oric			Quality:			
Purpose:	Row	house			Condition	Good		
Function/Use	e		Start	Sour	rce Stop	<b>b</b>	Source	Explain
Residential	(Single-Fa	amily)	1877	Perr	nit			Historic/Current
CONSTRU	CTION D	ΑΤΑ						
Construction	Event		Start	Source	Stop	Source	е	Cost Source
Rear Additio	on		c. 1990	Site Visit/Ma	ар			
Orig Constr	uction		1877	Permit				1000 Permit
Construction	Event		Associ	ation		Asso	ciated Na	ime
Orig Constr	uction		Builde	r		Tho	mpson, A	rchie
Orig Constr	uction		Owner			Tho	mpson, A	rchie
Construction	Notes:							

One of eight rowhouses constructed from the same permit (#0346).

## **PEOPLE/EVENTS DATA**

Racial Segregation Status:

Surroundings:	Urban	Cross	Reference Notes:	
Streetscape:	Intact			
Relate to Othr Bldgs	: Row (1 of 8)			
Relate to Street:	Face on Setback Line			
Massing:	Row Building/Flat Front			
Footprint:	Rectangular			
Number Stories:	2			
Bays Wide:	2			
Height:		Outbuilding Typ	be	Contributing Status
Width:	14			
Depth/Length:	30			
SqFt:				
Volume:				
Lot Width				
Lot Depth/Length:		Outbuilding Not	tes:	
Lot SqFt:				
Acreage:				
Has Driveway:				

## STYLE/EXTERIOR DATA

### Architectural Style(s)

Italianate (Vernacular)

#### Exterior & Architectural Notes:

January 2010: Constructed in 1877 by Archie Thompson, this two-story, two-bay vernacular single-family dwelling is one of eight rowhouses constructed from the same permit (#0346). Inspired by the Italianate style, this dwelling has a rectangular form with a two-story rear addition. The masonry structure has a stretcher-bond brick veneer and is set on a solid brick foundation. A sloping roof caps the dwelling. A molded cornice projects from the façade (west elevation) and includes scrolled modillions set between molded brackets placed on a wide plain frieze. The southern bay of the first story holds a single-leaf, paneled door with fanlight and single-light transom. The door opening is composed of a wide plain surround and molded door hood with modillions and molded brackets. Window openings hold 6/6, double-hung, wood-sash windows with wood sills and soldier-brick segmental arches.

The rear of the building has a two-story addition which replaced, or encapsulated, the original one-story rear ell. This addition, based on its form and materials, appears to have been constructed c. 1990. The addition has a brick veneer and a shed roof with plain frieze. Fenestration consists of single and triple window openings with 1/1, double-hung, vinyl-sash windows with false muntins.

### Site Notes:

January 2010: This single-family dwelling is located on the east side of 4th Street, N.E. and is set back approximately fifteen feet from the sidewalk. The south (side) elevation of the dwelling is attached to 721 4th Street, N.E. while the north (side) elevation is attached to 725 4th Street, N.E. The level front yard is enclosed by a milled point fence and has been hardscaped with brick. Landscaping includes immature trees, shrubs, and foundation plantings. An angled step of brick provides access to the main entry. A wood fence encloses the western half of the backyard. The eastern half has a gravel parking bay.

## **NOTABLE FEATURES DATA**

Component

Feature

## **EXTERIOR MATERIALS DATA**

Roof Component	Material	Color	Treatment	Source
Sloped	Not Visible		Not Visible	
Wall Component	Material	Color	Treatment	Source
Facade	Brick		Stretcher Bond	
Structure Component	Material	Feature		Source
Foundation	Brick			
Walls	Brick			

# WINDOW/DOOR/INTERIOR DATA

Window Location	Aperture Shape	Туре	Lights	Material
Facade	Rectangular	Dbl-Hung	6/6	Wood
Door Location	Aperture Shape	Туре	Pamels	Material
Main Door	Rectangular	Single	Paneled	Unknown w/Lights
Notable Interior Plan(s)			Notable Interior Feature(s)	

Interior Notes:

# PLAN/SURVEY/DESIGNATION DATA

Neighborhood: Subdivision: Ward/ANC:	Capitol Hill	Historic District(s)	
Zoning: Contributing:		Designation Event(s)	
Survey(s)		Level(s) of Investigation	
Capitol Hill F & G	Streets (2010)	Permit Research Reconnaissance Survey	

# **PHOTOS - DIGITIZED**

Caption:

Path:	C:\Users\CHRS\Documents\CHRS Databases\F&G Street - 2 to 11th St\Database\Pictures\Square 0809\				
File:	723_4th_Street_NE_facade_looking_E.JPG				
Date::	Photog:				
Code::	R: Fr:				



Caption:

Path:	C:\Users\CHRS\Documents\CHRS Databases\F&G Street - 2 to 11th St\Database\Pictures\Square 0809\				
File:	723_4th_Street_NE_fac	ade_lookir	ng_SE.JPG		
Date::	Photog:				
Code::		R:	Fr:		



A	A
R	
E	70

Path:	C:\Users\CHRS\Documents\CHRS Databases\F&G Street - 2 to 11th St\Database\Pictures\Square 0809\				
File:	723_4th_Street_NE_rear_	looking	_NW.JPG		
Date::	Photog:				
Code::		R:	Fr:		

Caption:



Path:	C:\Users\CHRS\Documents\CHRS Databases\F&G Street - 2 to 11th St\Database\Pictures\Square 0809\					
File:	723_4th_Street_NE_rea	ar_looking_	W.JPG			
Date::	Photog:					
Code::		R:	Fr:			

# 

PHOTOS - B/W	OR NON-L	DIGITIZEI	)					
Photo Code	Roll	Fram	ne(s)	Date	Photograp	oher	Caption	
MISCELLANEO	US NOTES	5 DATA						
Notes:								
PERMIT DATA								
Permit Issue Date		Number	Туре		Remarks			
05/14/1877		0346	Build					_
Permit Notes:								1
BIBLIOGRAPHI	C DATA							
Short Citation				Туре	Date	Remarks		

Bibliographic Notes:

# SIGNIFICANCE DATA

Study Unit

Code Criteria

Date	Individual	Action	
2/24/2010	Dayton (MSD), Maria	Record Updated	
2/24/2010	Dayton (MSD), Maria	Record Created	

# **ID Number: 0809-0020**

## **BASICS DATA**

ID Numbe	er: 0809	-0020	Year Built:	1877	Data Source:	Permit
Number	Extended	Street			Quad Type of Add	dress
725		4th Street			NE Current	
Name(s)				Type of I	Name	
Rowhous	se, 725 4th S	Street, N.E.		Commo	n	
TaxCode1	1 TaxCode	2 TaxCode3	Туре	Explain		
0809/0020	0		Square/Lot	Current	t	
OTATUO						
51A105	PURPUSI	E/USE DATA	L			
-				<u> </u>	• • <b>-</b> • •	

Resource Type:	Building		Sta	atus Currer	nt: Extant	
Desig. Status:	Historic		Qu	ality:		
Purpose:	Rowhouse		Co	ndition:	Good	
Function/Use		Start	Source	Stop	Source	Explain
Residential (Sir	ngle-Family)	1877	Permit			Historic/Current

## **CONSTRUCTION DATA**

Construction Event	Start	Source	Stop	Source	Cost Source	
Orig Construction	1877	Permit			1000 Permit	
Construction Event	Asso	ciation		Associated	Name	
Orig Construction	Build	er		Thompson	, Archie	
Orig Construction	Owne	er		Thompson	, Archie	
Construction Notes:						
One of eight rowhouses c	onstructed fro	m the same pe	ermit (#0346	).		

## **PEOPLE/EVENTS DATA**

Racial Segregation Status:

Surroundings:	Urban	Cross Reference	Notes:
Streetscape:	Intact		
Relate to Othr Bldgs	Row (1 of 8)		
Relate to Street:	Face on Setback Line		
Massing:	Row Building/Flat Front		
Footprint:	Rectangular		
Number Stories:	2		
Bays Wide:	2	<u>.</u>	
Height:		Outbuilding Type	Contributing Status
Width:	14		
Depth/Length:	30		
SqFt:			
Volume:			
Lot Width			
Lot Depth/Length:		Outbuilding Notes:	
Lot SqFt:			
Acreage:			
Has Driveway:	]		

Architectural Style(s)

#### Italianate (Vernacular)

#### Exterior & Architectural Notes:

January 2010: Constructed in 1877 by Archie Thompson, this two-story, two-bay vernacular single-family dwelling is one of eight rowhouses constructed from the same permit (#0346). Inspired by the Italianate style, this dwelling has a rectangular form with a one-story rear ell. The masonry structure has a stretcher-bond brick veneer and is set on a solid brick foundation. A sloping roof caps the dwelling. A molded cornice projects from the façade (west elevation) and includes scrolled modillions set between molded brackets placed on a wide plain frieze. The southern bay of the first story holds a single-leaf, paneled wood door with single-light transom. Dominating the façade, the door opening is composed of a wide plain surround and molded hood set with modillions and molded brackets. Window openings hold 2/2, double-hung, wood-sash windows with concrete sills and soldier-brick segmental arches. The rear of the main block has similar window fenestration and a single-leaf door opening. Constructed of brick, the one-story rear ell is capped by a shed roof. Fenestration consists of a 6/6, double-hung, wood-sash window with wood sill located on the east (rear) elevation.

#### Site Notes:

January 2010: This single-family dwelling is located on the east side of 4th Street, N.E. and is set back approximately fifteen feet from the sidewalk. The south (side) elevation of the dwelling is attached to 723 4th Street, N.E. while the north (side) elevation is attached to 723 4th Street, N.E. while the north (side) elevation is attached to 727 4th Street, N.E. The level front yard is enclosed by a milled point fence and includes a brick patio and mature shrubs. A brick walkway extends from the brick sidewalk to the main entry. The backyard is enclosed by a wood fence and includes mature trees.

## **NOTABLE FEATURES DATA**

Component

Feature

## **EXTERIOR MATERIALS DATA**

Roof Component	Material	Color	Treatment	Source	
Sloped	Not Visible		Not Visible		
Wall Component	Material	Color	Treatment	Source	
Facade	Brick		Stretcher Bond		
Structure Component	Material	Feature		Source	
Foundation	Brick				
Walls	Brick				
Materials Notes:					

### WINDOW/DOOR/INTERIOR DATA

Window Location	Aperture Shape	Туре	Lights	Material	
Facade	Rectangular	Dbl-Hung	2/2	Wood	
Door Location	Aperture Shape	Туре	Pamels	Material	
Main Door	Rectangular	Single	Paneled	Wood	
Notable Interior Plar	n(s)	1	Notable Interior Feature(s)		

Interior Notes:

## PLAN/SURVEY/DESIGNATION DATA

Neighborhood:	Capitol Hill
Subdivision:	
Ward/ANC:	
Zoning:	
• · · ·	

Historic District(s)

Designation Event(s)

Tuesday, June 25, 2013

Survey(s)

Capitol Hill F & G Streets (2010)

Level(s) of Investigation

Permit Research Reconnaissance Survey

# **PHOTOS - DIGITIZED**

Caption	:			<u>,</u>	
Path: File: Date:: Code::	Databases\F&G St\Database\Pict	ures\Square 0809\ NE_facade_looking_	_ <b>NE.JPG</b> Fr:		
Caption	:				
Path:	Databases\F&G St\Database\Pict	ures\Square 0809\			
File:		NE_facade_looking_	_SE.JPG		
Date:: Code::	Pho	tog: R:	Fr:		
Caption Path: File: Date:: Code::	C:\Users\CHRS\I Databases\F&G St\Database\Pict	Documents\CHRS Street - 2 to 11th cures\Square 0809\ NE_rear_looking_W tog: R:	<b>.JPG</b> Fr:		
РНОТ	DS - B/W OR NO	N-DIGITIZED			
Photo C			Dat	e Photographer	Caption
MISCE	LLANEOUS NO	TES DATA			
Notes:					]
	IT DATA				
Permit I	ssue Date	Number Type		Remarks	

0346 Build

05/14/1877

Permit Note	es:				
BIBLIOG	RAPHIC DATA				
Short Citati	on	Туре	Date	Remarks	
Bibliograph	ic Notes:				
SIGNIFIC	ANCE DATA				
Study Unit					
Code	Criteria				

Date	Individual	Action
2/24/2010	Dayton (MSD), Maria	Record Updated
2/24/2010	Dayton (MSD), Maria	Record Created

# **ID Number: 0809-0021**

## **BASICS DATA**

T27     4th Street     NE     Current       Name(s)     Type of Name       Rowhouse, 727 4th Street, N.E.     Common       TaxCode1     TaxCode2     TaxCode3       TaxCode1     TaxCode2     TaxCode3       Square/Lot     Current	ID Number: 0	0809-0021	Year Built:	<b>1877</b> Da	ata Source:	Permit
Name(s)     Type of Name       Rowhouse, 727 4th Street, N.E.     Common       TaxCode1     TaxCode2     TaxCode3     Type       B809/0021     Square/Lot     Current	Number Extende	ded Street		Qua	d Type of Add	dress
Rowhouse, 727 4th Street, N.E.     Common       TaxCode1     TaxCode2     TaxCode3     Type     Explain       0809/0021     Square/Lot     Current	727	4th Street		NE	Current	
TaxCode1       TaxCode2       TaxCode3       Type       Explain         0809/0021       Square/Lot       Current         STATUS/PURPOSE/USE DATA	Name(s)			Type of Name	Э	
0809/0021 Square/Lot Current STATUS/PURPOSE/USE DATA	Rowhouse, 727 4	4th Street, N.E.		Common		
STATUS/PURPOSE/USE DATA	TaxCode1 TaxCo	Code2 TaxCode3	Туре	Explain		
	0809/0021		Square/Lot	Current		
Resource Type: Building Status Current: Extant	STATUS/PURP	OSE/USE DATA				
	Resource Type:	Building		Status Cu	rrent: Extant	
Desig. Status: Historic Quality:	Desig. Status: I	Historic		Quality:		
Purpose: Rowhouse Condition: Good	Purpose:	Rowhouse		Condition:	Good	

Function/Use	Start	Source	Stop	Source	Explain
Residential (Single-Family)	1877	Permit			Historic/Current

## **CONSTRUCTION DATA**

Construction Event	Start	Source	Stop	Source	Cost Source	
Orig Construction	1877	Permit			1000 Permit	
Construction Event	Asso	ciation		Associated	Name	
Orig Construction	Build	er		Thompson	, Archie	
Orig Construction	Owne	er		Thompson	, Archie	
Construction Notes:						
One of eight rowhouses c	onstructed fro	m the same pe	ermit (#0346	).		

## **PEOPLE/EVENTS DATA**

Racial Segregation Status:

Surroundings:	Urban	Cross Reference Notes	:
Streetscape:	Intact		
Relate to Othr Bldgs:	Row (1 of 8)		
Relate to Street:	Face on Setback Line		
Massing:	Row Building/Flat Front		
Footprint:	L-Shaped		
Number Stories:	2		
Bays Wide:	2		
Height:		Outbuilding Type	Contributing Status
Width:	14	Stable	
Depth/Length:	30		
SqFt:			
Volume:			
Lot Width			
Lot Depth/Length:		Outbuilding Notes:	
Lot SqFt:		January 2010: Located east of	the dwelling, this one-story, one-
Acreage:		bay stable fronts the paved all	•
Has Driveway:		Fire Insurance Company Map,	nentation on the 1904 Sanborn a construction date of c. 1900 of brick, this stable has a shed

roof. The stable has been rehabilitated to function as a garage with the installation of a paneled, roll-up garage door on the east elevation. A one-story, one-bay shed has been built on the south (side) elevation. This shed is not associated with 727 4th Street, N.E.

### **STYLE/EXTERIOR DATA**

Architectural Style(s)

Italianate (Vernacular)

Exterior & Architectural Notes:

January 2010: Constructed in 1877 by Archie Thompson, this two-story, two-bay vernacular single-family dwelling is one of eight rowhouses constructed from the same permit (#0346). Inspired by the Italianate style, this dwelling has a rectangular form with a one-story rear ell. The masonry structure has a stretcher-bond brick veneer and is set on a solid brick foundation. A sloping roof caps the dwelling. A molded cornice projects from the façade (west elevation) and includes scrolled modillions set between molded brackets placed on a wide plain frieze. The southern bay of the first story holds a single-leaf, paneled wood door with single-light transom. Dominating the façade, the door opening is composed of a wide plain surround and molded hood set with modillions and molded brackets. Window openings hold 2/2, double-hung, wood-sash windows with concrete sills and soldier-brick segmental arches. The east (rear) elevation of the main block contains 1/1, double-hung, vinyl-sash windows with concrete sills and segmental arches.

The east (rear) elevation has a two-story rear ell. Originally a one-story rear ell, the second story was added by the 1928 Sanborn Fire Insurance Company Map. The ell has a brick veneer is capped by a shed roof. An interior-brick chimney with a parged cap is located in the northeast corner. Fenestration of the ell consists of 1/1, double-hung, vinyl-sash windows with concrete sills and soldier-brick segmental arches.

Site Notes:

January 2010: This single-family dwelling is located on the east side of 4th Street, N.E. and is set back approximately fifteen feet from the sidewalk. The south (side) elevation of the dwelling is attached to 725 4th Street, N.E. while the north (side) elevation is attached to 729 4th Street, N.E. The level front yard is enclosed by a milled point fence and includes mature shrubs. A brick walkway extends from the brick sidewalk to the main entry. The backyard includes a stable fronting the alley.

#### NOTABLE FEATURES DATA

Component

Feature

#### **EXTERIOR MATERIALS DATA**

Roof Component	Material	Color	Treatment	Source
Sloped	Not Visible		Not Visible	
Wall Component	Material	Color	Treatment	Source
Facade	Brick		Stretcher Bond	
Structure Component	Material	Feature		Source
Foundation	Brick			
Walls	Brick			
Materials Notes:				

## WINDOW/DOOR/INTERIOR DATA

Window Location	Aperture Shape	Туре	Lights	Material	
Facade	Rectangular	Dbl-Hung	2/2	Wood	
Door Location	Aperture Shape	Туре	Pamels	Material	
Main Door	Rectangular	Single	Paneled	Wood	
Notable Interior Plar	n(s)		Notable Interior Feature(s)		

## PLAN/SURVEY/DESIGNATION DATA

Neighborhood: **Capitol Hill** Subdivision: Ward/ANC: Zoning: Contributing:

Survey(s)

Capitol Hill F & G Streets (2010)

Historic District(s)

Designation Event(s)

Level(s) of Investigation

Permit Research Reconnaissance Survey

## **PHOTOS - DIGITIZED**

Caption:



Path:	C:\Users\CHRS\Documents\CHRS
	Databases\F&G Street - 2 to 11th
	St\Database\Pictures\Square 0809\
File:	727_4th_Street_NE_facade_looking_E.

Date::	Photog:		
Code::		R:	Fr:

Caption:



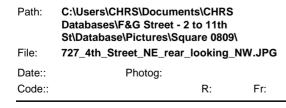
 Path:
 C:\Users\CHRS\Documents\CHRS Databases\F&G Street - 2 to 11th St\Database\Pictures\Square 0809\

 File:
 727\_4th\_Street\_NE\_facade\_looking\_SE.JPG

 Date::
 Photog:

 Code::
 R:
 Fr:

Caption:







Path:	C:\Users\CHRS\Docume Databases\F&G Street - St\Database\Pictures\Sc	2 to 11th	
File:	727_4th_Street_NE_ream	r_looking	_NW_2.JPG
Date::	Photog:		
Code::		R:	Fr:

C:\Users\CHRS\Documents\CHRS Databases\F&G Street - 2 to 11th St\Database\Pictures\Square 0809\

Photog:

727\_4th\_Street\_NE\_stable\_looking\_N.JPG

R:

R:

Fr:

Fr:

Туре

Caption:

Path:

File:

Date::

Code::

Caption:

Code::



Path:	C:\Users\CHRS\Documents\CHRS Databases\F&G Street - 2 to 11th St\Database\Pictures\Square 0809\
File:	727_4th_Street_NE_stable_looking_NW.JPG
Date::	Photog:



## PHOTOS - B/W OR NON-DIGITIZED

Photo Code	Roll	Frame(s)	Date	Photographer	Caption

# MISCELLANEOUS NOTES DATA

Number Type	Remarks	
0346 Build		
		Number Type Remarks

Date

Remarks

# **BIBLIOGRAPHIC DATA**

Short Citation

# SIGNIFICANCE DATA

Study Unit

Code Criteria

Date	Individual	Action
2/24/2010	Dayton (MSD), Maria	Record Updated
2/24/2010	Dayton (MSD), Maria	Record Created

# **ID Number: 0809-0021**

## **BASICS DATA**

ID Number	r: <b>08</b> 0	9-0021	Year	Built: <b>1877</b>	Data	a Source:	Permit	
Number	Extended	Street			Quad	Type of Add	lress	
729		4th Str	eet		NE	Current		
Name(s)				Туре	of Name			
Rowhouse	e, 729 4th	N Street, N.	E.	Comr	non			
TaxCode1	TaxCoo	le2 TaxCo	ode3 Type	Expla	ain			
0809/0021			Square	Lot Curr	ent			
STATUS/	/PURPO	SE/USE D	ΑΤΑ					
Resource -	Туре: Ви	uilding		St	atus Curr	ent: Extant		
Desig. Stat	tus: <b>Hi</b>	storic		Qu	uality:			
Purpose:	Ro	owhouse		Co	ondition:	Good		
Function/U	lse		Start	Source	Stop	S	Source	Explain
Residentia	al (Single	-Family)	1877	Permit				Historic/Current

## **CONSTRUCTION DATA**

Construction Event	Start	Source	Stop	Source	Cost Source
Orig Construction	1877	Permit			1000 Permit
Construction Event	Asso	ciation		Associated	Name
Orig Construction	Build	er		Thompson	, Archie
Orig Construction	Owne	er		Thompson	, Archie
Construction Notes:					
One of eight rowhouses c	onstructed from	m the same pe	ermit (#0346	).	

## **PEOPLE/EVENTS DATA**

Racial Segregation Status:

Surroundings:	Urban	Cross Reference No	otes:
Streetscape:	Intact		
Relate to Othr Bldgs:	Row (1 of 8)		
Relate to Street:	Face on Setback Line		
Massing:	Row Building/Flat Front		
Footprint:	Rectangular		
Number Stories:	2		
Bays Wide:	2		
Height:		Outbuilding Type	Contributing Status
Width:	14		
Depth/Length:	30		
SqFt:			
Volume:			
Lot Width			
Lot Depth/Length:		Outbuilding Notes:	
Lot SqFt:			
Acreage:			
Has Driveway:	]		

Architectural Style(s)

#### Italianate (Vernacular)

#### Exterior & Architectural Notes:

January 2010: Constructed in 1877 by Archie Thompson, this two-story, two-bay vernacular single-family dwelling is one of eight rowhouses constructed from the same permit (#0346). Inspired by the Italianate style, this dwelling has a rectangular form with a one-story rear ell. The masonry structure has a stretcher-bond brick veneer and is set on a solid brick foundation. A sloping roof caps the dwelling. A molded cornice projects from the façade (west elevation) and includes scrolled modillions set between molded brackets placed on a wide plain frieze. The southern bay of the first story holds a single-leaf, paneled metal door with twin lights surmounted by a single-light transom. Dominating the façade, the door opening is composed of a wide plain surround and molded hood set with modillions and molded brackets. Window openings hold 1/1, double-hung, vinyl-sash with 2/2, false muntins. The openings have concrete sills and soldier-brick segmental arches. The east (rear) elevation of the main block contains two 1/1, double-hung, vinyl-sash windows and one 2/2, double-hung, wood-sash window. All of the openings have concrete sills and segmental arches. The one-story, one-bay rear ell is constructed of brick and capped by a shed roof. The east (rear) elevation window opening now holds a metal-frame greenhouse window. The opening retains its concrete sill and soldier-brick segmental arches arched the opening retains its concrete sill and soldier-brick segmental arches.

#### Site Notes:

January 2010: This single-family dwelling is located on the east side of 4th Street, N.E. and is set back approximately fifteen feet from the sidewalk. The south (side) elevation of the dwelling is attached to 727 4th Street, N.E. while the north (side) elevation is attached to 731 4th Street, N.E. The level front yard is enclosed by a milled point fence and includes mature shrubs and an immature tree. A brick walkway extends from the brick sidewalk to the main entry. The backyard is covered with brick pavers and is enclosed by a wood fence.

### NOTABLE FEATURES DATA

Component

Feature

## **EXTERIOR MATERIALS DATA**

Roof Component	Material	Color	Treatment	Source	
Sloped	Not Visible		Not Visible		
Wall Component	Material	Color	Treatment	Source	
Facade	Brick		Stretcher Bond		
Structure Component	Material	Feature		Source	
Foundation	Brick				
Walls	Brick				
Materials Notes:					

### WINDOW/DOOR/INTERIOR DATA

Window Location	Aperture Shape	Туре	Lights	Material	
Facade	Rectangular	Dbl-Hung	1/1	Vinyl	
Door Location	Aperture Shape	Туре	Pamels	Material	
Main Door	Rectangular	Single	Paneled	Metal/Glas	
Notable Interior Plan(s)			Notable Interior Feature(s)		

Interior Notes:

### PLAN/SURVEY/DESIGNATION DATA

Neighborhood: Capitol Hill Subdivision: Ward/ANC: Historic District(s)

Tuesday, June 25, 2013

Contributing:

## Survey(s)

Capitol Hill F & G Streets (2010)

Designation Event(s)

Level(s) of Investigation

Permit Research Reconnaissance Survey

# **PHOTOS - DIGITIZED**

Caption Path:	: C:\Users\CHRS\Docume	ents\CHRS	5	
	Databases\F&G Street - St\Database\Pictures\Set		)\	
File:	729_4th_Street_NE_fac	ade_lookii	ng_NE.JPG	Market Barket
Date::	Photog:			
Code::		R:	Fr:	新聞の正式である。

Caption:



 Path:
 C:\Users\CHRS\Documents\CHRS

 Databases\F&G Street - 2 to 11th
 St\Database\Pictures\Square 0809\

 File:
 729\_4th\_Street\_NE\_facade\_looking\_SE.JPG

 Date::
 Photog:

Code::	R:	Fr:

Caption:

Path:	C:\Users\CHRS\Docume Databases\F&G Street - St\Database\Pictures\So	2 to 11th	
File:	729_4th_Street_NE_ream	r_looking_	W.JPG
Date::	Photog:		
Code::		R:	Fr:



## **PHOTOS - B/W OR NON-DIGITIZED**

Photo Code	Roll	Fram	e(s)	Date	Photographer	Caption	
MISCELLANEOU	JS NOTES	DATA					
Notes:							
PERMIT DATA							
Permit Issue Date		Number	Туре		Remarks		
05/14/1877		0346	Build				

Permit Notes:				
BIBLIOGRAPHIC DATA				
Short Citation	Туре	Date	Remarks	
Bibliographic Notes:				
SIGNIFICANCE DATA				
Study Unit				
Code Criteria				

Date	Individual	Action
2/24/2010	Dayton (MSD), Maria	Record Updated
2/24/2010	Dayton (MSD), Maria	Record Created

# **ID Number: 0809-0023**

## **BASICS DATA**

ID Number:	0809	-0023	Yea	r Built:	1877	Da	ta Source:	Permit	
Number E	xtended	Street				Qua	d Type of Ad	dress	
731		4th Stree	t			NE	Current		
Name(s)					Туре	of Name	e		
Rowhouse,	731 4th S	Street, N.E.			Com	mon			
TaxCode1	TaxCode	2 TaxCod	еЗ Туре		Expl	lain			
0809/0023			Squar	e/Lot	Cur	rent			
OT A THO/D			TA						
STATUS/P							rrent: Extant		
Resource Ty		•			-				
Desig. Statu						uality:	Caad		
Purpose:	Row	/house			C	ondition:	Good		
Function/Us	е		Start	So	ource	Stop	)	Source	Explain
Residential	(Single-F	amily)	1877	Pe	ermit				Historic/Current
CONSTRU									
CONSTRU									
Construction	n Event		Start	Sourc	ce	Stop	Sourc	е	Cost Source
Addition			c. 1965	Site Visit/	/Мар				
Orig Constr	ruction		1877	Perm	nit				1000 Permit
Construction	n Event		Associ	ation			Asso	ciated Na	ame
Orig Constr	uction		Builde	r			Tho	mpson, A	rchie
Orig Constr	uction		Owner	•			Tho	mpson, A	archie
Constructior	Notes:								

One of eight rowhouses constructed from the same permit (#0346).

## **PEOPLE/EVENTS DATA**

Racial Segregation Status:

Surroundings:	Urban	Cross Reference	Notes:
Streetscape:	Intact		
Relate to Othr Bldgs	Row (1 of 8)		
Relate to Street:	Face on Setback Line		
Massing:	Row Building/Flat Front		
Footprint:	L-Shaped		
Number Stories:	2		
Bays Wide:	2		
Height:		Outbuilding Type	Contributing Status
Width:	14		
Depth/Length:	30		
SqFt:			
Volume:			
Lot Width			
Lot Depth/Length:		Outbuilding Notes:	
Lot SqFt:			
Acreage:			
Has Driveway:	]		

## **STYLE/EXTERIOR DATA**

### Architectural Style(s)

#### Italianate (Vernacular)

#### Exterior & Architectural Notes:

January 2010: Constructed in 1877 by Archie Thompson, this two-story, two-bay vernacular single-family dwelling is one of eight rowhouses constructed from the same permit (#0346). Inspired by the Italianate style, this dwelling has a rectangular form with a rear ell. The masonry structure has an eleven-course American-bond brick veneer and is set on a solid brick foundation. A sloping roof caps the dwelling. A molded cornice projects from the façade (west elevation) and includes scrolled modillions set between molded brackets placed on a wide plain frieze. The southern bay of the first story holds a single-leaf wood door surmounted by a single-light transom. Dominating the façade, the door opening is composed of a wide plain surround and molded hood set with modillions and molded brackets. Window openings hold 1/1, double-hung, vinyl-sash and have vinyl-clad sills and soldier-brick segmental arches. The east (rear) elevation of the main block holds a 1/1, double-hung, vinyl-sash windows.

The east (rear) elevation features a rear ell. Originally only one-story, a second story was added c. 1975. This date is assigned because the ell was documented as one-story in height at the time of the 1960 Sanborn Fire Insurance Company map. The ell has been parged and is capped by a shed roof with brick parged parapet walls along the north (side) and south (side) elevations. Fenestration consists of 1/1, double-hung, vinyl-sash windows with vinyl-clad sills.

#### Site Notes:

January 2010: This single-family dwelling is located on the east side of 4th Street, N.E. and is set back approximately fifteen feet from the sidewalk. The south (side) elevation of the dwelling is attached to 729 4th Street, N.E. while the north (side) elevation is attached to 739 4th Street, N.E. The grassy, level front yard is enclosed by a milled point fence and includes mature shrubs and an immature tree. A brick walkway extends from the brick sidewalk to the main entry. The backyard has immature trees and is enclosed by a wood fence.

### **NOTABLE FEATURES DATA**

Component

Feature

## **EXTERIOR MATERIALS DATA**

Roof Component	Material	Color	Treatment	Source
Sloped	Not Visible		Not Visible	
Wall Component	Material	Color	Treatment	Source
Facade	Brick		American Bond	
Structure Component	Material	Feature		Source
Foundation	Brick			
Walls	Brick			

## WINDOW/DOOR/INTERIOR DATA

Window Location	Aperture Shape	Туре	Lights	Material	
Facade	Rectangular	Dbl-Hung	1/1	Vinyl	
Door Location	Aperture Shape	Туре	Pamels	Material	
Main Door	Rectangular	Single		Wood	
Notable Interior Plar	n(s)		Notable Interior Feature(s)		

Notable Interior Plan(s)

Interior Notes:

## PLAN/SURVEY/DESIGNATION DATA

Neighborhood: Subdivision:	Capitol Hill	Historic District(s)	
Ward/ANC:			
Zoning:		Designation Event(s)	
Contributing:			
Survey(s)		Level(s) of Investigation	
Capitol Hill F &	G Streets (2010)	Permit Research	
		Reconnaissance Survey	

## **PHOTOS - DIGITIZED**

Caption:

Path:	C:\Users\CHRS\Documents\CHRS Databases\F&G Street - 2 to 11th St\Database\Pictures\Square 0809\
File:	731_4th_Street_NE_facade_looking_E.JPG
Date::	Photog:
Code::	R: Fr:



Caption:

Path:	C:\Users\CHRS\Docume Databases\F&G Street - St\Database\Pictures\So	2 to 11th	
File:	731_4th_Street_NE_fac	ade_lookii	ng_E_2.JPG
Date::	Photog:		
Code::		R:	Fr:





Path:	C:\Users\CHRS\Documents\CHRS Databases\F&G Street - 2 to 11th St\Database\Pictures\Square 0809\					
File:	731_4th_Street_NE_rea	r_looking_	NW.JPG			
Date::	Photog:					
Code::		R:	Fr:			

Caption:



Path:	C:\Users\CHRS\Documents\CHRS Databases\F&G Street - 2 to 11th St\Database\Pictures\Square 0809\
File:	731_4th_Street_NE_rear_looking_W.JPG
Date::	Photog:
Code::	R: Fr:

PHOTOS - B/W OR		0					
Photo Code	Roll Fram	ne(s)	Date	Photogra	oher	Caption	
MISCELLANEOUS	NOTES DATA						
Notes:							
PERMIT DATA							
Permit Issue Date	Number	Туре		Remarks			
05/14/1877		Build					_
Permit Notes:							
BIBLIOGRAPHIC D	АТА						
Short Citation			Туре	Date	Remarks		
							_
Bibliographic Notes:							

## SIGNIFICANCE DATA

Study Unit

Code Criteria

Date	Individual	Action
2/24/2010	Dayton (MSD), Maria	Record Updated
2/24/2010	Dayton (MSD), Maria	Record Created

## **ID Number: 0809-0803**

## **BASICS DATA**

ID Number:	0809-	0803	Year	Built: 1877	Da	ta Source:	Permit	
Number E	xtended	Street			Qua	d Type of Add	dress	
733		4th Street			NE	Current		
Name(s)				Туре	of Name	9		
Rowhouse,	733 4th S	treet, N.E.		Com	mon			
TaxCode1	TaxCode2	2 TaxCode3	3 Type	Exp	lain			
0809/0803			Square	e/Lot Cur	rent			
STATUS/P	URPOSE	E/USE DAT	A					
Resource Ty	pe: Build	ding		S	tatus Cu	rrent: Extant		
Desig. Status	s: <b>Hist</b> e	oric		C	uality:			
Purpose:	Row	house		C	ondition:	Good		
Function/Use	Ð		Start	Source	Stop	, ;	Source	Explain
Residential	(Single-F	amily)	1877	Permit				Historic/Current
CONSTRU		ΑΤΑ						
Construction	Event	Ś	Start	Source	Stop	Source	э	Cost Source
Rear Additio	on	(	. 1975	Site Visit/Map				
Orig Constr	uction		877	Permit				1000 Permit
Construction	Event		Associa	ation		Asso	ciated Na	me
Orig Constr	uction		Builde	r		Tho	mpson, Ai	rchie
<b>Orig Constr</b>	uction		Owner			Tho	npson, A	rchie

Construction Notes:

One of eight rowhouses constructed from the same permit (#0346).

## **PEOPLE/EVENTS DATA**

Racial Segregation Status:

### SETTING/SHAPE/SIZE DATA

Surroundings:	Urban	Cross Reference Notes:	
Streetscape:	Intact		
Relate to Othr Bldgs	Row (1 of 8)		
Relate to Street:	Face on Setback Line		
Massing:	Row Building/Flat Front		
Footprint:	Rectangular		
Number Stories:	2		
Bays Wide:	2		
Height:		Outbuilding Type	Contributing Status
Width:	14		
Depth/Length:	30		
SqFt:			
Volume:			
Lot Width			
Lot Depth/Length:		Outbuilding Notes:	
Lot SqFt:			
Acreage:			
Has Driveway:			

### **STYLE/EXTERIOR DATA**

#### Architectural Style(s)

#### Italianate (Vernacular)

#### Exterior & Architectural Notes:

January 2010: Constructed in 1877 by Archie Thompson, this two-story, two-bay vernacular single-family dwelling is one of eight rowhouses constructed from the same permit (#0346). Inspired by the Italianate style, this dwelling has a rectangular form with a rear ell. The masonry structure has brick veneer and is set on a solid brick foundation. A sloping roof caps the dwelling and includes an interior-side brick chimney along the north (side) elevation. A molded cornice projects from the façade (west elevation) and includes scrolled modillions set between molded brackets placed on a wide plain frieze. The southern bay of the first story holds a single-leaf wood door surmounted by a single-light transom. Dominating the façade, the door opening is composed of a wide plain surround and molded hood set with modillions and molded brackets. Window openings hold 2/2, double-hung, wood-sash and have concrete sills and soldier-brick segmental arches. The north (side) elevation has been parged. The east (rear) elevation of the main block has a single-leaf wooden French door.

The east (rear) elevation features a rear ell. Originally only one-story, a second story was added c. 1975. This date is assigned because the ell was documented as one-story in height at the time of the 1960 Sanborn Fire Insurance Company map. The ell has been parged and is capped by a shed roof. Fenestration consists of 2/2, double-hung windows (material not discernable from the public right-of-way) with parged sills.

#### Site Notes:

January 2010: This single-family dwelling is located on the east side of 4th Street, N.E. and is set back approximately fifteen feet from the sidewalk. The south (side) elevation of the dwelling is attached to 731 4th Street, N.E. while the north (side) elevation fronts an asphalt alley. The grassy, level front yard is enclosed by a milled fence and includes mature shrubs and trees. A brick walkway extends from the brick sidewalk to the main entry. The backyard is enclosed by a wood fence and has been landscaped with mature trees and shrubs.

### **NOTABLE FEATURES DATA**

Component

Feature

### **EXTERIOR MATERIALS DATA**

Roof Component	Material	Color	Treatment	Source
Sloped	Not Visible		Not Visible	
Wall Component	Material	Color	Treatment	Source
Facade	Brick		Veneer	
Structure Component	Material	Feature		Source
Foundation	Brick			
Walls	Brick			

## WINDOW/DOOR/INTERIOR DATA

Window Location	Aperture Shape	Туре	Lights	Material	
Facade	Rectangular	Dbl-Hung	2/2	Wood	
Door Location	Aperture Shape	Туре	Pamels	Material	
Main Door	Rectangular	Single		Wood	
Notable Interior Plar	n(s)		Notable Interior Feature(s)		

Notable Interior Plan(s)

Interior Notes:

## PLAN/SURVEY/DESIGNATION DATA

Neighborhood: Subdivision:	Capitol Hill	Historic District(s)	
Ward/ANC:			
Zoning:		Designation Event(s)	
Contributing:			
Survey(s)		Level(s) of Investigation	
Capitol Hill F &	G Streets (2010)	Permit Research	
		Reconnaissance Survey	

## **PHOTOS - DIGITIZED**

Caption:

Path:	C:\Users\CHRS\Docume Databases\F&G Street - St\Database\Pictures\Sc	2 to 11th	
File:	733_4th_Street_NE_faca	ade_lookir	ng_NE.JPG
Date::	Photog:		
Code::		R:	Fr:



Caption:

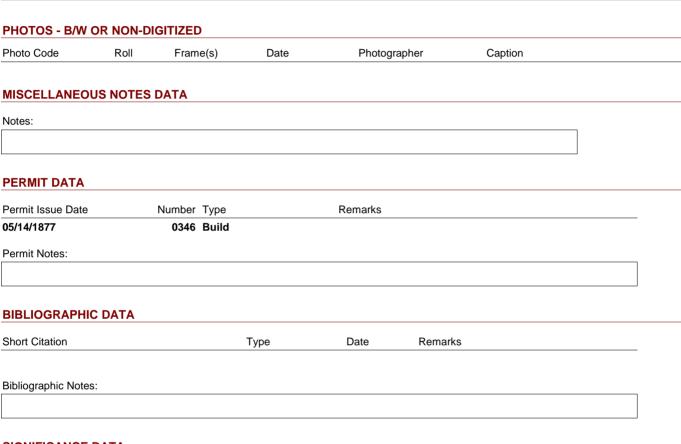
Path:	C:\Users\CHRS\Documents\CHRS Databases\F&G Street - 2 to 11th St\Database\Pictures\Square 0809\				
File:	733_4th_Street_NE_facade_looking_SE.JPG				
Date::	Photog:				
Code::		R:	Fr:		



Notes:



Path:	C:\Users\CHRS\Docume Databases\F&G Street - St\Database\Pictures\So	2 to 11th	
File:	733_4th_Street_NE_rea	r_looking_	_W.JPG
Date::	Photog:		
Code::		R:	Fr:



## SIGNIFICANCE DATA

Study Unit

Criteria Code

Date	Individual	Action
2/24/2010	Dayton (MSD), Maria	Record Updated
2/24/2010	Dayton (MSD), Maria	Record Created

## **ID Number: 0809-0062**

## **BASICS DATA**

ID Numbe	r: <b>0809</b>	-0062	Year	Built: <b>1929</b>	Data	a Source: F	ermit		
Number	Extended	Street			Quad	Type of Addres	s		
400		G Street			NE	Current			
Name(s)				Туре	of Name				
Apartmen	t Building,	400 G Street,	N.E.	Com	mon				
TaxCode1	TaxCode	2 TaxCode3	Туре	Expl	ain				
0809/0062	2		Square/	Lot Curi	rent				
STATUS	/PURPOSI	E/USE DATA							
	Type: Buil		-	S	atus Curre	ent:			
Desig. Sta	atus: Hist	oric		Q	uality:				
Purpose:	Ара	rtment		C	ondition:				
Function/L	Jse		Start	Source	Stop	Sou	rce E	xplain	
Residenti	al (Multi-Fa	mily)	1929	Permit			H	istoric/Current	
CONSTR		DATA							
Constructi	on Event	S	tart	Source	Stop	Source		Cost Source	
Orig Cons	struction	19	929	Permit				6000 Permit	
Constructi	on Event		Associa	tion		Associa	ted Name		
Orig Cons	struction		Archited	ct		Lane, T	homas J.,	Jr.	
Orig Cons	struction		Builder			Lane, T	homas J.,	Jr.	
Orig Cons	struction		Owner			Lane, T	homas J.,	Jr.	
Constructi	on Notes:								

#### **PEOPLE/EVENTS DATA**

Racial Segregation Status:

## SETTING/SHAPE/SIZE DATA

Surroundings:	Urban	Cross Referenc	e Notes:
Streetscape:	Intact		
Relate to Othr Bldgs	Corner Attached (1 side)		
Relate to Street:	Face on Setback Line		
Massing:	Vertical Block		
Footprint:	Rectangular		
Number Stories:	2		
Bays Wide:	3	L	
Height:		Outbuilding Type	Contributing Status
Width:	20		
Depth/Length:	50		
SqFt:			
Volume:			
Lot Width			
Lot Depth/Length:		Outbuilding Notes:	
Lot SqFt:			
Acreage:			
Has Driveway:			

Tuesday, June 25, 2013

Architectural Style(s)

#### **Colonial Revival**

Exterior & Architectural Notes:

January 2010: Constructed in 1929 by Thomas J. Lane, Jr., this Colonial Revival-style, multi-family dwelling is set on a solid brick foundation. The masonry structure has seven- and eight-course American-bond brick coursing. A molded architrave delineates the structure from the brick parapet wall. With recessed brick panels and a thin molded cornice, the parapet wall serves to obscure the sloped roof. The architrave and cornice and brick parapet wall extends across the façade (south elevation) and west (side) elevation. An exterior-brick chimney is located on the north (rear) elevation. Fenestration of the dwelling consists of 1/1, double-hung, vinyl-sash windows with concrete sills and splayed brick jack arches with concrete keystones. The façade holds a single-leaf, paneled wood door with half-round transom located in the eastern bay. A metal awning shelters the opening. Located on the second story of the north (rear) elevation is a single-leaf, paneled wood door with single-light transom.

#### Site Notes:

January 2010: This dwelling is located on a corner lot northeast of the intersection of G Street, N.E. and 4th Street, N.E. Setback from the brick sidewalk along 4th Street, N.E. approximately fifteen feet, the east (side) elevation is attached to 402 G Street, N.E. The elevated yard features a brick retaining wall lined with mature shrubs. A concrete walkway extends from 4th Street, N.E. to the main entry. The rear of the property extends north to an alley. The backyard is enclosed by a wood fence. A second-story wood deck with stairs has been built on the north (rear) elevation of the dwelling.

#### NOTABLE FEATURES DATA

Component

Feature

#### EXTERIOR MATERIALS DATA

Roof Component	Material	Color	Treatment	Source	
Not Visible	Not Visible		Not Visible		
Wall Component	Material	Color	Treatment	Source	
Facade	Brick		American Bond		
Structure Component	Material	Feature		Source	
Foundation	Brick				
Walls	Brick				
Materials Notes:					

#### WINDOW/DOOR/INTERIOR DATA

Aperture Shape	Туре	Lights	Material	
Rectangular	Dbl-Hung	1/1	Vinyl	
Aperture Shape	Туре	Pamels	Material	
Rectangular	Single	Paneled	Wood	
	Rectangular Aperture Shape	Rectangular     Dbl-Hung       Aperture Shape     Type	RectangularDbl-Hung1/1Aperture ShapeTypePamels	RectangularDbl-Hung1/1VinylAperture ShapeTypePamelsMaterial

Notable Interior Plan(s)

Interior Notes:

## PLAN/SURVEY/DESIGNATION DATA

Neighborhood: Capitol Hill Subdivision: Ward/ANC: Zoning: Contributing: Historic District(s)

Designation Event(s)

Notable Interior Feature(s)

Tuesday, June 25, 2013

## Capitol Hill F & G Streets (2010)

## Level(s) of Investigation

Permit Research Reconnaissance Survey

## **PHOTOS - DIGITIZED**

Caption Path: File:	: C:\Users\CHRS\Documents\CHRS Databases\F&G Street - 2 to 11th St\Database\Pictures\Square 0809\ 400_G_Street_NE_facade_looking_N.JPG	
Date::	Photog:	
Code::	R: Fr:	
Caption	c	
Path:	C:\Users\CHRS\Documents\CHRS Databases\F&G Street - 2 to 11th St\Database\Pictures\Square 0809\	
File:	400_G_Street_NE_facade_looking_NE.JPG	the second s
Date::	Photog:	
Code::	R: Fr:	
Caption		

Path:	C:\Users\CHRS\Docum Databases\F&G Street St\Database\Pictures\S	- 2 to 11th	
File:	400_G_Street_NE_faca	de_looking	_NW.JPG
Date::	Photog:		
Code::		R:	Fr:



Path: File:	C:\Users\CHRS\Docum Databases\F&G Street St\Database\Pictures\S 400_G_Street_NE_rear	- 2 to 11th quare 0809	
Date::	Photog:		
Code::		R:	Fr:



Path:

File: Date::

Code::



## PHOTOS - B/W OR NON-DIGITIZED

C:\Users\CHRS\Documents\CHRS Databases\F&G Street - 2 to 11th St\Database\Pictures\Square 0809\ 400\_G\_Street\_NE\_rear\_looking\_SW.JPG

Photog:

R:

Fr:

Photo Code	Roll	Frame(s)	Date	Photographe	er	Caption		
MISCELLA	NEOUS NOTE	S DATA						
Notes:							7	
PERMIT DA	TA							
Permit Issue	Date	Number Type		Remarks				
06/04/1929		124219 Build						
Permit Notes	:							
BIBLIOGRA	APHIC DATA							
Short Citation	1		Туре	Date	Remarks			
Bibliographic	Notes:							
SIGNIFICA	NCE DATA							
Study Unit								
Code	Criteria					_		

Date	Individual	Action
2/24/2010	Dayton (MSD), Maria	Record Updated
2/24/2010	Dayton (MSD), Maria	Record Created

## **ID Number: 0809-0061**

## **BASICS DATA**

ID Number: 0809-0061	Year Built	t: <b>1885</b> Dat	ta Source: Permit	t	
Number Extended Street		Quad	d Type of Address		
402 G Street		NE	Current		
Name(s)		Type of Name			
Single Dwelling, 402 G Street,	N.E.	Common			
TaxCode1 TaxCode2 TaxCod	ез Туре	Explain			
0809/0061	Square/Lot	Current			
STATUS/PURPOSE/USE DA	TA				
Resource Type: Building		Status Cur	rent: Extant		
Desig. Status: Historic		Quality:			
Purpose: Residential		Condition:	Good		
Function/Use	Start	Source Stop	Source	Explain	
Residential (Single-Family)	1885	Permit		Historic/Current	
CONSTRUCTION DATA					
Construction Event	Start So	urce Stop	Source	Cost Source	
Rear Addition	c. 1980 Sit Vis	te sit/Map			_
Orig Construction	1885 Pe	rmit		1350 Permit	
Construction Event	Association		Associated N	ame	
Brooker, Bernard	Owner		Brooker, Ber	mard	
Construction Notes:					
Constructed with 404 G Street,	N.E. from the sa	ame permit (#0666	5).		

## **PEOPLE/EVENTS DATA**

Racial Segregation Status:

## SETTING/SHAPE/SIZE DATA

Surroundings:	Urban	Cross Reference N	otes:
Streetscape:	Intact		
Relate to Othr Bldg	s: Attached		
Relate to Street:	Face on Setback Line		
Massing:	Vertical Box/rectang bay		
Footprint:	Rectangular		
Number Stories:	2		
Bays Wide:	2		
Height:		Outbuilding Type	Contributing Status
Width:	18		
Depth/Length:	30		
SqFt:			
Volume:			
Lot Width			
Lot Depth/Length:		Outbuilding Notes:	
Lot SqFt:			
Acreage:			
Has Driveway:			

### **STYLE/EXTERIOR DATA**

Architectural Style(s)

#### Queen Anne

#### Italianate

Exterior & Architectural Notes:

January 2010: Constructed in 1885 by Bernard Brooker, this two-story, two-bay dwelling is one of two dwellings constructed from the same permit (#0666). With influences of the Queen Anne style and Italianate style, this vernacular dwelling is set on a solid brick foundation. The masonry structure has stretcher-bond brick coursing and multiple brick string courses. A sloped roof with molded and corbeled cornice caps the dwelling. An interior-brick chimney pierces the roof. The façade (south elevation) features a full-height projecting bay. The bay features chamfered edges and a sill course. Window openings on the façade hold 1/1, double-hung, vinyl-sash windows with concrete sills. All of the openings have segmental brick arches with molded brick cap. The main entry is located in the western bay of the first story. This opening holds a single-leaf, paneled wood door with single-light transom. The north (rear) elevation of the main block has a 1/1, double-hung, vinyl-sash window located in the western bay of the second story. A two-story, one-bay ell is located on the rear elevation. This brick structure is capped by a shed roof and includes 1/1, double-hung, vinyl-sash windows with concrete sills and segmental brick arches.

A one-story, one-bay addition is located west of the two-story ell. Based on its form and materials, this addition appears to have been constructed c. 1980. Clad in vinyl siding and capped by a shed roof, the addition holds a single-leaf, paneled metal door with two-lights.

#### Site Notes:

January 2010: This dwelling is located north of G Street, N.E. and is set back from the brick sidewalk approximately fifteen feet. The west (side) elevation is attached to 400 G Street, N.E. and the east (side) elevation to 404 G Street, N.E. The elevated front yard slopes to the south and features a coursed stone retaining wall. A mature tree highlights the front yard. A concrete walkway extends from the sidewalk to the main entry. The rear of the property extends north to an alley. The backyard is enclosed by a wood fence.

#### NOTABLE FEATURES DATA

Component

Feature

#### **EXTERIOR MATERIALS DATA**

Roof Component	Material	Color	Treatment	Source
Sloped	Not Visible		Not Visible	
Wall Component	Material	Color	Treatment	Source
Facade	Brick		Stretcher Bond	
Structure Component	Material	Feature		Source
Foundation	Brick			
Walls	Brick			
Materials Notes:				

#### WINDOW/DOOR/INTERIOR DATA

Notable Interior Plan	n(s)		Notable Interior Feature(s)		
Main Door	Rectangular	Single	Paneled	Wood	
Door Location	Aperture Shape	Туре	Pamels	Material	
Facade	Rectangular	Dbl-Hung	1/1	Vinyl	
Window Location	Aperture Shape	Туре	Lights	Material	

Interior Notes:

#### PLAN/SURVEY/DESIGNATION DATA

Neighborhood: **Capitol Hill** Subdivision: Ward/ANC: Zoning: Contributing:

Survey(s)

Capitol Hill F & G Streets (2010)

## **PHOTOS - DIGITIZED**

Caption:

Path:

File: Date::

Code::

Caption:



Historic District(s)

Designation Event(s)

Level(s) of Investigation

Permit Research **Reconnaissance Survey** 

Path:	C:\Users\CHRS\Documents\C Databases\F&G Street - 2 to 1 St\Database\Pictures\Square	1th
File:	402_G_Street_NE_facade_loc	king_NW.JPG
Date::	Photog:	
Code::	R	Fr:

C:\Users\CHRS\Documents\CHRS Databases\F&G Street - 2 to 11th St\Database\Pictures\Square 0809\ 402\_G\_Street\_NE\_facade\_looking\_N.JPG

Photog:

R:

Fr:

Caption:



Date

Path:	C:\Users\CHRS\Document Databases\F&G Street - 2 St\Database\Pictures\Squa	to 11th	-
File:	402_G_Street_NE_rear_lo	oking_	S.JPG
Date::	Photog:		
Code::		R:	F



PHOTOS - B/W	<b>OR NON-DI</b>	GITIZED
Photo Code	Roll	Frame(s

Photo Code

Frame(s)

Photographer

Caption

## **MISCELLANEOUS NOTES DATA**

Notes:

PERMIT DATA					
Permit Issue Date	Number	Туре	Remarks		
09/25/1885	0666	Build			
Permit Notes:					
BIBLIOGRAPHIC DAT	ΓA				 
Short Citation		Туре	Date	Remarks	
Bibliographic Notes:					
SIGNIFICANCE DATA					
Study Unit					 
Code Criteria					

Date	Individual	Action
3/18/2010	Trieschmann (LVT), Laura	Record Updated
2/24/2010	Dayton (MSD), Maria	Record Updated
2/24/2010	Dayton (MSD), Maria	Record Created

## **ID Number: 0809-0060**

## **BASICS DATA**

ID Number:	0809-	0060	Year	Built: 1885	Da	ta Source:	Permit		
Number E	xtended	Street			Qua	d Type of Add	lress		
404		G Street			NE	Current			
Name(s)				Тур	e of Name	)			
Single Dwel	ling, 404	G Street, N.E		Cor	nmon				
TaxCode1	TaxCode2	2 TaxCode3	Туре	Ex	olain				
0809/0060			Square	/Lot Cu	rrent				
-		E/USE DATA							
Resource Ty	•	•				rent: Extant			
Desig. Status	s: <b>Histo</b>	oric		(	Quality:				
Purpose:	Resi	dential		(	Condition:	Good			
Function/Use	e		Start	Source	Stop	5	Source	Explain	
Residential	(Single-F	amily)	1885	Permit				Historic/Current	
CONSTRU		ΑΤΑ							
Construction	Event	S	tart	Source	Stop	Source	;	Cost Source	
Orig Constr	uction	1	885	Permit				1350 Permit	
Construction	Event		Associa	ation		Asso	ciated Na	me	
Orig Constr	uction		Owner			Broo	ker, Berr	hard	
Construction	Notes:								
Constructed	with 402	G Street, N.	E. from t	he same per	mit (#0666	5).			

## **PEOPLE/EVENTS DATA**

Racial Segregation Status:

## SETTING/SHAPE/SIZE DATA

Surroundings:	Urban	С	ross Reference Notes:	
Streetscape: Relate to Othr Bldgs:	Intact Attached			
Relate to Street:	Face on Setback Line			
Massing:	Vertical Box/rectang bay			
Footprint:	L-Shaped			
Number Stories:	2			
Bays Wide:	2			
Height:		Outbuilding	д Туре	Contributing Status
Width:	18			
Depth/Length:	30			
SqFt:				
Volume:				
Lot Width				
Lot Depth/Length:		Outbuilding	g Notes:	
Lot SqFt:				
Acreage:				
Has Driveway:	]			

## STYLE/EXTERIOR DATA

#### Queen Anne Italianate

#### Exterior & Architectural Notes:

January 2010: Constructed in 1885 by Bernard Brooker, this two-story, two-bay dwelling is one of two dwellings constructed from the same permit (#0666). With influences of the Queen Anne style and Italianate style, this vernacular dwelling is set on a solid brick foundation. The masonry structure has stretcher-bond brick coursing and multiple brick string courses. A sloped roof with molded and corbeled cornice caps the dwelling. An interior-brick chimney pierces the roof. The façade (south elevation) features a full-height projecting bay. The bay features chamfered edges and a sill course. Window openings on the façade hold 1/1, double-hung, vinyl-sash windows with concrete sills. All of the openings have segmental brick arches with molded brick cap. The main entry is located in the western bay of the first story. This opening holds a single-leaf, paneled wood door with single-light transom. The north (rear) elevation of the main block has 1/1, double-hung, vinyl-sash windows with concrete sills and segmental brick arches. A two-story, one-bay ell is located on the rear elevation. This brick structure is capped by a shed roof and includes 1/1, double-hung, vinyl-sash windows with concrete sills and segmental brick arches.

#### Site Notes:

January 2010: This dwelling is located north of G Street, N.E. and is set back from the brick sidewalk approximately fifteen feet. The west (side) elevation is attached to 402 G Street, N.E. and the east (side) elevation to 406 G Street, N.E. The elevated front yard has a brick retaining wall and includes immature plantings. A concrete walkway extends from the sidewalk to the main entry. The rear of the property extends north to an alley. The backyard is enclosed by a wood fence.

### **NOTABLE FEATURES DATA**

Component

Feature

## EXTERIOR MATERIALS DATA

Roof Component	Material	Color	Treatment	Source
Sloped	Not Visible		Not Visible	
Wall Component	Material	Color	Treatment	Source
Facade	Brick		Stretcher Bond	
Structure Component	Material	Feature		Source
Foundation	Brick			
Walls	Brick			
Materials Notes:				

#### WINDOW/DOOR/INTERIOR DATA

Main Door	Rectangular	Single	Paneled	Wood
Door Location	Aperture Shape	Туре	Pamels	Material
Facade	Rectangular	Dbl-Hung	1/1	Vinyl
Window Location	Aperture Shape	Туре	Lights	Material

Notable Interior Plan(s)

Interior Notes:

### PLAN/SURVEY/DESIGNATION DATA

Neighborhood: Capitol Hill Subdivision: Ward/ANC: Zoning: Contributing: Historic District(s)

Designation Event(s)

Notable Interior Feature(s)

Tuesday, June 25, 2013

### Capitol Hill F & G Streets (2010)

#### Level(s) of Investigation

Permit Research Reconnaissance Survey

### PHOTOS - DIGITIZED

Caption: Path: File:	C:\Users\CHRS\Documents\CHRS Databases\F&G Street - 2 to 11th St\Database\Pictures\Square 0809\ 404-400_G_Street_NE_rear_looking		
Date:: Code::	Photog: R:	Fr:	
Caption:			
Path:	C:\Users\CHRS\Documents\CHRS Databases\F&G Street - 2 to 11th St\Database\Pictures\Square 0809\		

 Path:
 C:\Users\CHRS\Documents\CHRS

 Databases\F&G Street - 2 to 11th
 St\Database\Pictures\Square 0809\

 File:
 404\_G\_Street\_NE\_facade\_looking\_N.JPG

 Date::
 Photog:

 Code::
 R:
 Fr:

C:\Users\CHRS\Documents\CHRS Databases\F&G Street - 2 to 11th St\Database\Pictures\Square 0809\

Photog:

404\_G\_Street\_NE\_facade\_looking\_NE.JPG

R:

Fr:

Caption:

Path:

File:

Date::

Code::



Caption:

Path: File:	C:\Users\CHRS\Docume Databases\F&G Street - St\Database\Pictures\S0 404 G Street NE facad	2 to 11th quare 0809	9\
Date:: Code::	Photog:	R:	Fr:





Path:	C:\Users\CHRS\Docume Databases\F&G Street - St\Database\Pictures\So	2 to 11th	
File:	404_G_Street_NE_rear_	looking_S	.JPG
Date::	Photog:		
Code::		R:	Fr:

Caption:



### **PHOTOS - B/W OR NON-DIGITIZED**

Photo Code	Roll	Frame(s)	Date	Photographer	Caption

mmi

### **MISCELLANEOUS NOTES DATA**

Notes:						
PERMIT DATA						
Permit Issue Date	Number Type		Remarks			
09/25/1885	0666 Build					
Permit Notes:						
BIBLIOGRAPHIC DA	ТА					
Short Citation		Туре	Date	Remarks		
Bibliographic Notes:						
SIGNIFICANCE DATA	4					
Study Unit						
Code Criteria						

Date	Individual	Action
3/18/2010	Trieschmann (LVT), Laura	Record Updated
2/24/2010	Dayton (MSD), Maria	Record Updated
2/24/2010	Dayton (MSD), Maria	Record Created

## **ID Number: 0809-0059**

## **BASICS DATA**

ID Number	r: 0	809-0	059	Year	Built: 1	<b>888</b> Da	ta Source:	Permit	
Number	Extend	ed	Street			Qua	d Type of Ad	dress	
406			G Street			NE	Current		
Name(s)						Type of Name	)		
Single Dw	velling,	406 G	Street, N.E.			Common			
TaxCode1	TaxC	ode2	TaxCode3	Туре		Explain			
0809/0059	)			Square	/Lot	Current			
STATUS	/PURP	OSE/	USE DATA						
Resource	Туре:	Buildi	ing			Status Cu	rent: Extant	:	
Desig. Sta	itus:	Histo	ric			Quality:			
Purpose:	I	Resid	ential			Condition:	Good		
Function/L	Jse			Start	Sou	rce Stop		Source	Explain
Residentia	al (Sing	gle-Fa	mily)	1888	Peri	mit			Historic/Current
CONSTR		DN DA	ТА						
Constructio				art	Source	Stop	Sourc	е	Cost Source
Orig Cons	structio	n	18	888	Permit				1500 Permit
Construction	on Ever	nt		Associa	ation		Asso	ociated Na	ime
Orig Cons	structio	n		Builder	•		Trur	nble & Gi	bson
Orig Cons	structio	n		Owner			Trur	nble & Gi	bson

Construction Notes:

Constructed with 408 G Street, N.E. from the same permit (#1636).

### **PEOPLE/EVENTS DATA**

Racial Segregation Status:

#### SETTING/SHAPE/SIZE DATA

Surroundings:	Urban	Cross Reference Notes:		
Streetscape:	Intact			
Relate to Othr Bldgs	Attached			
Relate to Street:	Face on Setback Line			
Massing:	Vertical Box/rectang bay			
Footprint:	L-Shaped			
Number Stories:	2			
Bays Wide:	2			
Height:		Outbuilding Type	Contributing Status	
Width:	17			
Depth/Length:	30			
SqFt:				
Volume:				
Lot Width				
Lot Depth/Length:		Outbuilding Notes:		
Lot SqFt:				
Acreage:				
Has Driveway:	]			

Architectural Style(s)

#### Queen Anne Italianate

Exterior & Architectural Notes:

January 2010: Constructed in 1888 by Trumble & Gibson, this two-story, two-bay dwelling is one of two dwellings constructed from the same permit (#1636). With influences of the Queen Anne style and Italianate style, this vernacular dwelling is set on a solid brick foundation. The masonry structure has stretcher-bond brick coursing and includes brick sill courses. A sloped roof with molded and corbeled cornice caps the dwelling. An interior-brick chimney pierces the roof. The façade (south elevation) features a full-height projecting bay with chamfered edges. Window openings on the façade hold 1/1, double-hung, vinyl-sash windows with concrete sills. The western bays contain multi-light fixed windows. All of the openings have segmental brick arches with a molded brick cap. The main entry is located in the eastern bay of the first story. This opening holds a single-leaf, paneled wood door with single-light transom. The north (rear) elevation of the main block has 1/1, double-hung, vinyl-sash windows with concrete sills and segmental brick arches and segmental brick structure is capped by a shed roof and includes 1/1, double-hung, vinyl-sash windows with concrete sills and segmental brick arches and a single-leaf French door.

#### Site Notes:

January 2010: This dwelling is located north of G Street, N.E. and is set back from the brick sidewalk approximately fifteen feet. The west (side) elevation is attached to 404 G Street, N.E. and the east (side) elevation to 408 G Street, N.E. The elevated front yard has a brick retaining wall and includes immature trees and shrubs. A brick walkway extends from the sidewalk to the main entry. The rear of the property extends north to an alley. The backyard is enclosed by a wood fence.

#### NOTABLE FEATURES DATA

Component

Feature

#### **EXTERIOR MATERIALS DATA**

Roof Component	Material	Color	Treatment	Source
Sloped	Not Visible		Not Visible	
Wall Component	Material	Color	Treatment	Source
Facade	Brick		Stretcher Bond	
Structure Component	Material	Feature		Source
Foundation	Brick			
Walls	Brick			
Materials Notes:				

#### WINDOW/DOOR/INTERIOR DATA

Window Location	Aperture Shape	Туре	Lights	Material	
Bay Windows	Rectangular	Dbl-Hung	1/1	Vinyl	
Bay Windows	Rectangular	Fixed	Multi-lite	Unknown	
Facade	Rectangular	Dbl-Hung	1/1	Vinyl	
Door Location	Aperture Shape	Туре	Pamels	Material	
Main Door	Rectangular	Single	Paneled	Wood	

Interior Notes:

#### PLAN/SURVEY/DESIGNATION DATA

Neighborhood: **Capitol Hill** Subdivision: Ward/ANC: Zoning: Contributing:

Survey(s)

Capitol Hill F & G Streets (2010)

Historic District(s)

Designation Event(s)

Level(s) of Investigation

Permit Research **Reconnaissance Survey** 

## **PHOTOS - DIGITIZED**

Caption:

Path:

File:

Date::

Code::

Caption:

Code::

Caption:

Path:

File:

Date::

Code::



Path:	C:\Users\CHRS\Documents\CHRS Databases\F&G Street - 2 to 11th St\Database\Pictures\Square 0809\
File:	406_G_Street_NE_facade_looking_NW.JPG
Date::	Photog:

C:\Users\CHRS\Documents\CHRS

406\_G\_Street\_NE\_rear\_looking\_S.JPG

Databases\F&G Street - 2 to 11th St\Database\Pictures\Square 0809\

Photog:

C:\Users\CHRS\Documents\CHRS Databases\F&G Street - 2 to 11th St\Database\Pictures\Square 0809\

Photog:

R:

R:

R:

Fr:

Fr:



Photo Code	Roll	Frame(s)	Date	Photographer	Caption	
MISCELLANEO	OUS NOTES	DATA				

### **PERMIT DATA**

Permit Issue Date	e Nu	mber	Туре		Remarks			
03/31/1888		1636	Build					
Permit Notes:								
BIBLIOGRAPH	IIC DATA							
Short Citation				Туре	Date	Remarks	 	
Bibliographic Not	es:							
SIGNIFICANCE	E DATA							
Study Unit								
Code C	Criteria							

Date	Individual	Action
3/18/2010	Trieschmann (LVT), Laura	Record Updated
2/24/2010	Dayton (MSD), Maria	Record Updated
2/24/2010	Dayton (MSD), Maria	Record Created

## **ID Number: 0809-0058**

## **BASICS DATA**

ID Number	r: <b>080</b>	09-005	58	Year	Built: 1	1888	Dat	a Source:	Permit	
Number	Extended	d St	reet				Quad	Type of Add	ress	
408		G	Street				NE	Current		
Name(s)						Type of N	Name			
Single Dw	velling, 40	)8 G S	Street, N.E.			Commor	n			
TaxCode1	TaxCoo	de2 T	FaxCode3	Туре		Explain				
0809/0058	3			Square	/Lot	Current				
07.47.10		05/11								
			SE DATA							
Resource		uilding	9			Status	s Cur	rent: Extant		
Desig. Sta	itus: Hi	storic	;			Qualit	ty:			
Purpose:	Re	esider	ntial			Condi	ition:	Good		
Function/L	Jse			Start	So	urce	Stop	S	Source	Explain
Residentia	al (Single	-Fami	ily)	1888	Pe	rmit				Historic/Current
CONSTR		I DAT	A							
Constructio			Sta	art	Source	e S	top	Source		Cost Source
Orig Cons	struction		18	88	Permi	t	-			1500 Permit
Construction	on Event			Associa	ation			Asso	ciated Na	ame
Orig Cons	struction			Builder				Trum	ble & Gi	bson
Orig Cons	struction			Owner				Trum	ble & Gi	bson

**Construction Notes:** 

Constructed with 406 G Street, N.E. from the same permit (#1636).

### **PEOPLE/EVENTS DATA**

Racial Segregation Status:

#### SETTING/SHAPE/SIZE DATA

Surroundings:	Urban	Cross Refere	nce Notes:	
Streetscape:	Intact			
Relate to Othr Bldgs	Attached			
Relate to Street:	Face on Setback Line			
Massing:	Vertical Box/rectang bay			
Footprint:	L-Shaped			
Number Stories:	2			
Bays Wide:	2			
Height:		Outbuilding Type	Contributing Status	
Width:	17			
Depth/Length:	30			
SqFt:				
Volume:				
Lot Width				
Lot Depth/Length:		Outbuilding Notes:		
Lot SqFt:				
Acreage:				
Has Driveway:				

Architectural Style(s)

#### Queen Anne Italianate

Exterior & Architectural Notes:

January 2010: Constructed in 1888 by Trumble & Gibson, this two-story, two-bay dwelling is one of two dwellings constructed from the same permit (#1636). With influences of the Queen Anne style and Italianate style, this dwelling is set on a solid brick foundation. The masonry structure has stretcher-bond brick coursing and includes brick sill courses. A sloped roof with molded and corbeled cornice caps the dwelling. An interior-brick chimney pierces the roof. The façade (south elevation) features a full-height projecting bay with chamfered edges. Window openings on the façade hold single and paired 1/1, double-hung, wood-sash windows with wood sills. All of the openings have segmental brick arches with a molded brick cap. The main entry is located in the western bay of the first story. This opening holds a single-leaf, paneled wood door with single-light transom. A wood-frame glass storm door has been fitted to the opening. The north (rear) elevation of the main block has a 2/2, double-hung, wood-sash window with concrete sill and segmental brick arch and a single-leaf door opening with segmental arch. A two-story, one-bay ell is located on the rear elevation. This brick structure is capped by a shed roof and includes 2/2, double-hung, wood-sash windows with concrete sills and segmental brick arches and a double-leaf French door.

Site Notes:

January 2010: This dwelling is located north of G Street, N.E. and is set back from the brick sidewalk approximately fifteen feet. The west (side) elevation is attached to 406 G Street, N.E. and the east (side) elevation to 410 G Street, N.E. The elevated front yard has a brick retaining wall and includes mature trees and ground covering. A concrete walkway extends from the sidewalk to the main entry. The rear of the property extends north to an alley. The backyard is enclosed by a wood fence.

### NOTABLE FEATURES DATA

Component

Feature

### **EXTERIOR MATERIALS DATA**

Roof Component	Material	Color	Treatment	Source
Sloped	Not Visible		Not Visible	
Wall Component	Material	Color	Treatment	Source
Facade	Brick		Stretcher Bond	
Structure Component	Material	Feature		Source
Foundation	Brick			
Walls	Brick			
Materials Notes:				

#### WINDOW/DOOR/INTERIOR DATA

Window Location	Aperture Shape	Туре	Lights	Material	
2 Flr Windows	Rectangular	Dbl-Hung	1/1	Wood	
Bay Windows	Rectangular	Dbl-Hung	1/1	Wood	
Bay Windows	Rectangular	Dbl-Hung	1/1 Double	Wood	
Door Location	Aperture Shape	Туре	Pamels	Material	
Main Door	Rectangular	Single	Paneled	Wood	

Interior Notes:

#### PLAN/SURVEY/DESIGNATION DATA

Neighborhood: Capitol Hill Subdivision: Ward/ANC: Zoning: Contributing:

Survey(s)

Capitol Hill F & G Streets (2010)

Historic District(s)

Designation Event(s)

Level(s) of Investigation

Permit Research Reconnaissance Survey

## **PHOTOS - DIGITIZED**

Caption:

Path:

File:

Date::

Code::

Caption:



Path:	C:\Users\CHRS\Documents\CHRS Databases\F&G Street - 2 to 11th St\Database\Pictures\Square 0809	١
File:	408_G_Street_NE_facade_looking	_NE.JPG
Date::	Photog:	
Code::	R:	Fr:

C:\Users\CHRS\Documents\CHRS

408\_G\_Street\_NE\_rear\_looking\_S.JPG

Databases\F&G Street - 2 to 11th St\Database\Pictures\Square 0809\

Photog:

C:\Users\CHRS\Documents\CHRS

408\_G\_Street\_NE\_facade\_looking\_N.JPG

R:

Fr:

Databases\F&G Street - 2 to 11th St\Database\Pictures\Square 0809\

Photog:

Caption:

Path:

File:

Date::



Code::	R:	Fr:
Caption:		

Path:	C:\Users\CHRS\Documents\CHRS Databases\F&G Street - 2 to 11th St\Database\Pictures\Square 0809\						
File:	408_G_Street_NE_rear	_looking_	_SW.JPG				
Date::	Photog:						
Code::		R:	Fr:				



PHOTOS - B/	W OR NON-I	DIGITIZE	)					
Photo Code	Roll	Fram	ie(s)	Date	Photogra	apher	Caption	
MISCELLANE		S DATA						
Notes:								
PERMIT DAT	A							
Permit Issue Da	ate	Number	Туре		Remarks			
03/31/1888			Build					
Permit Notes:								
BIBLIOGRAP	HIC DATA							
Short Citation				Туре	Date	Remarks		 _
Bibliographic No	otes:							
SIGNIFICANO	CE DATA							 
Study Unit								
Code	Criteria						_	

Date	Individual	Action
3/18/2010	Trieschmann (LVT), Laura	Record Updated
2/24/2010	Dayton (MSD), Maria	Record Updated
2/24/2010	Dayton (MSD), Maria	Record Created

## **ID Number: 0809-0057**

## **BASICS DATA**

ID Number: 0809-0057	Year	Built: <b>c. 1980</b>	Da	ta Source:	Site V	/isit/Map	
Number Extended Street			Qua	d Type of Add	lress		
410 G Street			NE	Current			
Name(s)		Туре о	of Name	9			
Single Dwelling, 410 G Street, N	I.E.	Comn	non				
TaxCode1 TaxCode2 TaxCode	еЗ Туре	Expla	iin				
0809/0057	Square/	/Lot Curre	ent				
STATUS/PURPOSE/USE DA	ТА						
Resource Type: Building		Sta	atus Cur	rent: Extant			
Desig. Status: Not Historic		Qu	ality:				
Purpose: Residential		Co	ndition:	Good			
Function/Use	Start	Source	Stop	S	Source	Explain	
Residential (Single-Family)	c. 1980	Site Visit/				Historic/Curren	
CONSTRUCTION DATA							
Construction Event	Start	Source	Stop	Source	9	Cost Source	
Orig Construction	c. 1980	Site Visit/Map					
Construction Event	Associa	tion		Asso	ciated N	lame	
Construction Notes:							

## **PEOPLE/EVENTS DATA**

Racial Segregation Status:

#### SETTING/SHAPE/SIZE DATA

Surroundings:	Urban	Cross Reference Notes:		
Streetscape:	Intact			
Relate to Othr Bldgs:	Attached			
Relate to Street:	Face on Setback Line			
Massing:	Vertical Box/rectang bay			
Footprint:	L-Shaped			
Number Stories:	2			
Bays Wide:	2			
Height:		Outbuilding Type	Contributing Status	
Width:				
Depth/Length:				
SqFt:				
Volume:				
Lot Width				
Lot Depth/Length:		Outbuilding Notes:		
Lot SqFt:				
Acreage:				
Has Driveway:	]			

Architectural Style(s)

#### Modern

Exterior & Architectural Notes:

January 2010: This two-story, two-bay single-family dwelling, based on its form and materials, appears to have been constructed c. 1980. Set on a solid foundation, this dwelling has a stretcher-bond brick veneer. The sloped roof has a molded wood cornice and plain fascia board. The façade (south elevation) features a two-story projecting bay. Window openings hold single or paired 1/1, double-hung, vinyl-sash windows with rowlock brick sills and inoperable louvered vinyl shutters. The main entry is located in the eastern bay and holds a single-leaf, paneled wood door with lights.

The north (rear) elevation features a two-story, full-height projection. It is likely that this was an original c. 1985 feature. This concrete-block appendage is partially clad in vinyl siding and capped by a shed roof. Fenestration consists of a single-leaf, metal door, sliding windows, and a sliding-glass door.

Site Notes:

January 2010: This dwelling is located north of G Street, N.E. and is set back from the brick sidewalk approximately fifteen feet. The west (side) elevation is attached to 408 G Street, N.E. and the east (side) elevation to 412 G Street, N.E. The elevated front yard has a brick retaining wall and includes mature shrubs. Brick steps lead from the sidewalk to the main entry, which is flanked by a brick partition wall. The rear of the property extends north to an alley. The backyard is enclosed by a metal fence and includes a concrete parking bay. A second-story wood deck has been constructed on the rear of the dwelling.

#### **NOTABLE FEATURES DATA**

Component

Feature

### EXTERIOR MATERIALS DATA

Roof Component	Material	Color	Treatment	Source	
Sloped	Not Visible		Not Visible		
Wall Component	Material	Color	Treatment	Source	
Facade	Brick		Stretcher Bond		
Structure Component	Material	Feature		Source	
Foundation	Unknown				
Walls	Unknown				
Materials Notes:					

#### WINDOW/DOOR/INTERIOR DATA

Window Location	Aperture Shape	Туре	Lights	Material	
Facade	Rectangular	Dbl-Hung	1/1	Vinyl	
Facade	Rectangular	Dbl-Hung	1/1 Double	Vinyl	
Door Location	Aperture Shape	Туре	Pamels	Material	
Main Door	Rectangular	Single	Paneled	Wood/Glass	

Interior Notes:

## PLAN/SURVEY/DESIGNATION DATA

Neighborhood: Capitol Hill Subdivision: Ward/ANC: Zoning: Historic District(s)

Designation Event(s)

Tuesday, June 25, 2013

Survey(s)

Caption:

Path:

File:

Date:: Code:: Caption:

Path:

File:

Date:: Code:: Caption:

Capitol Hill F & G Streets (2010)

## PHOTOS - DIGITIZED

S - DIGITIZED		
C:\Users\CHRS\Docume Databases\F&G Street - St\Database\Pictures\So 410_G_Street_NE_facao Photog:	2 to 11th Juare 0809	
C:\Users\CHRS\Docume Databases\F&G Street - St\Database\Pictures\So 410_G_Street_NE_facao Photog:	2 to 11th Juare 0809	

Path:	C:\Users\CHRS\Documents Databases\F&G Street - 2 to St\Database\Pictures\Squar	o 11tł	1
File:	410_G_Street_NE_rear_loo	king	_SW.JPG
Date::	Photog:		
Code::		R:	Fr:



Level(s) of Investigation

Permit Research Reconnaissance Survey

## PHOTOS - B/W OR NON-DIGITIZED

Photo Code	Roll	Frame(s)	Date	Photographer	Caption	
MISCELLANEO	US NOTES	DATA				
Notes:						
PERMIT DATA						
Permit Issue Date		Number Type		Remarks		

Permit Notes:				
BIBLIOGRAPHIC DATA				
Short Citation	Туре	Date	Remarks	
Bibliographic Notes:				
SIGNIFICANCE DATA				
Study Unit				
Code Criteria				

Date	Individual	Action
3/18/2010	Trieschmann (LVT), Laura	Record Updated
2/24/2010	Dayton (MSD), Maria	Record Updated
2/24/2010	Dayton (MSD), Maria	Record Created

## **ID Number: 0809-0056**

## **BASICS DATA**

ID Numbe	er: 08	809-00	056	Year	Built: 189	90 Da	ta Source:	Permit	
Number	Extende	d S	Street			Qua	d Type of Ad	dress	
412		C	G Street			NE	Current		
Name(s)					T	ype of Name	9		
Single Dv	velling, 4	12 G	Street, N.E.		С	ommon			
TaxCode1	I TaxCo	de2	TaxCode3	Туре	E	Explain			
0809/0056	6			Square	/Lot (	Current			
STATUS	/PURPC	)SE/	USE DATA						
Resource	Туре: В	uildi	ng			Status Cur	rrent: Extant		
Desig. Sta	atus: H	listor	ic			Quality:			
Purpose:	R	eside	ential			Condition:	Good		
Function/l	Jse			Start	Sourc	e Stop	)	Source	Explain
Residenti	ial (Singl	e-Far	nily)	1890	Perm	it			Historic/Current
CONSTR	RUCTIO	N DA	TA						
Construct				art	Source	Stop	Sourc	е	Cost Source
Orig Con	struction	1	18	90	Permit				1250 Permit
Construct	ion Event	:		Associa	ition		Asso	ciated Na	me
Louthran	& Co.			Builder			Lou	thran & C	0.
Orig Con	struction	1		Owner			Broo	oker, Berr	nard

Construction Notes:

#### **PEOPLE/EVENTS DATA**

Racial Segregation Status:

#### SETTING/SHAPE/SIZE DATA

Surroundings:	Urban	Cross Reference N	otes:
Streetscape:	Intact		
Relate to Othr Bldgs:	Attached		
Relate to Street:	Face on Setback Line		
Massing:	Vertical Box/rectang bay		
Footprint:	L-Shaped		
Number Stories:	2		
Bays Wide:	2	L	
Height:		Outbuilding Type	Contributing Status
Width:	17		
Depth/Length:	30		
SqFt:			
Volume:			
Lot Width			
Lot Depth/Length:		Outbuilding Notes:	
Lot SqFt:			
Acreage:			
Has Driveway:	]		

Architectural Style(s)

#### Queen Anne Italianate

Exterior & Architectural Notes:

January 2010: Constructed in 1890 by Louthran & Co., this two-story, two-bay dwelling is one of two dwellings constructed from the same permit (#1423). This is the only extant dwelling built from that permit. With influences of the Queen Anne style and Italianate style, this dwelling is set on a solid brick foundation. The masonry structure has stretcher-bond brick coursing and includes brick sill courses. A sloped roof with molded and corbeled cornice caps the dwelling. An interior-brick chimney pierces the roof. The façade (south elevation) features a full-height projecting bay with chamfered edges. Window openings on the façade hold 6/6, double-hung, wood-sash windows with rowlock brick sills. The projecting bay features two, sixteen-light landscape windows. All of the openings have segmental brick arches with a molded brick cap. The main entry is located in the western bay of the first story. This opening holds a single-leaf, paneled metal door with rowlock brick sill and segmental arch. Additional details of the main block were not visible from the public right-of-way. A two-story, one-bay ell is located on the rear elevation. This brick structure is capped by a shed roof. The openings have been altered to allow the installation of tall, single-light fixed windows. The openings retain their rowlock brick sills.

#### Site Notes:

January 2010: This dwelling is located north of G Street, N.E. and is set back from the brick sidewalk approximately fifteen feet. The west (side) elevation is attached to 410 G Street, N.E. and the east (side) elevation to 412 G Street, N.E. The elevated front yard has a stone retaining wall and includes mature trees. A stone paver walkway extends from the sidewalk to the main entry. The rear of the property extends north to an alley. The backyard is enclosed by a wood fence.

#### **NOTABLE FEATURES DATA**

Component

Feature

### **EXTERIOR MATERIALS DATA**

Roof Component	Material	Color	Treatment	Source
Sloped	Not Visible		Not Visible	
Wall Component	Material	Color	Treatment	Source
Facade	Brick		Stretcher Bond	
Structure Component	Material	Feature		Source
Foundation	Brick			
Walls	Brick			
Materials Notes:				

#### WINDOW/DOOR/INTERIOR DATA

Window Location	Aperture Shape	Туре	Lights	Material	
2 Flr Windows	Rectangular	Dbl-Hung	6/6	Wood	
Bay Windows	Rectangular	Dbl-Hung	6/6	Wood	
Bay Windows	Rectangular	Fixed	16 Lites	Unknown	
Door Location	Aperture Shape	Туре	Pamels	Material	
Main Door	Rectangular	Single	Paneled	Metal	

Interior Notes:

#### PLAN/SURVEY/DESIGNATION DATA

Neighborhood: **Capitol Hill** Subdivision: Ward/ANC: Zoning: Contributing:

Survey(s)

Capitol Hill F & G Streets (2010)

Historic District(s)

Designation Event(s)

Level(s) of Investigation

Permit Research **Reconnaissance Survey** 

## **PHOTOS - DIGITIZED**

Caption:

Path:

File:

Date::

Code::

Caption:

Caption:

Path:

File:

Date::

Code::

Caption:



Path:	C:\Users\CHRS\Documents\CHRS Databases\F&G Street - 2 to 11th St\Database\Pictures\Square 0809\						
File:	412_G_Street_NE_facade_looking_NE.J	PG					
Date::	Photog:						
Code::	R: Fr:						

C:\Users\CHRS\Documents\CHRS

Databases\F&G Street - 2 to 11th St\Database\Pictures\Square 0809\

Photog:

C:\Users\CHRS\Documents\CHRS

412\_G\_Street\_NE\_facade\_looking\_N.JPG

R:

Fr:

Fr:

R:


Databases\F&G Street - 2 to 11th St\Database\Pictures\Square 0809\

Photog:



Path:	C:\Users\CHRS\Documents\CHRS Databases\F&G Street - 2 to 11th St\Database\Pictures\Square 0809\
File:	412_G_Street_NE_rear_looking_S.JPG
-	

Date:: Photog: Fr: Code:: R:



Path:

File: Date::

Code::



C:\Users\CHRS\Documents\CHRS Databases\F&G Street - 2 to 11th St\Database\Pictures\Square 0809\ 412\_G\_Street\_NE\_rear\_looking\_SW.JPG

Photog:

R:

Fr:

Photo Code	Roll	Fram	e(s)	Date	Photograp	ner	Caption		
MISCELLA	NEOUS NOTES	S DATA							
Notes:								٦	
PERMIT DA	TA								
Permit Issue	Date	Number	Туре		Remarks				
02/12/1890		1423	Build						
Permit Notes	:								
BIBLIOGRA	APHIC DATA								
Short Citation	)		Ту	vpe	Date	Remarks			
Bibliographic	Notes:								
SIGNIFICA	NCE DATA								
Study Unit									
Code	Criteria						-		

Date	Individual	Action
3/18/2010	Trieschmann (LVT), Laura	Record Updated
2/24/2010	Dayton (MSD), Maria	Record Updated
2/24/2010	Dayton (MSD), Maria	Record Created

# **ID Number: 0809-0055**

# **BASICS DATA**

ID Number:	0809-	0055	Year	Built: 1890	Da	ta Source:	Permit	
Number I	Extended	Street			Qua	d Type of Add	ress	
414		G Street			NE	Current		
Name(s)				Туре	of Name	)		
Single Dwe	elling, 414	G Street, N	.E.	Com	mon			
TaxCode1	TaxCode2	2 TaxCode	3 Туре	Expl	lain			
0809/0055			Square	/Lot Cur	rent			
STATUS/	PURPOSE	/USE DAT	A					
Resource T	ype: Buil	ding		S	tatus Cur	rrent: Extant		
Desig. State	us: <b>Hist</b> e	oric		Q	uality:			
Purpose:	Resi	dential		С	ondition:	Good		
Function/Us	se		Start	Source	Stop	S	Source	Explain
Residentia	l (Single-F	amily)	1890	Permit				Historic/Current
CONSTRU		ΑΤΑ						
Constructio			Start	Source	Stop	Source		Cost Source
Orig Const	ruction		1890	Permit				1890 Permit
Constructio	n Event		Associa	ation		Asso	ciated Na	me
Gibson, Lu	ther		Builder	•		Gibs	on, Luthe	er
Orig Const	ruction		Owner			Broo	ker, B.H.	
Constructio	n Notes:							

Constructed with 416 G Street, N.E. from the same permit (#1025).

#### **PEOPLE/EVENTS DATA**

Racial Segregation Status:

Surroundings:	Urban	Cross F	Reference Notes:	
Streetscape:	Intact			
Relate to Othr Bldg	S: Attached			
Relate to Street:	Face on Setback Line			
Massing:	Vertical Box/rectang bay			
Footprint:	L-Shaped			
Number Stories:	2			
Bays Wide:	2			
Height:		Outbuilding Typ	e	Contributing Status
Width:	17			
Depth/Length:	30			
SqFt:				
Volume:				
Lot Width				
Lot Depth/Length:		Outbuilding Note	es:	
Lot SqFt:				
Acreage:				
Has Driveway:				

Architectural Style(s)

#### Queen Anne Italianate

Exterior & Architectural Notes:

January 2010: Constructed in 1890 by Luther Gibson, this two-story, two-bay dwelling is one of two dwellings constructed from the same permit (#1025). With influences of the Queen Anne style and Italianate style, this dwelling has a rectangular form with a rear ell. Set on a solid brick foundation, this masonry structure has stretcher-bond brick coursing with brick sill courses. A sloped roof with molded and corbeled cornice caps the dwelling. An interior-brick chimney pierces the roof. The façade (south elevation) features a full-height projecting bay with chamfered edges. Window openings on the façade have single and paired 1/1, double-hung, vinyl-sash windows with concrete sills. All of the openings have segmental brick arches with a molded brick cap. The main entry is located in the western bay of the first story. This opening holds a single-leaf, paneled wood door with single-light transom. The north (rear) elevation of the main block has a 1/1, double-hung, vinyl-sash windows with concrete sills and segmental brick arch. A two-story, one-bay ell is located on the rear elevation. This brick structure is capped by a shed roof and includes a 6/6, double-hung, wood-sash window with concrete sill set in a narrow, square-edge wood surround and a single-leaf French door.

Site Notes:

January 2010: This dwelling is located north of G Street, N.E. and is set back from the brick sidewalk approximately fifteen feet. The west (side) elevation is attached to 412 G Street, N.E. and the east (side) elevation to 416 G Street, N.E. The elevated front yard slopes to the south and has a brick retaining wall. A brick walkway extends from the sidewalk to the main entry. The rear of the property extends north to an alley. The backyard is enclosed by a wood fence.

# NOTABLE FEATURES DATA

Component

Feature

# **EXTERIOR MATERIALS DATA**

Roof Component	Material	Color	Treatment	Source	
Sloped	Not Visible		Not Visible		
Wall Component	Material	Color	Treatment	Source	
Facade	Brick	Brick Stretcher Bond			
Structure Component	Material	Feature		Source	
Foundation	Brick				
Walls	Brick				
Materials Notes:					

### WINDOW/DOOR/INTERIOR DATA

Window Location	Aperture Shape	Туре	Lights	Material	
2 Flr Windows	Rectangular	Dbl-Hung	1/1	Vinyl	
Bay Windows	Rectangular	Dbl-Hung	1/1	Vinyl	
Bay Windows	Rectangular	Dbl-Hung	1/1 Double	Vinyl	
Door Location	Aperture Shape	Туре	Pamels	Material	
Main Door	Rectangular	Single	Paneled	Wood	
Notable Interior Plar	n(s)	1	Notable Interior Feature(s)		

Interior Notes:

# PLAN/SURVEY/DESIGNATION DATA

Neighborhood: Capitol Hill Subdivision: Historic District(s)

Ward/ANC: Zoning: Contributing:

Survey(s)

Capitol Hill F & G Streets (2010)

Designation Event(s)

Level(s) of Investigation

Permit Research Reconnaissance Survey

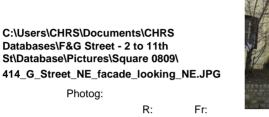
# **PHOTOS - DIGITIZED**

Caption:

Path:

File:

Date::



R:

Fr:

Code:: Caption:

Code::

Caption:



1 1 1

Path:	C:\Users\CHRS\Documents\CHRS Databases\F&G Street - 2 to 11th St\Database\Pictures\Square 0809\
File:	414_G_Street_NE_facade_looking_NW.JPG
Date::	Photog:

Path:	C:\Users\CHRS\Docum Databases\F&G Street St\Database\Pictures\S	- 2 to 11th	
File:	414_G_Street_NE_rear	_looking_S	.JPG
Date::	Photog:		
Code::		R:	Fr:



	PHOTOS -	B/W OR NON-D	IGITIZED
--	----------	--------------	----------

Photo Code	Roll	Frame(s)	Date	Photographer	Caption	
MISCELLANEOU	JS NOTES	DATA				
Notes:						]
PERMIT DATA						
Permit Issue Date		Number Type		Remarks		

10/27/1890	1	025 Build				
Permit Notes						
BIBLIOGRA	PHIC DATA					
Short Citation		1	Гуре	Date	Remarks	
Bibliographic	Notes:					
SIGNIFICA						
Study Unit						
Code	Criteria					

Date	Individual	Action
3/18/2010	Trieschmann (LVT), Laura	Record Updated
2/24/2010	Dayton (MSD), Maria	Record Updated
2/24/2010	Dayton (MSD), Maria	Record Created

# **ID Number: 0809-0816**

# **BASICS DATA**

ID Number:	0809-	0816	Year	Built: 1890	) Da	ta Source:	Permit	
Number Ex	tended	Street			Qua	d Type of Add	dress	
416		G Street			NE	Current		
Name(s)				Ту	pe of Name	)		
Single Dwell	ling, 416	G Street, I	N.E.	Co	mmon			
TaxCode1	TaxCode2	2 TaxCod	еЗ Туре	E	kplain			
0809/0816			Square	/Lot C	urrent			
STATUS/PI			тл					
Resource Ty			I A		Status Cur	rent: Extant		
Desig. Status		•			Quality:			
Purpose:	Resi	dential			Condition:	Good		
Function/Use	•		Start	Source	Stop		Source	Explain
Residential (	Single-F	amily)	1890	Permit				Historic/Current
CONSTRU		ΑΤΑ						
Construction			Start	Source	Stop	Source	e	Cost Source
Orig Constru	uction		1890	Permit				2000 Permit
Construction	Event		Associa	ation		Asso	ciated Na	ame
Orig Constru	uction		Builde	r		Gibs	on, Luth	er
Orig Constru	uction		Owner			Broo	oker, B.H.	
Construction	Notes:							
Constructed	with 414	G Street,	N.E. from t	he same pe	rmit (#102	5).		

### **PEOPLE/EVENTS DATA**

Racial Segregation Status:

Surroundings:	Urban	Cross Re	eference Notes:	
Streetscape:	Intact			
Relate to Othr Bldg	s: Attached (1 side)			
Relate to Street:	Face on Setback Line			
Massing:	Vertical Box/rectang bay			
Footprint:	Rectangular			
Number Stories:	2			
Bays Wide:	2			
Height:		Outbuilding Type		Contributing Status
Width:	17			
Depth/Length:	30			
SqFt:				
Volume:				
Lot Width				
Lot Depth/Length:		Outbuilding Notes	s:	
Lot SqFt:				
Acreage:				
Has Driveway:				

Architectural Style(s)

#### Queen Anne Italianate

Exterior & Architectural Notes:

January 2010: Constructed in 1890 by Luther Gibson, this two-story, two-bay dwelling is one of two dwellings constructed from the same permit (#1025). With influences of the Queen Anne style and Italianate style, this dwelling has a rectangular form with a rear ell. Set on a solid brick foundation, this masonry structure has stretcher-bond brick coursing with brick sill courses. A sloped roof with molded and corbeled cornice caps the dwelling. An interior-brick chimney pierces the roof of the rear ell. The façade (south elevation) features a full-height projecting bay with chamfered edges. Window openings on the façade contain 1/1, double-hung, vinyl-sash windows with wood sills. The projecting bay features two multi-light fixed landscape windows. All of the openings have segmental brick arches with a molded brick cap. The main entry is located in the western bay of the first story. This opening holds a single-leaf, paneled wood door with single-light transom. The east (side) elevation has been parged and has no window or door openings. The north (rear) elevation of the main block has a 1/1, double-hung, vinyl-sash windows with concrete sills and segmental brick arches. A two-story, one-bay ell is located on the rear elevation. This brick structure is capped by a shed roof and includes 1/1, double-hung, vinyl-sash windows with concrete sills and rector and includes 1/1, double-hung, vinyl-sash windows with concrete segmental arches. Additional details were not visible from the public right-of-way.

#### Site Notes:

January 2010: This dwelling is located north of G Street, N.E. and is set back from the brick sidewalk approximately fifteen feet. The west (side) elevation is attached to 414 G Street, N.E. The elevated front yard slopes to the south and has been terraced with stone and wood retaining walls. Mature shrubs mark the front yard. A brick walkway extends from the sidewalk to the main entry. The rear of the property extends north to an alley. The backyard is enclosed by a wood fence.

#### **NOTABLE FEATURES DATA**

Component

Feature

#### **EXTERIOR MATERIALS DATA**

Roof Component	Material	Color	Treatment	Source
Sloped	Not Visible		Not Visible	
Wall Component	Material	Color	Treatment	Source
Facade	Brick		Stretcher Bond	
Structure Component	Material	Feature		Source
Foundation	Brick			
Walls	Brick			
Materials Notes:				

#### WINDOW/DOOR/INTERIOR DATA

Window Location	Aperture Shape	Туре	Lights	Material	
2 Flr Windows	Rectangular	Dbl-Hung	1/1	Vinyl	
Bay Windows	Rectangular	Dbl-Hung	1/1	Vinyl	
Bay Windows	Rectangular	Fixed	Multi-lite	Unknown	
Door Location	Aperture Shape	Туре	Pamels	Material	
Main Door	Rectangular	Single	Paneled	Wood	

Interior Notes:

#### PLAN/SURVEY/DESIGNATION DATA

Neighborhood:	Capitol Hill	Historic District(s)	
Subdivision:			
Ward/ANC:			
Zoning:		Designation Event(s)	
Contributing:			
Survey(s)		Level(s) of Investigation	
Capitol Hill F &	G Streets (2010)	Permit Research	
		Reconnaissance Survey	
PHOTOS - DIG	SITIZED		

Caption:

Path:	C:\Users\CHRS\Docume Databases\F&G Street - 2 St\Database\Pictures\Sq	2 to 11th	
File:	416_G_Street_NE_facad	e_looking	_N.JPG
Date::	Photog:		
Code::		R:	Fr:

Caption:

Path:	C:\Users\CHRS\Docume Databases\F&G Street - St\Database\Pictures\Sc	2 to 11th	
File:	416_G_Street_NE_facad	le_looking	_NE.JPG
Date::	Photog:		
Code::		R:	Fr:

Caption:

Path:	C:\Users\CHRS\Docum Databases\F&G Street St\Database\Pictures\S	- 2 to 11th	
File:	416_G_Street_NE_faca	de_looking	_NW.JPG
Date::	Photog:		
Code::		R:	Fr:

Caption:

Path:	Datab	ases\F8	G Str	eet -	ents\CHRS 2 to 11th quare 0809	
File:	416_0	G_Street	_NE_	rear_	looking_S	.JPG
Date::		F	hotog	<b>j</b> :		
Code::					R:	Fr:

Caption:
----------



 Path:
 C:\Users\CHRS\Documents\CHRS Databases\F&G Street - 2 to 11th St\Database\Pictures\Square 0809\

 File:
 416\_G\_Street\_NE\_rear\_looking\_SW.JPG

 Date::
 Photog:

 Code::
 R:
 Fr:

Caption:

Path:	Databases St\Databa	s\F&G Stree se\Pictures	ments\CHRS et - 2 to 11th \Square 0809\					
File:	416_G_5t		le_looking_W.J	PG				
Date:: Code::		Photog:	R:	Fr:				
рното	OS - B/W C	R NON-DI	GITIZED					
Photo C	Code	Roll	Frame(s)	Date	Photogra	pher	Caption	
MISCE		S NOTES	DATA					
Notes:								
PERM	T DATA							
Permit I	ssue Date		Number Type		Remarks			
10/27/1	890		1025 Build					
Permit I	Notes:							
BIBLIC	OGRAPHIC	DATA						
Short C	itation			Туре	Date	Remarks		
Bibliogra	aphic Notes:							
SIGNI		ΔΑΤΑ						
Study U	Init							
Code	Crite	eria						
							_	

Date	Individual	Action
3/18/2010	Trieschmann (LVT), Laura	Record Updated
2/24/2010	Dayton (MSD), Maria	Record Updated
2/24/2010	Dayton (MSD), Maria	Record Created

# **ID Number: 0809-0068**

# **BASICS DATA**

ID Number: 0809-0068	Year	Built: <b>1946</b>	Dat	a Source: Permi	t
Number Extended Street			Quad	Type of Address	
709 4th Str	eet		NE	Current	
Name(s)		Туре	of Name		
Church, 709 4th Street, N.E.		Com	mon		
Holy Trinity Episcopal Churc	h	Histo	oric		
Northeast Holy Trinity Churc	h	Curr	ent		
TaxCode1 TaxCode2 TaxC	ode3 Type	Exp	lain		
0809/0068	Square	/Lot Cur	rent		
STATUS/PURPOSE/USE I	DATA				
Resource Type: Building				ent: Extant	
Desig. Status: Historic			uality:	- ·	
Purpose: Church		C	ondition:	Good	
Function/Use	Start	Source	Stop	Source	Explain
Church/Sunday School	1946	Permit			Historic/Current
CONSTRUCTION DATA					
Construction Event	Start	Source	Stop	Source	Cost Source
Orig Construction	1946	Permit			20000 Permit
Construction Event	Associa	tion		Associated N	lame
Orig Construction	Owner			Northeast H	oly Trinity Church
Vaughn, R.	Archite	ct		Vaughn, R.	
Construction Notes:					

Racial Segregation Status:

Surroundings:	Urban	Cross Refere	nce Notes:
Streetscape:	Intact		
Relate to Othr Bldgs:	Freestanding		
Relate to Street:	Front Yard w/ Setback		
Massing:	Block with Tower(s)		
Footprint:	Rectangular (w/ side bays)		
Number Stories:	1 plus basement		
Bays Wide:	3		
Height:		Outbuilding Type	Contributing Status
Width:			
Depth/Length:			
SqFt:			
Volume:			
Lot Width			
Lot Depth/Length:		Outbuilding Notes:	
Lot SqFt:			
Acreage:			
Has Driveway:			

# STYLE/EXTERIOR DATA

#### Architectural Style(s)

#### **Gothic Revival**

#### Exterior & Architectural Notes:

January 2010: Constructed in 1946 and opened in 1947, this Gothic Revival-style church is one story in height and threebays wide. A one-bay addition was added to the north (side) elevation. Set on a solid concrete foundation, this concrete structure has six-course, American-bond brick coursing. A front-gabled roof caps the church and includes a raking wood cornice. A brick parapet wall extends down the south (side) elevation. The façade (west elevation) features a projecting central bay which extends to form a four-sided bell tower topped by a cross. Each face of the projecting bell tower features louvered vents set in pointed arch openings with concrete arches. The tower is flanked by sloped brick parapet walls which are anchored by brick corner pilasters. The parapet walls, pilasters, and bell tower have concrete coping. Fenestration of the façade consists of a double-leaf, metal-frame glass door with concrete lug lintel located in the central projecting bay. Above this opening is a metal sign and a 1/1, double-hung, wood-sash stained-glass window with concrete sill. Flanking the projecting bay are tall pointed arch stained-glass windows. This openings have rowlock brick sills and concrete arches. Panels of soldier brick highlight the area beneath the openings. This decorative element is also found on the projecting central bay. The south (side) elevation has four basement openings and four first-story features pointed arch stained-glass windows set in rectangular openings with rowlock brick sills and soldier-brick jack arches. Additions have been constructed on the north (side) and east (rear) elevations.

The east (rear) elevation has a one-story, full-width addition. Based on its form and materials, this addition appears to have been constructed c. 1955 and replaced an earlier addition. The current addition is capped by a shed roof with plain fascia board and a brick parapet wall along the south and north elevations. An exterior brick chimney is located on the east (rear) elevation of the addition. Fenestration consists of 1/1, double-hung, vinyl-sash windows with rowlock brick sills and a porthole with rowlock brick surround.

The north (side) elevation has a one-story addition, which based on its form and materials, appears to have been constructed c. 1965. This addition has six-course, American-bond brick coursing and is capped by a shed roof obscured from view by a brick parapet wall. Like the main block, the addition has a concrete coping along the parapet wall and a brick corner pilaster. Fenestration of the façade (west) elevation consists of a tall pointed arch stained-glass window. Similar to the façade of the main block, this opening has a rowlock brick sill with a panel of soldier bricks beneath and a concrete arch. The north (side) elevation of the addition has pointed arch stained-glass windows set in rectangular openings with rowlock brick sills and soldier-brick jack arches. A single-leaf door is accessed via a concrete handicapped ramp with metal railing or concrete steps.

A third addition is located on the north (side) elevation of the rear addition. Based on its form and materials, this addition appears to have been constructed c. 1975. The addition has a stretcher-bond brick veneer and shed roof with plain fascia board and brick parapet wall along the north (side) elevation. Fenestration consists of a 6/6, double-hung, wood-sash window with rowlock brick sill.

#### Site Notes:

January 2010: This church is located east of 4th Street, N.E. and is set back from the brick and concrete sidewalk approximately twenty feet. This detached building fronts a paved alley to the south and to the east. The level lot has a grassy front yard with mature shrubs enclosed with a milled point fence. A brick sign is located in the front yard as well. Brick steps covered with carpet provide access to the main entry along 4th Street, N.E. A handicapped ramp is located in the north end of the property providing access from 4th Street, N.E. to the north (side) elevation of the church. The rear of the property is enclosed by a chain-link security fence.

# **NOTABLE FEATURES DATA**

Component
-----------

Feature

# **EXTERIOR MATERIALS DATA**

Material	Color	Treatment	Source	
Not Visible		Not Visible		
Material	Color	Treatment	Source	
Brick		American Bond		
Material	Feature		Source	
Concrete Block				
Concrete Block				
	Not Visible Material Brick Material Concrete Block	Not VisibleMaterialColorBrickMaterialFeatureConcrete Block	Not Visible     Not Visible       Material     Color     Treatment       Brick     American Bond       Material     Feature       Concrete Block	Not Visible     Not Visible       Material     Color     Treatment     Source       Brick     American Bond       Material     Feature     Source       Concrete Block     Visible

# WINDOW/DOOR/INTERIOR DATA

Window Location	Aperture Shape	Туре	Lights	Material	
Facade	Pointed-Arched	Fixed	Stained	Unknown	
Facade	Rectangular	Dbl-Hung	Stained	Wood	
Door Location	Aperture Shape	Туре	Pamels	Material	
Main Door	Rectangular	Double	Full Glass	Metal/Glas	
Notable Interior Plan(s)			Notable Interior Feature(s)		

Interior Notes:

### PLAN/SURVEY/DESIGNATION DATA

Neighborhood: Subdivision:	Capitol Hill	Historic District(s)	
Ward/ANC:			
Zoning:		Designation Event(s)	
Contributing:			
Survey(s)		Level(s) of Investigation	
Capitol Hill F & C	S Streets (2010)	Permit Research	
		Reconnaissance Survey	

# PHOTOS - DIGITIZED


Caption:
----------

Path:

File:

Date::

Code::



Caption:

Path:



	Databases\F&G Street - St\Database\Pictures\S		)/
File:	709_4th_Street_NE_fac	ade_looki	ng_SE.JPG
Date::	Photog:		
Code::		R:	Fr:

C:\Users\CHRS\Documents\CHRS

C:\Users\CHRS\Documents\CHRS Databases\F&G Street - 2 to 11th St\Database\Pictures\Square 0809\

Photog:

Fr:

R:

Caption:



Path:	C:\Users\CHRS\Docume Databases\F&G Street - 2 St\Database\Pictures\Sq	2 to 11th	
File:	709_4th_Street_NE_rear	_looking	NW.JPG
Date::	Photog:		
Code::		R:	Fr:

Caption:

Path:	C:\Users\CHRS\Docume Databases\F&G Street - St\Database\Pictures\Sq	2 to 11th	
File:	709_4th_Street_NE_rear	_looking_	SW.JPG
Date::	Photog:		
Code::		R:	Fr:

Caption:

Path:	C:\Users\CHRS\Documents\C Databases\F&G Street - 2 to 1 St\Database\Pictures\Square	11th
File:	709_4th_Street_sign_looking	_NE.JPG
Date::	Photog:	
Code::	R	: Fr:

PHOTOS - B/W	OR NON-	DIGITIZE	)					
Photo Code	Roll	Fram	ie(s)	Date	Photogra	pher	Caption	
MISCELLANEO	US NOTE	S DATA						
Notes:								
PERMIT DATA								 
Permit Issue Date		Number	Туре		Remarks			
10/16/1946		289752						_
Permit Notes:								
BIBLIOGRAPHI	C DATA							
Short Citation				Туре	Date	Remarks		_
Bibliographic Note	s:							
SIGNIFICANCE	DATA							
Study Unit								
Code Ci	iteria						_	

Date	Individual	Action
3/3/2010	Dayton (MSD), Maria	Record Updated
3/3/2010	Dayton (MSD), Maria	Record Created

# **ID Number: 0809-0051**

# **BASICS DATA**

ID Numbe	er: 0	809-0	051	Year Bu	uilt: <b>1886</b>	Da	ta Source:	Permit		
Number	Extend	led	Street			Qua	d Type of Add	ress		
700		:	5th Street			NE	Current			
Name(s)					Туре	e of Name	9			
Single D	welling,	700 5	th Street, N.	E.	Con	nmon				
TaxCode	1 TaxC	ode2	TaxCode3	Туре	Exp	olain				
0809/005	1			Square/L	ot Cui	rrent				
STATUS	S/PURP	OSE/	USE DATA							
Resource	Туре:	Buildi	ing		S	Status Cu	rrent: Extant			
Desig. Sta	atus:	Histo	ric		C	Quality:				
Purpose:	I	Resid	ential		C	Condition:	Good			
Function/	Use			Start	Source	Stop	S	Source	Explain	
Resident	ial (Sing	gle-Fa	mily)	1886	Permit				Historic/Current	
CONSTR	RUCTIC	DN DA	ATA							
Construct	ion Ever	nt	S	tart S	Source	Stop	Source		Cost Source	

Construction Event	Start	Source	Stop	Source	Cost Source
Rear Addition	pre 1928	Site Visit/Map			
Addition (Top)	pre 1928	Site Visit/Map			
Addition (Side)	pre 1904	Site Visit/Map			
Orig Construction	1886	Permit			1400 Permit
Construction Event	Associa	ation		Associated N	lame
Barr, Robert	Builde	r		Barr, Robert	1
Orig Construction	Owner			Kober, Mary	С.
Construction Notes:					

# **PEOPLE/EVENTS DATA**

Racial Segregation Status:

Surroundings:	Urban	Cross R	eference Notes:	
Streetscape:	Intact			
Relate to Othr Bldgs:	Freestanding			
Relate to Street:	Front Yard w/ Setback			
Massing:	Vertical Block			
Footprint:	Rectangular (w/ additions)			
Number Stories:	2			
Bays Wide:	5			
Height:		Outbuilding Type	Э	Contributing Status
Width:	16			
Depth/Length:	37			
SqFt:				
Volume:				
Lot Width				
Lot Depth/Length:		Outbuilding Note	es:	
Lot SqFt:				
Acreage:				
Has Driveway:				

# STYLE/EXTERIOR DATA

Architectural Style(s)

#### Italianate

#### Exterior & Architectural Notes:

January 2010: Constructed in 1886 by Robert Barr, this Italianate-style single-family dwelling has a rectangular form. Set on a solid brick foundation, this two-story, five-bay masonry structure has been parged. The sloped roof is obscured by a parged parapet wall with corbelling. The façade (east elevation) features two-story, one-bay projection. This bay has chamfered corners and extends approximately two feet beyond the parapet of the main block. Located on the first story of the projection is the main entry composed of a single-leaf, paneled wood door with eight-light transom and three-light sidelights set in a narrow, square-edge wood surround. Sheltering the main entry is a one-story, one-bay porch. The porch has a front-gabled roof of tin with an open pediment and cornice returns. Tuscan columns set on a stone landing support the porch. The segmentally arched window openings hold 2/2, double-hung, wood-sash windows with concrete sills. A projecting string extends between the first- and second-story openings. The north (side) elevation has three window openings.

The south (side) elevation has a two-story, one-bay addition. Based on Sanborn Fire Insurance Company maps, the first story of this addition was completed by 1904 and may be original (though its form suggest against this). The second story, which has a slightly smaller footprint, was completed by 1928. The addition has been parged and is capped by a shed roof with thin overhanging eaves. Fenestration consists of paired and triple openings with 2/2, double-hung, wood-sash windows. The first-story openings have parged sills and are set in narrow, square-edge wood surrounds. The second-story openings have square-edge wood surrounds.

The west (rear) elevation features a two-story, two-bay deep addition. Based on Sanborn Fire Insurance Company maps, this addition was completed between 1904 and 1928. The first story originally served as a garage. Parged, this addition has a shed roof. Fenestration of the addition was only evident on the north (side) elevation. The first story has a 2/2, double-hung, wood-sash window with a concrete sill set in a narrow, square-edge wood surround and a single-leaf, paneled wood door with single-light transom. The door opening is sheltered by a shed-roof porch supported by a wood post set on a wood platform. A wood-frame projection extends off the main block approximately three feet. A single-leaf, paneled wood door is located on the west elevation of this projection. The second story of the rear addition is pierced by two segmentally arched window openings with 2/2, double-hung, wood-sash windows and concrete sills set in narrow, square-edge wood surrounds.

#### Site Notes:

January 2010: This single-family dwelling is located on a large corner lot northwest of the intersection of 5th Street, NE and G Street, NE. Thoroughly landscaped, this level, grassy lot features mature and immature trees, shrubs, and foundation plantings. A stone retaining wall extends along 5th Street and G Street and along the asphalt alley north of the dwelling. The asphalt alley provides access to a concrete parking bay northwest of the dwelling. A parged privacy wall with rounded top is located south of the dwelling and encloses a brick patio. The western boundary of the property is lined by a wood fence.

#### **NOTABLE FEATURES DATA**

Component

Feature

# **EXTERIOR MATERIALS DATA**

Roof Component	Material	Color	Treatment	Source	
Sloped	Not Visible		Not Visible		
Wall Component	Material	Color	Treatment	Source	
Facade	Brick		Parged		
Structure Component	Material	Feature		Source	
Foundation	Brick				
Walls	Brick				
Materials Notes:					

# WINDOW/DOOR/INTERIOR DATA

Aperture Shape	Туре	Lights	Material	
Segmental-Arched	Dbl-Hung	2/2	Wood	
Aperture Shape	Туре	Pamels	Material	
Rectangular	Single	Paneled	Wood	
U	<b>U</b>		Wood	
	Segmental-Arched Aperture Shape Rectangular	Segmental-ArchedDbl-HungAperture ShapeTypeRectangularSingle	Segmental-ArchedDbl-Hung2/2Aperture ShapeTypePamelsRectangularSinglePaneled	Segmental-ArchedDbl-Hung2/2WoodAperture ShapeTypePamelsMaterial

Interior Notes:

# PLAN/SURVEY/DESIGNATION DATA

Neighborhood: Subdivision:	Capitol Hill	Historic District(s)		
Ward/ANC:				
Zoning:		Designation Event(s)		
Contributing:				
Survey(s)		Level(s) of Investigation		
Capitol Hill F & G Streets (2010)		Permit Research		

# **PHOTOS - DIGITIZED**

Caption:

Path: File:	C:\Users\CHRS\Docume Databases\F&G Street - St\Database\Pictures\Sc 700_5th_Street_NE_faca	2 to 11th Juare 0809	Ν	
Date::	Photog:		-	
Code::		R:	Fr:	



**Reconnaissance Survey** 



Path:	th: C:\Users\CHRS\Documents\CHRS Databases\F&G Street - 2 to 11th St\Database\Pictures\Square 0809\						
File:	700_5th_Street_NE_faca	de_looki	ng_SW.JPG				
Date::	Photog:						
Code::		R:	Fr:				

Caption:



Date:: Photog: Code:: R: Fr:	Path: File:	C:\Users\CHRS\Docume Databases\F&G Street - St\Database\Pictures\Sc 700_5th_Street_NE_rear E.JPG	2 to 11th Juare 0809	9/	N
Code:: R: Fr:	Date::	Photog:			
	Code::		R:	Fr:	





Path: File:	C:\Users\CHRS\Docum Databases\F&G Street St\Database\Pictures\S 700_5th_Street_NE_rea E.JPG	- 2 to 11th quare 0809	9\	S
Date::	Photog:			
Code::		R:	Fr:	

Caption:

Path:	C:\Users\CHRS\Documents\/ Databases\F&G Street - 2 to St\Database\Pictures\Square	11th	
File:	700_5th_Street_NE_south_e	levati	on.JPG
Date::	Photog:		
Code::	F	र:	Fr:

# PHOTOS - B/W OR NON-DIGITIZED

oto Code Roll Frame(s) Date Photographer Caption
--

# **MISCELLANEOUS NOTES DATA**

Notes:

PERMIT DAT	Α								
Permit Issue Da	ate	Number	Туре		Remarks				
07/10/1886		0080	Build						
Permit Notes:									
BIBLIOGRAP	HIC DATA								
Short Citation				Туре	Date	Remarks		 	
Bibliographic No	otes:							 	
SIGNIFICANO	E DATA								
Study Unit									
Code	Criteria						-		

Date	Individual	Action
3/3/2010	Dayton (MSD), Maria	Record Updated
3/3/2010	Dayton (MSD), Maria	Record Created

# **ID Number: 0809-0050**

# **BASICS DATA**

ID Number	<b>0809-</b>	0050	Year Built:	1931	Da	ta Source:	Permit
Number	Extended	Street			Qua	d Type of Add	dress
708		5th Street			NE	Current	
Name(s)				Туре о	f Name	•	
Flat, 708 5	th Street, N	I.E.		Comm	on		
TaxCode1	TaxCode2	2 TaxCode3	Туре	Explai	n		
0809/0050			Square/Lot	Curre	nt		_

# STATUS/PURPOSE/USE DATA

Resource Type:	Building		Sta	atus Currer	nt: Extant	
Desig. Status:	Historic		Qu	ality:		
Purpose:	Residential		Co	ndition:	Good	
Function/Use		Start	Source	Stop	Source	Explain
Residential (Mu	ulti-Family)	1931	Permit			Historic/Current

# **CONSTRUCTION DATA**

Construction Event	Start	Source	Stop	Source	Cost Source	
Orig Construction	1931	Permit			6000 Permit	
Construction Event	Asso	ciation		Associated	Name	
Orig Construction	Archi	tect		Santmyers	, George T.	
Orig Construction	Build	er		Sullivan Bros.		
Orig Construction	Owne	er		Sullivan B	ros.	
Construction Notes:	Owne	er		Sullivan B	ros.	

#### **PEOPLE/EVENTS DATA**

Racial Segregation Status:

### SETTING/SHAPE/SIZE DATA

Surroundings:	Urban	Cross Referer	nce Notes:
Streetscape:	Intact		
Relate to Othr Bldgs:	Attached (1 side)		
Relate to Street:	Face on Setback Line		
Massing:	Vertical Block		
Footprint:	Rectangular		
Number Stories:	2		
Bays Wide:	2	<u> </u>	
Height:		Outbuilding Type	Contributing Status
Width:	19		
Depth/Length:	46		
SqFt:			
Volume:			
Lot Width			
Lot Depth/Length:		Outbuilding Notes:	
Lot SqFt:			
Acreage:			
Has Driveway:			
		L	

Tuesday, June 25, 2013

Architectural Style(s)

#### Neoclassical

Exterior & Architectural Notes:

January 2010: Constructed in 1931 by the Sullivan Brothers following the design of architect George T. Santmyers, this two-story, two-bay, multi-family dwelling has elements of the Neo Classical style. Set on a solid brick foundation, this brick structure has eight-course American-bond brick coursing on the façade (east elevation). A sloped roof caps the dwelling and features a brick parapet wall with concrete coping along the façade and south (side) elevation. An exterior-side brick chimney extends from the south elevation. The northern bay of the first story holds a single-leaf, paneled wood door with six lights and a three-light transom. The concrete Neo Classical-style door surround is composed of engaged fluted pilasters supporting a monumental frieze, cornice, and pediment. The southern bay holds paired 1/1, double-hung, vinyl-sash windows with 6/6 and 4/4 false muntins. All of the window openings have concrete sills and (side) elevation projects slightly to form a defined southeast corner of the building. Fenestration of the south elevation consists of 1/1, double-hung, vinyl-sash windows with 6/6 false muntins and rowlock brick sills.

A two-story, full-width addition is located on the west (rear) elevation. Based on its form and materials, as well as its documentation on the 1960 Sanborn Fire Insurance Company map, it appears that this addition was completed c. 1950. The addition is clad in vinyl and capped by a shed roof. The roof has thin overhanging eaves with thin scrolled eaves brackets. Fenestration consists of three-light vinyl sliding windows and single-leaf paneled metal doors with fanlights. A metal spiral stair provides access to a second-story door opening.

#### Site Notes:

January 2010: This single-family dwelling is located on the west side of 5th Street, N.E. and is set back from the concrete sidewalk approximately fifteen feet. The north (side) elevation of the dwelling is attached to 710 5th Street, N.E. while the south (side) elevation fronts an asphalt driveway. An alley is located west of the property. The elevated front yard has a brick retaining wall and mature trees and shrubs. A concrete walkway extends from the sidewalk to concrete and brick steps with metal railing to provide access to the main entry. The backyard is enclosed by a wood fence and includes a mature tree. A concrete parking bay partially enclosed by a chain-link fence is located in the western end of the property.

#### **NOTABLE FEATURES DATA**

Component Feature

#### **EXTERIOR MATERIALS DATA**

Roof Component	Material	Color	Treatment	Source	
Sloped	Not Visible		Not Visible		
Wall Component	Material	Color	Treatment	Source	
Facade	Brick		American Bond		
Structure Component	Material	Feature		Source	
Foundation	Brick				
Walls	Brick				
Materials Notes:					

#### WINDOW/DOOR/INTERIOR DATA

Notable Interior Plan(s)			Notable Interior Feature(s)			
Main Door	Rectangular	Single	Paneled	Wood/Glass		
Door Location	Aperture Shape	Туре	Pamels	Material		
2 FIr Windows	Tripartite	Dbl-Hung	1/1	Vinyl		
1 FIr Windows	Rectangular	Dbl-Hung	1/1 Double	Vinyl		
Window Location	Aperture Shape	Туре	Lights	Material		

# PLAN/SURVEY/DESIGNATION DATA

		Reconnaissance Survey	
Capitol Hill F &	G Streets (2010)	Permit Research	
Survey(s)		Level(s) of Investigation	
Contributing:			
Zoning:		Designation Event(s)	
Ward/ANC:			
Subdivision:			
Neighborhood:	Capitol Hill	Historic District(s)	

# **PHOTOS - DIGITIZED**

Caption:

Path:	C:\Users\CHRS\Documents\ Databases\F&G Street - 2 to St\Database\Pictures\Square	11th	
File:	708_5th_Street_NE_facade_	lookir	ng_SW.JPG
Date::	Photog:		
Code::	F	र:	Fr:

Path:	C:\Users\CHRS\Document Databases\F&G Street - 2 St\Database\Pictures\Squ	to 11th	١		
File:	708_5th_Street_NE_facad	e_lookin	g_W.JPG		
Date::	Photog:				
Code::		R:	Fr:		

Caption:

Path:	C:\Users\CHRS\Document Databases\F&G Street - 2 t St\Database\Pictures\Squa	o 11th	
File:	708_5th_Street_NE_rear_le	ooking	_SE.JPG
Date::	Photog:		
Code::		R:	Fr:

PHOTOS - B/W OR NON-DIGITIZED									
Photo Code	Roll	Frame(s)	Date	Photographer	Caption				

# MISCELLANEOUS NOTES DATA

Notoc	
INOLES.	•

# PERMIT DATA

Permit Issue Date	Number	Туре		Remarks			
12/15/1931	149067	Build					-
Permit Notes:							
BIBLIOGRAPHIC DATA							]
Short Citation			Туре	Date	Remarks		-
Bibliographic Notes:							]
SIGNIFICANCE DATA							]
Study Unit							
Code Criteria						-	

Date	Individual	Action
3/3/2010	Dayton (MSD), Maria	Record Updated
3/3/2010	Dayton (MSD), Maria	Record Created

# **ID Number: 0809-0808**

# **BASICS DATA**

ID Number:	0809-	8080	Year Built:	1896	Data	a Source:	Permit
Number E	Extended	Street			Quad	Type of Ad	ldress
710		5th Street			NE	Current	
Name(s)				Type of	Name		
Rowhouse	, 710 5th S	treet, N.E.		Commo	on		
TaxCode1	TaxCode2	TaxCode3	Туре	Explain	n		
0809/0808			Square/Lot	Curren	nt		

# STATUS/PURPOSE/USE DATA

Resource Type:	Building		Sta	atus Currer	nt: Extant	
Desig. Status:	Historic		Qu	ality:		
Purpose:	Rowhouse		Co	ndition:	Good	
Function/Use		Start	Source	Stop	Source	Explain
Residential (Mu	lti-Family)	1896	Permit			Historic/Current

### **CONSTRUCTION DATA**

Construction Event	Start	Source	Stop	Source	Cost Source
Orig Construction	1896	Permit			3000 Permit
Construction Event	Asso	ciation		Associated	Name
Orig Construction	Build	er		Thomas, J.	W.
Orig Construction	Owne	er		Thomas, J.	<b>W</b> .
Construction Notes:					
One of four rowhouses co	onstructed from	the same per	rmit (#1065)	•	

### **PEOPLE/EVENTS DATA**

Racial Segregation Status:

Surroundings:	Urban	С	ross Reference Notes:		
Streetscape:	Intact				]
Relate to Othr Bldgs	ः Row (1 of 4)				
Relate to Street:	Face on Setback Line				
Massing:	Row Building/Rectangula	r Bay			
Footprint:	L-Shaped				
Number Stories:	3 plus basement				
Bays Wide:	2				-
Height:		Outbuildin	ід Туре	Contributing Status	
Width:	15				-
Depth/Length:	36				
SqFt:					
Volume:					
Lot Width					
Lot Depth/Length:		Outbuildin	g Notes:		
Lot SqFt:					
Acreage:					
Has Driveway:					

Architectural Style(s)

#### Queen Anne Second Empire

Exterior & Architectural Notes:

January 2010: Constructed in 1896 by J.W. Thomas, this three-story on raised basement, two-bay multi-family dwelling is one of four rowhouses constructed from the same permit (#1065). The dwelling has stylistic influences of the Queen Anne style and Second Empire style. Set on a solid concrete foundation, this brick structure has stretcher-bond brick coursing. The facade (east elevation) has butter-bond brickwork. The dwelling is capped by a mansard roof of hexagonal slate shingles. Two dormers pierce the mansard roof. One of the dormers has a clipped gable roof while the other has a shed roof; both with asphalt shingles. Fenestration of the dormers consists of 1/1, double-hung, vinyl-sash windows. The facade features a molded cornice supported architecturally by corbeled end brackets. A checkerboard brick band extends below the cornice, visually representing a frieze. An interior-side brick chimney is located on the south party wall. The facade features a full-height projecting bay. Fenestration of the projecting bay consists of single and paired 1/1, double-hung, vinvl-sash with rough-cut concrete lug sills. A concrete sill course completes the window openings. The main entry, located in the northern bay of the first story, holds a single-leaf, paneled metal door with lights. The opening features a large, one-light transom with a concrete lug sill and lintel. The northern bay of the second story holds a 1/1, double-hung, vinyl-sash window with a concrete sill and two-course, rowlock brick segmental arch. The secondary opening, located below the main entry, holds a single-leaf, metal door. The west (rear) elevation of the main block holds 1/1, double-hung, vinvl-sash windows set in openings with concrete sills and two-course, rowlock brick segmental arches. The mansard roof features two dormers with 1/1, double-hung, vinyl-sash windows with pedimented openings.

The rear elevation features an original, two-story appendage. This block is narrower than the main block and attached to a similar rear appendage on 712 5th Street, N.E. Constructed of brick with various courses of American bond, this rear block is capped by a shed roof. An exterior-side brick chimney rises from the south (side) elevation. Fenestration consists of 1/1, double-hung, vinyl-sash windows with rowlock brick sills and two-course, rowlock brick segmental arches. A single-leaf, paneled metal door with one-light transom and two-course, rowlock brick segmental arch is located on the west (rear) elevation.

#### Site Notes:

January 2010: This multi-family dwelling is located on the west side of 5th Street, NE and has a setback from the concrete sidewalk of approximately fifteen feet. The south (side) elevation is attached to 708 5th Street, N.E. and the north (side) elevation to 712 5th Street, N.E. The level front yard is enclosed by a bow and picket fence and includes immature plantings, shrubs, and a brick patio and walkway. Iron stairs with gas pipe railing access the main entry. A secondary entry is located below the main entry and is accessed via concrete steps. The backyard is enclosed by a chain-link fence.

#### **NOTABLE FEATURES DATA**

Component

Feature

# **EXTERIOR MATERIALS DATA**

Roof Component	Material	Color	Treatment	Source	
Mansard	Slate		Shingled		
Sloped	Not Visible		Not Visible		
Wall Component	Material	Color	Treatment	Source	
Facade	Brick		Stretcher Bond		
Structure Component	Material	Feature		Source	
Foundation	Concrete				
Walls	Brick				
Materials Notes:					

### WINDOW/DOOR/INTERIOR DATA

Window Location	Aperture Shape	Туре	Lights	Material	
2 FIr Windows	Rectangular	Dbl-Hung	1/1	Vinyl	
Bay Windows	Rectangular	Dbl-Hung	1/1	Vinyl	
Bay Windows	Rectangular	Dbl-Hung	1/1 Double	Vinyl	
Dormer	Rectangular	Dbl-Hung	1/1	Vinyl	

Door Location	Aperture Shape	Туре	Pamels	Material	
Basement	Rectangular	Single		Metal	
Main Door	Rectangular	Single	Paneled	Metal/Glas	
Notable Interior Pla	an(s)		Notable Interior Feature(s)		
Interior Notes:					
PLAN/SURVEY	DESIGNATION DATA				
Neighborhood:	Capitol Hill		Historic District(s)		
Subdivision:					
Ward/ANC: Zoning:			Designation Event(s)		
Contributing:					
Survey(s)			Level(s) of Investigation		
Capitol Hill F & G	Streets (2010)		Permit Research		
			Reconnaissance Survey		
PHOTOS - DIGI	ΠΖΕυ				

Caption:

Ε	C:\Users\CHRS\Docume Databases\F&G Street - St\Database\Pictures\Sc	2 to 11th	
File: 7	710_5th_Street_NE_faca	ade_lookii	ng_NW.JPG
Date::	Photog:		
Code::		R:	Fr:

	C:\Users\CHRS\Docume Databases\F&G Street - St\Database\Pictures\Se	2 to 11th	
	710_5th_Street_NE_fac	•	
Date:: Code::	Photog:	R:	Fr:

Path:	Databas	es\F&G Stree	Iments\CHRS et - 2 to 11th {\Square 0809\					
File:	710_5th	_Street_NE_r	rear_looking_E.J	PG				
Date::		Photog:						
Code::			R:	Fr:				
PHOT	OS - B/W	OR NON-D	IGITIZED					
Photo (	Code	Roll	Frame(s)	Date	Photogra	pher	Caption	 
MISCE		US NOTES	DATA					
Notes:								
PERM	IT DATA							
-	Issue Date	•	Number Type		Remarks			_
02/01/1	896		1065 Build					
Permit	Notes:							7
BIBLIC	OGRAPH							
Short C	itation			Туре	Date	Remarks		
Bibliog	aphic Note							
Bibliogi								
	FICANCE							 
Study L	Jnit							
Code	С	riteria						
							_	

Date	Individual	Action
3/18/2010	Trieschmann (LVT), Laura	Record Updated
3/3/2010	Dayton (MSD), Maria	Record Updated
3/3/2010	Dayton (MSD), Maria	Record Created

# **ID Number: 0809-0807**

# **BASICS DATA**

ID Number	: <b>0809</b>	-0807	Year Built:	1896	Da	ta Source:	Permit
Number	Extended	Street			Qua	d Type of Ad	dress
712		5th Street			NE	Current	
Name(s)				Type of Name			
Rowhouse	ə, 712 5th \$	Street, N.E.		Comm	on		
TaxCode1	TaxCode	2 TaxCode3	Туре	Explai	n		
0809/0807			Square/Lot	Curre	nt		
STATUS/	PURPOS	E/USE DATA	4				
Resource 7	Гуре: <b>Bui</b> l	lding		Stat	tus Cu	rrent: Extant	
Desig. Stat	tus: Hist	oric		Qua	ality:		

Residential (Multi-Family)		1896	Permit			Historic/Current
Function/Use		Start	Source	Stop	Source	Explain
Purpose:	Rowhouse		Co	ondition:	Good	
Desig. Status:	Historic		Qı	uality:		

# **CONSTRUCTION DATA**

Construction Event	Start	Source	Stop	Source	Cost Source	
Orig Construction	1896	Permit			3000 Permit	
Construction Event	Asso	ciation		Associated	Name	
Orig Construction	Build	er		Thomas, J.	W.	
Orig Construction	Orig Construction Owner			Thomas, J.	W.	
Construction Notes:						
One of four rowhouses co	nstructed from	the same per	rmit (#1065).	•		

#### **PEOPLE/EVENTS DATA**

Racial Segregation Status:

Surroundings:	Urban	Cross Reference No	otes:
Streetscape:	Intact		
Relate to Othr Bldgs	E Row (1 of 4)		
Relate to Street:	Face on Setback Line		
Massing:	Row Building/Flat Front		
Footprint:	L-Shaped		
Number Stories:	3 plus basement		
Bays Wide:	2		
Height:		Outbuilding Type	Contributing Status
Width:	15		
Depth/Length:	36		
SqFt:			
Volume:			
Lot Width			
Lot Depth/Length:		Outbuilding Notes:	
Lot SqFt:			
Acreage:			
Has Driveway:			

Architectural Style(s)

#### Queen Anne Second Empire

Exterior & Architectural Notes:

January 2010: Constructed in 1896 by J.W. Thomas, this three-story on raised basement, two-bay, multi-family dwelling is one of four rowhouses constructed from the same permit (#1065). The dwelling has stylistic influences of the Queen Anne style and Second Empire style. Set on a solid concrete foundation, this brick structure has stretcher-bond brick coursing. The facade (east elevation) has butter-bond brickwork. The dwelling is capped by a mansard roof of hexagonal slate shingles. An interior brick chimney rises from the north side of the dwelling. Two dormers pierce the mansard roof. One of the dormers has a clipped gable roof while the other has a shed roof; both with asphalt shingles. Fenestration of the dormers consists of 1/1, double-hung, vinyl-sash windows. The façade features a molded cornice supported architecturally by corbeled end brackets. A checkerboard brick band extends below the cornice, visually representing a frieze. Window openings on the facade hold single or paired 1/1, double-hung, vinyl-sash. The first story window opening features a concrete sill course and a concrete lug lintel. The second story window openings have concrete sills and either a concrete lug lintel or two-course, rowlock brick segmental arch. The main entry, located in the southern bay of the first story, holds a single-leaf, paneled wood door. The opening features a large, one-light transom with a concrete lug sill and lintel. A secondary opening, located below the main entry, holds a single-leaf door. The west (rear) elevation of the main block holds 1/1, double-hung, vinyl-sash windows set in openings with concrete sills and two-course, rowlock brick segmental arches. The mansard roof features two dormers with 1/1, double-hung, vinyl-sash windows with pedimented openings.

The rear elevation features an original, two-story appendage. This block is narrower than the main block and attached to a similar rear appendage on 710 5th Street, N.E. Constructed of brick with various courses of American bond, this rear block is capped by a shed roof. An exterior-side brick chimney rises from the north (side) elevation. Fenestration consists of 1/1, double-hung, vinyl-sash windows with rowlock brick sills and two-course, rowlock brick segmental arches. A single-leaf, paneled wood door with light and a single-light transom is located on the west (rear) elevation. The opening also has a two-course, rowlock brick segmental arch.

#### Site Notes:

January 2010: This multi-family dwelling is located on the west side of 5th Street, NE and has a setback from the concrete sidewalk of approximately fifteen feet. The south (side) elevation is attached to 710 5th Street, N.E. and the north (side) elevation to 714 5th Street, N.E. The level front yard is enclosed by a milled point fence and includes mature plantings, shrubs, and a concrete patio and walkway. Iron stairs with gas pipe railing access the main entry. A secondary entry is located below the main entry and is accessed via concrete steps. The backyard is enclosed by a chain-link fence with lattice.

#### **NOTABLE FEATURES DATA**

Component

Feature

# **EXTERIOR MATERIALS DATA**

Roof Component	Material	Color	Treatment	Source	
Mansard	Slate		Shingled		
Sloped	Not Visible		Not Visible		
Wall Component	Material	Color	Treatment	Source	
Facade	Brick		Stretcher Bond		
Structure Component	Material	Feature		Source	
Foundation	Concrete				
Walls	Brick				
Materials Notes:					

### WINDOW/DOOR/INTERIOR DATA

Window Location	Aperture Shape	Туре	Lights	Material	
Dormer	Rectangular	Dbl-Hung	1/1	Vinyl	
Facade	Rectangular	Dbl-Hung	1/1 Double	Vinyl	
Facade	Rectangular	Dbl-Hung	1/1	Vinyl	

Door Location	Aperture Shape	Туре	Pamels	Material	
Basement	Rectangular	Single		Unknown	
Main Door	Rectangular	Single	Paneled	Wood	
Notable Interior Pla	an(s)		Notable Interior Feature(s)		
Interior Notes:					
PLAN/SURVEY/	DESIGNATION DATA				
Neighborhood:	Capitol Hill		Historic District(s)		
Subdivision:					
Ward/ANC:					
Zoning:			Designation Event(s)		
Contributing:					
Survey(s)			Level(s) of Investigation		
Capitol Hill F & G	Streets (2010)		Permit Research		
			Reconnaissance Survey		
PHOTOS - DIGI	TIZED				

Caption:

Path:	C:\Users\CHRS\Documer Databases\F&G Street - 2 St\Database\Pictures\Sq	2 to 11th	
File:	712_5th_Street_NE_faca	de_lookir	ng_SW.JPG
Date::	Photog:		
Code::		R:	Fr:

Caption:

Path:	C:\Users\CHRS\Documer Databases\F&G Street - 2 St\Database\Pictures\Squ	2 to 11th	
File:	712_5th_Street_NE_faca	de_lookin	g_W.JPG
Date::	Photog:		
Code::		R:	Fr:

Caption:

Path:	C:\Users\CHRS\Docume Databases\F&G Street - St\Database\Pictures\So	2 to 11th					
File:	712_5th_Street_NE_rear_looking_E.JPG						
Date::	Photog:						
Code::		R:	Fr:				

PHOTOS - B	W OR NON-I	DIGITIZED						
Photo Code	Roll	Frame	e(s)	Date	Photograp	her	Caption	
MISCELLAN		S DATA						
Notes:								
PERMIT DA	ГА							
Permit Issue D	ate	Number -	Гуре		Remarks			
02/01/1896		1065						_
Permit Notes:								
BIBLIOGRA	PHIC DATA							
Short Citation			Ту	vpe	Date	Remarks		
Bibliographic N	lotes:							
SIGNIFICAN	CE DATA							
Study Unit								
Code	Criteria						_	

Date	Individual	Action
3/18/2010	Trieschmann (LVT), Laura	Record Updated
3/3/2010	Dayton (MSD), Maria	Record Updated
3/3/2010	Dayton (MSD), Maria	Record Created

# **ID Number: 0809-0809**

# **BASICS DATA**

ID Numbe	er: 0809	9-0809	Year Built:	1896	Data Source:	Permit
Number	Extended	Street			Quad Type of Add	dress
714		5th Street			NE Current	
Name(s)				Type of	f Name	
Rowhous	se, 714 5th	Street, N.E.		Comm	on	
TaxCode1	1 TaxCode	e2 TaxCode3	Туре	Explai	n	
0809/0809	9		Square/Lot	Curre	nt	
STATUS	/PURPOS	E/USE DATA	۱.			
Resource		ildina		Stat	tus Current: Extant	

Residential (Mu	ulti-Family)	1896	Permit			Historic/Current
Function/Use		Start	Source	Stop	Source	Explain
Purpose:	Rowhouse		Co	ondition:	Good	
Desig. Status:	Historic		Qu	ality:		
Resource Type:	Building		Sta	atus Curre	nt: Extant	

# **CONSTRUCTION DATA**

Construction Event	Start	Source	Stop	Source	Cost Source	
Orig Construction	1896	Permit			3000 Permit	
Construction Event	Asso	ciation		Associated	Name	
Orig Construction	Build	er		Thomas, J.	W.	
Orig Construction	Owne	er	Thomas, J.W.			
Construction Notes:						
One of four rowhouses co	nstructed from	the same per	rmit (#1065).	•		

### **PEOPLE/EVENTS DATA**

Racial Segregation Status:

Surroundings:	Urban	Cross Reference No	otes:
Streetscape:	Intact		
Relate to Othr Bldgs	E Row (1 of 4)		
Relate to Street:	Face on Setback Line		
Massing:	Row Building/Flat Front		
Footprint:	L-Shaped		
Number Stories:	3 plus basement		
Bays Wide:	2		
Height:		Outbuilding Type	Contributing Status
Width:	15		
Depth/Length:	36		
SqFt:			
Volume:			
Lot Width			
Lot Depth/Length:		Outbuilding Notes:	
Lot SqFt:			
Acreage:			
Has Driveway:			

Architectural Style(s)

#### Queen Anne Second Empire

Exterior & Architectural Notes:

January 2010: Constructed in 1896 by J.W. Thomas, this three-story on raised basement, two-bay, multi-family dwelling is one of four rowhouses constructed from the same permit (#1065). The dwelling has stylistic influences of the Queen Anne style and Second Empire style. Set on a solid concrete foundation, this brick structure has stretcher-bond brick coursing. The facade (east elevation) has butter-bond brickwork. The dwelling is capped by a mansard roof of hexagonal slate shingles. An interior brick chimney rises from the south side of the dwelling. Two dormers pierce the mansard roof. One of the dormers has a clipped gable roof while the other has a shed roof; both with asphalt shingles. Fenestration of the dormers consists of 1/1, double-hung, vinyl-sash windows. The façade features a molded cornice supported architecturally by corbeled end brackets. A checkerboard brick band extends below the cornice, visually representing a frieze. Window openings on the facade hold 1/1, double-hung, metal-sash windows. The first story window opening features a concrete sill course and a concrete lug lintel. The second story window openings have concrete sills and either a concrete lug lintel or two-course, rowlock brick segmental arch. The main entry, located in the northern bay of the first story, holds a single-leaf, paneled wood door. The opening features a large, one-light transom with a concrete lug sill and lintel. A secondary opening, located below the main entry, holds a single-leaf door. The west (rear) elevation of the main block holds 1/1, double-hung, vinyl-sash windows set in openings with concrete sills and two-course, rowlock brick segmental arches. The mansard roof features two dormers with 1/1, double-hung, vinyl-sash windows with pedimented openings.

The rear elevation features an original, two-story appendage. This block is narrower than the main block and attached to a similar rear appendage on 716 5th Street, N.E. Constructed of brick with various courses of American bond, this rear block is capped by a shed roof. An exterior-side brick chimney rises from the south (side) elevation. Fenestration consists of 1/1, double-hung, vinyl-sash windows with rowlock brick sills and two-course, rowlock brick segmental arches. A single-leaf, paneled wood door with light and a single-light transom is located on the west (rear) elevation. Set in a narrow, square-edge wood surround, the door also has a two-course, rowlock brick segmental arch.

#### Site Notes:

January 2010: This multi-family dwelling is located on the west side of 5th Street, NE and has a setback from the concrete sidewalk of approximately fifteen feet. The south (side) elevation is attached to 712 5th Street, N.E. and the north (side) elevation to 716 5th Street, N.E. The level front yard is enclosed by a chain-link fence and includes a mature shrub. A concrete walkway extends from the sidewalk to an iron stair with gas pipe railing and the main entry. A second door opening is located below grade under the main entry. The rear of the property is enclosed by chain-link and wood fencing. The backyard is level and grassy.

#### **NOTABLE FEATURES DATA**

Component

Feature

### **EXTERIOR MATERIALS DATA**

Roof Component	Material	Color	Treatment	Source	
Mansard	Slate		Shingled		
Sloped	Not Visible		Not Visible		
Wall Component	Material	Color	Treatment	Source	
Facade	Brick		Stretcher Bond		
Structure Component	Material	Feature		Source	
Foundation	Concrete				
Walls	Brick				
Materials Notes:					
Materials Notes:					-

### WINDOW/DOOR/INTERIOR DATA

Window Location	Aperture Shape	Туре	Lights	Material	
Dormer	Rectangular	Dbl-Hung	1/1	Vinyl	
Facade	Rectangular	Dbl-Hung	1/1	Metal	
Door Location	Aperture Shape	Туре	Pamels	Material	

Basement	Rectangular	Single		Unknown	
Main Door	Rectangular	Single	Paneled	Wood	
Notable Interior Pl	lan(s)		Notable Interior Feature(s)		
Interior Notes:					
	/DESIGNATION DATA				
Neighborhood:	Capitol Hill		Historic District(s)		
Subdivision:					
Ward/ANC:					
Zoning: Contributing:			Designation Event(s)		
Contributing.					
Survey(s)			Level(s) of Investigation		
Capitol Hill F & G	Streets (2010)		Permit Research		
			Reconnaissance Survey		
PHOTOS - DIGI	TIZED				

Caption:

Path:	C:\Users\CHRS\Document Databases\F&G Street - 2 St\Database\Pictures\Squ	to 11th	
File:	714_5th_Street_NE_facad	e_lookiı	ng_NW.JPG
Date::	Photog:		
Code::		R:	Fr:

Caption:

Path:	C:\Users\CHRS\Documents\CHRS Databases\F&G Street - 2 to 11th St\Database\Pictures\Square 0809\				
File:	714_5th_Street_N	E_facade_lo	oking_SW		
Date::	Photo	og:			
Code::		R	Fr:		

Caption:

Path:	C:\Users\CHRS\Documents\CHRS Databases\F&G Street - 2 to 11th St\Database\Pictures\Square 0809\							
File:	714_5th_Street_NE_rear	_looking	_E.JPG					
Date::	Photog:							
Code::		R:	Fr:					

PHOTOS -	B/W OR NON-I	DIGITIZED	)					
Photo Code	Roll	Fram	ie(s)	Date	Photogra	pher	Caption	
MISCELLA	NEOUS NOTE:	S DATA						
Notes:								
PERMIT DA	ATA							
Permit Issue	Date	Number	Туре		Remarks			_
02/01/1896		1065	Build					
Permit Notes	:							
BIBLIOGR	APHIC DATA							
Short Citatior	1			Туре	Date	Remarks		
Bibliographic	Notes:							
SIGNIFICA	NCE DATA							
Study Unit								
Code	Criteria						_	

Date	Individual	Action
3/18/2010	Trieschmann (LVT), Laura	Record Updated
3/3/2010	Dayton (MSD), Maria	Record Updated
3/3/2010	Dayton (MSD), Maria	Record Created

# **ID Number: 0809-0805**

# **BASICS DATA**

ID Number:	0809-	0805	Year Built:	1896	Da	ta Source:	Permit
Number	Extended	Street			Qua	d Type of Ad	dress
716		5th Street			NE	Current	
Name(s)				Type of	Name	•	
Rowhouse	e, 716 5th S	treet, N.E.		Commo	on		
TaxCode1	TaxCode2	2 TaxCode3	Туре	Explair	า		
0809/0805			Square/Lot	Currer	nt		

# STATUS/PURPOSE/USE DATA

Resource Type:	Building		Sta	atus Currer	nt: Extant	
Desig. Status:	Historic		Qu	ality:		
Purpose:	Rowhouse		Co	ndition:	Good	
Function/Use		Start	Source	Stop	Source	Explain
Residential (Mu	lti-Family)	1896	Permit			Historic/Current

### **CONSTRUCTION DATA**

Construction Event	Start	Source	Stop	Source	Cost Source
Orig Construction	1896	Permit			3000 Permit
Construction Event	Asso	ciation		Associated	Name
Orig Construction	Build	er		Thomas, J.	W.
Orig Construction	Owne	er		Thomas, J.	W.
Construction Notes:					
One of four rowhouses co	enstructed from	the same pe	rmit (#1065).		

#### **PEOPLE/EVENTS DATA**

Racial Segregation Status:

Surroundings:	Urban	Cross Reference N	lotes:
Streetscape:	Intact		
Relate to Othr Bldgs	E Row (1 of 4)		
Relate to Street:	Face on Setback Line		
Massing:	Row Building/Rectangula	r Bay	
Footprint:	L-Shaped		
Number Stories:	3 plus basement		
Bays Wide:	2		
Height:		Outbuilding Type	Contributing Status
Width:	15		
Depth/Length:	36		
SqFt:			
Volume:			
Lot Width			
Lot Depth/Length:		Outbuilding Notes:	
Lot SqFt:			
Acreage:			
Has Driveway:			

#### **STYLE/EXTERIOR DATA**

Architectural Style(s)

#### Queen Anne Second Empire

Exterior & Architectural Notes:

January 2010: Constructed in 1896 by J.W. Thomas, this three-story on raised basement, two-bay multi-family dwelling is one of four rowhouses constructed from the same permit (#1065). The dwelling has stylistic influences of the Queen Anne style and Second Empire style. Set on a solid concrete foundation, this brick structure has stretcher-bond brick coursing. The facade (east elevation) has butter-bond brickwork. Soldier-brick sill courses highlight the facade. The dwelling is capped by a mansard roof of hexagonal slate shingles. An interior-side brick chimney rises from the north (side) elevation. Two dormers pierce the mansard roof. One of the dormers has a clipped gable roof while the other has a shed roof. Fenestration of the dormers consists of 1/1, double-hung, vinyl-sash windows. The facade features a molded cornice supported architecturally by corbeled end brackets. A checkerboard brick band extends below the cornice, visually representing a frieze. Window fenestration of the façade consists of 1/1, double-hung, vinyl-sash. The façade features a full-height projecting bay. The bay has paired openings on the first and second stories and two, single openings on the raised basement. The first- and second-story openings of the projecting bay have rowlock brick sills while the basement openings have concrete sills. All of the projecting bay openings have concrete lug sills. The main entry, located in the southern bay of the first story, holds a single-leaf, paneled wood door with light. The opening has a single-light transom and concrete lug sill and lintel. The secondary door opening holds a single-leaf paneled door with lights. The west (rear) elevation of the main block holds 1/1, double-hung, vinyl-sash windows set in openings with concrete sills and two-course, rowlock brick segmental arches. The mansard roof features two dormers with 1/1, doublehung, vinyl-sash windows with pedimented openings.

The rear elevation features an original, two-story appendage. This block is narrower than the main block and attached to a similar rear appendage on 714 5th Street, N.E. Constructed of brick with various courses of American bond, this rear block is capped by a shed roof. An exterior-side brick chimney rises from the north (side) elevation. Fenestration consists of 1/1, double-hung, vinyl-sash windows with rowlock brick sills and two-course, rowlock brick segmental arches. A single-leaf, paneled door with lights is located on the west (rear) elevation. The opening has a large single-light transom and two-course, rowlock brick segmental arch.

#### Site Notes:

January 2010: This multi-family dwelling is located on the west side of 5th Street, NE and has a setback from the concrete sidewalk of approximately fifteen feet. The south (side) elevation is attached to 710 5th Street, N.E. and the north (side) elevation to 718 5th Street, N.E. The level front yard is enclosed by a bow and picket fence and includes immature plantings, tree, and a flagstone walkway. Iron stairs with gas pipe railing access the main entry. A secondary entry is located below the main entry and is accessed via concrete steps. The backyard is partially enclosed by a wood fence and includes a gravel parking bay.

#### NOTABLE FEATURES DATA

Component

Feature

#### **EXTERIOR MATERIALS DATA**

Roof Component	Material	Color	Treatment	Source	
Mansard	Slate		Shingled		
Sloped	Not Visible		Not Visible		
Wall Component	Material	Color	Treatment	Source	
Facade	Brick		Stretcher Bond		
Structure Component	Material	Feature		Source	
Foundation	Concrete				
Walls	Brick				
Materials Notes:					

#### WINDOW/DOOR/INTERIOR DATA

Window Location	Aperture Shape	Туре	Lights	Material	
2 FIr Windows	Rectangular	Dbl-Hung	1/1	Vinyl	
Bay Windows	Rectangular	Dbl-Hung	1/1 Double	Vinyl	
Bay Windows	Rectangular	Dbl-Hung	1/1	Vinyl	

Dormer	Rectangular	Dbl-Hung	1/1	Vinyl			
Door Location	Aperture Shape	Туре	Pamels	Material			
Basement	Rectangular	Single	Paneled	Unknown w/Lights			
Main Door	Rectangular	Single	Paneled	Wood/Glass			
Notable Interior Plan(s)			Notable Interior Feature(s)				
Interior Notes:							
PLAN/SURVEY	/DESIGNATION DATA		Historic District(s)				
Subdivision:	Capitor IIII						
Ward/ANC:							
Zoning:			Designation Event(s)				
Contributing:							
Survey(s)			Level(s) of Investigation				
Capitol Hill F & G	Streets (2010)		Permit Research				
			Reconnaissance Survey				
PHOTOS - DIGI	TIZED						

Caption:

Path:	C:\Users\CHRS\Document Databases\F&G Street - 2 t St\Database\Pictures\Squa	to 11th	-
File:	716_5th_Street_NE_facade	e_looki	ng_NW.JPG
Date::	Photog:		
Code::		R:	Fr:
<u> </u>			

Caption:

Path:	C:\Users\CHRS\Documents\CHRS Databases\F&G Street - 2 to 11th St\Database\Pictures\Square 0809\							
File:	716_5th_Street_NE_facad	de_look	ing_SW.JPG					
Date::	Photog:							
Code::		R:	Fr:					

# Undisplayable Image Format

Path:	th:       C:\Users\CHRS\Documents\CHRS         Databases\F&G Street - 2 to 11th         St\Database\Pictures\Square 0809\								
File:	716_5th_\$	Street_NE_re	ar_looking_E	.JPG					
Date::		Photog:							
Code::			R:	Fr:					
РНОТ	OS - B/W C	DR NON-DIC	BITIZED						
Photo C	Code	Roll	Frame(s)	Date	Photogra	oher	Caption		
MISCE		JS NOTES D	ΑΤΑ						
Notes:									
PERM	IT DATA								
Permit I	Issue Date	I	Number Type	•	Remarks				
02/01/1	896		1065 Build	d					
Permit I	Notes:								_
BIBLIC	OGRAPHIC	DATA							
Short C	itation			Туре	Date	Remarks			
Bibliogr	aphic Notes:								
Dibilogi									
SIGNI		DATA							
Study U									
				_					
Code	Crit	eria					_		

Date	Individual	Action
3/18/2010	Trieschmann (LVT), Laura	Record Updated
3/3/2010	Dayton (MSD), Maria	Record Updated
3/3/2010	Dayton (MSD), Maria	Record Created

# **ID Number: 0809-0044**

## **BASICS DATA**

ID Number:	0809-	0044	Year	r Built: 18	<b>89</b> Da	ta Source:	Permit	
Number Ex	tended	Street			Qua	d Type of Ac	dress	
718		5th Stree	t		NE	Current		
Name(s)				Т	ype of Name	Э		
Single Dwell	ing, 718	5th Street	N.E.	C	Common			
TaxCode1	FaxCode2	2 TaxCod	еЗ Туре		Explain			
0809/0044			Square	e/Lot	Current			
STATUS/PL	JRPOSE	/USE DA	ТА					
Resource Typ	be: Build	ding			Status Cu	rrent: Extant	t	
Desig. Status	: Histo	oric			Quality:			
Purpose:	Resi	dential			Condition:	Good		
Function/Use			Start	Sour	ce Stop	)	Source	Explain
Residential (	Single-F	amily)	1889	Perm	nit			Historic/Current
CONSTRUC		ΑΤΑ						
Construction	Event		Start	Source	Stop	Sourc	e	Cost Source
Orig Constru	uction		1889	Permit				2000 Permit
Construction	Event		Associ	ation		Ass	ociated Na	ame
Orig Constru	uction		Builde	r		Cla	<sup>r</sup> k, John T	-
Orig Constru	uction		Owner			Dan	enhower,	Washington
Construction	Notes:							
Constructed	with 720	5th Stree	t. N.E. from	the same	permit (#09	11).		

Constructed with 720 5th Street, N.E. from the same permit (#0911).

#### **PEOPLE/EVENTS DATA**

Racial Segregation Status:

#### SETTING/SHAPE/SIZE DATA

Surroundings:	Urban	Cross Reference N	otes:	
Streetscape:	Intact			1
Relate to Othr Bldgs:	Attached			
Relate to Street:	Face on Setback Line			
Massing:	Vertical Box/rectang bay			
Footprint:	L-Shaped			
Number Stories:	2 plus basement			
Bays Wide:	2	L		-
Height:		Outbuilding Type	Contributing Status	
Width:	16			_
Depth/Length:	33			
SqFt:				
Volume:				
Lot Width				
Lot Depth/Length:		Outbuilding Notes:		
Lot SqFt:				]
Acreage:				
Has Driveway:	]			

Architectural Style(s)

#### Queen Anne

#### Exterior & Architectural Notes:

January 2010: Constructed in 1889 by John T. Clark, this two-story on raised basement, two-bay, single-family dwelling is one of two dwellings constructed from the same permit (#0911). This Queen Anne-style dwelling is set on a solid brick foundation. The brick structure has stretcher-bond coursing. The façade features multiple strings of molded brick and brick sill courses. The dwelling is capped by a shed roof with a molded cornice complimented by strings of decorative brickwork to include dentils, honeycomb, and bead and reel molding. The façade (east elevation) features a full-height projecting bay. Brick molding defines the first story of the projecting bay. Chamfered corners and a corbeled table supporting a second-story opening define the second story. Window openings hold 1/1, double-hung, vinyl-sash windows with concrete sills and soldier-brick segmental arches. The main entry is located in the northern bay of the first story. This opening holds a single-leaf, paneled wood door with a large, single-light transom set in a molded wood surround. The opening is surmounted by a pediment with ornamental plant motif supported architecturally by brick pilasters. The west (rear) elevation of the main block contains 1/1, double-hung, vinyl-sash windows set in arched openings. A two-story rear ell is located on the rear of the dwelling. The rear ell, along with the rear of the main block, has been parged. The ell features a shed roof with an interior-side chimney. Fenestration consists of a single-leaf door and 1/1, double-hung, vinyl-sash windows all set in arched openings.

#### Site Notes:

January 2010: This single-family dwelling is located on the west side of 5th Street, N.E. and is set back from the sidewalk approximately fifteen feet. The south (side) elevation is attached to 716 5th Street, N.E. while the north (side) elevation is attached to 720 5th Street, N.E. The level front yard is slightly elevated and includes a concrete retaining wall, mature shrubs, and a concrete walkway extending from the sidewalk to the main entry. The backyard is enclosed by a wood fence and includes immature trees.

#### **NOTABLE FEATURES DATA**

Feature

#### **EXTERIOR MATERIALS DATA**

Roof Component	Material	Color	Treatment	Source	
Sloped	Not Visible		Not Visible		
Wall Component	Material	Color	Treatment	Source	
Facade	Brick		Stretcher Bond		
Structure Component	Material	Feature		Source	
Foundation	Brick				
Walls	Brick				
Materials Notes:					

#### WINDOW/DOOR/INTERIOR DATA

Window Location	Aperture Shape	Туре	Lights	Material	
2 Flr Windows	Rectangular	Dbl-Hung	1/1	Vinyl	
Bay Windows	Rectangular	Dbl-Hung	1/1	Vinyl	
Door Location	Aperture Shape	Туре	Pamels	Material	
Main Door	Rectangular	Single	Paneled	Wood	
Notable Interior Plan(s)			Notable Interior Feature(s)		

Interior Notes:

#### PLAN/SURVEY/DESIGNATION DATA

Neighborhood:	Capitol Hill	Historic District(s)	
Subdivision:			
Ward/ANC:			
Zoning:		Designation Event(s)	
Contributing:			
Survey(s)		Level(s) of Investigation	
Capitol Hill F & G Streets (2010)		Permit Research	
		Reconnaissance Survey	
PHOTOS - DIG	ITIZED		
Caption:			

## **Undisplayable Image Format**

Path:	C:\Users\CHRS\Docume Databases\F&G Street - St\Database\Pictures\Sc	2 to 11th			
File:	718_5th_Street_NE_faca	ade_lookir	ng_NW.JPG		
Date::	Photog:				
Code::		R:	Fr:		

Caption:

## **Undisplayable Image Format**

Path:	C:\Users\CHRS\Documer Databases\F&G Street - 2	to 11th	
File:	St\Database\Pictures\Squ 718_5th_Street_NE_faca		
Date::	Photog:		
Code::		R:	Fr:

Caption:

Path: File:	Databases\ St\Database	HRS\Docume F&G Street - e\Pictures\Se reet_NE_rea	2 to 11th	E.JPG			
Date::		Photog:					
Code::			R:	Fr:			
РНОТ	DS - B/W OF	R NON-DIG	ITIZED				
Photo C	ode	Roll	Frame(s)	Date	Photographer	Caption	
MISCE	LLANEOUS	NOTES D	ΑΤΑ				
Notes:							~
PERM	T DATA						

Permit Issue Date	Number	Туре		Remarks			
10/22/1889	0911	Build					
Permit Notes:							
BIBLIOGRAPHIC DATA							
Short Citation			Туре	Date	Remarks	 	
Bibliographic Notes:						 	
SIGNIFICANCE DATA							
Study Unit							
Code Criteria							

Date	Individual	Action
3/3/2010	Dayton (MSD), Maria	Record Updated
3/3/2010	Dayton (MSD), Maria	Record Created

# **ID Number: 0809-0043**

### **BASICS DATA**

ID Number:	0809	-0043	Year	Built: 1889	Da	ta Source:	Permit	
Number E	Extended	Street			Qua	d Type of Add	dress	
720		5th Street			NE	Current		
Name(s)				Туре	of Name	9		
Single Dwe	elling, 720	5th Street, N.	Е.	Com	mon			
TaxCode1	TaxCode	2 TaxCode3	Туре	Exp	lain			
0809/0043			Square	/Lot Cur	rent			
CTATUC/								
		E/USE DATA						
Resource T		0		-		rrent: Extant		
Desig. Statu					uality:			
Purpose:	Res	idential		C	ondition:	Good		
Function/Us	se		Start	Source	Stop	. 5	Source	Explain
Residentia	l (Single-F	amily)	1889	Permit				Historic/Current
CONSTRU		ΔΑΤΑ						
Construction	n Event	S	art	Source	Stop	Source	9	Cost Source
Orig Const	ruction	18	389	Permit				2000 Permit
Construction	n Event		Associa	ation		Asso	ciated Na	me
Orig Const	ruction		Builder	r		Clarl	k, John T.	
Orig Const	ruction		Owner			Dane	enhower,	Washington
Construction	n Notes:							

Constructed with 718 5th Street, N.E. from the same permit (#0911).

#### **PEOPLE/EVENTS DATA**

Racial Segregation Status:

#### SETTING/SHAPE/SIZE DATA

Surroundings:	Urban	Cross Referen	nce Notes:
Streetscape:	Intact		
Relate to Othr Bldgs	Attached		
Relate to Street:	Face on Setback Line		
Massing:	Vertical Box/Canted Bay		
Footprint:	L-Shaped		
Number Stories:	2		
Bays Wide:	2	L	
Height:		Outbuilding Type	Contributing Status
Width:	16		
Depth/Length:	33		
SqFt:			
Volume:			
Lot Width			
Lot Depth/Length:		Outbuilding Notes:	
Lot SqFt:			
Acreage:			
Has Driveway:			

Architectural Style(s)

#### Queen Anne

Exterior & Architectural Notes:

January 2010: Constructed in 1889 by John T. Clark, this two-story on raised basement, two-bay, single-family dwelling is one of two dwellings constructed from the same permit (#0911). This Queen Anne-style dwelling is set on a solid brick foundation. The brick structure has stretcher-bond coursing. The façade features multiple strings of molded brick and brick sill courses. The dwelling is capped by a shed roof with a molded cornice bracketed by corbeled brick pilasters. Complimenting the roofline are strings of decorative brickwork which include dentils, honeycomb, and bead and reel molding. The façade (east elevation) features a full-height projecting canted bay. The bay features projecting round brick corners which extend visually through the cornice terminating at rounded bulbs. Window openings on the façade hold 1/1, double-hung, vinyl-sash windows with brick sills and soldier-brick segmental arches. The main entry, located in the northern bay of the first story, contains a single-leaf wood door with glass. A large single-light transom accompanies the door, which is framed by an ogee-molded cornice supported by corbeled brick pilasters. A projecting brick panel with ogee-molded cornice is located above the door surround. The west (rear) elevation features a two-story ell. The ell has been clad in Hardieplank and is capped by a shed roof with overhanging eave. Fenestration includes paired 1/1, double-hung, vinyl-sash windows set in square surrounds and a single-leaf wood door with light and single-light transom.

Site Notes:

January 2010: This single-family dwelling is located on the west side of 5th Street, N.E. The south (side) elevation is attached to 718 5th Street, N.E. and the north (side) elevation to 722 5th Street, N.E. The dwelling is set back from the sidewalk approximately 15 feet. The elevated front yard is flat and includes mature shrubs and an immature tree. A brick patio and concrete walkway leading to iron steps with gas pipe railing complete the front yard. The rear of the property extends to an alley. The backyard is enclosed by a wood fence and includes mature trees.

#### NOTABLE FEATURES DATA

Component

Feature

#### **EXTERIOR MATERIALS DATA**

lot Visible		Not Visible	
		NOT VISIBLE	
laterial	Color	Treatment	Source
Brick		Stretcher Bond	
laterial	Feature		Source
Brick			
Brick			
	Aterial Aterial Brick Brick	Brick Naterial Feature Brick	Brick Stretcher Bond Material Feature Brick

#### WINDOW/DOOR/INTERIOR DATA

Window Location	Aperture Shape	Туре	Lights	Material	
2 Flr Windows	Rectangular	Dbl-Hung	1/1	Vinyl	
Bay Windows	Rectangular	Dbl-Hung	1/1	Vinyl	
Door Location	Aperture Shape	Туре	Pamels	Material	
Main Door	Rectangular	Single	Full Glass	Wood/Glass	
Notable Interior Plar	n(s)	١	lotable Interior Feature(s)		

Interior Notes:

#### PLAN/SURVEY/DESIGNATION DATA

Neighborhood: Capitol Hill Subdivision: Historic District(s)

Tuesday, June 25, 2013

----

Ward/ANC: Zoning:

Contributing:

Survey(s)

Capitol Hill F & G Streets (2010)

C:\Users\CHRS\Documents\CHRS

### **PHOTOS - DIGITIZED**

Caption:

Path:

Designation Event(s)

Level(s) of Investigation

Permit Research Reconnaissance Survey

		s\F&G Street ise\Pictures\\$					
File:		Street_NE_fa	•				
Date::		Photog:					
Code::			R:	Fr:			
Caption	1:						
					Undispl	ayable Image Forma	t
Path:	Database	CHRS\Docun s\F&G Street ise\Pictures\\$	- 2 to 11th				
File:		Street_NE_fa	-				
Date::		Photog:					
Code::			R:	Fr:			
Caption	1:						
					Undispl	ayable Image Forma	t
Path:	Database	CHRS\Docun s\F&G Street ise\Pictures\\$	- 2 to 11th				
File:	720_5th_	Street_NE_re	ar_looking_S	SE.JPG			
Date::		Photog:					
Code::			R:	Fr:			
PHOT	OS - B/W (	or Non-Dic	GITIZED				
Photo C	Code	Roll	Frame(s)	Date	Photographer	Caption	
MISCE		JS NOTES D					
Notes:							
PERM	IT DATA						
Permit	Issue Date		Number Type	9	Remarks		
Tuesd	ay, June 2	5, 2013				ID_Number: 0809-0	)043 Page 3

10/22/1889		0911	Build					
Permit Notes	:						 	
BIBLIOGR	APHIC DATA						 	
Short Citation	1			Туре	Date	Remarks	 	
Bibliographic	Notes:						 	
SIGNIFICA	NCE DATA						 	
Study Unit								
Code	Criteria							

Date	Individual	Action
3/3/2010	Dayton (MSD), Maria	Record Updated
3/3/2010	Dayton (MSD), Maria	Record Created

# **ID Number: 0809-0049**

## **BASICS DATA**

ID Numbe	er: 0809-	0049	Year Built:	1890	Dat	a Source:	Permit	
Number	Extended	Street			Quad	Type of Ad	dress	
722		5th Street			NE	Current		
Name(s)				Type of	Name			
Rowhouse, 722 5th Street, N.E.				Comm	on			
TaxCode1	TaxCode2	2 TaxCode3	Туре	Explair	n			
0809/0049	)		Square/Lot	Currei	nt			

### STATUS/PURPOSE/USE DATA

Resource Type:	•	Status Cu			nt: Extant			
Desig. Status: Historic Purpose: Rowhouse			Qu	Quality:       Condition:       Good				
			Co					
Function/Use		Start	Source	Stop	Source	Explain		
Residential (Single-Family)		1890	Permit			Historic/Current		

#### **CONSTRUCTION DATA**

Construction Event	Start	Source	Stop	Source	Cost Source				
Orig Construction	1890	Permit			2500 Permit				
Construction Event	Asso	ciation		Associated	Name				
Orig Construction	Build	er		Boss, Jose	ph S.				
Orig Construction	Owne	er	Boss, Joseph S.						
Construction Notes:									
One of five rowhouses constructed from the same permit (#1950).									

#### **PEOPLE/EVENTS DATA**

Racial Segregation Status:

#### SETTING/SHAPE/SIZE DATA

Surroundings:	Urban	Cros	s Reference Notes:		
Streetscape:	Intact				
Relate to Othr Bldgs:	Row (1 of 5)				
Relate to Street:	Face on Setback Line				
Massing:	Row Building/Rectangular	r Bay			
Footprint:	L-Shaped				
Number Stories:	2 plus basement				
Bays Wide:	2				
Height:		Outbuilding 7	уре	Contributing Status	
Width:	19				
Depth/Length:	31				
SqFt:					
Volume:					
Lot Width					
Lot Depth/Length:		Outbuilding N	lotes:		
Lot SqFt:		_			
Acreage:					
Has Driveway:	]				

Architectural Style(s)

#### Queen Anne

#### Exterior & Architectural Notes:

January 2010: Constructed in 1890 by Jos. S. Boss, this two-story on raised basement, two-bay, single-family dwelling is one of five dwellings constructed from the same permit (#1950). This Queen Anne-style dwelling is set on a solid brick foundation. The brick structure has stretcher-bond coursing. The façade (east elevation) has multiple strings of thin molded brick and brick sill courses. A sloped roof caps the dwelling and features a molded cornice supported by a dominating corbeled brick cornice. The façade features a full-height projecting bay capped by a hipped roof of hexagonal asphalt shingles. A metal crown highlights the roof. Window openings on the façade hold 1/1, double-hung, vinyl-sash windows with concrete lug sills. Lintels range from rough concrete lug, rough concrete, and soldier-brick segmental arches. The primary entry is located in a recessed opening in the north bay. This inset opening holds a double-leaf, paneled wood door. The outer opening features a stained glass transom with rough concrete lug sill. The west (rear) elevation of the main block has 1/1, double-hung, vinyl-sash windows set in segmental arches. A two-story rear ell is located on the rear elevation. This brick structure is capped by a shed roof and fenestrated with 1/1, double-hung, vinyl-sash windows with segmental brick arches. The window openings are located on the south (side) elevation.

On the west (rear) elevation of the ell is a two-story, full-width addition. Based on its form and materials, it appears that this addition was constructed c. 1990. Clad in aluminum siding, the addition is capped by a shed roof. Fenestration consists of 1/1, and tripled sliding vinyl-sash windows and a single-leaf French door. A wood porch shelters the first story. The porch has a hipped roof of cedar shingles and is supported by wood posts.

#### Site Notes:

January 2010: This single-family dwelling is located on the west side of 5th Street, N.E. and is set back from the concrete sidewalk approximately fifteen feet. The elevated front yard has a brick retaining wall and mature shrubs. Ivy covers the yard. A brick walkway and steps provide access to the iron stair with gas pipe railing to the main entry. The rear of the property extends to an alley. The backyard is enclosed by a wood fence and includes mature trees.

#### NOTABLE FEATURES DATA

Feature

#### **EXTERIOR MATERIALS DATA**

Roof Component	Material	Color	Treatment	Source
Bay Roof	Asphalt		Shingled	
Sloped	Not Visible		Not Visible	
Wall Component	Material	Color	Treatment	Source
Facade	Brick		Stretcher Bond	
Structure Component	Material	Feature		Source
Foundation	Brick			
Walls	Brick			
Materials Notes:				

#### WINDOW/DOOR/INTERIOR DATA

Window Location	Aperture Shape	Туре	Lights	Material	
2 Flr Windows	Rectangular	Dbl-Hung	1/1	Vinyl	
Bay Windows	Rectangular	Dbl-Hung	1/1	Vinyl	
Bay Windows	Rectangular	Dbl-Hung	1/1 Double	Vinyl	
Door Location	Aperture Shape	Туре	Pamels	Material	
Main Door	Rectangular	Double	Paneled	Wood	
Notable Interior Plan(s)			Notable Interior Feature(s)		

\_\_\_\_\_

Interior Notes:

### PLAN/SURVEY/DESIGNATION DATA

Neighb	orhood: Capitol Hill	Historic District(s)
Subdiv		
Ward/A	ANC:	
Zoning	:	Designation Event(s)
Contrib	puting:	
Survey	(s)	Level(s) of Investigation
Capitol Hill F & G Streets (2010)		Permit Research
		Reconnaissance Survey
PHOT	OS - DIGITIZED	
Captior	n:	
		Undisplayable Image Format
Path:	C:\Users\CHRS\Documents\CHRS Databases\F&G Street - 2 to 11th St\Database\Pictures\Square 0809\	
File:	722_5th_Street_NE_facade_looking_NW.JPG	
Date::	Photog:	

Code:: R:

Fr:

Caption:

## **Undisplayable Image Format**

Path:	C:\Users\CHRS\Documer Databases\F&G Street - 2 St\Database\Pictures\Squ	to 11th	
File:	722_5th_Street_NE_facad	de_lookin	g_SW.JPG
Date::	Photog:		
Code::		R:	Fr:

Caption:

Path:	C:\Users\CHRS\Docume Databases\F&G Street - 2 St\Database\Pictures\Sq	2 to 11th	
File:	722_5th_Street_NE_rear	_looking_	E.JPG
Date::	Photog:	_	_
Code::		R:	Fr:

# Undisplayable Image Format

C	C:\Users\CHRS\D@ Databases\F&G S St\Database\Pictu						
File: 7	22_5th_Street_N	E_rear_looking_NE.	JPG				
Date::	Photo						
Code::		R:	Fr:				
PHOTOS	- B/W OR NON	I-DIGITIZED					
Photo Cod	de Roll	Frame(s)	Date	Photograph	er	Caption	 
MISCELL	LANEOUS NOT	ES DATA					
Notes:							
PERMIT	DATA						
Permit Iss	ue Date	Number Type		Remarks			
04/21/189	0	1950 Build					
Permit Not	tes:						
BIBLIOG	RAPHIC DATA						 
Short Citat	tion		Туре	Date	Remarks		
Bibliograpl	hic Notes:						
SIGNIFIC	CANCE DATA						
Study Unit	t						
<b>.</b> .	0 1 1						
Code	Criteria					-	

Date	Individual	Action
3/3/2010	Dayton (MSD), Maria	Record Updated
3/3/2010	Dayton (MSD), Maria	Record Created

# **ID Number: 0809-0048**

## **BASICS DATA**

ID Number: 0809-0048		Year Built:	1890	Da	ata Source:	Permit	
Number	Extended	Street			Qua	d Type of Ad	dress
724		5th Street			NE	Current	
Name(s)				Туре с	of Name	9	
Rowhous	e, 724 5th S	treet, N.E.		Comm	ion		
TaxCode1	TaxCode2	2 TaxCode3	Туре	Expla	in		
0809/0048	3		Square/Lot	Curre	nt		

### STATUS/PURPOSE/USE DATA

Resource Type: Desig. Status:	Building Historic	Status Current: <b>Extant</b> Quality:					
	Rowhouse			Condition: Good			
Function/Use		Start	Source	Stop	Source	Explain	
Residential (Single-Family) 1890 Permi		Permit			Original		
Residential (Multi-Family)						Current	

## **CONSTRUCTION DATA**

Construction Event	Start	Source	Stop	Source	Cost Source
Orig Construction	1890	Permit			2500 Permit
Construction Event	Asso	ciation		Associated	Name
Orig Construction	Build	er		Boss, Jose	eph S.
Orig Construction	Owner			Boss, Jose	ph S.
Construction Notes:					
One of five rowhouses co	nstructed from	the same per	mit (#1950).		

#### **PEOPLE/EVENTS DATA**

Racial Segregation Status:

## SETTING/SHAPE/SIZE DATA

Surroundings:	Urban	Cross Reference	ce Notes:
Streetscape:	Intact		
Relate to Othr Bldg	<b>`</b>		
Relate to Street:	Face on Setback Line		
Massing:	Row Building/Rectangul	ar Bay	
Footprint:	L-Shaped		
Number Stories:	2 plus basement		
Bays Wide:	2	L	
Height:		Outbuilding Type	Contributing Status
Width:	19		
Depth/Length:	31		
SqFt:			
Volume:			
Lot Width			
Lot Depth/Length:		Outbuilding Notes:	
Lot SqFt:			
Acreage:			
Has Driveway:			

Tuesday, June 25, 2013

Architectural Style(s)

#### Queen Anne

Exterior & Architectural Notes:

January 2010: Constructed in 1890 by Jos. S. Boss, this two-story on raised basement, two-bay, single-family dwelling is one of five dwellings constructed from the same permit (#1950). This Queen Anne-style dwelling is set on a solid brick foundation. The brick structure has stretcher-bond coursing highlighted with multiple strings of thin molded brick and brick sill courses. A sloped roof caps the dwelling and features a molded cornice supported by a dominating corbeled brick cornice. The façade (east elevation) features a full-height projecting bay with a pediment. The pediment includes a molded, raked cornice and scrollwork in the tympanum. Window openings on the façade hold paired, single-light casement, paired single-light awning, and 1/1, double-hung sash. All of the sash is vinyl and is set in openings with pedimented molded-brick lintels. The primary entry is located in a recessed opening in the north bay. This inset opening holds a double-leaf, paneled wood door. The secondary opening is located below the main opening and holds a single-leaf, paneled wood door with six-lights. The west (rear) elevation of the main block has two window openings with segmental arches. These openings have been enclosed with brick. A two-story rear ell is located on the rear elevation. This brick structure is capped by a shed roof and fenestrated with 1/1, double-hung, vinyl-sash windows with two-course, rowlock brick segmental arches.

#### Site Notes:

January 2010: This dwelling is located west of 5th Street, N.E. and is set back from the sidewalk approximately fifteen feet. The south (side) elevation is attached to 722 5th Street, N.E. and the north (side) elevation to 726 5th Street, N.E. The elevated front yard is covered with brick and includes a small ornamental tree. A concrete walkway extends from the sidewalk to a iron stair with gas pipe railing. The rear of the property extends to meet an alley. The backyard is enclosed by a wood fence and includes mature trees.

#### NOTABLE FEATURES DATA

Component

Feature

#### **EXTERIOR MATERIALS DATA**

Roof Component	Material	Color	Treatment	Source
Bay Roof	Not Visible		Not Visible	
Sloped	Not Visible		Not Visible	
Wall Component	Material	Color	Treatment	Source
Facade	Brick		Stretcher Bond	
Structure Component	Material	Feature		Source
Foundation	Brick			
Walls	Brick			
Materials Notes:				

#### WINDOW/DOOR/INTERIOR DATA

Main Door	Rectangular	Double	Paneled	Wood	
Basement	Rectangular	Single	Paneled	Wood/Glass	
Door Location	Aperture Shape	Туре	Pamels	Material	
Bay Windows	Rectangular	DoubleCase	1-light	Vinyl	
Bay Windows	Rectangular	Dbl-Hung	1/1	Vinyl	
Bay Windows	Rectangular	Awning	1-light	Wood	
2 Flr Windows	Rectangular	Dbl-Hung	1/1	Vinyl	
Window Location	Aperture Shape	Туре	Lights	Material	

#### PLAN/SURVEY/DESIGNATION DATA

-		Reconnaissance Survey	
Capitol Hill F &	G Streets (2010)	Permit Research	
Survey(s)		Level(s) of Investigation	
Contributing:			
Zoning:		Designation Event(s)	
Ward/ANC:			
Subdivision:			
Neighborhood:	Capitol Hill	Historic District(s)	

### **PHOTOS - DIGITIZED**

Caption:

## **Undisplayable Image Format**

Path:	C:\Users\CHRS\Documents Databases\F&G Street - 2 t St\Database\Pictures\Squa	o 11th	
File:	724_5th_Street_NE_facade	_lookin	g_NW.JPG
Date::	Photog:		
Code::		R:	Fr:

Caption:

## **Undisplayable Image Format**

Path:	C:\Users\CHRS\Documents\CH Databases\F&G Street - 2 to 1 St\Database\Pictures\Square (	1th		
File:	724_5th_Street_NE_facade_lo	oking_SW.JPG		
Date::	Photog:			
Code::	R:	Fr:		
Caption				

Path:	Database	\CHRS\Docum es\F&G Street ase\Pictures\S	- 2 to 11th					
File:		Street_NE_re	•	.JPG				
Date::		Photog:						
Code::			R:	Fr:				
PHOT	OS - B/W	OR NON-DIG	BITIZED					
Photo (	Code	Roll	Frame(s)	[	Date	Photographer	Caption	
MISCE		US NOTES D	ΑΤΑ					

Notoc	
INOLES.	•

## PERMIT DATA

Permit Issue Date	Number	Туре		Remarks		
04/21/1890	1950	Build				
Permit Notes:						
BIBLIOGRAPHIC DATA						
Short Citation			Туре	Date	Remarks	
Bibliographic Notes:						
SIGNIFICANCE DATA						
Study Unit						
Code Criteria						

Date	Individual	Action
3/3/2010	Dayton (MSD), Maria	Record Updated
3/3/2010	Dayton (MSD), Maria	Record Created

# **ID Number: 0809-0047**

### **BASICS DATA**

ID Numbe	r: <b>0809-</b>	0047	Year Built:	Permit		
Number	Extended	Street			Quad Type of Ad	dress
726		5th Street			NE Current	
Name(s)				Туре о	f Name	
Rowhous	e, 726 5th S	treet, N.E.		Comm	on	
TaxCode1	TaxCode2	TaxCode3	Туре	Explai	n	
0809/0047	,		Square/Lot	Curre	nt	

### STATUS/PURPOSE/USE DATA

Resource Type: Desig. Status:	Building Historic			atus Current: iality:	:: Extant	
Purpose:	Rowhouse		Co	ondition:	Good	
Function/Use		Start	Source	Stop	Source	Explain
<b>Residential (Sin</b>	gle-Family)	1890	Permit			Original
Residential (Mu	lti-Family)					Current

## **CONSTRUCTION DATA**

Construction Event	Start	Source	Stop	Source	Cost Source
Rear Addition	c. 1900	Site Visit/Map			
Orig Construction	1890	Permit			2500 Permit
Construction Event	Assoc	iation		Associated	Name
Orig Construction	Builde	er		Boss, Jose	ph S.
Orig Construction	Owne	r		Boss, Jose	ph S.
Construction Notes:					
One of five rowhouses co	nstructed from	the same pern	nit (#1950).		

#### **PEOPLE/EVENTS DATA**

Racial Segregation Status:

#### SETTING/SHAPE/SIZE DATA

Surroundings:	Urban		Cross Reference N	lotes:
Streetscape:	Intact			
Relate to Othr Bldgs:	Row (1 of 5)			
Relate to Street:	Face on Setback Line			
Massing:	Row Building/Rectangula	r Bay		
Footprint:	L-Shaped			
Number Stories:	2 plus basement			
Bays Wide:	2			
Height:		Outbuild	ding Type	Contributing Status
Width:	19			
Depth/Length:	31			
SqFt:				
Volume:				
Lot Width				
Lot Depth/Length:		Outbuild	ding Notes:	
Lot SqFt:				
Acreage:				
Has Driveway:	]			

### STYLE/EXTERIOR DATA

Architectural Style(s)

#### Queen Anne

#### Exterior & Architectural Notes:

January 2010: Constructed in 1890 by Jos. S. Boss, this two-story on raised basement, two-bay, single-family dwelling is one of five dwellings constructed from the same permit (#1950). This Queen Anne-style dwelling is set on a solid brick foundation. The brick structure has stretcher-bond coursing and has brick sill courses. A sloped roof caps the dwelling and features a molded cornice supported by a dominating corbeled brick cornice. The façade (east elevation) has a full-height projecting bay with chamfered edges. The basement of the bay is pierced by a single-light and a two-light awning window. First-and second-story window openings on the façade hold 2/2, double-hung, vinyl-sash windows with concrete sills. The first- and second-story openings feature corbeled brick hoods with dentil ornamentation. The primary entry is located in a recessed opening in the north bay. This inset opening holds a double-leaf, paneled wood door with the same corbeled brick hood featured on the window openings. The below-grade door opening holds a single-leaf wood door. The west (rear) elevation features a two-story, two-bay ell. This brick structure is capped by a shed roof and fenestrated with 1/1, double-hung, vinyl-sash windows. The window openings have rowlock brick sills. Some of the openings have two-course, rowlock brick segmental arches. A single-leaf door with large, single-light transom is located in the southern bay of the west (rear) elevation.

Occupying the northern bay of the west (rear) elevation of the ell is a one-story addition. Based on its form and materials, as well as its documentation on the 1928 Sanborn Fire Insurance Company map, it appears that this addition was constructed c. 1900. The one-story, one-bay brick structure is capped by a shed roof. Fenestration consists of a 1/1, double-hung, vinyl-sash window with rowlock brick sills and two-course, rowlock brick segmental arch located on the west (rear) elevation.

#### Site Notes:

January 2010: This dwelling is located west of 5th Street, N.E. and is set back from the sidewalk approximately fifteen feet. The south (side) elevation is attached to 724 5th Street, N.E. and the north (side) elevation to 728 5th Street, N.E. The elevated front yard has a mature tree and immature ground cover. A brick walkway extends from the sidewalk to an iron stair. The stair has gas pipe railing and provides access to the main entry. A lower-level opening beneath the main entry is accessed via brick steps. The rear of the property extends to meet an alley. The backyard has a brick patio and is enclosed by a wood fence and includes mature trees.

#### NOTABLE FEATURES DATA

Component Feature

#### EXTERIOR MATERIALS DATA

Roof Component	Material	Color	Treatment	Source	
Sloped	Not Visible		Not Visible		
Wall Component	Material	Color	Treatment	Source	
Facade	Brick		Stretcher Bond		

Structure Component	Material	Feature	Source	
Foundation	Brick			
Walls	Brick			
Materials Notes:				

## WINDOW/DOOR/INTERIOR DATA

Window Location	Aperture Shape	Туре	Lights	Material	
2 Flr Windows	Rectangular	Dbl-Hung	2/2	Vinyl	
Bay Windows	Rectangular	Awning	1-light	Wood	
Bay Windows	Rectangular	Awning	2 Lite	Wood	
Bay Windows	Rectangular	Dbl-Hung	2/2 Double	Vinyl	
Bay Windows	Rectangular	Dbl-Hung	2/2 Double	Vinyl	
Door Location	Aperture Shape	Туре	Pamels	Material	
Basement	Rectangular	Single		Wood	
Main Door					
Notable Interior Plar	n(s)		Notable Interior Feature(s)		

Interior Notes:

### PLAN/SURVEY/DESIGNATION DATA

Neighborhood:	Capitol Hill	Historic District(s)	
Subdivision: Ward/ANC:			
Zoning:		Designation Event(s)	
Contributing:			
Survey(s)		Level(s) of Investigation	
Capitol Hill F & G Streets (2010)		Permit Research	
		Reconnaissance Survey	

## **PHOTOS - DIGITIZED**

Caption:

Path:	C:\Users\CHRS\Documen Databases\F&G Street - 2 St\Database\Pictures\Squ	to 11th	
File:	726_5th_Street_NE_facad	le_lookin	Ig_NW.JPG
Date::	Photog:		
Code::		R:	Fr:

Path:	Databases	F&G Street	nents\CHRS t - 2 to 11th Square 0809\						
File:			cade_looking_S	W.JPG					
Date::		Photog:							
Code::			R:	Fr:					
Caption	:								
					U	ndispla	yable Imag	e Format	
Path:	Databases	F&G Street	nents\CHRS t - 2 to 11th Square 0809\						
File:			ar_looking_E.JI	PG					
Date:: Code::		Photog:	R:	Fr:					
DUOT									
	<u> </u>			Data	Dhataa		Qualitat		
Photo C	ode	Roll	Frame(s)	Date	Photog	rapher	Caption		
Notes:	LLANEOU								
PERMI	T DATA								
Permit I	ssue Date		Number Type		Remarks				
04/21/1	890		1950 Build						
Permit I	Notes:								
<u></u>									
BIBLIC	GRAPHIC	DATA							
Short C	itation			Туре	Date	Remark	s		
Bibliogra	aphic Notes:								
SIGNIF		ATA							
Study U	nit								
Code	Crite	eria							

Date	Individual	Action	
3/3/2010	Dayton (MSD), Maria	Record Updated	
3/3/2010	Dayton (MSD), Maria	Record Created	

# **ID Number: 0809-0046**

### **BASICS DATA**

ID Numbe	er: 0809-	0046	Year Built:	Permit				
Number	Extended	Street	Quad Type of Address					
728		5th Street			NE	Current		
Name(s)				Туре с	of Name	e		
Rowhous	e, 728 5th S	treet, N.E.		Comm	ion			
TaxCode1	TaxCode2	2 TaxCode3	Туре	Expla	in			
0809/0046	6		Square/Lot	Curre	nt			

### STATUS/PURPOSE/USE DATA

Resource Type: Desig. Status:	e Type: Building Status Current: Extant tatus: Historic Quality:					
Purpose:	Rowhouse		Co	ndition:	Good	
Function/Use		Start	Source	Stop	Source	Explain
<b>Residential (Sin</b>	gle-Family)	1890	Permit			Original
Residential (Mu	lti-Family)					Current

## **CONSTRUCTION DATA**

Construction Event	Start	Source	Stop	Source	Cost Source
Rear Addition	c. 1975	Site Visit/Map			
Orig Construction	1890	Permit			2500 Permit
Construction Event	Assoc	iation		Associated I	Name
Orig Construction	Builde	er		Boss, Jose	ph S.
Orig Construction	Owne	Owner		Boss, Joseph S.	
Construction Notes:					
One of five rowhouses co	nstructed from	the same pern	nit (#1950).		

#### **PEOPLE/EVENTS DATA**

Racial Segregation Status:

### SETTING/SHAPE/SIZE DATA

Surroundings:	Urban		Cross Reference N	lotes:
Streetscape:	Intact			
Relate to Othr Bldgs:	Row (1 of 5)			
Relate to Street:	Face on Setback Line			
Massing:	Row Building/Rectangula	r Bay		
Footprint:	L-Shaped			
Number Stories:	2 plus basement			
Bays Wide:	2			
Height:		Outbuil	ding Type	Contributing Status
Width:	19			
Depth/Length:	31			
SqFt:				
Volume:				
Lot Width				
Lot Depth/Length:		Outbuil	ding Notes:	
Lot SqFt:				
Acreage:				
Has Driveway:	]			

#### STYLE/EXTERIOR DATA

Architectural Style(s)

#### Queen Anne

#### Exterior & Architectural Notes:

January 2010: Constructed in 1890 by Jos. S. Boss, this two-story on raised basement, two-bay, single-family dwelling is one of five dwellings constructed from the same permit (#1950). This Queen Anne-style dwelling is set on a solid brick foundation. The brick structure has stretcher-bond coursing highlighted with multiple strings of thin molded brick and brick sill courses. A sloped roof caps the dwelling and features a molded cornice supported by a dominating corbeled brick cornice. The façade (east elevation) features a full-height projecting bay with pediment. The pediment includes a molded, raked cornice and scrollwork in the tympanum. A metal finial extends from the pediment. Window openings on the façade hold single and paired 1/1, double-hung, vinyl-sash with wood sills and paired 1/1, double-hung, wood-sash windows. All of the openings have pedimented molded-brick lintels. The foundation is pierced by a single-leaf metal door. The primary entry is located in a recessed opening in the north bay. This inset opening holds a double-leaf, paneled wood door with single-light transom. The west (rear) elevation features a two-story, two-bay ell. This brick structure is capped by a shed roof and fenestrated with 1/1, double-hung, vinyl-sash windows. The window openings have rowlock brick sills and two-course, rowlock brick segmental arches.

Occupying the northern bay of the west (rear) elevation of the ell is a one-story addition. This addition is not documented on the 1960 Sanborn Fire Insurance Company map, and as such, based on its form and materials appears to have been constructed c. 1975. The one-story, one-bay brick structure is capped by a shed roof. Fenestration consists of a 1/1, double-hung, vinyl-sash window.

#### Site Notes:

January 2010: This dwelling is located west of 5th Street, N.E. and is set back from the sidewalk approximately fifteen feet. The south (side) elevation is attached to 726 5th Street, N.E. and the north (side) elevation to 730 5th Street, N.E. The elevated front yard has a brick retaining wall and has been landscaped with ornamental plantings and trees. A brick-lined concrete walkway extends from the sidewalk. The main entry is accessed via a metal stair with small landing. A below-grade door opening is accessed via concrete steps beneath the metal stair. The rear of the property extends to meet an alley. The backyard is enclosed by a wood fence and includes mature trees. A roll-up metal garage door permits access to the backyard from the alley.

#### **NOTABLE FEATURES DATA**

Component

Feature

#### **EXTERIOR MATERIALS DATA**

Roof Component	Material	Color	Treatment	Source
Bay Roof	Not Visible		Not Visible	
Sloped	Not Visible		Not Visible	
Wall Component	Material	Color	Treatment	Source
Facade	Brick		Stretcher Bond	

Material	Feature	Source	
Brick			
Brick			
	Brick	Brick	Brick

## WINDOW/DOOR/INTERIOR DATA

Window Location	Aperture Shape	Туре	Lights	Material	
2 Flr Windows	Rectangular	Dbl-Hung	1/1	Vinyl	
Bay Windows	Rectangular	Dbl-Hung	1/1 Double	Wood	
Bay Windows	Rectangular	Dbl-Hung	1/1	Vinyl	
Bay Windows	Rectangular	Dbl-Hung	1/1 Double	Vinyl	
Door Location	Aperture Shape	Туре	Pamels	Material	
Basement	Rectangular	Single		Metal	
Main Door	Rectangular	Double	Paneled	Wood	
Notable Interior Plan(s)			lotable Interior Feature(s)		

Interior Notes:

## PLAN/SURVEY/DESIGNATION DATA

Neighborhood: Subdivision: Ward/ANC:	Capitol Hill	Historic District(s)	
Zoning: Contributing:		Designation Event(s)	
Survey(s)		Level(s) of Investigation	
	G Streets (2010)	Permit Research Reconnaissance Survey	

## **PHOTOS - DIGITIZED**

Caption:

Path:	C:\Users\CHRS\Documents\CHRS Databases\F&G Street - 2 to 11th St\Database\Pictures\Square 0809\				
File:	728_5th_Street_NE_faca	ade_looki	ng_SW.JPG		
Date::	Photog:				
Code::		R:	Fr:		

Path:	Databases	F&G Street	nents\CHRS - 2 to 11th Square 0809\						
File:			cade_looking_V	W.JPG					
Date::		Photog:							
Code::			R:	Fr:					
Caption	:								
Path:	Databases\ St\Databas	F&G Street	Square 0809\	120	U	ndisplay	/able Imag	je Format	
File: Date::	728_5th_5t		ar_looking_NE.	JPG					
Code::		Photog:	R:	Fr:					
РНОТ	OS - B/W O	r non-dio	BITIZED						
Photo C	Code	Roll	Frame(s)	Date	Photog	rapher	Caption		
MISCE	LLANEOUS	S NOTES D	ATA						
Notes:									
PERM	IT DATA								
Permit I	Issue Date	1	Number Type		Remarks				
04/21/1	890		1950 Build						_
Permit I	Notes:								
BIBLIC	OGRAPHIC	DATA							
Short C	itation			Туре	Date	Remarks			
									-
Bibliogr	aphic Notes:								
SIGNI	FICANCE D	ΑΤΑ							
Study U	Jnit								
Code	Crite	ria							

Date	Individual	Action	
3/3/2010	Dayton (MSD), Maria	Record Updated	
3/3/2010	Dayton (MSD), Maria	Record Created	

# **ID Number: 0809-0817**

### **BASICS DATA**

ID Number: 0809-081		0817	Year Built: 1890 Da		ta Source:	Permit	
Number	Extended	Street			Qua	d Type of Ad	dress
730		5th Street			NE	Current	
Name(s)			Type of Name				
Rowhous	e, 730 5th S	treet, N.E.		Commo	on		
TaxCode1	TaxCode2	2 TaxCode3	Туре	Explair	า		
0809/0817	7		Square/Lot	Currer	nt		

### STATUS/PURPOSE/USE DATA

Resource Type:	•			atus Current:				
Desig. Status: Historic				Quality:				
Purpose:	Rowhouse		Co	ondition:				
Function/Use		Start	Source	Stop	Source	Explain		
<b>Residential (Sin</b>	gle-Family)	1890	Permit			Original		
Residential (Multi-Family)						Current		

## **CONSTRUCTION DATA**

Construction Event	Start	Source	Stop	Source	Cost Source
Orig Construction	1890	Permit			2500 Permit
Construction Event	Asso	ciation		Associated	Name
Orig Construction	Build	er		Boss, Jose	eph S.
Orig Construction	Orig Construction Owner			Boss, Joseph S.	
Construction Notes:					
One of five rowhouses co	nstructed from	the same per	mit (#1950).		

#### **PEOPLE/EVENTS DATA**

Racial Segregation Status:

## SETTING/SHAPE/SIZE DATA

Surroundings:	Urban	Cross Reference N	Notes:
Streetscape:	Intact		
Relate to Othr Bldgs:	Row (1 of 5)		
Relate to Street:	Face on Setback Line		
Massing:	Row Building/Rectangular	Вау	
Footprint:	L-Shaped		
Number Stories:	2 plus basement		
Bays Wide:	2		
Height:		Outbuilding Type	Contributing Status
Width:	19		
Depth/Length:	31		
SqFt:			
Volume:			
Lot Width			
Lot Depth/Length:		Outbuilding Notes:	
Lot SqFt:			
Acreage:			
Has Driveway:			

Tuesday, June 25, 2013

Architectural Style(s)

#### **Queen Anne**

Exterior & Architectural Notes:

January 2010: Constructed in 1890 by Jos. S. Boss, this two-story on raised basement, two-bay, single-family dwelling is one of five dwellings constructed from the same permit (#1950). This Queen Anne-style dwelling is set on a solid brick foundation. The brick structure has stretcher-bond coursing highlighted with multiple strings of thin molded brick and brick sill courses. A sloped roof caps the dwelling and features a molded cornice supported by a dominating corbeled brick cornice. The façade (east elevation) features a full-height projecting bay capped by a hipped roof of hexagonal shingles. The hipped roof is surmounted by a prominent molded crown. Window openings on the façade hold single and paired 1/1, double-hung, vinyl-sash with single-lights above. Additional window fenestration consists of a single-light casement window is located in the northern bay of the second story and paired, 1/1, double-hung, vinyl-sash basement windows. All of the openings have rock-faced concrete sills. The first-story openings feature rock-faced concrete lug lintels. Second-story openings have soldier-brick segmental arches. The primary entry is located in a recessed opening in the north bay. This inset opening holds a double-leaf, paneled wood door with single-light transom. The below-grade door opening holds a single-leaf wood door with light. The west (rear) elevation features a two-story, two-bay ell. This brick structure is capped by a shed roof and fenestrated with 1/1, double-hung, vinyl-sash windows. The window openings have rowlock brick sills and two-course, rowlock brick segmental arches.

#### Site Notes:

January 2010: This dwelling is located west of 5th Street, N.E. and is set back from the sidewalk approximately fifteen feet. The south (side) elevation is attached to 728 5th Street, N.E. and the north (side) elevation to 732 5th Street, N.E. The elevated front yard slopes to the east and has been landscaped with immature trees and shrubs. A milled point fence encloses the front yard. A concrete walkway and steps extends from the sidewalk. The main entry is accessed via a metal stair with gas pipe railing. A below-grade door opening is accessed via concrete steps beneath the metal stair. The rear of the property extends to an alley. The backyard is enclosed by a wood fence which includes a roll-up metal garage door fronting the alley.

#### NOTABLE FEATURES DATA

Component	Feature
eenipenen	· catalo

#### **EXTERIOR MATERIALS DATA**

Roof Component	Material	Color	Treatment	Source	
Bay Roof	Not Visible		Shingled		
Sloped	Not Visible		Not Visible		
Wall Component	Material	Color	Treatment	Source	
Facade	Brick		Stretcher Bond		
Structure Component	Material	Feature		Source	
Foundation	Brick				
Walls	Brick				
Materials Notes:					

#### WINDOW/DOOR/INTERIOR DATA

Window Location	Aperture Shape	Туре	Lights	Material
2 Flr Windows	Rectangular	Casement	1-light	Unknown
Bay Windows	Rectangular	Dbl-Hung	1/1 Double	Vinyl
Bay Windows	Rectangular	Dbl-Hung	1/1	Vinyl
Door Location	Aperture Shape	Туре	Pamels	Material
Basement	Rectangular	Single		Wood/Glass
Main Door	Rectangular	Double	Paneled	Wood
Notable Interior Plan(s)			Notable Interior Feature(s)	

### PLAN/SURVEY/DESIGNATION DATA

		Reconnaissance Survey	
Capitol Hill F &	G Streets (2010)	Permit Research	
Survey(s)		Level(s) of Investigation	
Contributing:			
Zoning:		Designation Event(s)	
Ward/ANC:			
Subdivision:			
Neighborhood:	Capitol Hill	Historic District(s)	

### **PHOTOS - DIGITIZED**

Caption:

## **Undisplayable Image Format**

Path:	C:\Users\CHRS\Documents\CHRS Databases\F&G Street - 2 to 11th St\Database\Pictures\Square 0809\			
File:	730_5th_Street_	_ NE_rea	ar_looking	_NE.JPG
Date::	Pho	otog:		
Code::			R:	Fr:
Caption:				

## **Undisplayable Image Format**

Path:	C:\Users\CHRS\Documents\CHRS Databases\F&G Street - 2 to 11th St\Database\Pictures\Square 0809\							
File:	730_5th_Street_NE_facad	e_looki	ng_NW.JPG					
Date::	Photog:							
Code::		R:	Fr:					
o								

Caption:

## **Undisplayable Image Format**

Path: File:	Databases\ St\Databas	HRS\Docume F&G Street - 2 e\Pictures\Sq reet_NE_faca	2 to 11th uare 0809\	_SW.JPG			
Date::		Photog:					
Code::			R:	Fr:			
РНОТС	DS - B/W OI	R NON-DIGI	ΓIZED				
Photo C	ode	Roll	Frame(s)	Date	Photographer	Caption	
MISCE	LLANEOUS	S NOTES DA	ТА				

Tuesday, June 25, 2013

Notoc	
INOLES.	•

## PERMIT DATA

Permit Issue Date	Number	Туре		Remarks		
04/21/1890	1950	Build				
Permit Notes:						
BIBLIOGRAPHIC DATA						
Short Citation			Туре	Date	Remarks	
Bibliographic Notes:						
SIGNIFICANCE DATA						
Study Unit						
Code Criteria						

Date	Individual	Action
3/3/2010	Dayton (MSD), Maria	Record Updated
3/3/2010	Dayton (MSD), Maria	Record Created

# **ID Number: 0809-0036**

### **BASICS DATA**

ID Number	: <b>0809-</b>	0036	Year Built:	1889	Data	Source:	Permit
Number	Extended	Street			Quad ]	Type of Ade	dress
732		5th Street			NE (	Current	
Name(s)				Type of N	Name		
Single Dw	elling, 732	5th Street, N.	E.	Commor	า		
TaxCode1	TaxCode2	TaxCode3	Туре	Explain			
0809/0036			Square/Lot	Current			

### STATUS/PURPOSE/USE DATA

Resource Type: Desig. Status:	Building Historic			atus Current: iality:	Extant	
Purpose:	Residential		Co	ondition:	Good	
Function/Use		Start	Source	Stop	Source	Explain
<b>Residential (Sin</b>	gle-Family)	1889	Permit			Original
Residential (Mu	lti-Family)					Current

## **CONSTRUCTION DATA**

Construction Event	Start	Source	Stop	Source	Cost Source	
Orig Construction	1889	Permit			1300 Permit	
Construction Event	Asso	ciation		Associated	Name	
Orig Construction	Build	er		Phillips, Jo	hn W.	
Orig Construction	Owne	er		Danenhow	er, Washington	
Construction Notes:						
One of four dwellings cor	structed from	the same peri	nit (#0952).			

#### **PEOPLE/EVENTS DATA**

Racial Segregation Status:

## SETTING/SHAPE/SIZE DATA

Surroundings: Streetscape:	Urban Intact	Cross	Reference Notes:	
Relate to Othr Bldgs	Attached			
Relate to Street:	Face on Setback Line			
Massing:	Vertical Box/rectang bay			
Footprint:	Rectangular			
Number Stories:	2 plus basement			
Bays Wide:	2			
Height:		Outbuilding Ty	ре	Contributing Status
Width:	16			
Depth/Length:	35			
SqFt:				
Volume:				
Lot Width				
Lot Depth/Length:		Outbuilding No	otes:	
Lot SqFt:				
Acreage:				
Has Driveway:				

Tuesday, June 25, 2013

#### **STYLE/EXTERIOR DATA**

Architectural Style(s)

#### Queen Anne Italianate

Exterior & Architectural Notes:

January 2010: Constructed in 1889 by John W. Phillips, this two-story on raised basement, two-bay dwelling is one of four dwellings constructed from the same permit (#0952). With influences of the Queen Anne style and Italianate style, this dwelling is set on a solid concrete foundation. The masonry structure has stretcher-bond brick coursing. A sloped roof with molded and corbeled cornice caps the dwelling. Multiple two-course brick strings highlight the façade (east elevation). The façade features a full-height projecting bay. The bay features a lower-story, corbeled northeast corner. The edges of the first and second stories are chamfered. Window openings on the façade include single and paired 1/1, double-hung, vinyl-sash. The first-story window openings have soldier-brick flat arches while the second-story window openings have segmental brick arches. A porthole window is located in the northern bay of the second story. The main entry is located in the northern bay of the first story. This opening holds a single-leaf, paneled metal door with single-light transom and molded brick hood composed of a pediment supported by corbeled pilasters. The below-grade door opening holds a single-leaf, paneled metal door with single-light transom. The west (rear) elevation is fenestrated by two second-story window openings with 1/1, double-hung, vinyl-sash, brick sills, and two-course brick segmental arches. Additional details were not visible from the public right-of-way.

#### Site Notes:

January 2010: This dwelling is located west of 5th Street, N.E. and is set back from the sidewalk approximately fifteen feet. The south (side) elevation is attached to 730 5th Street, N.E. and the north (side) elevation to 734 5th Street, N.E. The elevated front yard is lined by a hairpin fence and includes immature trees. A concrete walkway extends from the sidewalk to a metal stair to the main entry. Concrete steps lead under the metal stair to a below-grade opening. The rear of the property is enclosed by a wooden privacy fence.

#### **NOTABLE FEATURES DATA**

Component

Feature

#### **EXTERIOR MATERIALS DATA**

Roof Component	Material	Color	Treatment	Source	
Sloped	Not Visible		Not Visible		
Wall Component	Material	Color	Treatment	Source	
Facade	Brick		Stretcher Bond		
Structure Component	Material	Feature		Source	
Foundation	Concrete				
Walls	Brick				
Materials Notes:					

#### WINDOW/DOOR/INTERIOR DATA

Window Location	Aperture Shape	Туре	Lights	Material	
2 FIr Windows	Circular	Fixed	1-light	Unknown	
Bay Windows	Rectangular	Dbl-Hung	1/1	Vinyl	
Bay Windows	Rectangular	Dbl-Hung	1/1 Double	Vinyl	
Door Location	Aperture Shape	Туре	Pamels	Material	
Basement	Rectangular	Single	Paneled	Metal	
Main Door	Rectangular	Single	Paneled	Metal	

Interior Notes:

## PLAN/SURVEY/DESIGNATION DATA

Neighbo	-	Historic District(s)			
Subdivis Ward/A					
Zoning:	-	Designation Event(s)			
Contrib					
Survey(	(s)	Level(s) of Investigation			
Capitol	Hill F & G Streets (2010)	Permit Research			
		Reconnaissance Survey			
РНОТ	OS - DIGITIZED				
Caption	r:				
		Undisplayable Image Format			
Path:	C:\Users\CHRS\Documents\CHRS Databases\F&G Street - 2 to 11th St\Database\Pictures\Square 0809\				
File:	732_5th_Street_NE_facade_looking_NW.JPG				
Date::	Photog:				
Code::	R: Fr:				
Caption	1:				
		Undisplayable Image Format			
Path:	C:\Users\CHRS\Documents\CHRS Databases\F&G Street - 2 to 11th St\Database\Pictures\Square 0809\				
File:	732_5th_Street_NE_facade_looking_W.JPG				
Date::	Photog:				
Code::	R: Fr:				

Undisplayable Image Format

Path: File:	Databases St\Databa			JPG			
Date::		Photog:					
Code::			R:	Fr:			
PHOT Photo (		Roll	Frame(s)	Date	Photographer	Caption	
MISCE		S NOTES D	ATA				
Notes:							

Caption:

# PERMIT DATA

Permit Issue Date	1 e	Number	Туре		Remarks		
10/30/1889			Build				
Permit Notes:							
BIBLIOGRAPH	IC DATA						
Short Citation				Туре	Date	Remarks	
Bibliographic Note	es:						
SIGNIFICANCE	DATA						
Study Unit							
Code C	riteria						

Date	Individual	Action
3/18/2010	Trieschmann (LVT), Laura	Record Updated
3/3/2010	Dayton (MSD), Maria	Record Updated
3/3/2010	Dayton (MSD), Maria	Record Created

# **ID Number: 0809-0035**

# **BASICS DATA**

ID Numbe	er: 0809-	0035	Year Built:	<b>1891</b> Da	ta Source:	Permit
Number	Extended	Street		Qua	d Type of Add	dress
734	-734B	5th Street		NE	Current	
734		5th Street		NE	Original	
Name(s)				Type of Name	;	
Single Dv	velling, 734	5th Street, N.	E.	Common		
TaxCode1	TaxCode2	2 TaxCode3	Туре	Explain		
0809/0035	5		Square/Lot	Current		

# STATUS/PURPOSE/USE DATA

Resource Type: Building Desig. Status: Historic				Status Current: <b>Extant</b> Quality:			
Purpose:	Residential		Co	ndition:	Good		
Function/Use		Start	Source	Stop	Source	Explain	
<b>Residential (Sir</b>	ngle-Family)	1891	Permit			Original	
Residential (Multi-Family)						Current	

# **CONSTRUCTION DATA**

Construction Event	Start	Source	Stop	Source	Cost Source	
Orig Construction	1891	Permit			2750 Permit	
Construction Event	uction Event Association			Associated Name		
Orig Construction	Builder			Boss, Joseph S.		
Orig Construction	rig Construction Owner			Boss, Joseph S.		
Construction Notes:						
Constructed with 423 H S	treet, N.E. from	the same per	mit (#1374),	though it is no le	onger extant.	

## **PEOPLE/EVENTS DATA**

Racial Segregation Status:

## SETTING/SHAPE/SIZE DATA

Surroundings:	Urban	Cross Referenc	e Notes:
Streetscape:	Intact		
Relate to Othr Bldgs	Attached		
Relate to Street:	Face on Setback Line		
Massing:	Vertical Box/rectang bay		
Footprint:	Rectangular		
Number Stories:	2 plus basement		
Bays Wide:	2		
Height:		Outbuilding Type	Contributing Status
Width:	16		
Depth/Length:	36		
SqFt:			
Volume:			
Lot Width			
Lot Depth/Length:		Outbuilding Notes:	
Lot SqFt:			
Acreage:			
Has Driveway:			

Architectural Style(s)

Queen Anne

Italianate

#### Exterior & Architectural Notes:

January 2010: Constructed in 1891 by J. S. Boss, this two-story on raised basement, two-bay dwelling is one of two dwellings constructed from the same permit (#01374). With influences of the Queen Anne style and Italianate style, this dwelling is set on a solid brick foundation. The masonry structure has stretcher-bond brick coursing. A sloped roof with molded and corbeled cornice caps the dwelling. Multiple two-course brick strings highlight the façade (east elevation). The façade features a full-height projecting bay. The bay features a lower-story, corbeled northeast corner. The edges of the first and second stories are chamfered. A hipped roof of hexagonal shingles caps the projecting bay. Window openings on the façade of the dwelling hold 1/1, double-hung, vinyl-sash windows with concrete sills and soldier-brick segmental arches. The first story of the projecting bay features a round arched window. The main entry, located in the northern bay of the first story, holds a single-leaf, paneled metal door with single-light transom. A brick hood composed of a molded cornice and corbeled pilasters completes the opening. The below-grade opening holds a single-leaf, paneled wood door with lights. The west (rear) elevation has been parged. Fenestration consists of single and paired 1/1, double-hung, vinyl-sash windows with segmental arches. Additional details were not visible from the public right-of-way.

It appears that a one-story addition is located on the rear elevation. All that was visible from the public right-of-way was a metal sloping roof.

#### Site Notes:

January 2010: This dwelling is located west of 5th Street, N.E. and is set back from the sidewalk approximately fifteen feet. The south (side) elevation is attached to 732 5th Street, N.E. and the north (side) elevation to 736 5th Street, N.E. The elevated front yard is lined by a metal fence and includes immature trees. A brick-lined concrete walkway extends from the sidewalk to a metal stair to the main entry. Concrete steps lead under the metal stair to a below-grade opening. The rear of the property is enclosed by a wooden privacy fence.

#### **NOTABLE FEATURES DATA**

Component Fea	ature
---------------	-------

#### **EXTERIOR MATERIALS DATA**

Roof Component	Material	Color	Treatment	Source
Sloped	Not Visible		Not Visible	
Wall Component	Material	Color	Treatment	Source
Facade	Brick		Stretcher Bond	
Structure Component	Material	Feature		Source

Materials Notes:

Window Location	Aperture Shape	Туре	Lights	Material		
2 Flr Windows	Rectangular	Dbl-Hung	1/1	Vinyl		
Bay Windows	Rectangular	Dbl-Hung	1/1	Vinyl		
Door Location	Aperture Shape	Туре	Pamels	Material		
Basement	Rectangular	Single		Wood/Glass		
Main Door	Rectangular	Single	Paneled	Metal		
Notable Interior Plan	(S)		Notable Interior Feature(s)			
Interior Notes:						
Neighborhood: C	ESIGNATION DATA		Historic District(s)			
Subdivision: Ward/ANC:						
Zoning:			Designation Event(s)			
Contributing:						
Survey(s)			Level(s) of Investigation			
Capitol Hill F & G S	treets (2010)		Permit Research			
			Reconnaissance Survey			
PHOTOS - DIGITI	ZED					
Caption:						

Path:	C:\Users\CHRS\Docume Databases\F&G Street - 3 St\Database\Pictures\Sq	2 to 11th	
File:	734_5th_Street_NE_faca	de_lookir	ng_NW.JPG
Date::	Photog:		
Code::		R:	Fr:

Caption:

# Undisplayable Image Format

Path: File:	C:\Users\CHRS\Documents\CHRS Databases\F&G Street - 2 to 11th St\Database\Pictures\Square 0809\ 734_5th_Street_NE_facade_looking_SW.JF						
Date::	Photog:		_	<b>J</b>			
Code::	-		R:	Fr:			

Path:	C:\Users\CHRS\Documents\CHRS Databases\F&G Street - 2 to 11th St\Database\Pictures\Square 0809\								
File:			rear_looking_NE	JPG					
Date::		Photog:							
Code::			R:	Fr:					
PHOT	OS - B/W	OR NON-D	IGITIZED						
Photo C	Code	Roll	Frame(s)	Date	Photograp	oher	Caption		
MISCE		US NOTES	DATA						
Notes:								-	
PERM	IT DATA								
	Issue Date		Number Type		Remarks				
01/02/1	891		1374 Build						
Permit	Notes:								
BIBLIC	OGRAPHI	C DATA							
Short C	itation			Туре	Date	Remarks			
Bibliogr	aphic Notes	5:							
SIGNI	FICANCE	DATA							
Study L	Jnit								
Code	Cri	teria							
	0						_		

Date	Individual	Action
3/18/2010	Trieschmann (LVT), Laura	Record Updated
3/3/2010	Dayton (MSD), Maria	Record Updated
3/3/2010	Dayton (MSD), Maria	Record Created

# **ID Number: 0809-0034**

# **BASICS DATA**

ID Number	r: <b>0809-</b>	0034	Year Built:	1889	Data Source:	Permit
Number	Extended	Street			Quad Type of A	ddress
736		5th Street			NE Current	
Name(s)				Type of I	Name	
Rowhous	e, 736 5th S	treet, N.E.		Commo	n	
TaxCode1	TaxCode2	TaxCode3	Туре	Explain		
0809/0034			Square/Lot	Current	t	

## STATUS/PURPOSE/USE DATA

Resource Type: Desig. Status:	Building Historic			atus Current: ality:	Extant	
Purpose:	Rowhouse		Co	ndition:	Good	
Function/Use		Start	Source	Stop	Source	Explain
<b>Residential (Sin</b>	gle-Family)	1889	Permit			Original
Residential (Mu	lti-Family)					Current

# **CONSTRUCTION DATA**

Construction Event	Start	Source	Stop	Source	Cost Source
Orig Construction	1889	Permit			1300 Permit
Construction Event	Asso	ciation		Associated	Name
Orig Construction	Build	er		Phillips, Jo	hn W.
Orig Construction	Owne	er		Danenhow	er, Washington
Construction Notes:					
One of four rowhouses co	nstructed from	the same per	rmit (#0952).		

#### **PEOPLE/EVENTS DATA**

Racial Segregation Status:

# SETTING/SHAPE/SIZE DATA

Surroundings:	Urban	Cross Refe	erence Notes:
Streetscape:	Intact		
Relate to Othr Bldgs:			
Relate to Street:	Face on Setback Line		
Massing:	Row Building/Rectangular	Bay	
Footprint:	Rectangle Ad		
Number Stories:	2 plus basement		
Bays Wide:	2		
Height:		Outbuilding Type	Contributing Status
Width:	16		
Depth/Length:	35		
SqFt:			
Volume:			
Lot Width			
Lot Depth/Length:		Outbuilding Notes:	
Lot SqFt:			
Acreage:			
Has Driveway:	]		

Tuesday, June 25, 2013

Architectural Style(s)

#### Queen Anne Italianate

Exterior & Architectural Notes:

January 2010: Constructed in 1889 by John W. Phillips, this two-story on raised basement, two-bay dwelling is one of four dwellings constructed from the same permit (#0952). With influences of the Queen Anne style and Italianate style, this dwelling is set on a solid concrete foundation. The masonry structure has stretcher-bond brick coursing. A sloped roof with molded and corbeled cornice caps the dwelling. Multiple two-course brick strings highlight the façade (east elevation). The façade features a full-height projecting bay. The bay features a lower-story, corbeled northeast corner. The edges of the first and second stories are chamfered. A hipped roof of asphalt shingles caps the projecting bay. The hipped roof has metal coping and small finials at its base. Window openings on the façade include single and paired 6/6 and 8/8, double-hung, wood-sash. The window openings have rock-faced concrete sills and soldier-brick segmental arches. The main entry is located in the northern bay of the first story. This opening holds a single-leaf, paneled wood door with six-lights and a single-light transom. A molded brick hood composed of a pediment supported by corbeled pilasters completes the opening. The below-grade door opening holds a single-leaf, paneled wood door with lights. The west (rear) elevation has been parged. Fenestration consists of a 1/1, double-hung, vinyl-sash window. Additional details were not visible from the public right-of-way.

#### Site Notes:

January 2010: This dwelling is located west of 5th Street, N.E. and is set back from the sidewalk approximately fifteen feet. The south (side) elevation is attached to 734 5th Street, N.E. and the north (side) elevation to 738 5th Street, N.E. The elevated front yard has been covered with brick and lined by a milled point fence. A brick walkway extends from the sidewalk to an iron stair with gas pipe railing to the main entry. Concrete steps lead under the metal stair to a below-grade opening. The rear of the property is enclosed by a wooden privacy fence.

#### NOTABLE FEATURES DATA

Component

Feature

#### **EXTERIOR MATERIALS DATA**

Roof Component	Material	Color	Treatment	Source	
Bay Roof	Asphalt		Shingled		
Sloped	Not Visible		Not Visible		
Wall Component	Material	Color	Treatment	Source	
Facade	Brick		Stretcher Bond		
Structure Component	Material	Feature		Source	
Foundation	Concrete				
Walls	Brick				
Materials Notes:					

#### WINDOW/DOOR/INTERIOR DATA

Window Location	Aperture Shape	Туре	Lights	Material
2 Flr Windows	Rectangular	Dbl-Hung	6/6	Wood
Bay Windows	Rectangular	Dbl-Hung	6/9 Double	Wood
Bay Windows	Rectangular	Dbl-Hung	8/8	Wood
Bay Windows	Rectangular	Dbl-Hung	6/6	Wood
Door Location	Aperture Shape	Туре	Pamels	Material
Basement	Rectangular	Single	Paneled	Wood/Glass
Main Door	Rectangular	Single	Paneled	Wood/Glass
Notable Interior Plan	n(s)		Notable Interior Feature(s)	

## PLAN/SURVEY/DESIGNATION DATA

Neighborhood:	Capitol Hill	Historic District(s)	
Subdivision:			
Ward/ANC:			
Zoning:		Designation Event(s)	
Contributing:			
Survey(s)		Level(s) of Investigation	
Capitol Hill F &	G Streets (2010)	Permit Research	
		Reconnaissance Survey	

# **PHOTOS - DIGITIZED**

Caption:

# **Undisplayable Image Format**

Path:	C:\Users\CHRS\Document Databases\F&G Street - 2 St\Database\Pictures\Squa	to 11th	
File:	736_5th_Street_NE_facad	e_lookir	ng_NW.JPG
Date::	Photog:		
Code::		R:	Fr:
Caption	:		

# **Undisplayable Image Format**

Path:		HRS\Docum F&G Street e\Pictures\S	- 2 to 11t	h					
File:		reet_NE_fac	-		W.JPG				
Date::		Photog:							
Code::			R:		Fr:				
РНОТС	DS - B/W OF	R NON-DIG	ITIZED						
Photo C	ode	Roll	Frame	(s)	Date	Photographer	Caption		
MISCE Notes:	LLANEOUS	NOTES D	ΑΤΑ						
PERMI	T DATA								
Permit I	ssue Date	Ν	lumber T	уре		Remarks			
10/30/18	389		0952 E	Build					
Permit N	Notes:							]	

BIBLIOGRA	PHIC DATA				 
Short Citation		Туре	Date	Remarks	 -
Bibliographic N	lotes:				 1
SIGNIFICAN	CE DATA				
Study Unit					
Code	Criteria				

Date	Individual	Action
3/18/2010	Trieschmann (LVT), Laura	Record Updated
3/3/2010	Dayton (MSD), Maria	Record Updated
3/3/2010	Dayton (MSD), Maria	Record Created

# **ID Number: 0809-0033**

# **BASICS DATA**

ID Numbe	r: <b>0809-</b>	0033	Year Built:	1889	Data	a Source:	Permit
Number	Extended	Street			Quad	Type of Ad	dress
738		5th Street			NE	Current	
Name(s)				Туре с	of Name		
Rowhous	e, 738 5th S	treet, N.E.					
TaxCode1	TaxCode2	2 TaxCode3	Туре	Expla	in		
0809/0033	3		Square/Lot	Curre	ent		

## STATUS/PURPOSE/USE DATA

Resource Type: Desig. Status:	Building Historic			atus Current: ality:	Extant	
Purpose:	Rowhouse		Co	ndition:	Good	
Function/Use		Start	Source	Stop	Source	Explain
<b>Residential (Sin</b>	gle-Family)	1889	Permit			Original
Residential (Mu	lti-Family)					Current

# **CONSTRUCTION DATA**

Construction Event	Start	Source	Stop	Source	Cost Source
Orig Construction	1889	Permit			1300 Permit
Construction Event	Asso	ciation		Associated	Name
Orig Construction	Build	er		Phillips, Jo	hn W.
Orig Construction	Drig Construction Owner			Danenhower, Washington	
Construction Notes:					
One of four rowhouses co	nstructed from	the same per	rmit (#0952).		

#### **PEOPLE/EVENTS DATA**

Racial Segregation Status:

# SETTING/SHAPE/SIZE DATA

Surroundings: Streetscape:	Urban Intact	С	cross Reference N	otes:
Relate to Othr Bldgs				
Relate to Street:	Face on Setback Line			
Massing:	Row Building/Rectangula	ar Bay		
Footprint:	Rectangular	-		
Number Stories:	2 plus basement			
Bays Wide:	2			
Height:		Outbuildir	пд Туре	Contributing Status
Width:	16			
Depth/Length:	35			
SqFt:				
Volume:				
Lot Width				
Lot Depth/Length:		Outbuildir	ng Notes:	
Lot SqFt:				
Acreage:				
Has Driveway:				

Tuesday, June 25, 2013

Architectural Style(s)

#### Queen Anne Italianate

Exterior & Architectural Notes:

January 2010: Constructed in 1889 by John W. Phillips, this two-story on raised basement, two-bay dwelling is one of four dwellings constructed from the same permit (#0952). With influences of the Queen Anne style and Italianate style, this dwelling is set on a solid concrete foundation. The masonry structure has stretcher-bond brick coursing. A sloped roof with molded and corbeled cornice caps the dwelling. Multiple two-course brick strings highlight the façade (east elevation). The façade features a full-height projecting bay. The bay features a lower-story, corbeled northeast corner. The edges of the first and second stories are chamfered. Window openings on the façade hold 1/1, double-hung, vinyl-sash with concrete sills and soldier-brick segmental arches. The western bay on the first story features a round headed window with soldier-brick arch and keystone. The main entry is located in the northern bay of the first story. This opening holds a single-leaf, paneled metal door and single-light transom. A molded brick hood composed of a pediment supported by corbeled pilasters completes the opening. The below-grade door opening holds a single-leaf, paneled metal door with lights. The west (rear) elevation has been parged. Fenestration consists of a paired 1/1, double-hung, vinyl-sash window. Additional details were not visible from the public right-of-way.

#### Site Notes:

January 2010: This dwelling is located west of 5th Street, N.E. and is set back from the sidewalk approximately fifteen feet. The south (side) elevation is attached to 736 5th Street, N.E. and the north (side) elevation to 740 5th Street, N.E. The elevated front yard has been covered with brick and lined by a milled point fence. An iron stair with gas pipe railing provides access to the main entry. Steps lead under the iron stair to a below-grade opening. The rear of the property was not visible from the public right-of-way.

#### **NOTABLE FEATURES DATA**

Component

Feature

#### **EXTERIOR MATERIALS DATA**

Roof Component	Material	Color	Treatment	Source	
Sloped	Not Visible		Not Visible		
Wall Component	Material	Color	Treatment	Source	
Facade	Brick		Stretcher Bond		
Structure Component	Material	Feature		Source	
Foundation	Concrete				
Walls	Brick				
Materials Notes:					

#### WINDOW/DOOR/INTERIOR DATA

Window Location	Aperture Shape	Туре	Lights	Material	
2 Flr Windows	Rectangular	Dbl-Hung	1/1	Vinyl	
Bay Windows	Rectangular	Dbl-Hung	1/1	Vinyl	
Door Location	Aperture Shape	Туре	Pamels	Material	
Basement	Rectangular	Single	Paneled	Metal/Glas	
Main Door	Rectangular	Single	Paneled	Metal	
Notable Interior Plan	U	•	Notable Interior Feature(s)	Metal	

Interior Notes:

#### PLAN/SURVEY/DESIGNATION DATA

Neighborhood:	Capitol Hill	Historic District(s)	
Subdivision:			
Ward/ANC:			
Zoning:		Designation Event(s)	
Contributing:			
Survey(s)		Level(s) of Investigation	
Capitol Hill F &	G Streets (2010)	Permit Research	
		Reconnaissance Survey	
PHOTOS - DIG	SITIZED		

# Undisplayable Image Format

Path: C:\Users\CHRS\Documents\CHRS Databases\F&G Street - 2 to 11th St\Database\Pictures\Square 0809\			
File:	738_5th_Street_NE_facade_lo	oking_	NW.JPG
Date::	Photog:		
Code::	R:		Fr:
Caption	:		

# Undisplayable Image Format

Path:	C:\Users\CHRS\Docu Databases\F&G Stree St\Database\Pictures\	t - 2 to 11th	
File:	738_5th_Street_NE_fa	acade_lookii	ng_SW.JPG
Date::	Photog:		
Code::		R:	Fr:
Caption			

Path:	C:\Users\CHRS\Docume Databases\F&G Street - St\Database\Pictures\So	2 to 11th	
File:	738_5th_Street_NE_read	r_looking_	NE.JPG
Date::	Photog:		
Code::		R:	Fr:

## **PHOTOS - B/W OR NON-DIGITIZED**

Photo Code	Roll	Frame(s)

Photographer

Date

Caption

# **MISCELLANEOUS NOTES DATA**

Notes:

Caption:

PERMIT DATA					
Permit Issue Date	Number	Туре	Remarks		
10/30/1889	0952	Build			
Permit Notes:					
BIBLIOGRAPHIC DAT	ΓA				
Short Citation		Туре	Date	Remarks	_
Bibliographic Notes:					]
SIGNIFICANCE DATA	A contraction of the second se				
Study Unit					
Code Criteria					

Date	Individual	Action
3/18/2010	Trieschmann (LVT), Laura	Record Updated
3/3/2010	Dayton (MSD), Maria	Record Updated
3/3/2010	Dayton (MSD), Maria	Record Created

# **ID Number: 0809-0032**

# **BASICS DATA**

ID Number	r: <b>0809-</b>	0032	Year Built:	1889	Data Source:	Permit
Number	Extended	Street			Quad Type of Ad	dress
740		5th Street			NE Current	
Name(s)				Туре о	f Name	
Rowhous	e, 740 5th S	treet, N.E.		Comm	on	
TaxCode1	TaxCode2	TaxCode3	Туре	Explai	n	
0809/0032	1		Square/Lot	Curre	nt	

## STATUS/PURPOSE/USE DATA

Resource Type: Desig. Status:	Building Historic			Status Current: Extant Quality: Condition: Good				
Purpose:	Rowhouse		Co					
Function/Use		Start	Source	Stop	Source	Explain		
<b>Residential (Sin</b>	gle-Family)	1889	Permit			Original		
Residential (Mu	lti-Family)					Current		

# **CONSTRUCTION DATA**

Construction Event	Start	Source	Stop	Source	Cost Source		
Orig Construction	1889	Permit			1300 Permit		
Construction Event	Association			Associated Name			
Orig Construction	Builder			Phillips, John W.			
Orig Construction	Owner			Danenhower, Washington			
Construction Notes:							
One of four rowhouses constructed from the same permit (#0952).							

#### **PEOPLE/EVENTS DATA**

Racial Segregation Status:

# SETTING/SHAPE/SIZE DATA

Surroundings: Streetscape:	Urban Intact	Cross Referen	nce Notes:
Relate to Othr Bldgs			
Relate to Street:	Face on Setback Line		
Massing:	Row Building/Rectangula	r Bav	
Footprint:	Rectangular		
Number Stories:	2 plus basement		
Bays Wide:	2	L	
Height:		Outbuilding Type	Contributing Status
Width:	16		
Depth/Length:	35		
SqFt:			
Volume:			
Lot Width			
Lot Depth/Length:		Outbuilding Notes:	
Lot SqFt:			
Acreage:			
Has Driveway:			

Tuesday, June 25, 2013

Architectural Style(s)

#### Queen Anne Italianate

Exterior & Architectural Notes:

January 2010: Constructed in 1889 by John W. Phillips, this two-story on raised basement, two-bay dwelling is one of four dwellings constructed from the same permit (#0952). With influences of the Queen Anne style and Italianate style, this dwelling is set on a solid concrete foundation. The masonry structure has stretcher-bond brick coursing. A sloped roof with molded and corbeled cornice caps the dwelling. Two-course brick sill strings highlight the façade (east elevation). The façade features a full-height projecting bay. The bay features a lower-story, corbeled northeast corner and chamfered first- and second-story edges. Window openings on the façade hold 1/1 and 6/6 double-hung wood-sash windows. The lower story and first story of the projecting bay feature large, single-light fixed picture windows. The lower-level opening has a soldier-brick segmental arch. The first- and second-story openings have soldier-brick segmental arches with drip molding. The main entry is located in the northern bay of the first story. This opening holds a single-leaf, wood-frame glass door and single-light transom. The below-grade door opening holds a single-leaf, paneled wood door with lights and single-light transom. The west (rear) elevation was not visible from the public right-of-way.

#### Site Notes:

January 2010: This dwelling is located west of 5th Street, N.E. and is set back from the sidewalk approximately fifteen feet. The south (side) elevation is attached to 738 5th Street, N.E. and the north (side) elevation to 421 H Street, N.E. The elevated front yard has been covered with brick and lined by a milled point fence. An metal stair provides access to the main entry. Steps lead under the metal stair to a below-grade opening. The rear of the property was not visible from the public right-of-way.

#### **NOTABLE FEATURES DATA**

Component

Feature

#### **EXTERIOR MATERIALS DATA**

Roof Component	Material	Color	Treatment	Source
Sloped	Not Visible		Not Visible	
Wall Component	Material	Color	Treatment	Source
Facade	Brick		Stretcher Bond	
Structure Component	Material	Feature		Source
Foundation	Concrete			
Walls	Brick			
Materials Notes:				
Materials Notes.				

#### WINDOW/DOOR/INTERIOR DATA

indow Location	Aperture Shape	Туре	Lights	Material
Flr Windows	Rectangular	Dbl-Hung	6/6	Wood
ay Windows	Rectangular	Dbl-Hung	6/6	Wood
ay Windows	Rectangular	Dbl-Hung	1/1 Double	Wood
ay Windows	Rectangular	Fixed	1-light	Unknown
oor Location	Aperture Shape	Туре	Pamels	Material
asement	Rectangular	Single	Paneled	Wood/Glass
ain Door	Rectangular	Single	Full Glass	Wood/Glass
ain Door Dtable Interior Plan	0	-	Full Glass	

Interior Notes:

# PLAN/SURVEY/DESIGNATION DATA

Neighborhood:	Capitol Hill	Historic District(s)	
Subdivision:			
Ward/ANC:			
Zoning:		Designation Event(s)	
Contributing:			
Survey(s)		Level(s) of Investigation	
Capitol Hill F &	G Streets (2010)	Permit Research	
		Reconnaissance Survey	
		Reconnaissance Survey	
PHOTOS - DIG	GITIZED		

# Undisplayable Image Format

Path: File:	C:\Users\CHRS\Documents\C Databases\F&G Street - 2 to St\Database\Pictures\Square 740 5th Street NE facade I	l 1th 0809\	
1 110.		ooning	
Date::	Photog:		
Code::	R	:	Fr:
Caption			

# **Undisplayable Image Format**

	s\CHRS\Docu ses\F&G Stree							
	base\Pictures n_Street_NE_f	•		SW.JPG				
Date::	Photog:							
Code::		R:		Fr:				
PHOTOS - B/W	V OR NON-DI	GITIZE	)					
Photo Code	Roll	Fram	ne(s)	Date	Photogra	apher	Caption	
	OUS NOTES	DATA						
Notes:								
PERMIT DATA								
Permit Issue Date	e	Number	Туре		Remarks			
10/30/1889		0952	Build					
Permit Notes:								
BIBLIOGRAPH								
Short Citation				Туре	Date	Remarks		

# SIGNIFICANCE DATA

Study Unit
Code Criteria

Date	Individual	Action
3/18/2010	Trieschmann (LVT), Laura	Record Updated
3/3/2010	Dayton (MSD), Maria	Record Updated
3/3/2010	Dayton (MSD), Maria	Record Created

ID Number: 0809-0029

# **BASICS DATA**

ID Number:	0809-	0029	Year B	uilt: <b>1876</b>	Dat	a Source:	Permit	
Number E	Extended	Street			Quad	Type of Ac	dress	
409		H Street			NE	Current		
Name(s)				Туре	of Name			
Dwelling/St	tore, 409 H	Street, N.E.		Com	imon			
TaxCode1	TaxCode2	TaxCode3	Туре	Exp	lain			
0809/0029			Square/L	ot Cur	rent			
STATUS/F	PURPOSE	USE DATA	L .					
Resource T	ype: Build	ling		S	itatus Cur	rent: Extan	:	
Desig. Statu	us: Histo	oric		C	uality:			
Purpose:	Store	e & Dwelling		C	ondition:	Poor		
Function/Us	se		Start	Source	Stop		Source	Explain
Restaurant	/Dwelling		ca. 1960	Мар				Historic/Current
Store/Dwell	ling		1876	Permit	ca. 19	960	Мар	Original
CONSTRU	JCTION D	ΑΤΑ						
Construction	n Event	St	art S	Source	Stop	Sourc	е	Cost Source
Orig Const	ruction	18	376 I	Permit				9000 Permit
Construction	n Event		Associatio	on		Ass	ociated Na	me
Orig Const	ruction		Owner			Tho	mpson, A.	
Construction	n Notes:							
407-411 H S	Street N.E.	(lots 28-30) v	vere const	ructed toge	ther in 1	876. 409 an	d 411 H St	reet N.E. are extant.

## **PEOPLE/EVENTS DATA**

Racial Segregation Status:

# SETTING/SHAPE/SIZE DATA

Surroundings:	Urban	Cross Reference N	otes:
Streetscape:	Intact		
Relate to Othr Bldgs:	Attached		
Relate to Street:	Face on Line		
Massing:	Vertical Block		
Footprint:	Rectangular		
Number Stories:	2		
Bays Wide:	3		
Height:		Outbuilding Type	Contributing Status
Width:			
Depth/Length:			
SqFt:			
Volume:			
Lot Width			
Lot Depth/Length:		Outbuilding Notes:	
Lot SqFt:			
Acreage:			
Has Driveway:			

### STYLE/EXTERIOR DATA

#### Italianate

#### Exterior & Architectural Notes:

May 2009: Constructed in 1876, this two-story, three-bay Italianate dwelling and store was originally one of three similar buildings. The building is constructed of brick and is set on a solid brick foundation; the façade has been faced with stretcher-bond brick. A sloping roof caps the dwelling, though the roofing material was not visible from the public right-of-way. A cornice, featuring large wood brackets and modillions, finishes the roof. An interior brick chimney rises from the rear (south) elevation of the building and has a corbeled cap. The first story of the building has been substantially altered since its construction, though the end bays remain door entries. The easternmost bay contains a single-leaf paneled wood door with a one-light wood transom. The westernmost bay contains a single-leaf paneled wood door with a one-light wood transom. The westernmost bay contains a single-leaf from the center of the first story of the façade. The wood-frame projection is set on a solid foundation that is faced with stretcher-bond brick and is capped by a flat roof with overhanging eaves. Fenestration consists of one-light fixed wood windows. A two-light wood transom pierces the main block and is sited above the projection. A molded wood architrave spans the façade and is located above the first story. The second story window openings contain 1/1, double-hung, wood-sash windows with rowlock brick sills. One-light wood transom windows are sited above each window and are set within segmental openings. A rowlock brick segmental window hood complements each opening.

A two-story ell is located on the southeast corner of the rear (south) elevation of the main block. The ell is constructed of seven-course, American-bond brick and is set on a solid foundation; also constructed of seven-course, American-bond brick. A sloping roof caps the ell, though the roofing material was not visible from the public right-of-way. The west elevation of the ell is pierced by 1/1, double-hung, vinyl-sash windows with soldier brick segmental arches.

A two-story, full-width enclosed porch is located on the rear elevation of the ell and is noted on the 1928 Sanborn map as a porch. The first story of the porch has been enclosed with concrete blocks, while the wood-frame second story is clad with asphalt siding. A shed roof caps the enclosed porch. The roofing material was not visible from the public right-of-way. Fenestration consists of a one-light wood fixed window with a square-edged wood surround.

Site Notes:

May 2009: This building is sited on the south side of H Street, NE and directly fronts the concrete sidewalk. The building is adjacent to 407 and 411 H Street, NE. The rear yard is enclosed with a tall wood fence. A public alley, which runs east to west, is paved with concrete and provides access to the rear of the property.

#### NOTABLE FEATURES DATA

|--|

#### **EXTERIOR MATERIALS DATA**

Material	Color	Treatment	Source
Not Visible			
Material	Color	Treatment	Source
Brick	Blue	Painted	
Material	Feature		Source
Brick			
Brick			
	Not Visible Material Brick Material Brick	Not VisibleMaterialColorBrickBlueMaterialFeatureBrick	Not Visible       Material     Color     Treatment       Brick     Blue     Painted       Material     Feature       Brick

#### WINDOW/DOOR/INTERIOR DATA

Window Location	Aperture Shape	Туре	Lights	Material	
Windows (All)	Rectangular	Dbl-Hung	1/1	Wood	
Door Location	Aperture Shape	Туре	Pamels	Material	
First Floor	Rectangular	Panel	6-Panel	Wood	
First Floor	Rectangular	Pnl/Glazed	4-Panel	Wood	
Notable Interior Plar	n(s)		Notable Interior Feature(s)		

# PLAN/SURVEY/DESIGNATION DATA

Neighborhood: Subdivision:	Capitol Hill	Historic District(s)	
Ward/ANC:			
Zoning:		Designation Event(s)	
Contributing:			
Survey(s)		Level(s) of Investigation	
Capitol Hill H St	reet (2009)		

## **PHOTOS - DIGITIZED**

Caption Path: File: Date:: Code::	: C:\Users\CHRS\Documents\CHRS Databases\H Street - 2 to 15th St\Database\Pictures\0809\ H Street_409_facade_looking_SE.JPG Photog: R: Fr:	
Caption	:	
Path: File: Date:: Code::	C:\Users\CHRS\Documents\CHRS Databases\H Street - 2 to 15th St\Database\Pictures\0809\ H Street_409_facade_looking_SW.JPG Photog: R: Fr:	
Caption Path:	C:\Users\CHRS\Documents\CHRS	
	Databases\H Street - 2 to 15th St\Database\Pictures\0809\	
File:	H Street_409_rear_looking_NE.JPG	
Date:: Code::	Photog: R: Fr:	

PHOTOS - B/W	OR NON-DI	GITIZED				
Photo Code	Roll	Frame(s)	Date	Photographer	Caption	

# **MISCELLANEOUS NOTES DATA**

notes.
--------

# PERMIT DATA

Permit Issue Date	Number	Туре		Remarks		
08/31/1876		Build				
Permit Notes:						
BIBLIOGRAPHIC D	ΔΤΑ					
Short Citation			Туре	Date	Remarks	
Bibliographic Notes:						
SIGNIFICANCE DAT	<b>F</b> A					
Study Unit						
Code Criteria						

Date	Individual	Action
7/28/2009	Dayton (MSD), Maria	Record Updated
7/27/2009	Dayton (MSD), Maria	Record Updated
7/27/2009	Dayton (MSD), Maria	Record Created

# **ID Number: 0809-0030**

# **BASICS DATA**

ID Number	: 0809-	0030	Year Built:	1876	Da	ta Source:	Permit
Number	Extended	Street			Qua	d Type of Add	dress
411		H Street			NE	Current	
Name(s)				Type of	Name	)	
Dwelling/S	Store, 411 ⊦	Street, N.E.		Commo	n		
TaxCode1	TaxCode2	TaxCode3	Туре	Explain			
0809/0030			Square/Lot	Curren	t		

## STATUS/PURPOSE/USE DATA

Resource Type: Desig. Status:	Building Historic			Status Current: Extant Quality:					
Purpose:	Store & Dwelling			Condition: Fair					
Function/Use		Start	Source	Stop	Source	Explain			
Residential		ca. 2000	Site Visit			Current			
Dwelling & Stor	е	1876	Permit	ca. 2000	Site Visit	Original			

# **CONSTRUCTION DATA**

Construction Event	Start	Source	Stop	Source	Cost Source		
Rear Addition	ca. 1990	Observatio	on				
Orig Construction	1876	Permit			9000 Permit		
Construction Event	Associa	ociation		Associated Name			
Orig Construction	Owner			Thompson	, A.		
Construction Notes:							
407-411 H Street N.E. (lots 28-30) were constructed together in 1876. 409 and 411 H Street N.E. are extant.							

#### **PEOPLE/EVENTS DATA**

Racial Segregation Status:

# SETTING/SHAPE/SIZE DATA

Surroundings:	Urban	Cross Reference Notes:	
Streetscape:	Intact		
Relate to Othr Bldgs:	Attached		
Relate to Street:	Face on Line		
Massing:	Vertical Block		
Footprint:	Rectangular		
Number Stories:	2		
Bays Wide:	3		
Height:		Outbuilding Type	Contributing Status
Width:			
Depth/Length:			
SqFt:			
Volume:			
Lot Width			
Lot Depth/Length:		Outbuilding Notes:	
Lot SqFt:			
Acreage:			
Has Driveway:			

Tuesday, June 25, 2013

Architectural Style(s)

#### Italianate

Exterior & Architectural Notes:

May 2009: Constructed in 1876, this two-story, three-bay Italianate dwelling and store was originally one of three similar buildings. The building is constructed of brick and is set on a solid brick foundation; the façade has been faced with stretcher-bond brick. A sloping roof caps the dwelling, though the roofing material was not visible from the public right-of-way. A cornice, featuring large wood brackets and modillions, finishes the roof. The first story of the building has been substantially altered since its construction. The central bay of the façade (north elevation) contains double-leaf doors with a one-light wood transom. The eastern bay of the façade has been covered over. The projecting western bay has also been covered with plywood, though paired one-light wood fixed windows are still slightly visible. A molded wood architrave with dentil molding spans the façade of the building and is sited above the first story. The second story segmental window openings contain 1/1, double-hung, vinyl-sash windows with concrete sills. A rowlock brick segmental window hood complements each opening. The fenestration of the rear (south) elevation was not visible.

A two-story ell is located on the southeast corner of the rear elevation and is original to the main block. The ell is constructed of brick and is set on a solid brick foundation. A sloping roof caps the ell.

A two-story, two-bay addition is located on the rear elevation of the ell and was constructed ca. 1990. The masonry addition is parged and is set on a solid foundation; that is also parged. A sloping roof caps the addition. The westernmost bay of the rear elevation contains a single-leaf metal door. Additional fenestration consists of 1/1, double-hung, vinyl-sash windows with header brick sills.

Site Notes:

May 2009: This building is located on the south side of H Street, NE and directly fronts the concrete sidewalk. The building is adjacent to 409 and 413 H Street, NE. The small, grassy rear yard is enclosed with metal chain-link fencing. A public alley, which runs east to west, is paved with concrete and provides access to the rear of the property.

#### NOTABLE FEATURES DATA

Component Feature

#### EXTERIOR MATERIALS DATA

Roof Component	Material	Color	Treatment	Source
Sloped	Not Visible			
Wall Component	Material	Color	Treatment	Source
Facade	Brick	Red	Veneer	
Structure Component	Material	Feature		Source
Foundation	Brick			
Walls	Brick			
Materials Notes:				

#### WINDOW/DOOR/INTERIOR DATA

Window Location	Aperture Shape	Туре	Lights	Material	
Windows (All)	Segmental-Arched	Dbl-Hung	1/1	Vinyl	
Door Location	Aperture Shape	Туре	Pamels	Material	
Main Door	Rectangular	Double			
Notable Interior Plar	n(s)		Notable Interior Feature(s)		
Interior Notes:					

#### PLAN/SURVEY/DESIGNATION DATA

Neighborhood: **Capitol Hill** Subdivision: Ward/ANC: Zoning: Contributing:

Survey(s)

Capitol Hill H Street (2009)

# **PHOTOS - DIGITIZED**

Caption:

Historic District(s)

Designation Event(s)

Level(s) of Investigation

Permit Research **Reconnaissance Survey** 



Path:	C:\Users\CHRS\Documer Databases\H Street - 2 to St\Database\Pictures\080	15th	S
File:	H Street_411_facade_loo	king_S.	JPG
Date::	Photog:		
Code::		R:	Fr:

Caption:




Path:	C:\Users\CHRS\Documents\CHRS Databases\H Street - 2 to 15th St\Database\Pictures\0809\	
File:	H Street_411_facade_looking_SW.JPG	
Date::	Photog:	
Code::	R: Fr:	

Caption:

Path:

File:

Date:: Code::





noto Code	Roll	Frame(s)	Date	Photographer	Cantion
o Code	Roll	Frame(s)	Date	Photographer	Captio

# MI

Notes:

PERMIT DATA					
Permit Issue Date	Number	Туре	Remarks		
08/31/1876	7	Build			_
Permit Notes:					_
BIBLIOGRAPHIC DATA	L				
Short Citation		Туре	Date	Remarks	 _
Bibliographic Notes:					
SIGNIFICANCE DATA					
Study Unit					
Code Criteria					

Date	Individual	Action
7/28/2009	Dayton (MSD), Maria	Record Updated
7/27/2009	Dayton (MSD), Maria	Record Updated
7/27/2009	Dayton (MSD), Maria	Record Created

# **ID Number: 0809-0818**

# **BASICS DATA**

ID Number	<b>0809-</b>	0818	Year Built:	1892	Da	ta Source:	Permit
Number	Extended	Street			Qua	d Type of Ad	dress
417		H Street			NE	Current	
Name(s)				Туре о	f Name	•	
Rowhouse	e, 417 H Str	eet, N.E.		Comm	on		
Sidamo				Currer	nt		
TaxCode1	TaxCode2	2 TaxCode3	Туре	Explai	n		
0809/0818			Square/Lot	Curre	nt		

# STATUS/PURPOSE/USE DATA

Resource Type: Desig. Status:	Building Historic	•			nt: Extant	
Purpose:	Residential		Co	ndition:	Excellent	
Function/Use		Start	Source	Stop	Source	Explain
Residential		1892	Permit			Original
Restaurant			Мар			Historic
Store			Мар			Historic
Store/Cafe			Site Visit			Current

#### **CONSTRUCTION DATA**

Construction Event	Start	Source	Stop	Source	Cost Source
Rehabilitation	2006	Newspaper Clip			
Orig Construction	1892	Permit			8000 Permit
Construction Event	Assoc	iation		Associated Name	e

#### Construction Notes:

One of three rowhouses from the same permit.

#### **PEOPLE/EVENTS DATA**

Racial Segregation Status:

#### SETTING/SHAPE/SIZE DATA

Surroundings:	Urban	Cross Reference N	lotes:
Streetscape:	Intact		
Relate to Othr Bldgs:	Row End (1 of 3)		
Relate to Street:	Face on Line		
Massing:	Vertical Block		
Footprint:	Rectangular		
Number Stories:	2		
Bays Wide:	3		
Height:		Outbuilding Type	Contributing Status
Width:	17		
Depth/Length:	34		
SqFt:			
Volume:			
Lot Width			
Lot Depth/Length:		Outbuilding Notes:	
Lot SqFt:			
Acreage:			
Has Driveway:			

Architectural Style(s)

#### Exterior & Architectural Notes:

May 2009: This two-story, three-bay, single-family dwelling is one of three rowhouses constructed in 1892. The easternmost rowhouse, this building is attached only to the west. Set on a solid brick foundation, this masonry structure has a stretcher-bond brick veneer. The roof type and material cladding were not visible from the public right-of-way. A brick parapet wall features a ogee-molded cornice with modillions and an ogee-molded architrave which extends the width of the dwelling. The facade (north elevation) has a canted one-story projection. The projection has a stretcher-bond brick veneer and features large, single-light storefront windows. An flat roof with ogee-molded cornice caps the projection. Located in the eastern bay of the facade is a recessed half-cant. This bay provides access to the first-story coffee shop via a single-leaf, wood-frame glass door as well as the second-story via a single-leaf, wood door with lights. A large, Craftsman-style transom is located above the bay. The transom window is mirrored to the west via three identical windows which provide balance to the first-story fenestration. Above the first-story openings is a large, molded architrave which extends the width of the three rowhouses. The second story has three window openings with 6/1, double-hung, wood-sash windows. The windows have a molded sill course which also extends the width of the three rowhouses. The outer window openings have soldier brick flat arches with clipped corners. The central bay has a round arch of rowlock bricks, imposts, and keystone. A diamond-shaped concrete medallion is located in the middle of the round arch. The east (side) elevation has a seven-course, American-bond brick veneer and no fenestration. The south (rear) elevation was not visible from the public right-of-way.

#### Site Notes:

May 2009: This building is located south of H Street, NE and directly fronts the concrete sidewalk. The building is attached to 415 H Street, NE to the west while a small alley extends along the east side of the building. The rear of the property was not visible from the public right-of-way.

#### **NOTABLE FEATURES DATA**

Component

Feature

# **EXTERIOR MATERIALS DATA**

Roof Component	Material	Color	Treatment	Source
Sloped	Not Visible			
Wall Component	Material	Color	Treatment	Source
Facade	Brick		Stretcher Bond	
Structure Component	Material	Feature		Source
Foundation	Brick			
Walls	Brick			

# WINDOW/DOOR/INTERIOR DATA

Aperture Shape	Туре	Lights	Material	
Rectangular	Fixed	1	Metal	
Rectangular	Dbl-Hung	6/1	Wood	
Aperture Shape	Туре	Pamels	Material	
Rectangular	Single		Wood/Glass	
	Rectangular Rectangular Aperture Shape	Rectangular     Fixed       Rectangular     Dbl-Hung       Aperture Shape     Type	RectangularFixed1RectangularDbl-Hung6/1Aperture ShapeTypePamels	RectangularFixed1MetalRectangularDbl-Hung6/1WoodAperture ShapeTypePamelsMaterial

Notable Interior Plan(s)

Notable Interior Feature(s)

**Reconnaissance Survey** 

Interior Notes:

# PLAN/SURVEY/DESIGNATION DATA

Capitol Hill H St	reet (2009)	Permit Research	
Survey(s)		Level(s) of Investigation	
Contributing:			
Zoning:		Designation Event(s)	
Ward/ANC:			
Subdivision:			
Neighborhood:	Capitol Hill	Historic District(s)	

## **PHOTOS - DIGITIZED**

Caption:

Path:	C:\Users\CHRS\Documents\CHRS Databases\H Street - 2 to 15th St\Database\Pictures\0809\
File:	H Street_417_facade_looking_SE.JPG
Date::	Photog:
Code::	R: Fr:



Caption:

Path:	C:\Users\CHRS\Docum Databases\H Street - 2 St\Database\Pictures\0	to 15th	
File:	H Street_417_facade_I	ooking_SW	.JPG
Date::	Photog:		
Code::		R:	Fr:



# PHOTOS - B/W OR NON-DIGITIZED

Photo Code	Roll	Fram	e(s)	Date	Photograp	ner	Caption		
MISCELLANEOU	IS NOTES	DATA							
Notes:									
1928 Sanborn: Fur 1960 Sanborn: Res									
PERMIT DATA									
Permit Issue Date		Number	Туре		Remarks				
10/25/1892		0988	Build						
Permit Notes:									
L								]	
BIBLIOGRAPHIC	DATA								
Short Citation				Туре	Date	Remarks			
Bibliographic Notes	:								
L								]	
SIGNIFICANCE [	ATA								
Study Unit									
Code Crit	eria								

Date	Individual	Action	
8/3/2009	Weishar (PJW), Paul	Record Updated	
8/3/2009	Weishar (PJW), Paul	Record Created	

# **ID Number: 0809-0810**

# **BASICS DATA**

ID Number:	0809-	0810	Year Built:	1892	Da	ta Source:	Permit
Number	Extended	Street			Qua	d Type of Ad	dress
415		H Street			NE	Current	
Name(s)				Туре о	f Name	9	
Rowhouse	e, 415 H Str	eet, N.E.		Comm	on		
Liquor/Che	ecks Cashe	ed		Curren	nt		
TaxCode1	TaxCode2	TaxCode3	Туре	Explai	n		
0809/0810			Square/Lot	Curre	nt		

# STATUS/PURPOSE/USE DATA

Resource Type:	•				nt: Extant	
Desig. Status:	Historic			ality:		
Purpose:	Residential		Co	ndition:	Fair	
Function/Use		Start	Source	Stop	Source	Explain
Residential		1892	Permit			Original
Store			Мар			Historic
Vacant			Site Visit			Current

#### **CONSTRUCTION DATA**

Construction Event	Start	Source	Stop	Source	Cost Source	
Addition (Rear)	ca. 1950	Map/Site Visit				
Orig Construction	1892	Permit			8000 Permit	
Construction Event	Associa	ation		Associated	Name	
Orig Construction	Architect			Sommerville, C.W.		
Orig Construction	Builder			Getz, August		
Orig Construction	Owner			Weaver, Ri	ichard, Mrs.	
Construction Notes:						
One of three rowhouses f	rom the same pe	rmit.				

# **PEOPLE/EVENTS DATA**

Racial Segregation Status:

#### SETTING/SHAPE/SIZE DATA

Surroundings:	Urban	Cross Reference N	lotes:
Streetscape:	Intact		
Relate to Othr Bldgs:	Row attached		
Relate to Street:	Face on Line		
Massing:	Vertical Block		
Footprint:	Rectangular		
Number Stories:	2		
Bays Wide:	3		
Height:		Outbuilding Type	Contributing Status
Width:	17		
Depth/Length:	34		
SqFt:			
Volume:			
Lot Width			
Lot Depth/Length:		Outbuilding Notes:	
Lot SqFt:			
Acreage:			
Has Driveway:			

Architectural Style(s)

#### Exterior & Architectural Notes:

May 2009: This two-story, three-bay, single-family dwelling is one of three rowhouses constructed in 1892. The center building of the three, this building is set on a solid brick foundation. The masonry structure has a stretcher-bond brick veneer. The roof type and material cladding were not visible from the public right-of-way. A brick parapet wall features a ogee-molded cornice with modillions and an ogee-molded architrave which extends the width of the dwelling. Fenestration of the façade (north elevation) consists of a single-leaf, metal-frame glass door in the western bay. A large, multi-light transom is located above the door opening. East of the door opening is a projecting one-story, canted bay. The projection has a solid brick foundation fenestrated by large, single-light, metal-sash storefront windows. A flat roof caps the projection and extends across 413 H Street, NE. Located above the projecting bay are three window openings that have been enclosed or painted shut. Located above is a large, ogee-molded architrave that extends the width of the three similar buildings. The second story has three window openings with an projecting sill string that also extends across the width of the three buildings. The openings contain 1/1, double-hung, vinyl-sash windows. The outer bays have soldier brick flat arches while the central bay features a round arch of rowlock bricks, imposts, and keystone. A metal sign is affixed to the second story of the building.

A ca. 1950, two-story addition is located on the south (rear) elevation. The full-width addition has a six-course, Americanbond brick veneer. The roof type and material were not visible from the public right-of-way. The west (side) elevation of the addition has no fenestration. The south (rear) elevation has an enclosed first-story window opening and two, 1/1, double-hung, vinyl-sash windows on the second story. The window openings have rowlock brick sills. The second story has a single-leaf door opening in the eastern bay accessed via a metal stair. The fenestration of the east (side) elevation was not visible from the public right-of-way.

#### Site Notes:

May 2009: This building is located south of H Street, NE and directly fronts the concrete sidewalk. The building is attached to 413 and 417 H Street, NE. The backyard is enclosed by a wood fence and is overgrown with mature trees and vines.

#### **NOTABLE FEATURES DATA**

Component

Feature

#### **EXTERIOR MATERIALS DATA**

Roof Component	Material	Color	Treatment	Source
Sloped	Not Visible			
Wall Component	Material	Color	Treatment	Source
Facade	Brick		Stretcher Bond	
Structure Component	Material	Feature		Source

Foundation Walls	Brick Brick		
Materials Notes:			
<u></u>			

Window Location	Aperture Shape	Туре	Lights	Material	
1 Flr Windows	Rectangular	Fixed	1	Metal	
2 Flr Windows	Rectangular	Dbl-Hung	1/1	Vinyl	
Door Location	Aperture Shape	Туре	Pamels	Material	
Main Door	Rectangular	Single		Metal/Glass	
Notable Interior Plan	n(s)		Notable Interior Feature(s)		
Interior Notes:					
PLAN/SURVEY/D			Lliotoria District(c)		
PLAN/SURVEY/D	ESIGNATION DATA		Historic District(s)		
PLAN/SURVEY/D Neighborhood: C Subdivision:			Historic District(s)		
PLAN/SURVEY/D			Historic District(s)		
PLAN/SURVEY/D Neighborhood: C Subdivision: Ward/ANC: Zoning:					
PLAN/SURVEY/D Neighborhood: C Subdivision: Ward/ANC:					
PLAN/SURVEY/D Neighborhood: C Subdivision: Ward/ANC: Zoning: Contributing:	Capitol Hill		Designation Event(s)		

# **PHOTOS - DIGITIZED**

WINDOW/DOOR/INTERIOR DATA

Caption:

Path:

File:

Date::

Code::



Caption:
Path: C:\Users\CHRS\Documents\CHRS
Detebases\U

C:\Users\CHRS\Documents\CHRS Databases\H Street - 2 to 15th St\Database\Pictures\0809\

Photog:

H Street\_415\_facade\_looking\_SE.JPG

R:

	Databases\H Street - 2 t St\Database\Pictures\08		
File:	H Street_415_facade_lo	oking_SW	.JPG
Date::	Photog:		
Code::		R:	Fr:



Path:

File: Date::

Code::



# PHOTOS - B/W OR NON-DIGITIZED

C:\Users\CHRS\Documents\CHRS Databases\H Street - 2 to 15th St\Database\Pictures\0809\

Photog:

R:

Fr:

Photo Code	Roll	Fram	e(s)	Date	Photograp	oher	Caption		
MISCELLANE	OUSNOTE	SDATA							
Notes:								_	
PERMIT DAT	A								
Permit Issue Da	ite	Number	Туре		Remarks				
10/25/1892		0988	Build						
Permit Notes:									
BIBLIOGRAP	HIC DATA								
Short Citation			Тур	е	Date	Remarks			
Bibliographic No	otes:								
SIGNIFICANC	E DATA								
Study Unit				_					
Code	Criteria								
							-		

Date	Individual	Action
8/3/2009	Weishar (PJW), Paul	Record Updated
8/3/2009	Weishar (PJW), Paul	Record Created

# **ID Number: 0809-0812**

# **BASICS DATA**

ID Number	: <b>0809</b> -	0812	Year Built:	1892	Da	ata Source:	Permit
Number	Extended	Street			Qua	d Type of Ad	dress
413		H Street			NE	Current	
Name(s)				Туре о	f Name	Э	
Single Dw	elling, H St	reet, N.E.		Comm	on		
TaxCode1	TaxCode2	2 TaxCode3	Туре	Explai	n		
0809/0812			Square/Lot	Permi	t		

## STATUS/PURPOSE/USE DATA

Resource Type: Desig. Status:	· · · //· · · · · · · · · · · · · · · ·			Status Current: <b>Extant</b> Quality:		
Purpose:	Residential		Co	ndition:	Boarded up	
Function/Use		Start	Source	Stop	Source	Explain
Residential		1892	Permit			Original
Store			Мар			Historic
Vacant			Site Visit			Current

# **CONSTRUCTION DATA**

Construction Event	Start	Source	Stop	Source	Cost Source
Orig Construction	1892	Permit			8000 Permit
Construction Event	Association		Associated	Associated Name	
Orig Construction	Architect			Sommerville, C.W.	
Orig Construction	Build	ler		Getz, August	
Orig Construction	Owne	er		Weaver, Ri	chard, Mrs.
Construction Notes:					
One of three rowhouses	from the same i	permit.			

# **PEOPLE/EVENTS DATA**

Racial Segregation Status:

# SETTING/SHAPE/SIZE DATA

Surroundings:	Urban	Cross Reference N	lotes:
Streetscape:	Intact		
Relate to Othr Bldgs:	Attached		
Relate to Street:	Face on Line		
Massing:	Vertical Block		
Footprint:	Rectangular		
Number Stories:	2		
Bays Wide:	3		
Height:		Outbuilding Type	Contributing Status
Width:	17		
Depth/Length:	34		
SqFt:			
Volume:			
Lot Width			
Lot Depth/Length:		Outbuilding Notes:	
Lot SqFt:			
Acreage:			
Has Driveway:	]		

Architectural Style(s)

#### Exterior & Architectural Notes:

May 2009: This two-story, three-bay, single-family dwelling is one of three rowhouses constructed in 1892. This is the westernmost building in the group. Attached on both sides, this Colonial Revival-style dwelling is set on a solid brick foundation. This masonry dwelling has a stretcher-bond brick veneer. The roof type and material cladding were not visible from the public right-of-way. A brick parapet wall features a ogee-molded cornice with modillions and an ogee-molded architrave which extends the width of the dwelling. Fenestration of the façade (north elevation) consists of a single-leaf door opening in the western bay. The opening has no door, rather only a metal grate. A one-story, canted bay projects from the façade. The projection has a solid brick foundation and is clad in aluminum siding. Fenestration consists of a two-light, wood-sash window. A flat roof caps the projection and extends across 415 H Street, NE. Three large openings are located above the first-story openings. These openings have been enclosed with vertical-board siding. Located above is a large, ogee-molded architrave that extends the width of the three similar buildings. The second story has three window openings with an projecting sill string that also extends across the width of the three buildings. The central opening and eastern opening are enclosed with plywood while the western bay has no sash and is open. The outer bays have soldier brick flat arches while the central bay features a round arch of rowlock bricks, imposts, and keystone. All of the south (rear) elevation door and window openings have been enclosed with plywood. One-course, rowlock brick segmental arches compliment the openings.

#### Site Notes:

May 2009: This building is located south of H Street, NE and directly fronts the concrete sidewalk. The building is attached to 415 H Street, NE to the east and 411 H Street, NE to the west. The rear of the property is enclosed by a wood fence and is overgrown with mature trees and vines.

# NOTABLE FEATURES DATA

Component

Feature

#### **EXTERIOR MATERIALS DATA**

Roof Component	Material	Color	Treatment	Source
Sloped	Not Visible			
Wall Component	Material	Color	Treatment	Source
Facade	Brick		Stretcher Bond	
Structure Component	Material	Feature		Source
Foundation	Brick			
Walls	Brick			

#### WINDOW/DOOR/INTERIOR DATA

Window Location	Aperture Shape	Туре	Lights	Material	
1st Flr Bay 2 Flr Windows	Rectangular Rectangular	Fixed Missing	2-light Unknown	Wood Unknown	
Door Location	Aperture Shape	Туре	Pamels	Material	
Main Door	Rectangular	Single			

Notable Interior Plan(s)

Notable Interior Feature(s)

**Reconnaissance Survey** 

Interior Notes:

#### PLAN/SURVEY/DESIGNATION DATA

Neighborhood: Subdivision:	Capitol Hill	Historic District(s)
Ward/ANC: Zoning:		Designation Event(s)
Contributing: Survey(s)		Level(s) of Investigation
Capitol Hill H St	reet (2009)	Permit Research

#### **PHOTOS - DIGITIZED**

Caption:

Path:	C:\Users\CHRS\Docum Databases\H Street - 2 St\Database\Pictures\0	to 15th	i
File:	H Street_413_facade_lo	ooking_SE.	JPG
Date::	Photog:		
Code::		R:	Fr:



Caption:

Path:	C:\Users\CHRS\Docur Databases\H Street - 2 St\Database\Pictures\	to 15th	
File:	H Street_413_facade_	looking_SW	JPG
Date::	Photog:		
Code::		R:	Fr:



PHOTOS - B/W OR NON-DIGITIZED

Photo Code	Roll	Fram	e(s)	Date	Photogr	apher	Caption	
MISCELLANEO	JS NOTES	DATA						
Notes:								
This building is or Company map do integrated as a fu two other rowhou	cuments the niture store	e building e. By the 1	utilized a 960 Sanb	s a furniture orn map, the	store. In fact, all building functio	three of the r ned as a stor	owhouses were e, independent o	
PERMIT DATA								
Permit Issue Date		Number	Туре		Remarks			
10/25/1892		0988	Build					
Permit Notes:								
BIBLIOGRAPHI	C DATA							
Short Citation				Гуре	Date	Remarks		
Bibliographic Notes								
Bibliographic Notes	:							
Bibliographic Notes	:							
Bibliographic Notes								
SIGNIFICANCE								

Date	Individual	Action
8/4/2009	Weishar (PJW), Paul	Record Updated
8/4/2009	Weishar (PJW), Paul	Record Created

## **ID Number: 0809-0031**

#### **BASICS DATA**

ID Number:	0809-	0031	Year Built:	1927	Dat	a Source:	Permit
Number I	Extended	Street			Quad	Type of Ad	dress
421		H Street			NE	Current	
Name(s)				Туре о	f Name		
Dwelling/S	tore, 421 H	Street, N.E.		Comm	ion		
Pap & Pete	ey's			Currer	nt		
TaxCode1	TaxCode2	2 TaxCode3	Туре	Explai	in		
0809/0031			Square/Lot	Curre	nt		

#### STATUS/PURPOSE/USE DATA

Resource Type:	Building		Sta	atus Curre	nt: Extant	
Desig. Status:	Historic		Qu	ality:		
Purpose:	Dwelling/Store		Co	ndition:	Good	
Function/Use		Start	Source	Stop	Source	Explain
<b>Dwelling &amp; Stor</b>	re	1927	Permit			Original
Restaurant/Dwe	elling		Site Visit			Current

#### **CONSTRUCTION DATA**

Construction Event	Start	Source	Stop	Source	Cost Source	
Orig Construction	1927	Permit			10000 Permit	
Construction Event	Association			Associated Name		
Orig Construction	Architect			Dittrich, Lloyd H.		
Orig Construction	Builder			Lanigan, W. B.		
Orig Construction	Owner		Gleason, Johanna			
Construction Notes:						

#### **PEOPLE/EVENTS DATA**

Racial Segregation Status:

#### SETTING/SHAPE/SIZE DATA

Surroundings:	Urban	Cross Reference N	lotes:
Streetscape:	Intact		
Relate to Othr Bldgs:	Corner Attached		
Relate to Street:	Face on Line		
Massing:	Vertical Block		
Footprint:	Rectangular		
Number Stories:	2		
Bays Wide:			
Height:		Outbuilding Type	Contributing Status
Width:	16		
Depth/Length:	52		
SqFt:			
Volume:			
Lot Width			
Lot Depth/Length:		Outbuilding Notes:	
Lot SqFt:			
Acreage:			
Has Driveway:	]		

#### STYLE/EXTERIOR DATA

Architectural Style(s)

#### Exterior & Architectural Notes:

May 2009: This two-story building was designed by Lloyd H. Dittrich and built by W.B. Lanigan in 1927. It is five bays wide and one bay deep. The brick building is faced with stretcher-bond brick. The concrete foundation is covered in fivecourse, American-bond brickwork. A brick parapet wall that is finished with a concrete cap obscures the roof. The north (front) and east (side) elevations features a one-story projection that was constructed after 1960. It is fenestrated by a continual band of one-light fixed windows. The entry, which is centrally placed on the façade, does not project. It holds a double-leaf glass door in a metal frame with sidelights. The second story (on both the north and east elevations) features large one-light fixed windows. The windows are set in a brick surround with concrete corner blocks. A concrete sill course is sited beneath with second-story windows. Above the windows is a wide concrete belt course.

Off the west (side) elevation of the main block is a small, one-story, one-bay vestibule that may be original to the building. It is veneered in stone and is fenestrated by a single-leaf glass door set in a metal frame. Above the entry is a transom.

#### Site Notes:

May 2009: This property is located in the southwest corner of H Street, NE and 5th Street, NE. The building front a concrete sidewalk on the north (front) and east (side) elevations. The lot is wide and narrow. The building located at 417 H Street is located to the east.

#### **NOTABLE FEATURES DATA**

Feature

#### **EXTERIOR MATERIALS DATA**

Roof Component	Material	Color	Treatment	Source	
Wall Component	Material	Color	Treatment	Source	
Facade	Brick		Stretcher Bond		
Structure Component	Material	Feature		Source	
Foundation	Concrete				
Walls	Brick				
Materials Notes:					

#### WINDOW/DOOR/INTERIOR DATA

Window Location	Aperture Shape	Туре	Lights	Material	
1st Flr Bay	Rectangular	Fixed	1-light		
2 FIr Windows	Rectangular	Fixed	1-light		
Door Location	Aperture Shape	Туре	Pamels	Material	
Main Door	Rectangular	Single		Metal/Glass	
Notable Interior Plar	n(s)		Notable Interior Feature(s)		

Interior Notes:

#### PLAN/SURVEY/DESIGNATION DATA

 Neighborhood:
 Capitol Hill
 Historic District(s)

 Subdivision:
 Ward/ANC:
 Designation Event(s)

 Zoning:
 Designation Event(s)

 Contributing:
 Level(s) of Investigation

 Survey(s)
 Level(s) of Investigation

 Capitol Hill H Street (2009)
 Permit Research Reconnaissance Survey

#### **PHOTOS - DIGITIZED**

Caption:





Caption:



Path:	C:\Users\CHRS\Documents\CHRS Databases\H Street - 2 to 15th St\Database\Pictures\0809\						
File:	H Street_421_facade_lo	oking_SW	.JPG				
Date::	Photog:						
Code::		R:	Fr:				

Caption:
----------



Path:	C:\Users\CHRS\Documents\CHRS Databases\H Street - 2 to 15th St\Database\Pictures\0809\						
File:	H Street_421_side_looking_W.JPG						
Date::	Photog:						
Code::	R:	Fr:					

#### PHOTOS - B/W OR NON-DIGITIZED

Photo Code	Roll	Fram	e(s)	Date	Photograp	her	Caption	
MISCELLANEO	US NOTES	S DATA						
Notes:								
1928 Sanborn Ma 1960 Sanborn Ma	ap: Store ap: Store							
PERMIT DATA								
Permit Issue Date		Number	Туре		Remarks			
06/22/1927		10532	Build					
Permit Notes:								
BIBLIOGRAPHI	C DATA							
Short Citation				Туре	Date	Remarks		
Bibliographic Note	s:							
SIGNIFICANCE	DATA							
Study Unit								
Code Cr	iteria						-	

Date	Individual	Action
8/4/2009	Dayton (MSD), Maria	Record Updated
8/4/2009	Dayton (MSD), Maria	Record Created

## **ID Number: 0809-0028**

#### **BASICS DATA**

ID Number:	0809-	0028	Year	Built: 187	6 Da	ta Source:	Permit	
Number Exte	ended	Street			Qua	d Type of Ad	dress	
407		H Street			NE	Current		
Name(s)				Ту	/pe of Name	e		
Dwelling/Stor	e, 407 H	Street, N.E.		C	ommon			
TaxCode1 Ta	axCode2	TaxCode3	Туре	E	xplain			
0809/0028			Square/	Lot C	Current			
STATUS/PU	RPOSE	USE DATA						
Resource Type			-		Status Cu	rrent: Extant		
Desig. Status:	Histo	oric			Quality:			
Purpose:	Dwel	ling/Store			Condition:	Fair		
Function/Use			Start	Sourc	e Stop	)	Source	Explain
Dwelling & St	ore		1876	Permi	t			Original
Vacant				Map/S	Site V			Current
CONSTRUC	TION D	ΑΤΑ						
Construction E	vent	S	art	Source	Stop	Sourc	e	Cost Source
Orig Construc	tion	18	376	Permit				9000 Permit
Construction E	vent		Associa	tion		Asso	ociated Na	me
Orig Construc	tion		Owner			Tho	mpson, A.	
Construction N	otes:							
407-411 H Str	eet, NE	were constru	cted in 1	876 by A. <sup>-</sup>	Thompson	under the sa	ame perm	it (#7).

#### **PEOPLE/EVENTS DATA**

Racial Segregation Status:

#### SETTING/SHAPE/SIZE DATA

Surroundings:	Urban	Cross Reference	e Notes:
Streetscape:	Intact		
Relate to Othr Bldgs:	Attached		
Relate to Street:	Face on Line		
Massing:	Vertical Block		
Footprint:	Rectangular		
Number Stories:	2		
Bays Wide:	2		
Height:		Outbuilding Type	Contributing Status
Width:			
Depth/Length:			
SqFt:			
Volume:			
Lot Width			
Lot Depth/Length:		Outbuilding Notes:	
Lot SqFt:			
Acreage:			
Has Driveway:	]		

Architectural Style(s)

#### Exterior & Architectural Notes:

May 2009: This two-story, three-bay building was constructed in 1876. The building is set on a solid brick foundation and is constructed of brick faced with stretcher-bond brick. A stepped brick parapet wall topped by metal flashing obscures the roof from the public right-of-way. Plywood covers the fenestration on the first story, which appears to be made up of a centrally placed window flanked by two entrances. A vinyl awning spans the façade and shades the first story. The western two bays on the second story are also covered by plywood. The easternmost bay holds a 1/1, doublehung, vinyl-sash window. Each window opening on the second story features a concrete sills and a vinyl awning. The east and west (side) elevations are obscured by adjoining buildings.

Site Notes:

May 2009: This property is located on the south of H Street, NE. It fronts a concrete sidewalk. The building is adjacent 405 H Street, which is located to the west, and 409 H Street, which is located to the east.

<b>NOTABLE FEATURES</b>	DATA
-------------------------	------

Component

Feature

#### **EXTERIOR MATERIALS DATA**

Roof Component	Material	Color	Treatment	Source	
Wall Component	Material	Color	Treatment	Source	
Facade	Brick		Stretcher Bond		
Structure Component	Material	Feature		Source	
Foundation	Brick				
Walls	Brick				
Materials Notes:					

WINDOW/DOOR/INTERIOR DATA
---------------------------

Window Location	Aperture Shape	Туре	Lights	Material
2 FIr Windows	Rectangular	Dbl-Hung	1/1	Vinyl
Door Location	Aperture Shape	Туре	Pamels	Material

Notable Interior Plan(s)

Notable Interior Feature(s)

Interior Notes:

# PLAN/SURVEY/DESIGNATION DATA Neighborhood: Capitol Hill Subdivision: Historic District(s) Ward/ANC: Designation Event(s) Zoning: Designation Event(s) Contributing: Level(s) of Investigation Survey(s) Level(s) of Investigation Capitol Hill H Street (2009) Permit Research Reconnaissance Survey

#### **PHOTOS - DIGITIZED**

#### Caption:



Path:	C:\Users\CHRS\Documents\CHRS Databases\H Street - 2 to 15th St\Database\Pictures\0809\
File:	H Street_407_facade_looking_SE.JPG
Date::	Photog:

Code::	 R:	Fr:
-		

Caption:



Path:	C:\Users\CHRS\Documents\CH Databases\H Street - 2 to 15th St\Database\Pictures\0809\	RS
File:	H Street_407_facade_looking_	SW.JPG
Date::	Photog:	
Code::	R:	Fr:

#### PHOTOS - B/W OR NON-DIGITIZED

Photo Code	Roll	Frame(s)	Date	Photographer	Caption

#### **MISCELLANEOUS NOTES DATA**

#### PERMIT DATA

Dermit Jacus Data	Nivershare	Turne	Dementer		
Permit Issue Date	Number		Remarks		
08/31/1876	7	Build			
Permit Notes:					
BIBLIOGRAPHIC DAT	4				
Short Citation		Туре	Date	Remarks	
Bibliographic Notes:					
SIGNIFICANCE DATA					
Study Unit					
Code Criteria					

Date	Individual	Action
8/4/2009	Dayton (MSD), Maria	Record Updated
8/4/2009	Dayton (MSD), Maria	Record Created

## **ID Number: 0809-0025**

#### **BASICS DATA**

ID Number	r: 0809	9-0025	Year	Built: <b>18</b> 7	72-1873	Dat	ta Source:	Tax R	ecords			
Number	Extended	Street			(	Quad	dType of Add	ress				
401		H Street			1	NE	Current			-		
Name(s)				т	ype of N	ame						
Dwelling/s	Store, 401	H Street, N.E	•	C	ommon							
Institute fo	or Behavio	oral Change a	nd Resear	ch C	urrent							
TaxCode1	TaxCode	2 TaxCode3	3 Туре	I	Explain							
0809/0025			Square/	Lot	Current							
STATUS/	PURPOS	E/USE DAT	A									
Resource .	Type: Bui	Iding			Status	Cur	rent: Extant					
Desig. Sta	tus: His	toric			Quality	/:						
Purpose:	Dw	elling/Store			Condit	ion:	Fair					
Function/U	lse		Start	Sourc	e s	Stop	S	ource	Expla	ain		
Dwelling &	& Store		1872-18	73 Writt	en Da				Origi	nal	_	
Office				Site \	/isit				Curre	ent		
CONSTR	UCTION	DATA										
Construction	on Event	\$	Start	Source	St	ор	Source		Co	st Source		
Orig Cons	struction	1	872-1873	Tax Rec	ords							
Construction	on Event		Associa	lion			Assoc	ciated N	lame		_	
Constructio	on Notes:											
PEOPLE	/EVENTS	DATA										I
Racial Seg	regation S	tatus:										
SETTING	/SHAPE/	SIZE DATA										

Surroundings:	Urban	С	Cross Reference Notes:	
Streetscape: Relate to Othr Bldgs:	Intact			
Relate to Street:	Corner Attached Face on Line			
Massing:	Vertical Block			
-				
Footprint:	Rectangular			
Number Stories:	2			
Bays Wide:	3			
Height:		Outbuildin	пд Туре	Contributing Status
Width:				
Depth/Length:				
SqFt:				
Volume:				
Lot Width				
Lot Depth/Length:		Outbuildin	ng Notes:	
Lot SqFt:				
Acreage:				
Has Driveway:				

Architectural Style(s)

#### Italianate

Exterior & Architectural Notes:

May 2009: This two-story Italianate building was constructed between 1872 and 1875. The structure is constructed of brick that is veneered in stretcher-bond brick. A wood cornice with modillions, brackets and dentils finishes the roof, which could not be seen from the public right-of-way. A one-story projection spans the north (front) and west (side) elevations. It is veneered in brick and capped by a shed roof of standing-seam metal. The first story of the façade holds a one-light fixed window in the easternmost bay. In the westernmost bay is a single-leaf metal-frame glass door that is recessed from the rest of the projecting first story. It features a one-light transom above and is protected by a cloth awning. Above the first story, spanning the north and west elevations, is a wood cornice with modillions. The top of the cornice is covered in standing-seam metal. The second story of the façade is fenestrated by one-light fixed windows with drip molding and wood sills. The west (side) elevation has one-light fixed windows that fenestrate the first story projection. Above the projection, but still on the first story are paired and tripled one-light fixed windows. On the second story of the west elevation are one-light fixed windows with brick segmental arches and wood sills. Adjoining buildings obscure the south (rear) and east (side) elevations of this resource.

Site Notes:

May 2009: This property is located on the southeast corner of the intersection of H Street, NE and 4th Street, NE. The building fronts a concrete sidewalk on its north and west elevations. The building located at 403 H Street abuts the east (side) elevation. Adjacent to the south (rear) elevation is 735 4th Street.

#### **NOTABLE FEATURES DATA**

Component

Feature

#### **EXTERIOR MATERIALS DATA**

Roof Component	Material	Color	Treatment	Source
Wall Component	Material	Color	Treatment	Source
Facade	Brick		Stretcher Bond	
Structure Component	Material	Feature		Source
Foundation	Brick			
Walls	Brick			
Materials Notes:				

#### WINDOW/DOOR/INTERIOR DATA

Window Location	Aperture Shape	Туре	Lights	Material
1 Flr Windows	Rectangular	Fixed	1-light	
2 FIr Windows	Rectangular	Fixed	1-light	
Door Location	Aperture Shape	Туре	Pamels	Material
Main Door	Rectangular	Single		Metal/Glass
Notable Interior Plan(s)			Notable Interior Feature(s)	

Interior Notes:

#### PLAN/SURVEY/DESIGNATION DATA

Neighborhood: Capitol Hill Subdivision: Ward/ANC: Historic District(s)

Tuesday, June 25, 2013

Survey(s)

Capitol Hill H Street (2009)

Designation Event(s)

Level(s) of Investigation

Permit Research Reconnaissance Survey Tax Book Research

#### **PHOTOS - DIGITIZED**

Caption:



Caption:

j	
<b>F</b>	
Fr:	

Path:	C:\Users\CHRS\Doc Databases\H Street St\Database\Picture	- 2 to 15th	S
File:	H Street_401_facad	e_looking_S	W.JPG
Date::	Photog	:	
Code::		R:	Fr:
oue		κ.	F1.

#### PHOTOS - B/W OR NON-DIGITIZED

Photo Code	Roll	Frame(s)	Date	Photographer	Caption	
MISCELLANE	OUS NOTES	DATA				
Notes:						
1872-1873 Gene	ral Assessme now addresse	ent book notes tha	t the lot was ow	(originally known as Lot 6 ned by William W. Corcor t had an assessed value o	an. Corcoran also	
	,		<b>U</b> (	Vol. 13 of 18) Records of 0 chives Building, Washingt		
	,		<b>U</b> (	Vol. 14 of 18) Records of C chives Building, Washingt		
1928 Sanborn M	an: Store					

1928 Sanborn Map: Store 1960 Sanborn Map: Store

**PERMIT DATA** 

Permit Issue Date

Number Type

Remarks

Permit Notes:				
BIBLIOGRAPHIC DATA				
Short Citation	Туре	Date	Remarks	
Bibliographic Notes:				
SIGNIFICANCE DATA				
Study Unit				
Code Criteria				

Date Ir	ndividual	Action
9/14/2009 D	Dayton (MSD), Maria	Record Updated
8/26/2009 D	Dayton (MSD), Maria	Record Updated
8/5/2009 D	Dayton (MSD), Maria	Record Updated
8/5/2009 D	Dayton (MSD), Maria	Record Created

## **ID Number: 0809-0026**

#### **BASICS DATA**

ID Number:	0809	-0026	Year E	Built: <b>1872</b>	<b>-1873</b> Da	ta Source:	Tax F	ecords			
Number E	Extended	Street			Qua	d Type of A	ddress				
403		H Street			NE	Current			-		
Name(s)				Тур	e of Name	9					
Dwelling/S	tore, 403 I	H Street, N.E	Ξ.	Со	mmon						
TaxCode1	TaxCode	2 TaxCode	3 Туре	Ex	plain						
0809/0026			Square/I	Lot Cu	ırrent						
STATUS/F	PURPOSI	E/USE DA1	ΓA								
Resource T	ype: Buil	ding			Status Cu	rrent: Extan	t				
Desig. Statu	us: Hist	oric			Quality:						
Purpose:	Dwe	elling/Store			Condition:	Fair					
Function/Us	se		Start	Source	Stop	1	Source	Expla	ain	_	
Dwelling &	Store		1872-187	73 Written	Da			Orig	inal		
Dwelling/D	ry Cleanin	ng		Map/Sit	te V			Histo	oric		
Vacant				Site Vis	sit			Curr	ent		
CONSTRU		DATA									
Construction	n Event		Start	Source	Stop	Sour	ce	Co	ost Source		_
Orig Const	ruction		1872-1873	Tax Recor	ds						
Construction	n Event		Associat	ion		Ass	ociated I	Name		-	
Construction	n Notes:										
											]
PEOPLE/	EVENTS	DATA									
Racial Segr	egation St	atus:									

#### SETTING/SHAPE/SIZE DATA

Surroundings:	Urban	Cross Reference N	lotes:	
Streetscape:	Intact		-	
Relate to Othr Bldgs:	Attached			
Relate to Street:	Face on Line			
Massing:	Vertical Block			
Footprint:	Rectangular			
Number Stories:	2			
Bays Wide:	3			-
Height:		Outbuilding Type	Contributing Status	
Width:				
Depth/Length:				
SqFt:				
Volume:				
Lot Width				
Lot Depth/Length:		Outbuilding Notes:		
Lot SqFt:				
Acreage:				
Has Driveway:	]			

Architectural Style(s)

#### Italianate

Exterior & Architectural Notes:

May 2009: This two-story, three-bay Italianate building was constructed between 1872 and 1873. The structure is constructed of brick that is veneered in stretcher-bond brick. A wood cornice with modillions, brackets and dentils finishes the roof, which could not be seen from the public right-of-way. The first story of the façade features a centrally-placed, one-story, three-sided projection. The projection is fenestrated by paired one-light storefront windows. It has wood boards under the windows and at the top of the projection is an ogee-molded cornice. Above the projection, but still on the first story, are two window openings. The eastern opening is covered in plywood, and the western opening holds a small two-light window. East of the projection on the first story is a single-leaf entrance that is obscured by a plywood cover. West of the projection is a single-leaf paneled wood door with a light and a two-light transom above. The second-story openings are covered in plywood and features drip molding and wood sills. The east and west (side) elevations are obscured by adjoining buildings.

#### Site Notes:

May 2009: This property is located on the south of H Street, NE. It fronts a concrete sidewalk. . The building is adjacent 401 H Street, which is located to the west, and 405 H Street, which is located to the east.

#### NOTABLE FEATURES DATA

Component

Feature

#### **EXTERIOR MATERIALS DATA**

Roof Component	Material	Color	Treatment	Source	
Wall Component	Material	Color	Treatment	Source	
Facade	Brick		Stretcher Bond		
Structure Component	Material	Feature		Source	
Foundation	Brick				
Walls	Brick				
Materials Notes:					

#### WINDOW/DOOR/INTERIOR DATA

Window Location	Aperture Shape	Туре	Lights	Material
1st Flr Bay	Rectangular	Fixed	1-light	
Door Location	Aperture Shape	Туре	Pamels	Material
First Floor	Rectangular	Single	Paneled	Wood/Glass
Notable Interior Plar	n(s)		Notable Interior Feature(s)	

Interior Notes:

#### PLAN/SURVEY/DESIGNATION DATA

Neighborhood:	Capitol Hill	Historic District(s)
Subdivision:		
Ward/ANC:		
Zoning:		Designation Event(s)
Contributing:		

Survey(s)

Capitol Hill H Street (2009)

Level(s) of Investigation

Permit Research Reconnaissance Survey Tax Book Research

#### **PHOTOS - DIGITIZED**

Caption:

Path:	C:\Users\CHRS\Docume Databases\H Street - 2 to St\Database\Pictures\08	o 15th 09\	
File:	H Street_403_facade_lo	oking_SE	.JPG
Date::	Photog:		
Code::		R:	Fr:

Path:	C:\Users\CHRS\Docun Databases\H Street - 2 St\Database\Pictures\(	to 15th	5
File:	H Street_403_facade_l	ooking_SW	.JPG
Date::	Photog:		
Code::		R:	Fr:

PHOTOS - B/W OR NON-DIGITIZED								
Photo Code	Roll	Frame(s)	Date	Photographer	Caption			
		DATA						
MISCELLANEOUS NOTES DATA								

Notes:

1872-1873 General Asse	essment book notes that the l dressed as 401 and 405 H Stre	hat Lot 26 (originally known as Lot 6) w ot was owned by William W. Corcoran. eet. The lot had an assessed value of \$1	Corcoran also
		hington. (Vol. 13 of 18) Records of Gov ational Archives Building, Washington,	
District of Columbia, Re	ecord Group 351 (Entry 46), N	hington. (Vol. 14 of 18) Records of Gov ational Archives Building, Washington,	
1928 Sanborn Map: Sto 1960 Sanborn Map: Dry			
PERMIT DATA			
Permit Issue Date	Number Type	Remarks	

Permit Notes:

#### **BIBLIOGRAPHIC DATA**

Short Citati	on	Туре	Date	Remarks	
Bibliograph	ic Notes:				
SIGNIFIC	ANCE DATA				
Study Unit					
Code	Criteria				

Date	Individual	Action
9/14/2009	Dayton (MSD), Maria	Record Updated
8/5/2009	Dayton (MSD), Maria	Record Updated
8/5/2009	Dayton (MSD), Maria	Record Created

## **ID Number: 0809-0027**

#### **BASICS DATA**

ID Numbe	er: (	0809-	0027	Year	Built:	1872-187	' <b>3</b> Da	ata Source:	Tax Re	cords		
Number	Extend	ded	Street				Qua	d Type of Addı	ess			
405			H Street				NE	Current			-	
Name(s)						Type of	Name	Э				
Dwelling/	Store,	405 H	Street, N.E	-		Commo	on					
TaxCode1	TaxC	Code2	TaxCode	3 Туре		Explair	۱					
0809/0027	7			Square/	Lot	Currer	nt					
STATUS	/PURF	OSE	USE DAT	Α								
Resource	Type:	Build	ling			Stat	us Cu	rrent: Extant				
Desig. Sta	atus:	Histo	oric			Qua	lity:					
Purpose:		Dwel	ling/Store			Con	dition:	Fair				
Function/L	Jse			Start	5	Source	Stop	S S	ource	Expla	ain	
Dwelling	& Store	Э		1872-18	73 N	Written Da				Origi	nal	
Vacant					5	Site Visit				Curre	ent	
CONSTR	RUCTIO	ON D	ΑΤΑ									
Constructi	ion Eve	nt	:	Start	Sou	irce	Stop	Source		Co	st Source	
Orig Cons	structio	on	•	1872-1873	Тах	Records						
Constructi	ion Eve	nt		Associat	ion			Assoc	iated Na	ame		
Constructi	ion Note	es:										

#### **PEOPLE/EVENTS DATA**

Racial Segregation Status:

#### SETTING/SHAPE/SIZE DATA

Surroundings:	Urban	Cross Reference	Notes:
Streetscape:	Intact		
Relate to Othr Bldgs:	Attached		
Relate to Street:	Face on Line		
Massing:	Vertical Block		
Footprint:	Rectangular		
Number Stories:	2		
Bays Wide:	3		
Height:		Outbuilding Type	Contributing Status
Width:			
Depth/Length:			
SqFt:			
Volume:			
Lot Width			
Lot Depth/Length:		Outbuilding Notes:	
Lot SqFt:			
Acreage:			
Has Driveway:	]		

Architectural Style(s)

#### Italianate

Exterior & Architectural Notes:

May 2009: This two-story, three-bay Italianate building was constructed between 1872 and 1873. The structure is constructed of brick that is veneered in stretcher-bond brick. A wood cornice with modillions, brackets and dentils finishes the roof, which could not be seen from the public right-of-way. The modillions are missing on the western half of the cornice. The first story of the façade features a centrally-placed, one-story, three-sided projection. The projection is veneered in jumbo brick and has a window opening that is covered by plywood. At the top of the projection is an ogee-molded cornice. Above the project, but still on the first story, are small window openings that are also covered in plywood. East of the projection is a single-leaf metal door with a transom that is obscured by a plywood cover. West of the projection is a single-leaf entry that has been boarded over. The second-story openings are covered in plywood and features drip molding and wood sills. The east and west (side) elevations are obscured by adjoining buildings.

#### Site Notes:

May 2009: This property is located on the south of H Street, NE. It fronts a concrete sidewalk. The building is adjacent 403 H Street, which is located to the west, and 407 H Street, which is located to the east.

#### **NOTABLE FEATURES DATA**

-	
Component	Feature

#### **EXTERIOR MATERIALS DATA**

Roof Component	Material	Color	Treatment	Source	
Wall Component	Material	Color	Treatment	Source	
Facade	Brick		Stretcher Bond		
Structure Component	Material	Feature		Source	
Foundation	Brick				
Walls	Brick				
Materials Notes:					

#### WINDOW/DOOR/INTERIOR DATA

Window Location	Aperture Shape	Туре	Lights	Material	
2 Flr Windows	Rectangular	Missing			
Door Location	Aperture Shape	Туре	Pamels	Material	
First Floor	Rectangular	Single		Metal	
Notable Interior Plar	n(s)		Notable Interior Feature(s)		

Interior Notes:

#### PLAN/SURVEY/DESIGNATION DATA

Neighborhood: Subdivision: Ward/ANC:	Capitol Hill	Historic District(s)
Zoning: Contributing:		Designation Event(s)
Survey(s)		Level(s) of Investigation
Capitol Hill H St	reet (2009)	Permit Research

Tuesday, June 25, 2013

#### **PHOTOS - DIGITIZED**

Caption:

	C:\Users\CHR Databases\H St\Database\P H Street_405_	Street - 2 t Pictures\08	o 15th 809\	
Date::	P	hotog:	P	<b>F</b> -
Code::			R:	Fr:

Caption:

Path:	C:\Users\CHRS\Docume Databases\H Street - 2 t St\Database\Pictures\08	o 15th	5
File:	H Street_405_facade_lo	oking_SE.	.JPG
Date::	Photog:		
Code::		R:	Fr:

#### PHOTOS - B/W OR NON-DIGITIZED

Photo Code	Roll	Frame(s)	Date	Photographer	Caption	
	NUI	FIGULEISI		FILULULIADHEI		

#### **MISCELLANEOUS NOTES DATA**

#### Notes:

The 1869-1871 General Assessment book indicates that Lot 27 (originally known as Lot 6) was unimproved. The 1872-1873 General Assessment book notes that the lot was owned by William W. Corcoran. The value of the lot was assessed at \$1,786 or at a rate of .14 for 10,508 square feet. General Assessment, 1869-1871. Corporation of Washington. (Vol. 13 of 18) Records of Government of the District of Columbia, Record Group 351 (Entry 46), National Archives Building, Washington, D.C., p. 714.						
General Assessment, 1872-1873. Corporation of Washington. (Vol. 14 of 18) Records of Government of the District of Columbia, Record Group 351 (Entry 46), National Archives Building, Washington, D.C. p. 657.						
1928 Sanborn Map: Sto 1960 Sanborn Map: Sto						
PERMIT DATA						
Permit Issue Date	Number Type	Remarks				
Permit Notes:						
BIBLIOGRAPHIC DAT	ГА					
Short Citation	Туре	Date	Remarks			

#### SIGNIFICANCE DATA

Study Unit
Code Criteria

Date	Individual	Action
9/14/2009	Dayton (MSD), Maria	Record Updated
8/5/2009	Dayton (MSD), Maria	Record Updated
8/5/2009	Dayton (MSD), Maria	Record Created