ID Number: 1032-0033

BASICS DATA

ID Numbe	er: 1032-	0033	Year Built:	1911	Data Source:	Permit
Number	Extended	Street			Quad Type of Add	ress
1348		C Street			NE Current	
Name(s)				Туре с	of Name	
Rowhous	se, 1348 C St	reet, N.E.		Comm	ion	
TaxCode	1 TaxCode2	TaxCode3	Туре	Expla	in	
1032/003	3		Square/Lot	Curre	ent	

STATUS/PURPOSE/USE DATA

Resource Type:	Building		Sta	atus Currei	nt: Extant	
Desig. Status:	Historic		Qu	ality:		
Purpose:	Rowhouse		Co	ndition:	Good	
Function/Use		Start	Source	Stop	Source	Explain
Residential (Sin	gle-Family)	1911	Permit			Historic/Current

CONSTRUCTION DATA

Construction Event	Start	Source	Stop	Source	Cost Source
Orig Construction	1911	Permit			1200 Permit
Construction Event	Asso	ciation		Associated	Name
Orig Construction	Archi	Architect		Turner, Samuel R.	
Orig Construction	Owne	ər	Merriam, Susan R.		usan R.
Snell, A.B.	Build	ler	Snell, A.B.		
Construction Notes:					
One of seven similar dwe	llings construc	ted from the s	ame permit	(#0267).	

PEOPLE/EVENTS DATA

Racial Segregation Status:

SETTING/SHAPE/SIZE DATA

Surroundings:	Urban		Cross Reference Notes:		
Streetscape:	Intact				
Relate to Othr Bldgs:	Row End (1 of 7)				
Relate to Street:	Raised Front Yard/Setback	c			
Massing:	Row Building/Flat Front				
Footprint:	Irregular				
Number Stories:	2				
Bays Wide:	3				
Height:		Outbuild	ling Type	Contributing Status	
Width:	13				
Depth/Length:	28				
SqFt:					
Volume:					
Lot Width					
Lot Depth/Length:		Outbuild	ling Notes:		
Lot SqFt:					
Acreage:					
Has Driveway:					

Architectural Style(s)

Classical Revival

Exterior & Architectural Notes:

October 2010: Constructed in 1911 by A.B. Snell, this two-story, three-bay Classical Revival-style single-family rowhouse is one of seven similar dwellings constructed from the same permit (#0267). Set on a solid concrete foundation, this brick dwelling is faced with five-course, American-bond brick. A sloping roof caps the dwelling and is complemented by a molded metal cornice and brick corbelling. An interior-side brick chimney rises from the east (side) elevation and an interior-rear brick chimney is located on the north elevation; both have plain brick caps. The façade (south elevation) is fenestrated with a single-leaf, paneled wood door with lights (surmounted by a blind transom) and 1/1, double-hung, vinyl-sash windows. All openings are accented by a concrete lintel. The west (side) elevation has fenestration that is consistent with the façade. The rear (north) elevation is pierced by a single-leaf, paneled wood door with lights. A blind transom and a two-course, rowlock brick segmental arch tops this opening.

Site Notes:

October 2010: This two-story, single-family rowhouse is located on the north side of C Street, N.E. and is set back approximately fifteen feet from the sidewalk. The raised front yard is marked by mature shrubs and is partially bounded by a concrete block retaining wall.

NOTABLE FEATURES DATA

_	
Component	Feature

EXTERIOR MATERIALS DATA

Roof Component	Material	Color	Treatment	Source		
Wall Component	Material	Color	Treatment	Source		
Structure Component	Material	Feature		Source		
Materials Notes:						
WINDOW/DOOR/II	NTERIOR DATA					
Window Location	Aperture Shape	Туре		Lights	Material	
Door Location	Aperture Shape	Туре		Pamels	Material	

Notable Interior Plan(s)

Notable Interior Feature(s)

Interior Notes:

PLAN/SURVEY/DESIGNATION DATA

Neighborhood: Subdivision:	Capitol Hill	Historic District(s)
Ward/ANC:		
Zoning:		Designation Event(s)
Contributing:		
Survey(s)		Level(s) of Investigation
Capitol Hill - Pha	ise 1D	Permit Research

PHOTOS - DIGITIZED

Caption:

Path:	C:\Users\CHRS\Docume Databases\Capitol Hill P St\Database\Pictures\Sq	hase 1D -	11 to 15th	
File:	1348_C_Street_NE_faca	de_lookin	g_NE.JPG	
Date::	Photog:			Constant and a second
Code::		R:	Fr:	

Caption:



Path:	C:\Users\CHRS\Documents\CHRS Databases\Capitol Hill Phase 1D - 11 to 15th St\Database\Pictures\Square 1032 - Re-Sized\				
File:	1348_C_Street_NE_facade_looking_NW.JPG				
Date::	Photog:				
Code::	R: Fr:				

Caption:



Path:	C:\Users\CHRS\Documents\CHRS Databases\Capitol Hill Phase 1D - 11 to 15th St\Database\Pictures\Square 1032 - Re-Sized\
File:	1348_C_Street_NE_rear_looking_S.JPG
Date::	Photog:

Code:: R: Fr:

PHOTOS - B/W OR NON-DIGITIZED

Photo Code	Roll	Frame(s)	Date	Photographer	Caption

MISCELLANEOUS NOTES DATA

Notes:

PERMIT DATA				
Permit Issue Date	Number	Туре	Remarks	
07/15/1911	0267	Build		
Permit Notes:				

BIBLIOGRAPHIC DATA

Short Citatio	on	Туре	Date	Remarks	
Bibliographi	c Notes:				
SIGNIFICA	ANCE DATA				
Study Unit					
Code	Criteria				

Date	Individual	Action
11/5/2010	Dayton (MSD), Maria	Record Updated
11/5/2010	Dayton (MSD), Maria	Record Created

ID Number: 1032-0801

BASICS DATA

ID Numbe	er: 1032-	0801	Year Built:	1911	Da	ta Source:	Permit	
Number	Extended	Street			Quad	d Type of Ad	dress	
1350		C Street			NE	Current		
Name(s)				Туре о	f Name	•		
Rowhous	se, 1350 C St	reet, N.E.		Comm	on			
TaxCode1	TaxCode2	TaxCode3	Туре	Explai	n			
1032/080	1		Square/Lot	Curre	nt			

STATUS/PURPOSE/USE DATA

Resource Type:	Building		Sta	atus Currer	nt: Extant	
Desig. Status:	Historic		Qu	ality:		
Purpose:	Rowhouse		Co	ndition:	Good	
Function/Use		Start	Source	Stop	Source	Explain
Residential (Sir	ngle-Family)	1911	Permit			Historic/Current

CONSTRUCTION DATA

Construction Event	Start	Source	Stop	Source	Cost Source	
Orig Construction	1911	Permit			1200 Permit	
Construction Event	Asso	ciation		Associated	Name	
Orig Construction	Archi	itect		Turner, Sa	muel R.	
Orig Construction	Build	ler		Snell, A.B.		
Orig Construction	Owne	er		Merriam, S	usan R.	
Construction Notes:						
One of seven similar dwel	lings construc	ted from the s	ame permit	(#0267).		

PEOPLE/EVENTS DATA

Racial Segregation Status:

SETTING/SHAPE/SIZE DATA

Surroundings:	Urban		Cross Reference No	otes:
Streetscape:	Intact			
Relate to Othr Bldgs:	Row (1 of 7)			
Relate to Street:	Raised Front Yard/Setback	Σ.		
Massing:	Row Building/Front Porch			
Footprint:	L-Shaped			
Number Stories:	2			
Bays Wide:	2		L	
Height:		Outbuild	ling Type	Contributing Status
Width:	13			
Depth/Length:	28			
SqFt:				
Volume:				
Lot Width				
Lot Depth/Length:		Outbuild	ling Notes:	
Lot SqFt:				
Acreage:				
Has Driveway:				

Architectural Style(s)

Classical Revival

Exterior & Architectural Notes:

October 2010: Constructed in 1911 by A.B. Snell, this two-story, two-bay Classical Revival-style single-family rowhouse is one of seven similar dwellings constructed from the same permit (#0267). The dwelling is composed of a two-story main block, with a full-width front porch on the façade, and a two-story ell extending from the rear (north) elevation. Set on a solid concrete foundation, this brick dwelling is faced with five-course, American-bond brick. A sloping roof caps the dwelling and is complemented by a molded metal cornice and brick corbelling. An ornamental gabled parapet rises from the cornice of the façade. The façade (south elevation) is fenestrated with a single-leaf, paneled wood door (surmounted by a single-light transom) and 1/1, double-hung, vinyl-sash windows. All openings are accented by a concrete lintel. A one-story, full-width porch spans the façade and is set on a solid concrete foundation. The flat roof, featuring overhanging eaves, is supported by square wood posts. The rear (north) elevation is pierced by 1/1, double-hung, vinyl-sash windows, which are accented by two-course, rowlock brick segmental arches.

A two-story brick ell, capped by a sloping roof, extends from the easternmost bay of the rear elevation. Constructed of five-course, American-bond brick, this ell is fenestrated with 1/1, double-hung, vinyl-sash windows and a single-leaf, paneled metal door.

Site Notes:

October 2010: This two-story, single-family rowhouse is located on the north side of C Street, N.E. and is set back approximately fifteen feet from the sidewalk. The raised front yard is marked by mature shrubs and is surrounded by a metal chain-link fence. A concrete block wall surrounds the small backyard.

NOTABLE FEATURES DATA

Component	I	Feature				
EXTERIOR MATE	RIALS DATA					
Roof Component	Material	Color	Treatment	Source		
Wall Component	Material	Color	Treatment	Source		
Structure Component	Material	Feature		Source		
Materials Notes:						
WINDOW/DOOR/II		Turc			Matarial	
Window Location	Aperture Shape	Туре	Lig	Ihts	Material	
Door Location	Aperture Shape	Туре	Pa	mels	Material	
Notable Interior Plan(s)		Notable Interior Fe	eature(s)		
Interior Notes:						
PLAN/SURVEY/DE	ESIGNATION DA	ТА				
Subdivision:	apitol Hill		Historic District(s)			
Ward/ANC: Zoning:			Designation Event	t(s)		

Survey(s)

Capitol Hill - Phase 1D

Level(s) of Investigation

Permit Research **Reconnaissance Survey**

PHOTOS - DIGITIZED

Caption				
Path:	C:\Users\CHRS\Documen Databases\Capitol Hill Ph St\Database\Pictures\Squ	ase 1D - are 1032	- Re-Sized\	
File:	1350_C_Street_NE_facad	e_looking	g_NE.JPG	
Date::	Photog:			
Code::		R:	Fr:	

Caption:



Path: C:\Users\CHRS\Documents\CHRS Databases\Capitol Hill Phase 1D - 11 to 15th St\Database\Pictures\Square 1032 - Re-Sized\ 1350_C_Street_NE_facade_looking_NW.JPG File: Data Dhotog

Date::	Photog:		
Code::		R:	Fr:

C:\Users\CHRS\Documents\CHRS

Photog:

1350_C_Street_NE_rear_looking_S.JPG

R:

Fr:


Caption:

Path:

File:

Date::

Code::



PHOTOS - B/W OR NON-DIGITIZED

Photo Code	Roll	Frame(s)	Date	Photographer	Caption	
MISCELLANEOU	IS NOTES	DATA				
Notes:]
PERMIT DATA						
Permit Issue Date		Number Type		Remarks		
07/15/1911		0267 Build				-

Permit Note	es:				
BIBLIOG	RAPHIC DATA				
Short Citati	on	Туре	Date	Remarks	
Bibliograph	ic Notes:				
SIGNIFIC	ANCE DATA				
Study Unit					
Code	Criteria				

Date	Individual	Action
11/5/2010	Dayton (MSD), Maria	Record Updated
11/5/2010	Dayton (MSD), Maria	Record Created

ID Number: 1032-0072

BASICS DATA

ID Numbe	er: 1032-	0072	Year Built:	1911 Da	ata Source:	Permit
Number Extended Street Quad Type of Address						
1352		C Street		NE	Current	
Name(s)				Type of Nam	е	
Rowhouse, 1352 C Street, N.E.				Common		
TaxCode	1 TaxCode2	2 TaxCode3	Туре	Explain		
1032/007	2		Square/Lot	Current		

STATUS/PURPOSE/USE DATA

Resource Type:	Building		Sta	atus Currer	nt: Extant	
Desig. Status:	Historic		Qu	ality:		
Purpose:	Rowhouse		Co	ndition:	Good	
Function/Use		Start	Source	Stop	Source	Explain
Residential (Sir	ngle-Family)	1911	Permit			Historic/Current

CONSTRUCTION DATA

Construction Event	Start	Source	Stop	Source	Cost Source	
Orig Construction	1911	Permit			1200 Permit	
Construction Event	Asso	ciation		Associated	Name	
Drig Construction	Archi	tect		Turner, Sa	nuel R.	
Drig Construction	Build	er		Snell, A.B.		
Drig Construction	Owne	er		Merriam, S	usan R.	
construction Notes:						
One of seven similar dwel	lings construc	ted from the s	ame permit	(#0267).		

PEOPLE/EVENTS DATA

Racial Segregation Status:

SETTING/SHAPE/SIZE DATA

Surroundings: Streetscape:	Urban		Cross Reference N	Notes:
Relate to Othr Bldgs	Intact			
Relate to Street:	Raised Front Yard/Setback			
Massing:	Row Building/Front Porch			
Footprint:	L-Shaped			
Number Stories:	2			
Bays Wide:	2			
Height:		Outbuild	ling Type	Contributing Status
Width:	13			
Depth/Length:	28			
SqFt:				
Volume:				
Lot Width				
Lot Depth/Length:		Outbuild	ling Notes:	
Lot SqFt:				
Acreage:				
Has Driveway:				

Architectural Style(s)

Classical Revival

Exterior & Architectural Notes:

October 2010: Constructed in 1911 by A.B. Snell, this two-story, two-bay Classical Revival-style single-family rowhouse is one of seven similar dwellings constructed from the same permit (#0267). The dwelling is composed of a two-story main block, with a full-width front porch on the façade, and a two-story ell extending from the rear (north) elevation. Set on a solid concrete foundation, this brick dwelling is faced with five-course, American-bond brick. A sloping roof caps the dwelling and is complemented by a molded metal cornice and brick corbelling. The façade (south elevation) is fenestrated with a single-leaf, paneled wood door (surmounted by a blind transom) and single and paired 1/1, double-hung, vinyl-sash windows. All openings are accented by a concrete lintel. A one-story, full-width porch spans the façade and is set on a solid foundation. The flat roof, featuring overhanging eaves, is supported by fluted columns. The rear (north) elevation is pierced by 1/1, double-hung, vinyl-sash windows, which are accented by two-course, rowlock brick segmental arches.

A two-story brick ell, capped by a sloping roof, extends from the westernmost bay of the rear elevation. Constructed of five-course, American-bond brick, this ell is fenestrated with 1/1, double-hung, vinyl-sash windows and a single-leaf, paneled metal door with lights. Two-course, rowlock brick segmental arches finish the openings.

Site Notes:

October 2010: This two-story, single-family rowhouse is located on the north side of C Street, N.E. and is set back approximately fifteen feet from the sidewalk. The raised front yard is marked by mature shrubs and trees and is surrounded by a metal chain-link fence. A concrete walkway leads from the front porch of the dwelling and exits onto the concrete sidewalk. A metal chain-link fence surrounds the backyard.

NOTABLE FEATURES DATA

Component

Feature

EXTERIOR MATERIALS DATA

Roof Component	Material	Color	Treatment	Source	
Wall Component	Material	Color	Treatment	Source	
Structure Component	Material	Feature		Source	
Materials Notes:					

WINDOW/DOOR/INTERIOR DATA

Window Location	Aperture Shape	Туре	Lights	Material	
Door Location	Aperture Shape	Туре	Pamels	Material	
Notable Interior Plan(s)		Notable Interior Feature(s)			
Interior Notes:					
PLAN/SURVEY/D	DESIGNATION DATA				

Neighborhood:	Capitol Hill
Subdivision:	
Ward/ANC:	

Historic District(s)

Survey(s)

Caption:

Path:

File: Date::

Capitol Hill - Phase 1D

Designation Event(s)

Level(s) of Investigation

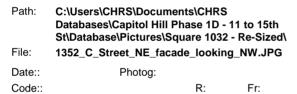
Permit Research **Reconnaissance Survey**

PHOTOS - DIGITIZED

C:\Users\CHRS\Documer Databases\Capitol Hill Pr St\Database\Pictures\Squ 1352_C_Street_NE_facad	nase 1D Jare 103	- 11 to 15th 2 - Re-Sized	
Photog:			A REAL PROPERTY
	R:	Fr:	



Code::





Caption:





PHOTOS - B/W OR NON-DIGITIZED

Photo Code	Roll	Frame(s)	Date	Photographer	Caption	
MISCELLANEOU	IS NOTES	DATA				
Notes:						
PERMIT DATA						
Permit Issue Date		Number Type		Remarks		
07/15/1911		0267 Build				

Permit Notes:					
BIBLIOGRAPHIC DATA]	
Short Citation	Туре	Date	Remarks		
Bibliographic Notes:					
SIGNIFICANCE DATA					
Study Unit					
Code Criteria					

Date	Individual	Action
11/5/2010	Dayton (MSD), Maria	Record Created
11/5/2010	Dayton (MSD), Maria	Record Updated

ID Number: 1032-0071

BASICS DATA

ID Numbe	r: 1032 -	0071	Year Built:	1911	Data Sourc	e:	Permit
Number	Extended	Street		Q	uad Type of	f Add	Iress
1354		C Street		N	E Curren	nt	
Name(s)				Type of Na	ne		
Rowhous	e, 1354 C S	treet, N.E.		Common			
TaxCode1	TaxCode2	2 TaxCode3	Туре	Explain			
1032/0071			Square/Lot	Current			

STATUS/PURPOSE/USE DATA

Resource Type:	Building		Sta	atus Currer	nt: Extant	
Desig. Status:	Historic		Qu	ality:		
Purpose:	Rowhouse		Co	ndition:	Good	
Function/Use		Start	Source	Stop	Source	Explain
Residential (Sin	ngle-Family)	1911	Permit			Historic/Current

CONSTRUCTION DATA

Construction Event	Start	Source	Stop	Source	Cost Source	
Orig Construction	1911	Permit			1200 Permit	
Construction Event	Asso	ciation		Associated	Name	
Orig Construction	Archi	itect		Turner, Sa	nuel R.	
Orig Construction	Build	ler		Snell, A.B.		
Orig Construction	Owne	er		Merriam, S	usan R.	
Construction Notes:						
One of seven similar dwell	ings construc	ted from the s	ame permit	(#0267).		

PEOPLE/EVENTS DATA

Racial Segregation Status:

SETTING/SHAPE/SIZE DATA

Surroundings:	Urban	Cro	oss Reference Not	es:
Streetscape:	Intact			
Relate to Othr Bldgs:	Row (1 of 7)			
Relate to Street:	Raised Front Yard/Setback	C C		
Massing:	Row Building/Front Porch			
Footprint:	L-Shaped			
Number Stories:	2			
Bays Wide:	2			
Height:		Outbuilding	Туре	Contributing Status
Width:	13			
Depth/Length:	28			
SqFt:				
Volume:				
Lot Width				
Lot Depth/Length:		Outbuilding	Notes:	
Lot SqFt:				
Acreage:				
Has Driveway:]			

Architectural Style(s)

Classical Revival

Exterior & Architectural Notes:

October 2010: Constructed in 1911 by A.B. Snell, this two-story, two-bay Classical Revival-style single-family rowhouse is one of seven similar dwellings constructed from the same permit (#0267). The dwelling is composed of a two-story main block, with a full-width front porch on the facade, and a two-story ell extending from the rear (north) elevation. Set on a solid concrete foundation, this brick dwelling is faced with five-course, American-bond brick. A sloping roof caps the dwelling and is complemented by a molded metal cornice and brick corbelling. An ornamental gabled parapet rises from the cornice of the facade. The facade (south elevation) is fenestrated with a single-leaf, wood-frame glass door (surmounted by a stained glass transom) and 1/1, double-hung, vinyl-sash windows. All openings are accented by a concrete lintel. A one-story, full-width porch spans the facade and is set on a solid concrete foundation. The flat roof, featuring overhanging eaves, is supported by Tuscan wood columns. The rear (north) elevation is pierced by 1/1, doublehung, vinyl-sash windows, which are accented by two-course, rowlock brick segmental arches.

A two-story brick ell, capped by a sloping roof, extends from the easternmost bay of the rear elevation. Constructed of five-course, American-bond brick, this ell is fenestrated with 1/1, double-hung, vinyl-sash windows. Two-course, rowlock brick segmental arches top the openings.

Site Notes:

October 2010: This two-story, single-family rowhouse is located on the north side of C Street, N.E. and is set back approximately fifteen feet from the sidewalk. The raised front yard is landscaped with mature shrubs and features hardscaping. A wood fence surrounds the backyard of the property.

NOTABLE FEATURES DATA

Component	Feat	ure				
EXTERIOR MATER	RIALS DATA					
Roof Component	Material	Color	Treatment	Source		
Wall Component	Material	Color	Treatment	Source		
Structure Component	Material	Feature		Source		
Materials Notes:						
WINDOW/DOOR/IN						
Window Location	Aperture Shape	Туре	Lig	phts	Material	
Door Location	Aperture Shape	Туре	Pa	mels	Material	
Notable Interior Plan(s	5)		Notable Interior Fe	eature(s)		
Interior Notes:						
PLAN/SURVEY/DE	SIGNATION DATA					
Subdivision:	pitol Hill		Historic District(s)			
Ward/ANC: Zoning:			Designation Even	t(s)		
Tuesday, June 25,	2013			Π	D Number: 1032	-0071 Page 2

ID Number: 1032-0071 Page 2

Survey(s)

Capitol Hill - Phase 1D

Level(s) of Investigation

Permit Research Reconnaissance Survey

PHOTOS - DIGITIZED

Caption:	
•	

Caption:

Path:	C:\Users\CHRS\Documents\CHRS
	Databases\Capitol Hill Phase 1D - 11 to 15th
	St\Database\Pictures\Square 1032 - Re-Sized\
File:	1354_C_Street_NE_facade_looking_N.JPG

Date:: Photog: Code:: R: Fr:



Path:	C:\Users\CHRS\Documents\CHRS Databases\Capitol Hill Phase 1D - 11 to 15th St\Database\Pictures\Square 1032 - Re-Sized\
File:	1354_C_Street_NE_facade_looking_NW.JPG
Data	Photog:

Dale	Fliolog.		
Code::		R:	Fr:

Caption:

Path:



Databases\Capitol Hill Phase 1D - 11 to 15th
St\Database\Pictures\Square 1032 - Re-Sized\File:1354_C_Street_NE_rear_looking_S.JPGDate::Photog:Code::R:Fr:

C:\Users\CHRS\Documents\CHRS

PHOTOS - B/W OR NON-DIGITIZED

Photo Code	Roll	Frame	e(s)	Date	Photographer	Caption	
MISCELLANEO	JS NOTES DA	ATA					
Notes:							
PERMIT DATA							
Permit Issue Date	Nu	umber	Туре		Remarks		
07/15/1911		0267	Build				

Permit Note	es:				
BIBLIOG	RAPHIC DATA				
Short Citati	on	Туре	Date	Remarks	
Bibliograph	ic Notes:				
SIGNIFIC	ANCE DATA				
Study Unit					
Code	Criteria				

Date	Individual	Action
11/5/2010	Dayton (MSD), Maria	Record Updated
11/5/2010	Dayton (MSD), Maria	Record Created

ID Number: 1032-0070

BASICS DATA

ID Numbe	er: 1032-	0070	Year Built:	1911	Dat	ta Source:	Permit	
Number	Extended	Street			Quad	dType of Add	dress	
1356		C Street			NE	Current		
Name(s)				Type of	Name			
Rowhous	se, 1356 C S	treet, N.E.		Commo	on			
TaxCode	1 TaxCode2	2 TaxCode3	Туре	Explair	ı			
1032/007	0		Square/Lot	Currer	nt			

STATUS/PURPOSE/USE DATA

Resource Type:	Building		Sta	tus Currei	nt: Extant	
Desig. Status:	Historic		Qu	ality:		
Purpose:	Rowhouse		Co	ndition:	Good	
Function/Use		Start	Source	Stop	Source	Explain
Residential (Sin	ngle-Family)	1911	Permit			Historic/Current

CONSTRUCTION DATA

Construction Event	Start	Source	Stop	Source	Cost Source	
Orig Construction	1911	Permit			1200 Permit	
Construction Event	Asso	ciation		Associated	Name	
Orig Construction	Archi	itect		Turner, Sa	nuel R.	
Orig Construction	Build	ler		Snell, A.B.		
Orig Construction	Owne	er		Merriam, S	usan R.	
Construction Notes:						
One of seven similar dwell	ings construc	ted from the s	ame permit	(#0267).		

PEOPLE/EVENTS DATA

Racial Segregation Status:

SETTING/SHAPE/SIZE DATA

Surroundings:	Urban	C	Cross Reference No	otes:
Streetscape: Relate to Othr Bldgs:	Intact			
Relate to Street:	Row (1 of 7) Raised Front Yard/Setback	k		
Massing:	Row Building/Flat Front	n		
Footprint:	L-Shaped			
Number Stories:	2			
Bays Wide:	2			
Height:		Outbuildi	ng Type	Contributing Status
Width:	13			
Depth/Length:	28			
SqFt:				
Volume:				
Lot Width				
Lot Depth/Length:		Outbuildir	ng Notes:	
Lot SqFt:				
Acreage:				
Has Driveway:]			

Architectural Style(s)

Classical Revival

Exterior & Architectural Notes:

October 2010: Constructed in 1911 by A.B. Snell, this two-story, two-bay Classical Revival-style single-family rowhouse is one of seven similar dwellings constructed from the same permit (#0267). The dwelling is composed of a two-story main block and a two-story ell extending from the rear (north) elevation. Set on a solid concrete foundation, this brick dwelling is faced with five-course, American-bond brick. A sloping roof caps the dwelling and is complemented by a molded metal cornice and brick corbelling. The façade (south elevation) is fenestrated with a single-leaf, wood-frame glass door (surmounted by a single-light transom) and single and paired 6/6, double-hung, wood-sash windows. All openings are accented by a concrete lintel. The original one-story, full-width porch has been removed. The rear (north) elevation is pierced by 6/6, double-hung, wood-sash windows, which are accented by two-course, rowlock brick segmental arches.

A two-story brick ell, capped by a sloping roof, extends from the westernmost bay of the rear elevation. Constructed of five-course, American-bond brick, this ell is fenestrated with 6/6, double-hung, wood-sash windows and a single-leaf, wood door with lights. Most openings are topped by a two-course, rowlock brick segmental arch.

Site Notes:

October 2010: This two-story, single-family rowhouse is located on the north side of C Street, N.E. and is set back approximately fifteen feet from the sidewalk. The raised front yard is marked by mature trees and is bounded by a brick retaining wall. A brick walkway provides access to the property from the public sidewalk. A wood fence surrounds the backyard of the property.

NOTABLE FEATURES DATA

Component	F	eature			
EXTERIOR MATERIA	LS DATA				
Roof Component	Material	Color	Treatment	Source	
Wall Component	Material	Color	Treatment	Source	
Structure Component	Material	Feature		Source	
Materials Notes:					
WINDOW/DOOR/INTE	ERIOR DATA				

Window Location	Aperture Shape	Туре	Lights	Material	
Door Location	Aperture Shape	Туре	Pamels	Material	
Notable Interior Pla	an(s)		Notable Interior Feature(s)		
Interior Notes:					
PLAN/SURVEY/	DESIGNATION DATA				
Neighborhood: Subdivision: Ward/ANC:	Capitol Hill		Historic District(s)		
Zoning:			Designation Event(s)		

Survey(s)

Capitol Hill - Phase 1D

Level(s) of Investigation

Permit Research **Reconnaissance Survey**

PHOTOS - DIGITIZED

Caption:

Path:	C:\Users\CHRS\Documents\CHRS
	Databases\Capitol Hill Phase 1D - 11 to 15th
	St\Database\Pictures\Square 1032 - Re-Sized\
File:	1356_C_Street_NE_facade_looking_NE.JPG

Fr:

Fr:

Date::	Photog:	
Code::		R:

C:\Users\CHRS\Documents\CHRS

Photog:


Databases\Capitol Hill Phase 1D - 11 to 15th

R:



Path:

File:



Date:: Code::

Caption:

Path:	C:\Users\CHRS\Documents\CHRS Databases\Capitol Hill Phase 1D - 11 to 15th St\Database\Pictures\Square 1032 - Re-Sized\
File:	1356_C_Street_NE_rear_looking_SW.JPG
Date::	Photog:
Code::	R: Fr:



PHOTOS - B/W OR NON-DIGITIZED

Photo Code	Roll	Fram	e(s)	Date	Photographer	Caption	
MISCELLANEOU	JS NOTES I	DATA					
Notes:							1
PERMIT DATA							
Permit Issue Date		Number	Туре		Remarks		
07/15/1911		0267	Build				

Permit Note	es:				
BIBLIOG	RAPHIC DATA				
Short Citati	on	Туре	Date	Remarks	
Bibliograph	ic Notes:				
SIGNIFIC	ANCE DATA				
Study Unit					
Code	Criteria				

Date	Individual	Action
11/5/2010	Dayton (MSD), Maria	Record Updated
11/5/2010	Dayton (MSD), Maria	Record Created

ID Number: 1032-0038

BASICS DATA

ID Numbe	er: 1032-	0038	Year Built:	1911 Da	ta Source:	Permit		
Number	Extended	Street	Quad Type of Address					
1358		C Street		NE	Current			
Name(s)				Type of Name	;			
Rowhous	e, 1358 C S	treet, N.E.		Common				
TaxCode1	TaxCode2	2 TaxCode3	Туре	Explain				
1032/003	3		Square/Lot	Current				

STATUS/PURPOSE/USE DATA

Resource Type:	Building		Sta	atus Currer	nt: Extant	
Desig. Status:	Historic		Qu	ality:		
Purpose:	Rowhouse		Co	ndition:	Good	
Function/Use		Start	Source	Stop	Source	Explain
Residential (Sin	ngle-Family)	1911	Permit			Historic/Current

CONSTRUCTION DATA

Construction Event	Start	Source	Stop	Source	Cost Source		
Orig Construction	1911	Permit			1200 Permit		
Construction Event	Asso	ciation		Associated	Name		
Orig Construction	Archi	itect		Turner, Sar	nuel R.		
Orig Construction	Build	ler		Snell, A.B.			
Orig Construction	Owne	er	Merriam, Susan R.		usan R.		
Construction Notes:							
One of seven similar dwellings constructed from the same permit (#0267).							

PEOPLE/EVENTS DATA

Racial Segregation Status:

SETTING/SHAPE/SIZE DATA

0 -	Irban	C	Cross Reference No	otes:
•	ntact			
Relate to Othr Bldgs: R				
Relate to Street: R	aised Front Yard/Setback	2		
Massing: R	ow Building/Flat Front			
Footprint: L·	-Shaped			
Number Stories:	2			
Bays Wide:	2			
Height:		Outbuildin	ng Type	Contributing Status
Width:	13			
Depth/Length:	28			
SqFt:				
Volume:				
Lot Width				
Lot Depth/Length:		Outbuildir	ng Notes:	
Lot SqFt:				
Acreage:				
Has Driveway:				

Architectural Style(s)

Classical Revival

Exterior & Architectural Notes:

October 2010: Constructed in 1911 by A.B. Snell, this two-story, two-bay Classical Revival-style single-family rowhouse is one of seven similar dwellings constructed from the same permit (#0267). The dwelling is composed of a two-story main block and a two-story ell extending from the rear (north) elevation. Set on a solid concrete foundation, this brick dwelling is faced with five-course, American-bond brick. A sloping roof caps the dwelling and is complemented by a molded metal cornice and brick corbelling. The façade (south elevation) is fenestrated with a single-leaf, paneled wood door (surmounted by a single-light transom) and 1/1, double-hung, vinyl-sash windows. All openings are accented by a concrete lintel. The original one-story, full-width porch has been removed. The rear (north) elevation is fenestrated by 1/1, double-hung, vinyl-sash windows.

A two-story brick ell, capped by a sloping roof, extends from the easternmost bay of the rear elevation. This parged ell is fenestrated with 1/1, double-hung, vinyl-sash windows.

A one-story, one-bay concrete-block addition, constructed ca. 1960, extends from the rear elevation of the ell. Parged, this addition is capped by a sloping roof. Visible fenestration consists of a single-light vinyl window.

Site Notes:

October 2010: This two-story, single-family rowhouse is located on the north side of C Street, N.E. and is set back approximately fifteen feet from the concrete sidewalk. The raised front yard is landscaped with mature shrubs and foundation plantings and is bounded by a parged retaining wall. A brick walkway provides access to the property from the public sidewalk. A wood fence surrounds the backyard of the property.

NOTABLE FEATURES DATA

Componen	t
----------	---

Feature

EXTERIOR MATERIALS DATA

Roof Component	Material	Color	Treatment	Source	
Wall Component	Material	Color	Treatment	Source	
Structure Component	Material	Feature		Source	
Materials Notes:					

WINDOW/DOOR/INTERIOR DATA

Window Location	Aperture Shape	Туре	Lights	Material		
Door Location	Aperture Shape	Туре	Pamels	Material		
Notable Interior Plan(s)			Notable Interior Feature(s)			
Interior Notes:						
PLAN/SURVEY/DESIGNATION DATA						

Neighborhood: **Capitol Hill** Subdivision: Ward/ANC:

Historic District(s)

Survey(s)

Caption:

Capitol Hill - Phase 1D

Designation Event(s)

Level(s) of Investigation

Permit Research Reconnaissance Survey

PHOTOS - DIGITIZED

Path:	C:\Users\CHRS\Documents\CHRS
	Databases\Capitol Hill Phase 1D - 11 to 15th
	St\Database\Pictures\Square 1032 - Re-Sized\
File:	1358_C_Street_NE_facade_looking_N.JPG

Date:: Photog: Code:: R: Fr:

Caption:



Path:	C:\Users\CHRS\Documents\CHR Databases\Capitol Hill Phase 1D St\Database\Pictures\Square 103	- 11 to 15th
File:	1358_C_Street_NE_facade_look	ing_NE.JPG
Date::	Photog:	
Code::	R:	Fr:

Caption:





PHOTOS - B/W OR NON-DIGITIZED

Photo Code	Roll	Fram	e(s)	Date	Photographer	Caption	
MISCELLANEOU	IS NOTES	DATA					
Notes:							
PERMIT DATA							
Permit Issue Date		Number	Туре		Remarks		
07/15/1911		0267	Build				

Permit Notes:				
BIBLIOGRAPHIC DATA				
Short Citation	Туре	Date	Remarks	
Bibliographic Notes:				
SIGNIFICANCE DATA				
Study Unit				
Code Criteria				

Date	Individual	Action
11/5/2010	Dayton (MSD), Maria	Record Updated
11/5/2010	Dayton (MSD), Maria	Record Created

ID Number: 1032-0039

BASICS DATA

ID Numbe	er: 1032-	0039	Year Built:	1911 Da	ta Source:	Permit		
Number	Extended	Street	Quad Type of Address					
1360		C Street		NE	Current			
Name(s)				Type of Name	e			
Rowhous	se, 1360 C S	treet, N.E.		Common				
TaxCode	1 TaxCode2	2 TaxCode3	Туре	Explain				
1032/003	9		Square/Lot	Current				

STATUS/PURPOSE/USE DATA

Resource Type:	Building		Sta	atus Currer	nt: Extant	
Desig. Status:	Historic		Qu	ality:		
Purpose:	Rowhouse		Co	ndition:	Good	
Function/Use		Start	Source	Stop	Source	Explain
Residential (Sin	ngle-Family)	1911	Permit			Historic/Current

CONSTRUCTION DATA

Construction Event	Start	Source	Stop	Source	Cost Source	
Orig Construction	1911	Permit			1200 Permit	
Construction Event	Asso	ciation		Associated	Name	
Orig Construction	Archi	itect		Turner, Sa	nuel R.	
Orig Construction	Builder			Snell, A.B.		
Orig Construction	Owner Merriam, Susan R.		usan R.			
Construction Notes:						
One of seven similar dwellings constructed from the same permit (#0267).						

PEOPLE/EVENTS DATA

Racial Segregation Status:

SETTING/SHAPE/SIZE DATA

Surroundings:	Urban	Cro	ss Reference Notes:	
Streetscape:	Intact			
Relate to Othr Bldgs	End (1 of 7)			
Relate to Street:	Raised Front Yard/Setback	K I		
Massing:	Row Building/Flat Front			
Footprint:	L-Shaped			
Number Stories:	2			
Bays Wide:	2			
Height:		Outbuilding	Туре	Contributing Status
Width:	13			
Depth/Length:	28			
SqFt:				
Volume:				
Lot Width				
Lot Depth/Length:		Outbuilding	Notes:	
Lot SqFt:				
Acreage:				
Has Driveway:]			

Architectural Style(s)

Classical Revival

Exterior & Architectural Notes:

October 2010: Constructed in 1911 by A.B. Snell, this two-story, two-bay Classical Revival-style single-family rowhouse is one of seven similar dwellings constructed from the same permit (#0267). The dwelling is composed of a two-story main block and a two-story ell extending from the rear (north) elevation. Set on a solid concrete foundation, this brick dwelling is faced with five-course, American-bond brick. A sloping roof caps the dwelling and is complemented by a molded metal cornice and brick corbelling. The façade (south elevation) is fenestrated with a single-leaf, wood-frame glass door (surmounted by a single-light transom) and single and paired 1/1, double-hung, vinyl-sash windows with false 6/6 vinyl muntins. All openings are accented by a concrete lintel. The original one-story, full-width porch has been removed. The rear (north) elevation is pierced by 1/1, double-hung, vinyl-sash windows with false 6/6 vinyl muntins and each opening is surmounted by a two-course, rowlock brick segmental arch.

A two-story brick ell, capped by a sloping roof, extends from the westernmost bay of the rear elevation. This ell is fenestrated with 1/1, double-hung, vinyl-sash windows with false 6/6 vinyl muntins and a single-leaf, paneled wood door with lights. Most openings are topped by a two-course, rowlock brick segmental arch.

Site Notes:

October 2010: This two-story, single-family rowhouse is located on the north side of C Street, N.E. and is set back approximately fifteen feet from the concrete sidewalk. The raised front yard is marked by mature shrubs and is bounded by a stone retaining wall that is topped by a metal fence. A brick walkway provides access to the property. A wood fence surrounds the backyard of the property.

NOTABLE FEATURES DATA

Component	Feat	ıre				
EXTERIOR MATE	RIALS DATA					
Roof Component	Material	Color	Treatment	Source		
Wall Component	Material	Color	Treatment	Source		
Structure Componer	nt Material	Feature		Source		
Materials Notes:						
WINDOW/DOOR/						
Window Location	Aperture Shape	Туре	Lig	ghts	Material	
Door Location	Aperture Shape	Туре	Pa	amels	Material	
Notable Interior Plan	n(s)		Notable Interior F	eature(s)		
Interior Notes:						
PLAN/SURVEY/D	ESIGNATION DATA					
Neighborhood: C Subdivision: Ward/ANC:	Capitol Hill		Historic District(s))		

Designation Event(s)

Tuesday, June 25, 2013

Zoning

Survey(s)

Capitol Hill - Phase 1D

Level(s) of Investigation

Permit Research **Reconnaissance Survey**

PHOTOS - DIGITIZED

Caption:

Path: C:\Users\CHRS\Documents\CHRS Databases\Capitol Hill Phase 1D - 11 to 15th St\Database\Pictures\Square 1032 - Re-Sized\ 1360_C_Street_NE_facade_looking_NE.JPG File: DI D - 1

Date::	Photog:	
Code::		R:

Caption:



Path:	C:\Users\CHRS\Documents\CHRS Databases\Capitol Hill Phase 1D - 11 to 15th St\Database\Pictures\Square 1032 - Re-Sized\
File:	1360_C_Street_NE_facade_looking_NW.JPG
Date::	Photog:

R:

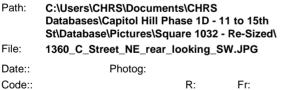
Code:: Caption:

Path:

nents\CHRS	
Phase 1D - 11 to 15th	
Square 1032 - Re-Sized	The second second
ar_looking_SW.JPG	

Fr:

Fr:



PHOTOS - B/W OR NON-DIGITIZED

Photo Code	Roll	Frame(s)	Date	Photographer	Caption	
MISCELLANEOU	JS NOTES	DATA				
Notes:						
PERMIT DATA						
Permit Issue Date		Number Type		Remarks		
07/15/1911		0267 Build				

Permit Note	es:				
BIBLIOG	RAPHIC DATA				
Short Citati	on	Туре	Date	Remarks	
Bibliograph	ic Notes:				
SIGNIFIC	ANCE DATA				
Study Unit					
Code	Criteria				

Date	Individual	Action
11/5/2010	Dayton (MSD), Maria	Record Updated
11/5/2010	Dayton (MSD), Maria	Record Created

ID Number: 1032-0049

BASICS DATA

ID Numbe	r: 1032-	0049	Year Built:	1912 D	ata Source:	Permit
Number	Extended	Street		Qu	ad Type of Add	dress
1362		C Street		NE	Current	
Name(s)				Type of Nan	ne	
Rowhous	e, 1362 C S	treet, N.E.		Common		
TaxCode1	TaxCode2	2 TaxCode3	Туре	Explain		
1032/0049			Square/Lot	Current		

STATUS/PURPOSE/USE DATA

Resource Type:	Building		Sta	atus Currer	nt: Extant	
Desig. Status:	Historic		Qu	ality:		
Purpose:	Rowhouse		Co	ndition:	Good	
Function/Use		Start	Source	Stop	Source	Explain
Residential (Sin	ngle-Family)	1912	Permit			Historic/Current

CONSTRUCTION DATA

Construction Event	Start	Source	Stop	Source	Cost Source	
Orig Construction	1912	Permit			1100 Permit	
Construction Event	Asso	ciation		Associated	Name	
Orig Construction	Archi	tect		Landvoigt,	A. E.	
Orig Construction	Build	er		Haislip, J.	R.	
Saul, Teresa M.	Owner		Saul, Teresa M.		a M.	
Construction Notes:						
One of twenty-two similar	rowhouses co	nstructed from	n the same	permit (#5628).		

PEOPLE/EVENTS DATA

Racial Segregation Status:

SETTING/SHAPE/SIZE DATA

Massing: Row Building/Flat Front	
Relate to Street: Raised Front Yard/Setback Massing: Row Building/Flat Front	
Massing: Row Building/Flat Front	
° °	
Number Stories: 2	
Bays Wide: 2	
Height: Outbuilding Type Contributing Status	
Width: 12	
Depth/Length: 32 SqFt:	
Volume:	
Lot Width	
Lot Depth/Length: Outbuilding Notes:	
Lot SqFt:	
Acreage:	
Has Driveway:	

Architectural Style(s)

Classical Revival

Exterior & Architectural Notes:

October 2010: Constructed in 1912 by J.R. Haislip, this two-story, two-bay Classical Revival-style single-family rowhouse is one of twenty-two similar dwellings constructed from the same permit (#5628). Set on a solid concrete foundation, this brick dwelling is faced with five-course, American-bond brick. A sloping roof caps the building and is accented by a molded metal cornice. The façade (south elevation) is fenestrated with a single-leaf, paneled wood door with lights (surmounted by a single-light transom) and 1/1, double-hung, vinyl-sash windows with false 6/6 vinyl muntins. All openings have a concrete lintel. The rear (north) elevation is pierced by a single-leaf, multi-light wood door and 1/1, double-hung, vinyl-sash windows with false 6/6 vinyl muntins. All openings have a two-course, rowlock brick segmental arch.

Site Notes:

October 2010: This two-story, single-family rowhouse is located on the north side of C Street, N.E. and is set back approximately twenty feet from the concrete sidewalk. The raised front yard is marked by mature shrubs and is surrounded by a metal fence. A brick walkway provides access to the property. A wood fence surrounds the backyard of the property.

NOTABLE FEATURES DATA

|--|--|--|--|

EXTERIOR MATERIALS DATA

Roof Component	Material	Color	Treatment	Source	
Wall Component	Material	Color	Treatment	Source	
Structure Component	Material	Feature		Source	
Materials Notes:					
WINDOW/DOOR/IN	TERIOR DATA				
Window Location	Aperture Shape	Туре	Lig	phts	Material
Door Location	Aperture Shape	Туре	Pa	mels	Material
Notable Interior Plan(s))		Notable Interior Fe	eature(s)	
Interior Notes:					
PLAN/SURVEY/DES	SIGNATION DATA				
Subdivision:	pitol Hill		Historic District(s)		
Ward/ANC: Zoning: Contributing:			Designation Even	t(s)	

Level(s) of Investigation

Survey(s)

PHOTOS - DIGITIZED

Caption:



Path:	C:\Users\CHRS\Documents\CHRS Databases\Capitol Hill Phase 1D - 11 to 15th
	St\Database\Pictures\Square 1032 - Re-Sized\
File:	1362_C_Street_NE_facade_looking_NE.JPG
Date::	Photog:

Code:: R: Fr:		0		
	Code::		R:	Fr:

Caption:



Path:	C:\Users\CHRS\Docume Databases\Capitol Hill F St\Database\Pictures\So	hase 1D -	· 11 to 15th
File:	1362_C_Street_NE_faca	ade_lookir	ng_NW.JPG
Date::	Photog:		
Code::		R:	Fr:

Code::		

Caption:



Path: C:\Users\CHRS\Documents\CHRS Databases\Capitol Hill Phase 1D - 11 to 15th St\Database\Pictures\Square 1032 - Re-Sized\ File: 1362_C_Street_NE_rear_looking_S.JPG Date:: Photog: Code:: R: Fr:

PHOTOS - B/W OR NON-DIGITIZED

Photo Code	Roll	Frame(s)	Date	Photographer	Caption
T HOLO COUE	1.011	Traine(3)	Date	Photographer	Caption

MISCELLANEOUS NOTES DATA

Notes:			
PERMIT DATA			
Permit Issue Date	Number Type	Remarks	
05/29/1912	5628 Build		
Permit Notes:			

BIBLIOGRAPHIC DATA

Short Citation	Туре	Date	Remarks	
D'hl's sussible Neters				
Bibliographic Notes:				
SIGNIFICANCE DATA				
Study Unit				

Date	Individual	Action
11/5/2010	Dayton (MSD), Maria	Record Updated
11/5/2010	Dayton (MSD), Maria	Record Created

ID Number: 1032-0048

BASICS DATA

ID Number	r: 1032-	0048	Year Built:	1912 Da	ata Source:	Permit
Number	Extended	Street		Qua	d Type of Add	dress
1364		C Street		NE	Current	
Name(s)				Type of Nam	е	
Rowhouse	e, 1364 C Si	treet, N.E.		Common		
TaxCode1	TaxCode2	2 TaxCode3	Туре	Explain		
1032/0048			Square/Lot	Current		

STATUS/PURPOSE/USE DATA

Resource Type:	Building		Sta	atus Currei	nt: Extant	
Desig. Status:	Historic		Qu	ality:		
Purpose:	Rowhouse		Co	ndition:	Good	
Function/Use		Start	Source	Stop	Source	Explain
Residential (Sir	ngle-Family)	1912	Permit			Historic/Current

CONSTRUCTION DATA

Construction Event	Start	Source	Stop	Source	Cost Source
Orig Construction	1912	Permit			1100 Permit
Construction Event	Asso	ciation		Associated	Name
Orig Construction	Archi	tect		Landvoigh	t, A.E.
Orig Construction	Builder		Haislip, J. R.		
Drig Construction	Owner Sau		Saul, Teres	Saul, Teresa M.	
Construction Notes:					
One of twenty-two similar	dwellings con	structed from	the same pe	ermit (#5628).	

PEOPLE/EVENTS DATA

Racial Segregation Status:

SETTING/SHAPE/SIZE DATA

Massing: Row Building/Flat Front	
Relate to Street: Raised Front Yard/Setback Massing: Row Building/Flat Front	
Massing: Row Building/Flat Front	
° °	
Number Stories: 2	
Bays Wide: 2	
Height: Outbuilding Type Contributing Status	
Width: 12	
Depth/Length: 32 SqFt:	
Volume:	
Lot Width	
Lot Depth/Length: Outbuilding Notes:	
Lot SqFt:	
Acreage:	
Has Driveway:	

Architectural Style(s)

Classical Revival

Exterior & Architectural Notes:

October 2010: Constructed in 1912 by J.R. Haislip, this two-story, two-bay Classical Revival-style single-family rowhouse is one of twenty-two similar dwellings constructed from the same permit (#5628). Set on a solid concrete foundation, this brick dwelling is faced with five-course, American-bond brick. A sloping roof caps the building and is accented by a molded metal cornice. The façade (south elevation) is fenestrated with a single-leaf, multi-light wood door (surmounted by a single-light transom) and 1/1, double-hung, vinyl-sash windows. All openings have a concrete lintel. The rear (north) elevation is pierced by a single-leaf, door with lights and 1/1, double-hung, vinyl-sash windows. All openings have a two-course, rowlock brick segmental arch.

Site Notes:

October 2010: This two-story, single-family rowhouse is located on the north side of C Street, N.E. and is set back approximately twenty feet from the concrete sidewalk. The raised front yard is marked by mature shrubs, trees, and foundation plantings and is bounded by a parged retaining wall. A metal bow and picket fence surrounds the front yard. A brick walkway provides access to the yard from the public sidewalk. A wood fence surrounds the backyard of the property.

NOTABLE FEATURES DATA

Con	າກດາ	nent	t

Feature

EXTERIOR MATERIALS DATA

Roof Component	Material	Color	Treatment	Source		
Wall Component	Material	Color	Treatment	Source		
Structure Component	Material	Feature		Source		
Materials Notes:						
WINDOW/DOOR/II	NTERIOR DATA					
Window Location	Aperture Shape	Туре	Liç	ghts	Material	
Door Location	Aperture Shape	Туре	Pa	imels	Material	
Notable Interior Plan(s)		Notable Interior F	eature(s)		
Interior Notes:						
PLAN/SURVEY/DE	SIGNATION DATA					
Neighborhood: Ca Subdivision: Ward/ANC:	apitol Hill		Historic District(s)			
Vard/ANC: Zoning: Contributing:			Designation Even	t(s)		

Level(s) of Investigation

Survey(s)

PHOTOS - DIGITIZED

Caption:

Caption:



Path:	C:\Users\CHRS\Documents\CHRS Databases\Capitol Hill Phase 1D - 11 to 15th St\Database\Pictures\Square 1032 - Re-Sized\					
File:	1364_C_Street_NE_facad	le_lookii	ng_NE.JPG			
Date::	Photog:					
Code::		R:	Fr:			



Path:	C:\Users\CHRS\Docume Databases\Capitol Hill P St\Database\Pictures\Sq	hase 1D	- 11 to 15th
File:	1364_C_Street_NE_faca	de_lookir	ng_NW.JPG
Date::	Photog:		
Code::		R:	Fr:

Caption:



Path:	C:\Users\CHRS\Docume Databases\Capitol Hill P St\Database\Pictures\Sq	hase 1D -	11 to 15th
File:	1364_C_Street_NE_rear_	_looking_	S.JPG
Date::	Photog:		
Code::		R:	Fr:

PHOTOS - B/W OR NON-DIGITIZED

Photo Code	Roll	Frame(s)	Date	Photographer	Caption

MISCELLANEOUS NOTES DATA

Notes:			
PERMIT DATA			
Permit Issue Date	Number Type	Remarks	
05/29/1912	5628 Build		
Permit Notes:			

BIBLIOGRAPHIC DATA

Short Citation	Туре	Date	Remarks	
Bibliographic Notes:				
SIGNIFICANCE DATA				
SIGNIFICANCE DATA Study Unit Code Criteria				

Date	Individual	Action
11/5/2010	Dayton (MSD), Maria	Record Updated
11/5/2010	Dayton (MSD), Maria	Record Created

ID Number: 1032-0047

BASICS DATA

ID Number:	1032-	0047	Year Built:	1912	Dat	a Source:	Permi
Number I	Extended	Street			Quad	Type of A	ddress
1366		C Street			NE	Current	
Name(s)				Type of	Name		
Rowhouse	, 1366 C St	reet, N.E.		Commo	n		
TaxCode1	TaxCode2	TaxCode3	Туре	Explain			
1032/0047			Square/Lot	Curren	t		

STATUS/PURPOSE/USE DATA

Resource Type:	e: Building Status Current: Extant					
Desig. Status:	Historic Quality:					
Purpose:	Rowhouse	Condition: Good				
Function/Use		Start	Source	Stop	Source	Explain
Residential (Sin	ngle-Family)	1912	Permit			Historic/Current

CONSTRUCTION DATA

Construction Event	Start	Source	Stop	Source	Cost Source
Rear Addition	ca. 1990	Site Visit/Map			
Orig Construction	1912	Permit			1100 Permit
Construction Event	Associa	ation		Associated	Name
Orig Construction	Archite	ect		Landvoight	, A.E.
Orig Construction	Builde	r		Haislip, J. F	₹.
Orig Construction	Owner			Saul, Teres	а М.
Construction Notes:					
One of twenty-two similar	rowhouses con	structed from	the same p	oermit (#5628).	

PEOPLE/EVENTS DATA

Racial Segregation Status:

SETTING/SHAPE/SIZE DATA

Surroundings:	Urban	Cross Reference Notes:	
Streetscape:	Intact		
Relate to Othr Bldgs:	Row (1 of 22)		
Relate to Street:	Raised Front Yard/Setback		
Massing:	Row Building/Front Porch		
Footprint:	Rectangular		
Number Stories:	2		
Bays Wide:	2		
Height:		Outbuilding Type	Contributing Status
Width:	12		
Depth/Length:	32		
SqFt:			
Volume:			
Lot Width			
Lot Depth/Length:		Outbuilding Notes:	
Lot SqFt:			
Acreage:			
Has Driveway:]		

Architectural Style(s)

Classical Revival

Exterior & Architectural Notes:

October 2010: Constructed in 1912 by J.R. Haislip, this two-story, two-bay Classical Revival-style single-family rowhouse is one of twenty-two similar dwellings constructed from the same permit (#5628). Set on a solid concrete foundation, this brick dwelling is clad with German vinyl siding and aluminum siding on the facade. A sloping roof caps the building and is accented by a molded metal cornice. An interior-rear brick chimney rises from the north elevation and has a plain cap. The façade (south elevation) is fenestrated with a single-leaf, paneled wood door with lights (accented by fluted pilasters and a molded lintel) and 1/1, double-hung, vinyl-sash windows. A one-story, full-width porch spans the façade and is set on a solid concrete foundation. The flat roof, featuring overhanging eaves, is supported by metal filigree posts. The rear (north) elevation is pierced by a single-leaf door and 1/1, double-hung, vinyl-sash windows. All openings have a two-course, rowlock brick segmental arch.

A one-story, full-width screened porch extends from the rear elevation of the dwelling and was constructed ca. 1990. The metal-frame porch is capped by a sloping, glass roof.

Site Notes:

October 2010: This two-story, single-family rowhouse is located on the north side of C Street, N.E. and is set back approximately twenty feet from the concrete sidewalk. The raised front yard is grassy and is marked by mature shrubs. A retaining wall bounds the yard, which is surrounded by a metal chain-link fence. A concrete walkway provides access to the property from the sidewalk. A metal chain-link fence surrounds the backyard of the property.

NOTABLE FEATURES DATA

Component	Featu	e			
EXTERIOR MATERIA	LS DATA				
Roof Component	Material	Color	Treatment	Source	
Wall Component	Material	Color	Treatment	Source	
Structure Component	Material	Feature		Source	
Materials Notes:					

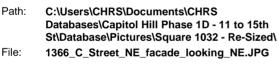
WINDOW/DOOR/	INTERIOR DATA				
Window Location	Aperture Shape	Туре	Lights	Material	
Door Location	Aperture Shape	Туре	Pamels	Material	
Notable Interior Plar	n(s)		Notable Interior Feature(s)		
Interior Notes:					
PLAN/SURVEY/D	DESIGNATION DATA				

Neighborhood: Subdivision:	Capitol Hill	Historic District(s)	
Ward/ANC:			
Zoning:		Designation Event(s)	
Contributing:			
Survey(s)		Level(s) of Investigation	
Capitol Hill - Ph	nase 1D	Permit Research	
		Reconnaissance Survey	

PHOTOS - DIGITIZED

Caption:





Date:: Photog: Code:: R: Fr:

C:\Users\CHRS\Documents\CHRS

Photog:

Databases\Capitol Hill Phase 1D - 11 to 15th

1366_C_Street_NE_facade_looking_NW.JPG

R:

Fr:

Caption:

Path:

File:

Date:: Code::





Path:	C:\Users\CHRS\Documer Databases\Capitol Hill P St\Database\Pictures\Sq	hase 1D -	11 to 15th
File:	1366_C_Street_NE_rear_	looking_	S.JPG
Date::	Photog:		
Code::		R:	Fr:

PHOTOS - B/W OR NON-DIGITIZED

Photo Code	Roll	Frame	e(s)	Date	Photogra	pher	Caption		
MISCELLANEO		ς πατα							
	0011012	DAIA							
Notes:]	
PERMIT DATA									
Permit Issue Date		Number	Туре		Remarks				
05/29/1912		5628	Build						
Permit Notes:									
BIBLIOGRAPHI	C DATA								
Short Citation			Тур	9	Date	Remarks			
Bibliographic Note	s:								
SIGNIFICANCE	DATA								
Study Unit				_					
Code Cr	iteria						_		

Date	Individual	Action
11/5/2010	Dayton (MSD), Maria	Record Updated
11/5/2010	Dayton (MSD), Maria	Record Created

ID Number: 1032-0046

BASICS DATA

ID Numbe	er: 1032-	-0046	Year Built:	1912	Da	ta Source:	Permit
Number	Extended	Street		(Qua	dType of Add	dress
1368		C Street		I	NE	Current	
Name(s)				Type of N	ame	•	
Rowhous	e, 1368 C S	treet, N.E.		Common			
TaxCode1	TaxCode2	2 TaxCode3	Туре	Explain			
1032/004	6		Square/Lot	Current			

STATUS/PURPOSE/USE DATA

Resource Type:	Building	Building Status Current: Extant					
Desig. Status:	Historic	istoric Quality:					
Purpose:	Rowhouse		Condition: Good				
Function/Use		Start	Source	Stop	Source	Explain	
Residential (Single-Family) 1912 Permit		Permit			Historic/Current		

CONSTRUCTION DATA

Construction Event	Start	Source	Stop	Source	Cost Source	
Orig Construction	1912	Permit			1100 Permit	
Construction Event	Asso	ciation		Associated	Name	
Drig Construction	Archi	tect		Landvoigh	t, A.E.	
Orig Construction	Build	er		Haislip, J.	R.	
orig Construction	Owne	er		Saul, Teres	sa M.	
Construction Notes:						
One of twenty-two similar	dwellings con	structed from	the same pe	ermit (#5628).		

PEOPLE/EVENTS DATA

Racial Segregation Status:

SETTING/SHAPE/SIZE DATA

Surroundings: Streetscape:	Urban Intact	Cross Reference	Notes:
Relate to Othr Bldgs:			
Relate to Street:	Raised Front Yard/Setback		
Massing:	Row Building/Front Porch		
Footprint:	Rectangular		
Number Stories:	2		
Bays Wide:	2	L	
Height:		Outbuilding Type	Contributing Status
Width:	12	Shed	
Depth/Length:	32		
SqFt:			
Volume:			
Lot Width			
Lot Depth/Length:		Outbuilding Notes:	
Lot SqFt:		October 2010: A one-sto	ry, one-bay shed, constructed ca.
Acreage:		-	the dwelling. Clad with corrugated
Has Driveway:]	metal, this shed is set of covered with corrugated	n a solid foundation. A sloping roof, I metal, caps the shed.

Architectural Style(s)

Classical Revival

Exterior & Architectural Notes:

October 2010: Constructed in 1912 by J.R. Haislip, this two-story, two-bay Classical Revival-style single-family rowhouse is one of twenty-two similar dwellings constructed from the same permit (#5628). Set on a solid concrete foundation, this brick dwelling is faced with five-course, American-bond brick. A sloping roof caps the building and is accented by a molded metal cornice. An interior-rear brick chimney rises from the north elevation of the dwelling. The façade (south elevation) is fenestrated with a replacement, single-leaf, paneled wood door with lights (surmounted by a single-light transom) and 1/1, double-hung, vinyl-sash windows. All openings have a concrete lintel. A one-story, full-width porch spans the façade and is set on a solid concrete foundation. The flat roof, featuring overhanging eaves, is supported by metal filigree posts. The rear (north) elevation is pierced by a single-leaf, paneled metal door with lights and 1/1, double-hung, vinyl-sash windows. All openings have a two-course, rowlock brick segmental arch.

Site Notes:

October 2010: This two-story, single-family rowhouse is located on the north side of C Street, N.E. and is set back approximately twenty feet from the concrete sidewalk. The raised front yard is grassy and is marked by mature shrubs and is bounded by a stone retaining wall. A metal chain-link fence partially lines the front yard. A concrete walkway provides access to the property from the concrete sidewalk. A metal chain-link fence surrounds the backyard of the property.

NOTABLE FEATURES DATA

Component	Featur	e			
EXTERIOR MATERI	ALS DATA				
Roof Component	Material	Color	Treatment	Source	

	material	00101		Course	
Wall Component	Material	Color	Treatment	Source	
Structure Component	Material	Feature		Source	

Materials Notes:

WINDOW/DOOR/INTERIOR DATA

Window Location	Aperture Shape	Туре	Lights	Material	
Door Location	Aperture Shape	Type	Pamels	Material	

Notable Interior Plan(s)

Notable Interior Feature(s)

Interior Notes:

PLAN/SURVEY/DESIGNATION DATA

Neighborhood: Subdivision:	Capitol Hill	Historic District(s)
Ward/ANC:		
Zoning:		Designation Event(s)
Contributing:		

Capitol Hill - Phase 1D

Level(s) of Investigation

Permit Research Reconnaissance Survey

PHOTOS - DIGITIZED



Path:	C:\Users\CHRS\Documents\CHRS
	Databases\Capitol Hill Phase 1D - 11 to 15th
	St\Database\Pictures\Square 1032 - Re-Sized\
File:	1368_C_Street_NE_facade_looking_NE.JPG

Date::	Photog:		
Code::		R:	Fr:

Caption:

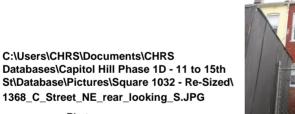


Path:	C:\Users\CHRS\Documents\CHRS Databases\Capitol Hill Phase 1D - 11 to 15th St\Database\Pictures\Square 1032 - Re-Sized\
File:	1368_C_Street_NE_facade_looking_NW.JPG
Date::	Photog:
Code::	R: Fr:

Caption:

Path:

File:



Date::	Photog:		
Code::		R:	Fr:

Ca	ption:





	Photo Code	Roll	Frame(s)	Date	Photographer	Caption	
--	------------	------	----------	------	--------------	---------	--

MISCELLANEOUS NOTES DATA

Notes:						
PERMIT DATA						
Permit Issue Date	Number	Гуре	Remarks			
05/29/1912	5628 I	Build				
Permit Notes:						
BIBLIOGRAPHIC DAT	A					
Short Citation		Туре	Date	Remarks		
Bibliographic Notes:						
SIGNIFICANCE DATA						
Study Unit						
Code Criteria						

Date	Individual	Action
11/5/2010	Dayton (MSD), Maria	Record Updated
11/5/2010	Dayton (MSD), Maria	Record Created

ID Number: 1032-0045

BASICS DATA

ID Numbe	r: 1032 ·	0045	Year Built:	1912	Da	ta Source:	Permit
Number	Extended	Street			Qua	d Type of Ad	dress
1370		C Street			NE	Current	
Name(s)				Type of	f Name)	
Rowhous	e, 1370 C S	treet, N.E.		Comm	on		
TaxCode1	TaxCode2	2 TaxCode3	Туре	Explai	n		
1032/0045	5		Square/Lot	Curre	nt		

STATUS/PURPOSE/USE DATA

Resource Type:	Building		Sta	atus Currei	nt: Extant	
Desig. Status:	Historic		Qu	ality:		
Purpose:	Rowhouse		Co	ndition:	Good	
Function/Use		Start	Source	Stop	Source	Explain
Residential (Sir	ngle-Family)	1912	Permit			Historic/Current

CONSTRUCTION DATA

Construction Event	Start	Source	Stop	Source	Cost Source
Orig Construction	1912	Permit			1100 Permit
Construction Event	Asso	ciation		Associated	Name
Orig Construction	Archi	itect		Landvoigh	t, A.E.
Drig Construction	Builder		Haislip, J. R.		
Drig Construction	Owne	er		Saul, Teres	sa M.
Construction Notes:					
One of twenty-two similar	dwellings con	structed from	the same pe	ermit (#5628).	

PEOPLE/EVENTS DATA

Racial Segregation Status:

SETTING/SHAPE/SIZE DATA

Surroundings: Streetscape:	Urban	(Cross Reference N	otes:
Relate to Othr Bldgs	Intact			
Relate to Street:	Raised Front Yard/Setback	c		
Massing:	Row Building/Front Porch			
Footprint:	Rectangular			
Number Stories:	2			
Bays Wide:	2	L		
Height:		Outbuildi	ing Type	Contributing Status
Width:	12			
Depth/Length: SqFt:	32			
Volume:				
Lot Width				
Lot Depth/Length:		Outbuildi	ing Notes:	
Lot SqFt:				
Acreage:				
Has Driveway:				

Tuesday, June 25, 2013

Architectural Style(s)

Classical Revival

Exterior & Architectural Notes:

October 2010: Constructed in 1912 by J.R. Haislip, this two-story, two-bay Classical Revival-style single-family rowhouse is one of twenty-two similar dwellings constructed from the same permit (#5628). Set on a solid concrete foundation, this brick dwelling is faced with five-course, American-bond brick. A sloping roof caps the building and is accented by a molded metal cornice. An interior-rear parged chimney rises from the north elevation of the dwelling. The façade (south elevation) is fenestrated with a single-leaf, paneled wood door (surmounted by a stained glass transom) and 1/1, double-hung, vinyl-sash windows. All openings have a concrete lintel. A one-story, full-width porch spans the façade and is set on a solid brick foundation. The flat roof, featuring overhanging eaves, is supported by metal filigree posts. The rear (north) elevation is parged and is pierced by 1/1, double-hung, vinyl-sash windows.

Site Notes:

October 2010: This two-story, single-family rowhouse is located on the north side of C Street, N.E. and is set back approximately twenty feet from the concrete sidewalk. The raised front yard is marked by mature shrubs and is bounded by a retaining wall. A metal chain-link fence surrounds the front yard. A wood fence surrounds the backyard of the property.

NOTABLE FEATURES DATA

Feature

EXTERIOR MATERIALS DATA

Roof Component	Material	Color	Treatment	Source			
Wall Component	Material	Color	Treatment	Source			
Structure Compone	ent Material	Feature		Source			
Materials Notes:							
WINDOW/DOOF	R/INTERIOR DATA						
Window Location	Aperture Shape	Туре	Lig	hts	Material		
Door Location	Aperture Shape	Туре	Pa	mels	Material		
Notable Interior Pla	an(s)		Notable Interior Fe	eature(s)			
Interior Notes:							
PLAN/SURVEY/DESIGNATION DATA							
Neighborhood: Subdivision:	Capitol Hill		Historic District(s)				
Ward/ANC: Zoning: Contributing:			Designation Event	t(s)			

Level(s) of Investigation

PHOTOS - DIGITIZED

Caption:

Caption:



Path:	C:\Users\CHRS\Docume Databases\Capitol Hill F St\Database\Pictures\So	hase 1D -	11 to 15th
File:	1370_C_Street_NE_faca	ade_lookir	ng_NE.JPG
Date::	Photog:		
Code::		R:	Fr:

		5
	Q	

Path:	C:\Users\CHRS\Docume Databases\Capitol Hill P St\Database\Pictures\Sq	hase 1D	- 11 to 15th
File:	1370_C_Street_NE_faca	de_lookir	ng_NW.JPG
Date::	Photog:		
Code::		R:	Fr:

Caption:



Path:	C:\Users\CHRS\Documents\CHRS Databases\Capitol Hill Phase 1D - 11 to 15th St\Database\Pictures\Square 1032 - Re-Sized\
File:	1370_C_Street_NE_rear_looking_S.JPG
Date::	Photog:
Code::	R: Fr:

PHOTOS - B/W OR NON-DIGITIZED

Photo Code	Roll	Frame(s)	Date	Photographer	Caption
		Traine(0)	Bato	Thetegrapher	Capiton

MISCELLANEOUS NOTES DATA

Notes:				 1
PERMIT DATA				
Permit Issue Date	Number	Туре	Remarks	
05/29/1912	5628	Build		
Permit Notes:				

BIBLIOGRAPHIC DATA

Short Citation	Туре	Date	Remarks	
D'hl's sussible Neder				
Bibliographic Notes:				
SIGNIFICANCE DATA				
Study Unit				

Date	Individual	Action
11/5/2010	Dayton (MSD), Maria	Record Updated
11/5/2010	Dayton (MSD), Maria	Record Created

ID Number: 1032-0044

BASICS DATA

ID Numbe	er: 1032-	0044	Year Built:	1912	Da	ta Source:	Permit	
Number	Extended	Street	Quad Type of Address					
1372		C Street			NE	Current		
Name(s)				Туре о	f Name	;		
Rowhous	e, 1372 C S	treet, N.E.		Comm	on			
TaxCode1	TaxCode2	2 TaxCode3	Туре	Explai	n			
1032/0044	1		Square/Lot	Curre	nt			

STATUS/PURPOSE/USE DATA

Resource Type:	Building		Sta	atus Currer	nt: Extant	
Desig. Status:	Historic		Qu	ality:		
Purpose:	Rowhouse		Co	ndition:	Good	
Function/Use		Start	Source	Stop	Source	Explain
Residential (Sin	ngle-Family)	1912	Permit			Historic/Current

CONSTRUCTION DATA

Construction Event	Start	Source	Stop	Source	Cost Source	
Orig Construction	1912	Permit			1100 Permit	
Construction Event	Asso	ciation		Associated	Name	
Orig Construction	Archi	tect		Landvoigh	t, A.E.	
Orig Construction	Build	er		Haislip, J.	R.	
Orig Construction	Owne	er		Saul, Teres	sa M.	
Construction Notes:						
One of twenty-two similar	dwellings con	structed from	the same pe	ermit (#5628).		

PEOPLE/EVENTS DATA

Racial Segregation Status:

SETTING/SHAPE/SIZE DATA

Surroundings:	Urban	Cross Reference N	lotes:
Streetscape:	Intact		
Relate to Othr Bldgs:	Row (1 of 22)		
Relate to Street:	Raised Front Yard/Setback		
Massing:	Row Building/Front Porch		
Footprint:	Rectangular		
Number Stories:	2		
Bays Wide:	2		
Height:		Outbuilding Type	Contributing Status
Width:	12	Shed	
Depth/Length:	32		
SqFt:			
Volume:			
Lot Width			
Lot Depth/Length:		Outbuilding Notes:	
Lot SqFt:		-	y, one-bay shed, constructed ca.
Acreage:		-	he dwelling. The shed is clad with apped by a sloping roof; also
Has Driveway:]		metal. A single-leaf door, covered

Architectural Style(s)

Classical Revival

Exterior & Architectural Notes:

October 2010: Constructed in 1912 by J.R. Haislip, this two-story, two-bay Classical Revival-style single-family rowhouse is one of twenty-two similar dwellings constructed from the same permit (#5628). Set on a solid concrete foundation, this brick dwelling is faced with five-course, American-bond brick. A sloping roof caps the building and is accented by a molded metal cornice. An interior-rear brick chimney rises from the north elevation of the dwelling. The façade (south elevation) is fenestrated with a replacement, single-leaf, paneled wood door with lights (surmounted by a single-light transom) and 1/1, double-hung, vinyl-sash windows. All openings have a concrete lintel. A one-story, full-width porch spans the façade and is set on a solid concrete foundation. The flat roof, featuring overhanging eaves, is supported by metal filigree posts. The rear (north) elevation is pierced by 1/1, double-hung, vinyl-sash windows.

Site Notes:

October 2010: This two-story, single-family rowhouse is located on the north side of C Street, N.E. and is set back approximately twenty feet from the concrete sidewalk. The raised front yard is landscaped with mature shrubs and is bounded by a concrete block retaining wall, which is topped by a metal chain-link fence. A concrete walkway provides access to the property. A wood fence surrounds the backyard.

NOTABLE FEATURES DATA

Feature

EXTERIOR MATERIALS DATA

Roof Component	Material	Color	Treatment	Source	
Wall Component	Material	Color	Treatment	Source	
Structure Component	Material	Feature		Source	

Materials Notes:

WINDOW/DOOR/INTERIOR DATA

Window Location	Aperture Shape	Туре	Lights	Material
Door Location	Aperture Shape	Туре	Pamels	Material

Notable Interior Plan(s)

Notable Interior Feature(s)

Interior Notes:

PLAN/SURVEY/DESIGNATION DATA

Neighborhood: Subdivision:	Capitol Hill	Historic District(s)
Ward/ANC:		
Zoning:		Designation Event(s)
Contributing:		

Capitol Hill - Phase 1D

Level(s) of Investigation

Permit Research Reconnaissance Survey

PHOTOS - DIGITIZED

sers\CHRS\Docum	nents\CHR	2	and the second second
atabase\Pictures\S	Square 103	- 11 to 15th 2 - Re-Sized\	
Photog:	R.	Fr	
	2_C_Street_NE_fac	2_C_Street_NE_facade_lookin	e e e e e e e e e e e e e e e e e e e



Path:	C:\Users\CHRS\Docume Databases\Capitol Hill P St\Database\Pictures\Sq	hase 1D	- 11 to 15th
File:	1372_C_Street_NE_faca	de_lookiı	ng_NW.JPG
Date::	Photog:		
Code::		R:	Fr:

Caption:



Path:	C:\Users\CHRS\Documents\CHRS
	Databases\Capitol Hill Phase 1D - 11 to 15th
	St\Database\Pictures\Square 1032 - Re-Sized\
File:	1372_C_Street_NE_rear_looking_SW.JPG

Date::	Photog:		
Code::		R:	Fr:

Caption:



PHOTOS - B/W OR NON-DIGITIZED

	Photo Code	Roll	Frame(s)	Date	Photographer	Caption	
--	------------	------	----------	------	--------------	---------	--

MISCELLANEOUS NOTES DATA

Notes:							
PERMIT DATA							
Permit Issue Date	Number	Туре		Remarks			
05/29/1912	5628	Build					
Permit Notes:							
BIBLIOGRAPHIC DATA							
Short Citation			Туре	Date	Remarks		
Bibliographic Notes:							
SIGNIFICANCE DATA							
Study Unit							
Code Criteria						-	

Date	Individual	Action
11/5/2010	Dayton (MSD), Maria	Record Updated
11/5/2010	Dayton (MSD), Maria	Record Created

ID Number: 1032-0043

BASICS DATA

ID Numbe	r: 1032 -	0043	Year Built:	1912	Da	ta Source:	Permit
Number	Extended	Street			Qua	d Type of Ad	dress
1374		C Street			NE	Current	
Name(s)				Туре о	f Name)	
Rowhous	e, 1374 C S	treet, N.E.		Comm	on		
TaxCode1	TaxCode2	2 TaxCode3	Туре	Explai	n		
1032/0043	3		Square/Lot	Curre	nt		

STATUS/PURPOSE/USE DATA

Resource Type:	Building		Sta	atus Currer	nt: Extant	
Desig. Status:	Historic		Qu	ality:		
Purpose:	Rowhouse		Co	ndition:	Good	
Function/Use		Start	Source	Stop	Source	Explain
Residential (Sin	ngle-Family)	1912	Permit			Historic/Current

CONSTRUCTION DATA

Construction Event	Start	Source	Stop	Source	Cost Source	
Orig Construction	1912	Permit			1100 Permit	
Construction Event	Association			Associated Name		
Orig Construction	Architect			Landvoight, A.E.		
Orig Construction	Builder			Haislip, J. R.		
Orig Construction	Owne	er		Saul, Teres	sa M.	
Construction Notes:						
One of twenty-two similar	dwellings con	structed from	the same pe	ermit (#5628).		

PEOPLE/EVENTS DATA

Racial Segregation Status:

SETTING/SHAPE/SIZE DATA

Surroundings:	Urban	Cross Reference N	lotes:			
Streetscape:	Intact					
Relate to Othr Bldgs:	Row (1 of 22)					
Relate to Street:	Raised Front Yard/Setback					
Massing:	Row Building/Flat Front					
Footprint:	Rectangular					
Number Stories:	2					
Bays Wide:	2					
Height:		Outbuilding Type	Contributing Status			
Width:	12	Shed				
Depth/Length:	32					
SqFt:						
Volume:						
Lot Width						
Lot Depth/Length:		Outbuilding Notes:				
Lot SqFt: Acreage:		October 2010: A one-story, one-bay shed, constructed ca. 1990, is located north of the dwelling. The wood-frame shed is clad with vinyl siding and is set on a solid foundation. A				
Has Driveway:]		d. A single-leaf door, covered with			

Architectural Style(s)

Classical Revival

Exterior & Architectural Notes:

October 2010: Constructed in 1912 by J.R. Haislip, this two-story, two-bay Classical Revival-style single-family rowhouse is one of twenty-two similar dwellings constructed from the same permit (#5628). Set on a solid concrete foundation, this brick dwelling is faced with five-course, American-bond brick. A sloping roof caps the building and is accented by a molded metal cornice. The façade (south elevation) is fenestrated with a single-leaf, paneled wood door with lights (surmounted by a single-light transom) and 1/1, double-hung, vinyl-sash windows with false 6/6 vinyl muntins. The first story openings are topped by ornamental wood lintels and the second story openings are accented by concrete lintels. The rear (north) elevation is pierced by 1/1, double-hung, vinyl-sash windows with false 6/6 vinyl muntins. Each opening is topped by a two-course, rowlock brick segmental arch.

Site Notes:

October 2010: This two-story, single-family rowhouse is located on the north side of C Street, N.E. and is set back approximately twenty feet from the concrete sidewalk. The raised front yard is marked by mature shrubs and foundation plantings and is bounded by a retaining wall. A brick walkway provides access to the property. A wood fence surrounds the backyard of the property.

NOTABLE FEATURES DATA

Feature

EXTERIOR MATERIALS DATA

Roof Component	Material	Color	Treatment	Source	
Wall Component	Material	Color	Treatment	Source	
Structure Component	Material	Feature		Source	

Materials Notes:

WINDOW/DOOR/INTERIOR DATA

Window Location	Aperture Shape	Туре	Lights	Material
Door Location	Aperture Shape	Туре	Pamels	Material

Notable Interior Plan(s)

Notable Interior Feature(s)

Interior Notes:

PLAN/SURVEY/DESIGNATION DATA

Neighborhood: Subdivision:	Capitol Hill	Historic District(s)
Ward/ANC:		
Zoning:		Designation Event(s)
Contributing:		

Capitol Hill - Phase 1D

Level(s) of Investigation

Permit Research Reconnaissance Survey

PHOTOS - DIGITIZED

Caption: Path: File:	C:\Users\CHRS\Documer Databases\Capitol Hill Pf St\Database\Pictures\Squ 1374_C_Street_NE_facao	nase 1D uare 103	- 11 to 15th 32 - Re-Sized\	
Date::	Photog:			
Code::		R:	Fr:	
Caption:				



Path:	C:\Users\CHRS\Docume Databases\Capitol Hill P St\Database\Pictures\Sq	hase 1D -	11 to 15th
File:	1374_C_Street_NE_facad	de_lookin	g_NW.JPG
Date::	Photog:		
Code::		R:	Fr:

Caption:

Caption:

Path:	C:\Users\CHRS\Documents\CHRS
	Databases\Capitol Hill Phase 1D - 11 to 15th
	St\Database\Pictures\Square 1032 - Re-Sized\
File:	1374_C_Street_NE_rear_looking_S.JPG

Date::	Photog:		
Code::		R:	Fr:



Path:	C:\Users\CHRS\Documents\CHRS Databases\Capitol Hill Phase 1D - 11 to 15th St\Database\Pictures\Square 1032 - Re-Sized\
File:	1374_C_Street_NE_shed_looking_SW.JPG
Date::	Photog:
Code::	R: Fr:

PHOTOS - B/W OR NON-DIGITIZED

Photographer Caption

MISCELLANEOUS NOTES DATA

Notes:							
PERMIT DATA							
Permit Issue Date	Number	Туре		Remarks			
05/29/1912	5628	Build					
Permit Notes:							
BIBLIOGRAPHIC DATA							
Short Citation			Туре	Date	Remarks		
Bibliographic Notes:							
SIGNIFICANCE DATA							
Study Unit							
Code Criteria						-	

Date	Individual	Action
11/5/2010	Dayton (MSD), Maria	Record Updated
11/5/2010	Dayton (MSD), Maria	Record Created

ID Number: 1032-0042

BASICS DATA

ID Numbe	er: 1032-	0042	Year Built:	1912	Da	ta Source:	Permit	
Number	Extended	Street	Quad Type of Address					
1376		C Street			NE	Current		
Name(s)				Туре с	of Name	•		
Rowhouse, 1376 C Street, N.E.				Comm	ion			
TaxCode	1 TaxCode2	2 TaxCode3	Туре	Expla	in			
1032/004	2		Square/Lot	Curre	nt			

STATUS/PURPOSE/USE DATA

Residential (Sir	ngle-Family)	1912	Permit			Historic/Current	
Function/Use		Start	Source	Stop	Source	Explain	
Purpose:	Rowhouse		Co	ndition:	Fair		
Desig. Status:	Historic		Qu	ality:			
Resource Type: Building		Sta	Status Current: Extant				

CONSTRUCTION DATA

Construction Event	Start	Source	Stop	Source	Cost Source	
Orig Construction	1912	Permit			1100 Permit	
Construction Event	Asso	ciation		Associated	Name	
Orig Construction Architect		Landvoight, A.E.				
Orig Construction	Construction Builder		Haislip, J. R.			
Orig Construction Owner		Saul, Teresa M.				
Construction Notes:						
One of twenty-two similar	dwellings con	structed from	the same pe	ermit (#5628).		

PEOPLE/EVENTS DATA

Racial Segregation Status:

SETTING/SHAPE/SIZE DATA

Massing: Row Building/Flat Front	
Relate to Street: Raised Front Yard/Setback Massing: Row Building/Flat Front	
Massing: Row Building/Flat Front	
° °	
Number Stories: 2	
Bays Wide: 2	
Height: Outbuilding Type Contributing Status	
Width: 12	
Depth/Length: 32 SqFt:	
Volume:	
Lot Width	
Lot Depth/Length: Outbuilding Notes:	
Lot SqFt:	
Acreage:	
Has Driveway:	

Tuesday, June 25, 2013

Architectural Style(s)

Classical Revival

Exterior & Architectural Notes:

October 2010: Constructed in 1912 by J.R. Haislip, this two-story, two-bay Classical Revival-style single-family rowhouse is one of twenty-two similar dwellings constructed from the same permit (#5628). Set on a solid concrete foundation, this brick dwelling is faced with five-course, American-bond brick. A sloping roof caps the building and is accented by a molded metal cornice. The façade (south elevation) is fenestrated with a single-leaf, paneled wood door (surmounted by a single-light transom) and 1/1, double-hung, vinyl-sash windows with false 6/1 and 6/6 vinyl muntins. Each opening is topped by a concrete lintel. The rear (north) elevation is pierced by 1/1, double-hung, vinyl-sash windows with false 6/6 vinyl muntins. Each opening is topped by a two-course, rowlock brick segmental arch.

Site Notes:

October 2010: This two-story, single-family rowhouse is located on the north side of C Street, N.E. and is set back approximately twenty feet from the concrete sidewalk. The raised, grassy front yard is marked by mature shrubs and is bounded by a concrete block retaining wall. A brick walkway leads from the public sidewalk to the primary entrance of the dwelling. A wood fence surrounds the backyard of the property.

NOTABLE FEATURES DATA

Feature

EXTERIOR MATERIALS DATA

Roof Component	Material	Color	Treatment	Source		
Wall Component	Material	Color	Treatment	Source		
Structure Component	Material	Feature		Source		
Materials Notes:						
WINDOW/DOOR/IN	NTERIOR DATA					
Window Location	Aperture Shape	Туре	Lig	ghts	Material	
Door Location	Aperture Shape	Туре	Pa	amels	Material	
Notable Interior Plan(5)		Notable Interior F	eature(s)		
Interior Notes:						
PLAN/SURVEY/DE	SIGNATION DATA					
Neighborhood: Ca Subdivision: Ward/ANC:	apitol Hill		Historic District(s))		
Zoning: Contributing:			Designation Even	it(s)		

Level(s) of Investigation

Permit Research

Capitol Hill - Phase 1D Tuesday, June 25, 2013

Survey(s)

PHOTOS - DIGITIZED

Caption:

Caption:



Path: File:	C:\Users\CHRS\Documents\CH Databases\Capitol Hill Phase 1 St\Database\Pictures\Square 1 1376 C Street NE facade loo	D - 11 to 15th 032 - Re-Sized\
Date::	Photog:	-
Code::	R:	Fr:



Path:	C:\Users\CHRS\Documents\CHRS Databases\Capitol Hill Phase 1D - 11 to 15th St\Database\Pictures\Square 1032 - Re-Sized\
File:	1376_C_Street_NE_facade_looking_NW.JPG
Date::	Photog:
Code::	R: Fr:

Code::	0	R:	Fr:

Caption:



Path:	C:\Users\CHRS\Documents\CHRS Databases\Capitol Hill Phase 1D - 11 to 15th St\Database\Pictures\Square 1032 - Re-Sized\
File:	1376_C_Street_NE_rear_looking_SW.JPG
Date::	Photog:

	0		
Code::		R:	Fr:

PHOTOS - B/W OR NON-DIGITIZED

Photo Code	Roll	Frame(s)	Date	Photographer	Caption

MISCELLANEOUS NOTES DATA

Notes:

PERMIT DATA

Permit Issue Date	Number	Туре	Remarks	
05/29/1912	5628	Build		
Permit Notes:				

BIBLIOGRAPHIC DATA

Short Citatio	on	Туре	Date	Remarks	
Bibliographi	c Notes:				
SIGNIFICA	ANCE DATA				
Study Unit					
Code	Criteria				

Date	Individual	Action
11/5/2010	Dayton (MSD), Maria	Record Updated
11/5/2010	Dayton (MSD), Maria	Record Created

ID Number: 1032-0041

BASICS DATA

ID Number	° 1032-	0041	Year Built:	1912	Da	ta Source:	Permit
Number	Extended	Street	Quad Type of Address				
1378		C Street			NE	Current	
Name(s)			Type of Name				
Rowhouse	e, 1378 C St	reet, N.E.		Comm	on		
TaxCode1	TaxCode2	TaxCode3	Туре	Explai	n		
1032/0041			Square/Lot	Curre	nt		

STATUS/PURPOSE/USE DATA

Resource Type:	Building		Sta	atus Currer	nt: Extant	
Desig. Status:	Historic		Qu	ality:		
Purpose:	Rowhouse		Co	ndition:	Good	
Function/Use		Start	Source	Stop	Source	Explain
Residential (Sin	ngle-Family)	1912	Permit			Historic/Current

CONSTRUCTION DATA

Construction Event	Start	Source	Stop	Source	Cost Source	
Orig Construction	1912	Permit			1100 Permit	
Construction Event	Asso	ciation		Associated	Name	
Drig Construction	Archi	itect		Landvoigh	t, A.E.	
Drig Construction	Build	ler		Haislip, J.	R.	
rig Construction	Owne	er		Saul, Teres	sa M.	
construction Notes:						
One of twenty-two similar	r dwellings con	structed from	the same pe	ermit (#5628).		-

PEOPLE/EVENTS DATA

Racial Segregation Status:

SETTING/SHAPE/SIZE DATA

Surroundings:	Urban	Cross I	Reference Notes:	
Streetscape: Relate to Othr Bldgs:	Intact			
Relate to Street:	Row (1 of 22) Raised Front Yard/Setback			
Massing:		`		
Footprint:	Row Building/Flat Front Rectangular			
Number Stories:	2			
Bays Wide:	2	<u></u>		
Height:		Outbuilding Typ	e	Contributing Status
Width:	12			
Depth/Length:	32			
SqFt:				
Volume:				
Lot Width				
Lot Depth/Length:		Outbuilding Not	es:	
Lot SqFt:				
Acreage:				
Has Driveway:				

Tuesday, June 25, 2013

Architectural Style(s)

Classical Revival

Exterior & Architectural Notes:

October 2010: Constructed in 1912 by J.R. Haislip, this two-story, two-bay Classical Revival-style single-family rowhouse is one of twenty-two similar dwellings constructed from the same permit (#5628). Set on a solid concrete foundation, this brick dwelling is faced with five-course, American-bond brick. A sloping roof caps the building and is accented by a molded metal cornice. The façade (south elevation) is fenestrated with a replacement, single-leaf, paneled wood door with lights (surmounted by a single-light transom) and 1/1, double-hung, vinyl-sash windows. Each opening is topped by a concrete lintel. The original one-story, full-width porch has been removed. The east (side) elevation is fenestrated with 1/1, double-hung, vinyl-sash windows. The rear (north) elevation is pierced by 1/1, double-hung, vinyl-sash windows. Each opening is topped by a Each opening is topped by a two-course, rowlock brick segmental arch.

Site Notes:

October 2010: This two-story, single-family rowhouse is located on the northwest corner of C Street, N.E. and 14th Street, N.E. and is set back approximately twenty feet from the concrete sidewalk. The raised, grassy front yard is marked by mature shrubs and foundation plantings. A retaining wall bounds the front yard of the property. A wood fence surrounds the backyard of the property.

NOTABLE FEATURES DATA

|--|--|

EXTERIOR MATERIALS DATA

Roof Component	Material	Color	Treatment	Source	
Wall Component	Material	Color	Treatment	Source	
Structure Component	t Material	Feature		Source	
Materials Notes:					
WINDOW/DOOR/I	NTERIOR DATA				
Window Location	Aperture Shape	Туре	Lig	ghts	Material
Door Location	Aperture Shape	Туре	Pa	amels	Material
Notable Interior Plan((s)		Notable Interior F	eature(s)	
Interior Notes:					
PLAN/SURVEY/DI	ESIGNATION DATA				
Subdivision:	apitol Hill		Historic District(s))	
Ward/ANC: Zoning: Contributing:			Designation Even	nt(s)	

Level(s) of Investigation

Survey(s)

PHOTOS - DIGITIZED

Caption:



Path:	C:\Users\CHRS\Documents\CHRS
	Databases\Capitol Hill Phase 1D - 11 to 15th
	St\Database\Pictures\Square 1032 - Re-Sized\
File:	1378_C_Street_NE_facade_looking_N.JPG
Date	Photoa:

Date	r notog.		
Code::		R:	Fr:

Caption:



Path:	C:\Users\CHRS\Docume Databases\Capitol Hill F St\Database\Pictures\So	hase 1D -	11 to 15th
File:	1378_C_Street_NE_faca	de_lookir	g_NE.JPG
Date::	Photog:		
Code::		R:	Fr:

Code::	0	R:	F

Caption:

Path:



Databases\Capitol Hill Phase 1D - 11 to 15th St\Database\Pictures\Square 1032 - Re-Sized\ File: 1378_C_Street_NE_rear_looking_SW.JPG Date:: Photog: Fr: Code:: R:

C:\Users\CHRS\Documents\CHRS

PHOTOS - B/W OR NON-DIGITIZED

Photo Code	Roll	Frame(s)	Date	Photographer	Caption
		()		8 1	•

MISCELLANEOUS NOTES DATA

Notes:]	
PERMIT DATA				
Permit Issue Date	Number Type	Remarks		
05/29/1912	5628 Build			
Permit Notes:				

BIBLIOGRAPHIC DATA

Short Citation	Туре	Date	Remarks	
Bibliographic Notes:				
SIGNIFICANCE DATA				
SIGNIFICANCE DATA Study Unit Code Criteria				

Date	Individual	Action
11/5/2010	Dayton (MSD), Maria	Record Updated
11/5/2010	Dayton (MSD), Maria	Record Created

ID Number: 1032-0069

BASICS DATA

ID Numbe	er: 1032-	0069	Year Built:	1912	Dat	ta Source:	Permit	
Number	Extended	Street	Quad Type of Address					
310		14th Street			NE	Current		
Name(s)				Type of N	lame	•		
Rowhous	se, 310 14th	Street, N.E.		Commor	۱			
TaxCode	TaxCode2	2 TaxCode3	Туре	Explain				
1032/006	9		Square/Lot	Current				

STATUS/PURPOSE/USE DATA

Resource Type:	Building		Sta	atus Currer	nt: Extant	
Desig. Status:	Historic		Qu	ality:		
Purpose:	Rowhouse		Co	ndition:	Good	
Function/Use		Start	Source	Stop	Source	Explain
Residential (Sin	gle-Family)	1912	Permit			Historic/Current

CONSTRUCTION DATA

Construction Event	Start	Source	Stop	Source	Cost Source	
Orig Construction	1912	Permit			1100 Permit	
Construction Event	Asso	ciation		Associated	Name	
Orig Construction	Arch	itect		Landvoigh	t, A.E.	
Orig Construction	Build	ler		Haislip, J.	R.	
Orig Construction	Owne	er		Saul, Teres	sa M.	
Construction Notes:						
One of twenty-two dwelling	gs constructed	d from the san	ne permit (#	5628).		

PEOPLE/EVENTS DATA

Racial Segregation Status:

SETTING/SHAPE/SIZE DATA

Surroundings: Streetscape:	Urban Intact	(Cross Reference N	lotes:
Relate to Othr Bldg				
Relate to Street:	Raised Front Yard/Setback	c l		
Massing:	Row Building/Front Porch			
Footprint:	Rectangular			
Number Stories:	2			
Bays Wide:	2	L		
Height:		Outbuildi	ng Type	Contributing Status
Width:	12			
Depth/Length:	32			
SqFt:				
Volume:				
Lot Width				
Lot Depth/Length:		Outbuildi	ng Notes:	
Lot SqFt:				
Acreage:				
Has Driveway: [

Tuesday, June 25, 2013

Architectural Style(s)

Classical Revival

Exterior & Architectural Notes:

October 2010: Constructed in 1912 by J.R. Haislip, this two-story, two-bay Classical Revival-style single-family rowhouse is one of twenty-two similar dwellings constructed from the same permit (#5628). Set on a solid concrete foundation, this brick dwelling is faced with five-course, American-bond brick. A sloping roof caps the building and is accented by a molded metal cornice. The façade (east elevation) is fenestrated with a replacement, single-leaf, wood-frame glass door (surmounted by a single-light transom) and 1/1, double-hung, vinyl-sash windows. A concrete lintel tops each opening on the façade. A one-story, full-width porch spans the façade and is set on a solid foundation. The flat roof, featuring overhanging eaves, is supported by brick posts. The south (side) elevation has fenestration that is consistent with the façade.

A three-story addition, constructed ca. 2009, extends from the rear (west) elevation of the dwelling. The wood-frame addition is clad with beaded vinyl siding and is capped by a flat roof. Visible fenestration consists of single and paired 1/1, double-hung, vinyl-sash windows with false 6/6 vinyl muntins.

Site Notes:

October 2010: This two-story, single-family rowhouse is located on the west side of 14th Street, N.E. and is set back approximately twenty feet from the concrete sidewalk. The raised, grassy front yard is marked by mature shrubs and is bounded by a stone retaining wall that is topped by a metal fence. A stone walkway provides access to the property from the public sidewalk. A wood fence surrounds the backyard.

NOTABLE FEATURES DATA

Component

Feature

EXTERIOR MATERIALS DATA

Roof Component	Material	Color	Treatment	Source	
Wall Component	Material	Color	Treatment	Source	
Structure Component	Material	Feature		Source	
Materials Notes:					

WINDOW/DOOR/INTERIOR DATA

Window Location	Aperture Shape	Туре	Lights	Material	
Door Location	Aperture Shape	Туре	Pamels	Material	
Notable Interior Plan(s)			Notable Interior Feature(s)		
Interior Notes:					
PLAN/SURVEY	/DESIGNATION DATA				
Neighborhood:	Capitol Hill		Historic District(s)		
Subdivision:					
Ward/ANC:					
Zoning:			Designation Event(s)		
Contribution					

Tuesday, June 25, 2013

Survey(s)

Capitol Hill - Phase 1D

Level(s) of Investigation

Permit Research Reconnaissance Survey

PHOTOS - DIGITIZED

Caption:		
Path: File:	C:\Users\CHRS\Documents\CHRS Databases\Capitol Hill Phase 1D - 11 to 15th St\Database\Pictures\Square 1032 - Re-Sized\ 310_14th_Street_NE_facade_looking_NW.JPG	
Date::	Photog:	
Code::	R: Fr:	
Caption:		
Path:	C:\Users\CHRS\Documents\CHRS Databases\Capitol Hill Phase 1D - 11 to 15th St\Database\Pictures\Square 1032 - Re-Sized\	
File:	${\tt 310_14th_Street_NE_facade_looking_SW.JPG}$	
Date::	Photog:	
Code::	R: Fr:	29. A.



Path:	C:\Users\CHRS\Docur Databases\Capitol Hil St\Database\Pictures\	I Phase 1D - 1	
File:	310_14th_Street_NE_	rear_looking_	E.JPG
Date::	Photog:		
Code::		R:	Fr:



PHOTOS - B/W OR NON-DIGITIZED

Photo Code	Roll	Frame(s)	Date	Photographer	Caption

MISCELLANEOUS NOTES DATA

Notes:			
PERMIT DATA			
Permit Issue Date	Number Type	Remarks	
05/29/1912	5628 Build		

Permit Note	es:				
BIBLIOG	RAPHIC DATA				
Short Citati	on	Туре	Date	Remarks	
Bibliograph	ic Notes:				
SIGNIFIC	ANCE DATA				
Study Unit					
Code	Criteria				

Date	Individual	Action
11/5/2010	Dayton (MSD), Maria	Record Updated
11/5/2010	Dayton (MSD), Maria	Record Created

ID Number: 1032-0068

BASICS DATA

ID Numbe	er: 1032	2-0068	Year Built:	1912	Da	ta Source:	Permit
Number	Extended	Street		Quad Type of Address			
312		14th Street			NE	Current	
Name(s)				Type of	Name	•	
Rowhous	e, 312 14th	Street, N.E.		Commo	on		
TaxCode1	TaxCode	2 TaxCode3	Туре	Explair	۱		
1032/0068	3		Square/Lot	Currer	nt		
STATUS	PURPOS	E/USE DATA					
	Type: Bui			Stat	us Cur	rent: Extant	

Residential (Sir	ngle-Family)	1912	Permit			Historic/Current
Function/Use		Start	Source	Stop	Source	Explain
Purpose:	Rowhouse		Co	ndition:	Good	
Desig. Status:	Historic		Qu	ality:		
Resource Type.	Бинанд		318	atus Currer	it. Extant	

CONSTRUCTION DATA

Construction Event	Start	Source	Stop	Source	Cost Source
Rear Addition	ca. 1980	Site Visit/Map			
Orig Construction	1912	Permit			1100 Permit
Construction Event	Associa	ation		Associated I	Name
Orig Construction	Archite	ect		Landvoight	, A.E.
Orig Construction	Builde	r		Haislip, J. F	र.
Orig Construction	Owner			Saul, Teres	a M.
Construction Notes:					

PEOPLE/EVENTS DATA

Racial Segregation Status:

SETTING/SHAPE/SIZE DATA

Surroundings:	Urban	Cross Reference N	lotes:
Streetscape:	Intact		
Relate to Othr Bldgs:	Row (1 of 22)		
Relate to Street:	Raised Front Yard/Setback		
Massing:	Row Building/Front Porch		
Footprint:	Rectangular		
Number Stories:	2		
Bays Wide:	2		
Height:		Outbuilding Type	Contributing Status
Width:	12	Garage	
Depth/Length:	32		
SqFt:			
Volume:			
Lot Width			
Lot Depth/Length:		Outbuilding Notes:	
Lot SqFt:		October 2010: A one-stor	y, one-bay garage, constructed ca.
Acreage:		-	ne dwelling. The wood-frame garage
Has Driveway:			nd is capped by a sloping roof. A roll- ith lights pierces the west elevation.

Architectural Style(s)

Classical Revival

Exterior & Architectural Notes:

October 2010: Constructed in 1912 by J.R. Haislip, this two-story, two-bay Classical Revival-style single-family rowhouse is one of twenty-two similar dwellings constructed from the same permit (#5628). Set on a solid concrete foundation, this brick dwelling is faced with five-course, American-bond brick. A sloping roof caps the building and is accented by a molded metal cornice. An interior-rear brick chimney rises from the west elevation and has a parged cap. The façade (east elevation) is fenestrated with a single-leaf, paneled wood door with lights (surmounted by a single-light transom) and 1/1, double-hung, vinyl-sash windows. A concrete lintel tops each opening on the façade. A one-story, full-width porch spans the façade and is set on a pier foundation with wood lattice infill. The flat roof, featuring overhanging eaves, is supported by Tuscan wood columns.

A two-story, full-width addition is located on the west elevation and was constructed ca. 1980. The wood-frame addition is clad with Hardieplank siding and is capped by a sloping roof. Visible fenestration consists of 1/1, double-hung, vinyl-sash windows.

Site Notes:

October 2010: This two-story, single-family rowhouse is located on the west side of 14th Street, N.E. and is set back approximately twenty feet from the concrete sidewalk. The raised, grassy front yard is marked by mature shrubs and foundation plantings. A retaining wall bounds the front yard. A wood fence surrounds the backyard.

NOTABLE FEATURES DATA

Component	F	Feature			
EXTERIOR MATERIA	LS DATA				
Roof Component	Material	Color	Treatment	Source	
Wall Component	Material	Color	Treatment	Source	
Structure Component	Material	Feature		Source	
Materials Notes:					

WINDOW/DOOR/INTERIOR DATA

Window Location	Aperture Shape	Туре	Lights	Material	
		_			
Door Location	Aperture Shape	Туре	Pamels	Material	
Notable Interior Plan	n(s)		Notable Interior Feature(s)		
Interior Notes:					
PLAN/SURVEY/	DESIGNATION DATA				
Neighborhood:	Capitol Hill		Historic District(s)		
Subdivision:					
Ward/ANC:					
Zoning:			Designation Event(s)		
Contributing:					
Survey(s)			Level(s) of Investigation		
	- 40		Dennelt Dessenab		

Capitol Hill - Phase 1D

Permit Research Reconnaissance Survey

PHOTOS - DIGITIZED

Caption:



Path:	C:\Users\CHRS\Docume Databases\Capitol Hill F St\Database\Pictures\Se	Phase 1D -	11 to 15th	ſ١
File:	312_14th_Street_NE_fa	cade_look	ing_NW.JP	G
Date::	Photog:			
Code::		R:	Fr:	

Caption:



 Path:
 C:\Users\CHRS\Documents\CHRS Databases\Capitol Hill Phase 1D - 11 to 15th St\Database\Pictures\Square 1032 - Re-Sized\

 File:
 312_14th_Street_NE_facade_looking_W.JPG

 Date::
 Photog:

 Code::
 R:
 Fr:

39	

Path:	C:\Users\CHRS\Documents\CHRS Databases\Capitol Hill Phase 1D - 11 to 15th St\Database\Pictures\Square 1032 - Re-Sized\						
File:	312_14th_Street_NE_g	arage_look	ing_SE.JPG				
Date::	Photog:						
Code::		R:	Fr:				

Caption:



Path:	C:\Users\CHRS\Documents\CHRS Databases\Capitol Hill Phase 1D - 11 to 15th St\Database\Pictures\Square 1032 - Re-Sized\	
File:	312_14th_Street_NE_rear_looking_SE.JPG	
Date::	Photog:	
Code::	R: Fr:	

PHOTOS - B/W OR NON-DIGITIZED

Photo Code	Roll Frame(s)		Date Photographer		Caption	

MISCELLANEOUS NOTES DATA

Notes:									
PERMIT DAT	A								
Permit Issue Da	ate	Number	Туре		Remarks				
05/29/1912		5628	Build						
Permit Notes:								 	
BIBLIOGRAP	HIC DATA								
Short Citation				Туре	Date	Remarks			
Bibliographic No	otes:								
SIGNIFICANO	E DATA								
Study Unit									
Code	Criteria						-		

Date	Individual	Action	
11/5/2010	Dayton (MSD), Maria	Record Updated	
11/5/2010	Dayton (MSD), Maria	Record Created	

ID Number: 1032-0067

BASICS DATA

ID Numbe	er: 1032-	0067	Year Built: 1912 Data Source: Perm				Permit	
Number	Extended	Street	Quad Type of Address					
314		14th Street			NE	Current		
Name(s)			Type of Name					
Rowhous	e, 314 14th	Street, N.E.		Commo	n			
TaxCode1	TaxCode2	2 TaxCode3	Туре	Explain				
1032/0067	7		Square/Lot	Curren	t			

STATUS/PURPOSE/USE DATA

Resource Type:	Building		Sta	atus Currer	nt: Extant	
Desig. Status:	Historic		Qu	ality:		
Purpose:	Rowhouse		Co	ndition:	Good	
Function/Use		Start	Source	Stop	Source	Explain
Residential (Si	ngle-Family)	1912	Permit			Historic/Current

CONSTRUCTION DATA

Construction Event	Start	Source	Stop	Source	Cost Source	
Orig Construction	1912	Permit			1100 Permit	
Construction Event	Asso	ciation		Associated	Name	
Orig Construction	Archi	itect		Landvoigh	t, A.E.	
Drig Construction	Builder			Haislip, J. R.		
Drig Construction	Owne	Owner Saul, Teresa M.		sa M.		
Construction Notes:						
One of twenty-two similar	dwellings con	structed from	the same pe	ermit (#5628).		

PEOPLE/EVENTS DATA

Racial Segregation Status:

SETTING/SHAPE/SIZE DATA

Surroundings:	Urban	Cross Reference N	otes:
Streetscape:	Intact		
Relate to Othr Bldgs:	Row (1 of 22)		
Relate to Street:	Raised Front Yard/Setback		
Massing:	Row Building/Front Porch		
Footprint:	Rectangular		
Number Stories:	2		
Bays Wide:	2		
Height:		Outbuilding Type	Contributing Status
Width:	12	Shed	
Depth/Length:	32		
SqFt:			
Volume:			
Lot Width			
Lot Depth/Length:		Outbuilding Notes:	
Lot SqFt:		-	/, two-bay prefabricated shed,
Acreage:		-	ocated south of the dwelling. The
Has Driveway:			with T-111 siding and is capped by a ingles. Overhanging eaves with

Architectural Style(s)

Classical Revival

Exterior & Architectural Notes:

October 2010: Constructed in 1912 by J.R. Haislip, this two-story, two-bay Classical Revival-style single-family rowhouse is one of twenty-two similar dwellings constructed from the same permit (#5628). Set on a solid concrete foundation, this brick dwelling is faced with five-course, American-bond brick. A sloping roof caps the building and is accented by a molded metal cornice. An interior-rear brick chimney rises from the west elevation and has a parged cap. The façade (east elevation) is fenestrated with a single-leaf, paneled wood door with lights (surmounted by a single-light transom), 1/1, double-hung, vinyl-sash windows with false 6/6 vinyl muntins, and 1/1, double-hung, wood-sash windows. A concrete lintel tops each opening on the façade. A one-story, full-width porch spans the façade and is set on a solid foundation. The flat roof, featuring overhanging eaves, is supported by Tuscan wood columns. The rear (west) elevation is pierced by 1/1, double-hung, vinyl-sash windows. A two-course, rowlock brick segmental arch tops each opening.

Site Notes:

October 2010: This two-story, single-family rowhouse is located on the west side of 14th Street, N.E. and is set back approximately twenty feet from the concrete sidewalk. The raised, grassy front yard is marked by mature shrubs and is bounded by a brick retaining wall. A wood fence surrounds the front yard of the property. A wood fence surrounds the backyard of the property.

NOTABLE FEATURES DATA

Component

Feature

EXTERIOR MATERIALS DATA

Roof Component	Material	Color	Treatment	Source		
Wall Component	Material	Color	Treatment	Source		
Structure Compone	ent Material	Feature		Source		
Materials Notes:						
WINDOW/DOOR	/INTERIOR DATA					
Window Location	Aperture Shape	Туре	Lię	ghts	Material	
Door Location	Aperture Shape	Туре	Pa	amels	Material	
Notable Interior Pla	n(s)		Notable Interior F	eature(s)		
Interior Notes:						
PLAN/SURVEY/I	DESIGNATION DATA					
Neighborhood: Subdivision: Ward/ANC:	Capitol Hill		Historic District(s))		

Designation Event(s)

Tuesday, June 25, 2013

Zoning: Contributina: Survey(s)

Path:

File:

Date:: Code::

Capitol Hill - Phase 1D

Level(s) of Investigation

Permit Research **Reconnaissance Survey**

PHOTOS - DIGITIZED

Caption: C:\Users\CHRS\Documents\CHRS Databases\Capitol Hill Phase 1D - 11 to 15th St\Database\Pictures\Square 1032 - Re-Sized\ 314_14th_Street_NE_facade_looking_NW.JPG Photog: R: Fr: Caption:





Path:	C:\Users\CHRS\Documents\CHRS
rain.	Databases/Capitol Hill Phase 1D - 11 to 15th
	St\Database\Pictures\Square 1032 - Re-Sized\
File:	314_14th_Street_NE_rear_looking_E.JPG

Date:: Photog: Code:: R: Fr:

Caption:

Caption:

Path:	C:\Users\CHRS\Docume Databases\Capitol Hill P St\Database\Pictures\Sq	hase 1D -	11 to 15th
File:	314_14th_Street_NE_she	ed_lookin	g_SE.JPG
Date::	Photog:		
Code::		R:	Fr:



PHOTOS - B/W OR NON-DIGITIZED

Roll

Photo	Code
-------	------

Frame(s)

Date

Photographer

Caption

C:\Users\CHRS\Documents\CHRS Path: Databases\Capitol Hill Phase 1D - 11 to 15th St\Database\Pictures\Square 1032 - Re-Sized\ 314_14th_Street_NE_facade_looking_W.JPG File: Date:: Photog: Code:: R: Fr:

MISCELLANEOUS NOTES DATA

Notes:						
PERMIT DATA						
Permit Issue Date	Number 7		Remarks			
05/29/1912	5628 E	Build				
Permit Notes:						
BIBLIOGRAPHIC DATA						
Short Citation		Туре	Date	Remarks	 	
Bibliographic Notes:						
SIGNIFICANCE DATA						
Study Unit						
Code Criteria						

Date	Individual	Action
11/5/2010	Dayton (MSD), Maria	Record Updated
11/5/2010	Dayton (MSD), Maria	Record Created

ID Number: 1032-0066

BASICS DATA

ID Numbe	er: 1032-	0066	Year Built:	1912	Dat	ta Source:	Permit	
Number	Extended	Street	Quad Type of Address					
316		14th Street		1	١E	Current		
Name(s)			Type of Name					
Rowhous	se, 316 14th	Street, N.E.		Common				
TaxCode	TaxCode2	2 TaxCode3	Туре	Explain				
1032/006	6		Square/Lot	Current				

STATUS/PURPOSE/USE DATA

Resource Type:	Building		Sta	atus Currer	nt: Extant	
Desig. Status:	Historic		Qu	ality:		
Purpose:	Rowhouse		Co	ndition:	Good	
Function/Use		Start	Source	Stop	Source	Explain
Residential (Single Content	ngle-Family)	1912	Permit			Historic/Current

CONSTRUCTION DATA

Construction Event	Start	Source	Stop	Source	Cost Source	
Orig Construction	1912	Permit			1100 Permit	
Construction Event	Asso	ciation		Associated	Name	
Orig Construction	Archi	tect		Landvoigh	it, A.E.	
Orig Construction	Build	er		Haislip, J.	R.	
Drig Construction	Owne	er		Saul, Teres	sa M.	
Construction Notes:						
One of twenty-two similar	dwellings con	structed from	the same pe	ermit (#5628).		

PEOPLE/EVENTS DATA

Racial Segregation Status:

SETTING/SHAPE/SIZE DATA

Surroundings: Urban	Cross Reference N	lotes:
Streetscape: Intact		
Relate to Othr Bldgs: Row (1 of 22)		
Relate to Street: Raised Front Ya	rd/Setback	
Massing: Row Building/F	ront Porch	
Footprint: Rectangular		
Number Stories: 2		
Bays Wide: 2		
Height:	Outbuilding Type	Contributing Status
Width: 12		
Depth/Length: 32		
SqFt:		
Volume:		
Lot Width		
Lot Depth/Length:	Outbuilding Notes:	
Lot SqFt:		
Acreage:		
Has Driveway:		

Architectural Style(s)

Classical Revival

Exterior & Architectural Notes:

October 2010: Constructed in 1912 by J.R. Haislip, this two-story, two-bay Classical Revival-style single-family rowhouse is one of twenty-two similar dwellings constructed from the same permit (#5628). Set on a solid concrete foundation, this brick dwelling is faced with five-course, American-bond brick. A sloping roof caps the building and is accented by a molded metal cornice. An interior-rear brick chimney rises from the rear elevation and has a plain cap. The façade (east elevation) is fenestrated with a single-leaf, paneled wood door with lights (surmounted by a single-light transom) and 1/1, double-hung, vinyl-sash windows. A concrete lintel tops each opening on the façade. A one-story, full-width porch spans the façade and is set on a brick pier foundation. The flat roof, featuring overhanging eaves, is supported by square wood posts, which are set on brick pedestals. The rear (west) elevation is fenestrated with a single-leaf, paneled wood door and 1/1, double-hung, vinyl-sash windows. A two-course, rowlock brick segmental arch tops each opening.

Site Notes:

October 2010: This two-story, single-family rowhouse is located on the west side of 14th Street, N.E. and is set back approximately twenty feet from the concrete sidewalk. The raised, grassy front yard is marked by mature shrubs and foundation plantings and is bounded by a retaining wall. A concrete walkway leads from the front porch of the dwelling and ends at the sidewalk. A wood fence surrounds the backyard of the property.

NOTABLE FEATURES DATA

Comp	onent
------	-------

Feature

EXTERIOR MATERIALS DATA

Roof Component	Material	Color	Treatment	Source
Wall Component	Material	Color	Treatment	Source
Structure Component	Material	Feature		Source

Materials Notes:

WINDOW/DOOR/INTERIOR DATA

Window Location	Aperture Shape	Туре	Lights	Material	
Door Location	Aperture Shape	Туре	Pamels	Material	

Notable Interior Plan(s)

Notable Interior Feature(s)

Interior Notes:

PLAN/SURVEY/DESIGNATION DATA

Neighborhood: Subdivision: Ward/ANC:	Capitol Hill	Historic District(s)
Zoning: Contributing:		Designation Event(s)
Survey(s)		Level(s) of Investigation

PHOTOS - DIGITIZED

Caption:



Path:	C:\Users\CHRS\Documents\CHRS Databases\Capitol Hill Phase 1D - 11 to 15th St\Database\Pictures\Square 1032 - Re-Sized\					
File:	316_14th_Street_NE_facade_looking_NW.JPG					
Date::	Photog:					
Code::	R: Fr:					



Path:	C:\Users\CHRS\Documents\CHRS Databases\Capitol Hill Phase 1D - 11 to 15th St\Database\Pictures\Square 1032 - Re-Sized\
File:	316_14th_Street_NE_facade_looking_SW.JPG

Date::	Photog:		
Code::		R:	Fr:

Caption:

Caption:



Path: File:	C:\Users\CHRS\Documents\CHRS Databases\Capitol Hill Phase 1D - 11 to 15th St\Database\Pictures\Square 1032 - Re-Sized\ 316 14th Street NE rear looking E.JPG
	••••_••••••••••_•••_••••••••••••
Date::	Photog:
Code::	R: Fr:

PHOTOS - B/W OR NON-DIGITIZED

Photo Code	Roll	Frame(s)	Date	Photographer	Caption

MISCELLANEOUS NOTES DATA

Notes:			
PERMIT DATA			
Permit Issue Date	Number Type	Remarks	
05/29/1912	5628 Build		
Permit Notes:			

BIBLIOGRAPHIC DATA

Short Citation	Туре	Date	Remarks	
Bibliographic Notes:				
SIGNIFICANCE DATA				
Study Unit				

Date	Individual	Action
11/5/2010	Dayton (MSD), Maria	Record Updated
11/5/2010	Dayton (MSD), Maria	Record Created

ID Number: 1032-0065

BASICS DATA

ID Numbe	er: 1032-	0065	Year Built:	1912 D	ata Source:	Permit
Number	Extended	Street		Qua	ad Type of Add	dress
318		14th Street		NE	Current	
Name(s)				Type of Nam	е	
Rowhous	se, 318 14th	Street, N.E.		Common		
TaxCode	1 TaxCode2	2 TaxCode3	Туре	Explain		
1032/006	5		Square/Lot	Current		

STATUS/PURPOSE/USE DATA

Residential (Sir	ngle-Family)	1912	Permit			Historic/Current
Function/Use		Start	Source	Stop	Source	Explain
Purpose:	Rowhouse		Co	ondition:	Good	
Desig. Status:	Historic		Qu	ality:		
Resource Type:	Building		Sta	atus Currer	nt: Extant	

CONSTRUCTION DATA

Construction Event	Start	Source	Stop	Source	Cost Source
Orig Construction	1912	Permit			1100 Permit
Construction Event	Asso	ciation		Associated	Name
Orig Construction	Archi	tect		Landvoigh	t, A.E.
Orig Construction	Build	er		Haislip, J.	R.
Orig Construction	Owne	er		Saul, Teres	sa M.
Construction Notes:					
One of twenty-two similar	dwellings con	structed from	the same pe	ermit (#5628).	

PEOPLE/EVENTS DATA

Racial Segregation Status:

SETTING/SHAPE/SIZE DATA

Surroundings: Streetscape:	Urban Intact		Cross Reference No	otes:
Relate to Othr Bldgs:				
Relate to Street:	Raised Front Yard/Setback	τ.		
Massing:	Row Building/Front Porch			
Footprint:	Rectangular			
Number Stories:	2			
Bays Wide:	2		1	
Height:		Outbuild	ding Type	Contributing Status
Width:	12			
Depth/Length:	32			
SqFt:				
Volume:				
Lot Width				
Lot Depth/Length:		Outbuild	ding Notes:	
Lot SqFt:				
Acreage:				
Has Driveway:				

Architectural Style(s)

Classical Revival

Exterior & Architectural Notes:

October 2010: Constructed in 1912 by J.R. Haislip, this two-story, two-bay Classical Revival-style single-family rowhouse is one of twenty-two similar dwellings constructed from the same permit (#5628). Set on a solid concrete foundation, this brick dwelling is faced with five-course, American-bond brick. A sloping roof caps the building and is accented by a molded metal cornice. The façade (east elevation) is fenestrated with a replacement, single-leaf, paneled wood door with lights (surmounted by a single-light transom) and 1/1, double-hung, vinyl-sash windows. A concrete lintel tops each opening on the façade. A one-story, full-width porch spans the façade and is set on a solid foundation. The flat roof, featuring overhanging eaves, is supported by brick posts. A solid brick balustrade finishes the porch.

A two-story, full-width addition, constructed ca. 1980, extends from the rear (west) elevation of the dwelling. The side elevations of the addition are faced with brick and the rear elevation is clad with German vinyl siding. A sloping roof caps the addition. Visible fenestration consists of a single-leaf door and paired 1/1, double-hung, vinyl-sash windows.

Site Notes:

October 2010: This two-story, single-family rowhouse is located on the west side of 14th Street, N.E. and is set back approximately twenty feet from the concrete sidewalk. The raised, grassy front yard is bounded by a brick retaining wall. A concrete walkway provides access to the property from the public sidewalk. A wood fence surrounds the backyard.

NOTABLE FEATURES DATA

Component	
-	

Feature

EXTERIOR MATERIALS DATA

Roof Component	Material	Color	Treatment	Source
Wall Component	Material	Color	Treatment	Source
Structure Component	Material	Feature		Source
	Material	1 catalo		Course

Materials Notes:

WINDOW/DOOR/INTERIOR DATA

Window Location	Aperture Shape	Туре	Lights	Material
Developer	An active Objects	Tan	Develo	Maria
Door Location	Aperture Shape	Туре	Pamels	Material

Notable Interior Plan(s)

Notable Interior Feature(s)

Interior Notes:

PLAN/SURVEY/DESIGNATION DATA

Neighborhood: Subdivision:	Capitol Hill	Historic District(s)
Ward/ANC:		
Zoning:		Designation Event(s)
Contributing:		

Capitol Hill - Phase 1D

Level(s) of Investigation

Permit Research **Reconnaissance Survey**

PHOTOS - DIGITIZED

Ca	otion:

Path: File:	C:\Users\CHRS\Documents\CHRS Databases\Capitol Hill Phase 1D - 11 to 15th St\Database\Pictures\Square 1032 - Re-Sized\ 318 14th Street NE facade looking NW.JPG
Date::	

Fr:

Code:: R:

Caption:



Path:	C:\Users\CHRS\Docume Databases\Capitol Hill F St\Database\Pictures\So	hase 1D -	11 to 15th
File:	318_14th_Street_NE_fac	cade_look	ing_SW.JPG
Date::	Photog:		
Code::		R:	Fr:

C:\Users\CHRS\Documents\CHRS

Photog:

Databases\Capitol Hill Phase 1D - 11 to 15th

R:

Fr:


318_14th_Street_NE_rear_looking_E.JPG

Caption:

Path:

File: Date::

Code::



PHOTOS - B/W (OR NON-DIGITIZE	D				
Photo Code	Roll Fra	me(s)	Date	Photographer	Caption	
MISCELLANEOU	JS NOTES DATA					
Notes:						
PERMIT DATA						
Permit Issue Date	Numbe	er Type		Remarks		
05/29/1912	562	8 Build				-
Permit Notes:						
						 1

BIBLIOGRAPHIC DATA

Short Citation	١	Туре	Date	Remarks	
Bibliographic	Notes:				
SIGNIFICA	NCE DATA				
a					
Study Unit					

Date	Individual	Action
11/5/2010	Dayton (MSD), Maria	Record Updated
11/5/2010	Dayton (MSD), Maria	Record Created

ID Number: 1032-0064

BASICS DATA

ID Numbe	r: 1032-	0064	Year Built:	1912	Data	Source:	Permit
Number	Extended	Street			Quad T	ype of Add	dress
320		14th Street			NE C	urrent	
Name(s)				Type of	f Name		
Rowhous	e, 320 14th	Street, N.E.		Comm	on		
TaxCode1	TaxCode2	2 TaxCode3	Туре	Explai	n		
1032/0064	ŀ		Square/Lot	Curre	nt		

STATUS/PURPOSE/USE DATA

Resource Type:	Building		Sta	atus Currer	nt: Extant	
Desig. Status:	Historic		Qu	ality:		
Purpose:	Rowhouse		Co	ndition:	Good	
Function/Use		Start	Source	Stop	Source	Explain
Residential (Sir	ngle-Family)	1912	Permit			Historic/Current

CONSTRUCTION DATA

Construction Event	Start	Source	Stop	Source	Cost Source
Rear Addition	ca, 1970	Site Visit/Map			
Orig Construction	1912	Permit			1100 Permit
Construction Event	Associa	ation		Associated	Name
Orig Construction	Archite	ect		Landvoight	, A.E.
Orig Construction	Builde	r		Haislip, J. F	۲.
Orig Construction	Owner			Saul, Teres	a M.
Construction Notes:					
One of twenty-two rowho	uses constructed	I from the san	ne permit (#5628).	

PEOPLE/EVENTS DATA

Racial Segregation Status:

SETTING/SHAPE/SIZE DATA

Surroundings:	Urban	Cross Reference Notes:	
Streetscape:	Intact		
Relate to Othr Bldgs:	Row (1 of 22)		
Relate to Street:	Raised Front Yard/Setback		
Massing:	Row Building/Front Porch		
Footprint:	Rectangular		
Number Stories:	2		
Bays Wide:	2		
Height:		Outbuilding Type	Contributing Status
Width:	12		
Depth/Length:	32		
SqFt:			
Volume:			
Lot Width			
Lot Depth/Length:		Outbuilding Notes:	
Lot SqFt:			
Acreage:			
Has Driveway:]		

Architectural Style(s)

Classical Revival

Exterior & Architectural Notes:

October 2010: Constructed in 1912 by J.R. Haislip, this two-story, two-bay Classical Revival-style single-family rowhouse is one of twenty-two similar dwellings constructed from the same permit (#5628). Set on a solid concrete foundation, this brick dwelling is faced with five-course, American-bond brick. A sloping roof caps the building and is accented by a molded metal cornice. The façade (east elevation) is fenestrated with a replacement, single-leaf, flush wood door, a single-light wood casement window, and 1/1, double-hung, vinyl-sash windows. A concrete lintel tops each opening on the façade. A one-story, full-width porch spans the façade and is set on a solid foundation. The flat roof, featuring overhanging eaves, is supported by chamfered, square wood posts. The rear (west) elevation is pierced by a single-leaf door and 1/1, double-hung, vinyl-sash window. Most openings are topped by a two-course, rowlock brick segmental arch.

A one-story addition, constructed ca. 1970, extends from the rear elevation of the dwelling. A sloping roof caps this addition.

Site Notes:

October 2010: This two-story, single-family rowhouse is located on the west side of 14th Street, N.E. and is set back approximately twenty feet from the concrete sidewalk. The raised front yard is marked by mature shrubs and is bounded by a retaining wall. A concrete walkway provides access to the property from the public sidewalk. A wood fence surrounds the backyard.

NOTABLE FEATURES DATA

Component	Feature
·	

EXTERIOR MATERIALS DATA Roof Component Material Color Treatment Source Wall Component Material Color Treatment Source Structure Component Material Feature Source Materials Notes:

WINDOW/DOOR	R/INTERIOR DATA				
Window Location	Aperture Shape	Туре	Lights	Material	
Door Location	Aperture Shape	Туре	Pamels	Material	
Notable Interior Pla	an(s)		Notable Interior Feature(s)		
Interior Notes:					
PLAN/SURVEY/	DESIGNATION DATA				
Neighborhood:	Capitol Hill		Historic District(s)		

Designation Event(s)

Level(s) of Investigation

Permit Research Reconnaissance Survey

PHOTOS - DIGITIZED

Capitol Hill - Phase 1D

Caption:

Subdivision: Ward/ANC: Zoning:

Contributing:

Survey(s)

E		
	1 Carlos	E.S.

Path: C:\Users\CHRS\Documents\CHRS Databases\Capitol Hill Phase 1D - 11 to 15th St\Database\Pictures\Square 1032 - Re-Sized\ File: 320_14th_Street_NE_facade_looking_NW.JPG

Fr:

Date:: Photog: Code:: R:

Caption:


Path:	C:\Users\CHRS\Docume Databases\Capitol Hill P St\Database\Pictures\Sc	hase 1D -	11 to 15th
File:	320_14th_Street_NE_fac	ade_look	ing_W.JPG
Date::	Photog:		
Code::		R:	Fr:



Path:

File:

Date::



Code::		R:

C:\Users\CHRS\Documents\CHRS

Photog:

Databases\Capitol Hill Phase 1D - 11 to 15th

Fr:

320_14th_Street_NE_rear_looking_E.JPG

PHOTOS - B/W OR NON-DIGITIZED Photo Code Roll Frame(s) Date Photographer Caption **MISCELLANEOUS NOTES DATA** Notes: **PERMIT DATA** Permit Issue Date Number Type Remarks 05/29/1912 5628 Build Permit Notes: **BIBLIOGRAPHIC DATA** Short Citation Туре Date Remarks **Bibliographic Notes:** SIGNIFICANCE DATA Study Unit Criteria Code

Date	Individual	Action
11/5/2010	Dayton (MSD), Maria	Record Updated
11/5/2010	Dayton (MSD), Maria	Record Created

ID Number: 1032-0063

BASICS DATA

ID Numbe	er: 1032	2-0063	Year Built:	1912	Da	ta Source:	Permit
Number	Extended	Street			Qua	d Type of Ad	dress
322		14th Street			NE	Current	
Name(s)				Type of	Name	9	
Rowhous	se, 322 14th	n Street, N.E.		Commo	on		
TaxCode1	1 TaxCode	2 TaxCode3	Туре	Explair	ı		
1032/006	3		Square/Lot	Currer	nt		
STATUS	/PURPOS	E/USE DATA	4				
Resource	Type: Bui	ilding		Stat	us Cu	rrent: Extant	:
Desig Sta	atus [.] His	toric		Oua	lity.		

Desig. Status:	Historic		Qu	ality:		
Purpose:	Rowhouse		Co	ndition:	Good	
Function/Use		Start	Source	Stop	Source	Explain
Residential (Si	ngle-Family)	1912	Permit			Historic/Current

CONSTRUCTION DATA

	Start	Source	Stop	Source	Cost Source
Rear Addition	ca. 1960	Site Visit/Map			
Orig Construction	1912	Permit			1100 Permit
Construction Event	Associa	ation		Associated	Name
Orig Construction	Archite	ect		Landvoight	t, A.E.
Orig Construction	Builder			Haislip, J. F	र.
Orig Construction	Owner			Saul, Teres	а М.
Construction Notes:					

PEOPLE/EVENTS DATA

Racial Segregation Status:

SETTING/SHAPE/SIZE DATA

Surroundings:	Urban	Cross Reference	e Notes:
Streetscape:	Intact		
Relate to Othr Bldgs	S: Row (1 of 22)		
Relate to Street:	Raised Front Yard/Setback		
Massing:	Row Building/Front Porch		
Footprint:	Rectangular		
Number Stories:	2		
Bays Wide:	2		
Height:		Outbuilding Type	Contributing Status
Width:	12		
Depth/Length:	32		
SqFt:			
Volume:			
Lot Width			
Lot Depth/Length:		Outbuilding Notes:	
Lot SqFt:			
Acreage:			
Has Driveway:			

Architectural Style(s)

Classical Revival

Exterior & Architectural Notes:

October 2010: Constructed in 1912 by J.R. Haislip, this two-story, two-bay Classical Revival-style single-family rowhouse is one of twenty-two similar dwellings constructed from the same permit (#5628). Set on a solid concrete foundation, this brick dwelling is faced with five-course, American-bond brick. A sloping roof caps the building and is accented by a molded metal cornice. An interior-rear brick chimney rises from the west elevation and has a plain cap. The façade (east elevation) is fenestrated with a replacement, single-leaf, paneled wood door (surmounted by a single-light transom) and 1/1, double-hung, vinyl-sash windows. A concrete lintel tops each opening on the façade. A one-story, full-width porch spans the façade and is set on a solid foundation. The flat roof, featuring overhanging eaves, is supported by brick posts. Corbeled brick balusters encircle the porch. The rear (west) elevation is pierced by 1/1, double-hung, vinyl-sash windows. Each opening is topped by a two-course, rowlock brick segmental arch.

A one-story, full-width addition is located on the rear elevation of the dwelling and was constructed ca. 1960. Constructed of brick, this addition is capped by a sloping roof. Visible fenestration consists of a single-leaf, paneled wood door.

Site Notes:

October 2010: This two-story, single-family rowhouse is located on the west side of 14th Street, N.E. and is set back approximately twenty feet from the concrete sidewalk. The raised, grassy front yard is marked by mature shrubs and is bounded by a brick retaining wall. A brick walkway provides access to the property from the public sidewalk. A wood fence surrounds the backyard.

NOTABLE FEATURES DATA

Cam		+
Com	DOL	ieni

Feature

EXTERIOR MATERIALS DATA

Roof Component	Material	Color	Treatment	Source	
Wall Component	Material	Color	Treatment	Source	
Structure Component	Material	Feature		Source	
Materials Notes:					

WINDOW/DOOR	INTERIOR DATA				
Window Location	Aperture Shape	Туре	Lights	Material	
Door Location	Aperture Shape	Туре	Pamels	Material	
Notable Interior Pla	n(s)		Notable Interior Feature(s)		
Interior Notes:					
PLAN/SURVEY/	DESIGNATION DATA				
Naighborhood	Conital Hill		Historia District(a)		

Neighborhood:	Capitol Hill	Historic District(s)	
Subdivision:			
Ward/ANC:			
Zoning:		Designation Event(s)	
Contributing:			
Survey(s)		Level(s) of Investigation	
Capitol Hill - Ph	ase 1D	Permit Research	
		Reconnaissance Survey	

PHOTOS - DIGITIZED

Caption:

Path: File:	C:\Users\CHRS\Docume Databases\Capitol Hill F St\Database\Pictures\Se 322_14th_Street_NE_fa	Phase 1D quare 1032	- 11 to 15th 2 - Re-Sized\	
Date::	Photog:			
Code::		R:	Fr:	STATES AND A DESCRIPTION OF THE OWNER OWNER OF THE OWNER O

Ne -

 Path:
 C:\Users\CHRS\Documents\CHRS Databases\Capitol Hill Phase 1D - 11 to 15th St\Database\Pictures\Square 1032 - Re-Sized\

 File:
 322_14th_Street_NE_facade_looking_SW.JPG

 Date::
 Photog:

Code:: R: Fr:





Path:	C:\Users\CHRS\Documents\CHRS Databases\Capitol Hill Phase 1D - 11 to 15th St\Database\Pictures\Square 1032 - Re-Sized\
File:	322_14th_Street_NE_rear_looking_E.JPG
Date::	Photog:
Code::	R: Fr:

PHOTOS - B/W OR NON-DIGITIZED

Photo Code	Roll	Frame(s)	Date	Photograp	oher	Caption		
MISCELLA	NEOUS NOTE	S DATA						
Notes:							_	
PERMIT DA	TA							
Permit Issue	Date	Number Type		Remarks				
05/29/1912		5628 Build						
Permit Notes:								
BIBLIOGRA	APHIC DATA							
Short Citation	I		Туре	Date	Remarks			
Bibliographic	Notes:							
SIGNIFICA	NCE DATA							
Study Unit								
Code	Criteria					_		

Date	Individual	Action
11/5/2010	Dayton (MSD), Maria	Record Updated
11/5/2010	Dayton (MSD), Maria	Record Created

ID Number: 1032-0062

BASICS DATA

ID Numbe	er: 1032-	0062	Year Built:	1912	Da	ta Source:	Permit	
Number	Extended	Street	Quad Type of Address					
324		14th Street			NE	Current		
Name(s)				Type of	Name)		
Rowhous	se, 324 14th	Street, N.E.		Comm	on			
TaxCode	1 TaxCode2	2 TaxCode3	Туре	Explai	n			
1032/006	2		Square/Lot	Curre	nt			

STATUS/PURPOSE/USE DATA

Residential (Sin	gle-Family)	1912	Permit	Otop	Course	Historic/Current
Function/Use		Start	Source	Stop	Source	Explain
Purpose:	Rowhouse		Co	ndition:	Good	
Desig. Status:	Historic		Qu	ality:		
Resource Type:	Building		Sta	atus Currer	nt: Extant	

CONSTRUCTION DATA

Construction Event	Start	Source	Stop	Source	Cost Source
Orig Construction	1912	Permit			1100 Permit
Construction Event	Asso	ciation		Associated	Name
Orig Construction	Archi	tect		Landvoigh	t, A.E.
Orig Construction	Builder			Haislip, J. R.	
Orig Construction	Owne	er		Saul, Teres	sa M.
Construction Notes:					
One of twenty-two similar	dwellings con	structed from	the same pe	ermit (#5628).	

PEOPLE/EVENTS DATA

Racial Segregation Status:

SETTING/SHAPE/SIZE DATA

Surroundings:	Urban	Cross	Reference Notes:	
Streetscape:	Intact			
Relate to Othr Bldgs:	Row (1 of 22)			
Relate to Street:	Raised Front Yard/Setback	I IIII		
Massing:	Row Building/Flat Front			
Footprint:	Rectangular			
Number Stories:	2			
Bays Wide:	2			
Height:		Outbuilding Typ	be	Contributing Status
Width:	12			
Depth/Length:	32			
SqFt:				
Volume:				
Lot Width				
Lot Depth/Length:		Outbuilding No	tes:	
Lot SqFt:				
Acreage:				
Has Driveway:]			

Architectural Style(s)

Classical Revival

Exterior & Architectural Notes:

October 2010: Constructed in 1912 by J.R. Haislip, this two-story, two-bay Classical Revival-style single-family rowhouse is one of twenty-two similar dwellings constructed from the same permit (#5628). Set on a solid concrete foundation, this brick dwelling is faced with five-course, American-bond brick. A sloping roof caps the building and is accented by a molded metal cornice. An interior-rear parged chimney rises from the west elevation and has a plain cap. The façade (east elevation) is fenestrated with a single-leaf, paneled wood door (surmounted by a single-light transom) and 1/1, double-hung, vinyl-sash windows. A concrete lintel tops each opening on the façade. The original one-story, full-width porch has been removed. The rear (west) elevation is pierced by a single-leaf, paneled metal door with lights, a 1/1, double-hung, wood-sash window, and 6/9, double-hung, wood-sash windows. A two-course, rowlock brick segmental arch tops all window openings.

Site Notes:

October 2010: This two-story, single-family rowhouse is located on the west side of 14th Street, N.E. and is set back approximately twenty feet from the concrete sidewalk. The raised, grassy front yard is marked by mature shrubs and is bounded by a retaining wall. A brick walkway provides access to the property from the public sidewalk. A wood fence partially surrounds the backyard of the property.

NOTABLE FEATURES DATA

Comp	onent
------	-------

Feature

EXTERIOR MATERIALS DATA

Roof Component	Material	Color	Treatment	Source
Wall Component	Material	Color	Treatment	Source
Structure Component	Material	Feature		Source

Materials Notes:

WINDOW/DOOR/INTERIOR DATA

Window Location	Aperture Shape	Туре	Lights	Material	
Door Location	Aperture Shape	Туре	Pamels	Material	

Notable Interior Plan(s)

Notable Interior Feature(s)

Interior Notes:

PLAN/SURVEY/DESIGNATION DATA

Neighborhood: Subdivision: Ward/ANC:	Capitol Hill	Historic District(s)
Zoning:		Designation Event(s)
Contributing:		
Survey(s)		Level(s) of Investigation

PHOTOS - DIGITIZED

Caption:



Path:	C:\Users\CHRS\Documents\CHRS Databases\Capitol Hill Phase 1D - 11 to 15th St\Database\Pictures\Square 1032 - Re-Sized\
File:	324_14th_Street_NE_facade_looking_NW.JPG
Date::	Photog:

Code:: R: Fr:

Caption:



Path:	C:\Users\CHRS\Documents\CHRS
	Databases\Capitol Hill Phase 1D - 11 to 15th
	St\Database\Pictures\Square 1032 - Re-Sized\
File:	324_14th_Street_NE_facade_looking_SW.JPG

Date:: Photog: Code:: R: Fr:

Caption:



Path: C:\Users\CHRS\Documents\CHRS Databases\Capitol Hill Phase 1D - 11 to 15th St\Database\Pictures\Square 1032 - Re-Sized\ File: 324_14th_Street_NE_rear_looking_E.JPG Date:: Photog: Code:: R: Fr:

PHOTOS - B/W OR NON-DIGITIZED

Photo Code	Roll	Frame(s)	Date	Photographer	Caption

MISCELLANEOUS NOTES DATA

Notes:			
PERMIT DATA			
Permit Issue Date	Number Type	Remarks	
05/29/1912	5628 Build		
Permit Notes:			

BIBLIOGRAPHIC DATA

Short Citation	Туре	Date	Remarks	
Bibliographic Notes:				
SIGNIFICANCE DATA				
Study Unit				

Date	Individual	Action
11/5/2010	Dayton (MSD), Maria	Record Updated
11/5/2010	Dayton (MSD), Maria	Record Created

ID Number: 1032-0061

BASICS DATA

Number Extended Street Quad Type of Address
326 14th Street NE Current
Name(s) Type of Name
Rowhouse, 326 14th Street, N.E. Common
TaxCode1 TaxCode2 TaxCode3 Type Explain
1032/0061 Square/Lot Current
STATUS/PURPOSE/USE DATA
Resource Type: Building Status Current: Extant
Desig. Status: Historic Quality:
Purpose: Rowhouse Condition: Good

Function/Use	Start	Source	Stop	Source	Explain
Residential (Single-Family)	1912	Permit			Historic/Current

CONSTRUCTION DATA

Construction Event	Start	Source	Stop	Source	Cost Source
Rear Addition	ca. 1990	Site Visit/Map			
Orig Construction	1912	Permit			1100 Permit
Construction Event	Association		Associated	Name	
Orig Construction	Architect			Landvoight	t, A.E.
Orig Construction	Builde	r		Haislip, J. I	R.
Orig Construction	Owner			Saul, Teres	a M.
Construction Notes:					
0			he same pe		

PEOPLE/EVENTS DATA

Racial Segregation Status:

SETTING/SHAPE/SIZE DATA

Surroundings:	Urban	Cross R	eference Notes:	
Streetscape:	Intact			
Relate to Othr Bldgs	🗄 Row (1 of 22)			
Relate to Street:	Raised Front Yard/Setback	Σ		
Massing:	Row Building/Flat Front			
Footprint:	Rectangular			
Number Stories:	2			
Bays Wide:	2			
Height:		Outbuilding Type		Contributing Status
Width:	12			
Depth/Length:	32			
SqFt:				
Volume:				
Lot Width				
Lot Depth/Length:		Outbuilding Note	s:	
Lot SqFt:				
Acreage:				
Has Driveway:				

Architectural Style(s)

Classical Revival

Exterior & Architectural Notes:

October 2010: Constructed in 1912 by J.R. Haislip, this two-story, two-bay Classical Revival-style single-family rowhouse is one of twenty-two similar dwellings constructed from the same permit (#5628). Set on a solid concrete foundation, this brick dwelling is faced with five-course, American-bond brick. A sloping roof caps the building and is accented by a molded metal cornice. The façade (east elevation) is fenestrated with a single-leaf, paneled wood door (surmounted by a single-light transom) and 1/1, double-hung, vinyl-sash windows with false 6/6 and 6/9 vinyl muntins. A concrete lintel tops each second story opening on the façade. The original one-story, full-width porch has been removed. The rear (west) elevation is pierced by 1/1, double-hung, vinyl-sash windows with false 6/6 vinyl muntins. Each opening is topped by a two-course, rowlock brick segmental arch.

A one-story, full-width addition is located on the rear elevation of the dwelling and was constructed ca. 1990. Capped by a sloping roof of asphalt shingles, this wood-frame addition is clad with Hardieplank siding. Fenestration was not visible from the public right-of-way.

Site Notes:

October 2010: This two-story, single-family rowhouse is located on the west side of 14th Street, N.E. and is set back approximately twenty feet from the concrete sidewalk. The raised, grassy front yard is marked by mature shrubs and is bounded by a retaining wall. A brick walkway provides access to the property from the public sidewalk. A wood fence surrounds the backyard.

NOTABLE FEATURES DATA

Component	Featur	e			
EXTERIOR MATERIA	LS DATA				
Roof Component	Material	Color	Treatment	Source	
Wall Component	Material	Color	Treatment	Source	
Structure Component	Material	Feature		Source	
Materials Notes:					

WINDOW/DOOR	/INTERIOR DATA				
Window Location	Aperture Shape	Туре	Lights	Material	
Door Location	Aperture Shape	Туре	Pamels	Material	
Notable Interior Pla	n(s)		Notable Interior Feature(s)		
Interior Notes:					
PLAN/SURVEY/	DESIGNATION DATA				
Neighborhood:	Capitol Hill		Historic District(s)		

Designation Event(s)

Level(s) of Investigation

Permit Research Reconnaissance Survey

PHOTOS - DIGITIZED

Capitol Hill - Phase 1D

Caption:

Subdivision: Ward/ANC: Zoning:

Contributing:

Survey(s)

No.	
	IIII
•	
324	
in a start	Allina

Path: C:\Users\CHRS\Documents\CHRS Databases\Capitol Hill Phase 1D - 11 to 15th St\Database\Pictures\Square 1032 - Re-Sized\ File: 326_14th_Street_NE_facade_looking_NW.JPG

Fr:

Date:: Photog: Code:: R:

Caption:

Path:	C:\Users\CHRS\Documents\CHRS Databases\Capitol Hill Phase 1D - 11 to 15th St\Database\Pictures\Square 1032 - Re-Sized\
File:	326_14th_Street_NE_facade_looking_W.JPG
Date::	Photog:
Code::	R: Fr:





Path:	C:\Users\CHRS\Docume Databases\Capitol Hill P St\Database\Pictures\Sc	hase 1D -	11 to 15th	
File:	326_14th_Street_NE_rea	ar_looking	_E.JPG	
Date::	Photog:			
Code::		R:	Fr:	

PHOTOS - B/W OR NON-DIGITIZED

Photo Code	Roll	Frame(s)	Date	Photogra	pher	Caption	
MISCELLANEO	US NUTE:	DATA					
Notes:							
PERMIT DATA							
Permit Issue Date		Number Type		Remarks			
05/29/1912		5628 Build	l				
Permit Notes:							 7
BIBLIOGRAPHI	C DATA						
Short Citation			Туре	Date	Remarks		_
Bibliographic Notes	8:						
SIGNIFICANCE	DATA						
Study Unit							
Code Cri	teria					_	

Date	Individual	Action
11/5/2010	Dayton (MSD), Maria	Record Updated
11/5/2010	Dayton (MSD), Maria	Record Created

ID Number: 1032-0060

BASICS DATA

ID Numbe	er: 1032-	0060	Year Built:	1912 D	ata Source:	Permit
Number	Extended	Street		Qu	ad Type of Ad	dress
328		14th Street		NE	Current	
Name(s)				Type of Nam	е	
Rowhous	e, 328 14th	Street, N.E.		Common		
TaxCode1	TaxCode2	2 TaxCode3	Туре	Explain		
1032/006)		Square/Lot	Current		

STATUS/PURPOSE/USE DATA

Residential (Sir	ngle-Family)	1912	Permit			Historic/Current
Function/Use		Start	Source	Stop	Source	Explain
Purpose:	Rowhouse		Co	ondition:	Good	
Desig. Status:	Historic		Qu	ality:		
Resource Type: Building			Status Current: Extant			

CONSTRUCTION DATA

Construction Event	Start	Source	Stop	Source	Cost Source
Orig Construction	1912	Permit			1100 Permit
Construction Event	Asso	ciation		Associated	Name
Orig Construction	Archi	tect		Landvoigh	t, A.E.
Orig Construction	Build	er		Haislip, J.	R.
Orig Construction	Owne	er		Saul, Teres	sa M.
Construction Notes:					
One of twenty-two similar	dwellings con	structed from	the same pe	ermit (#5628).	

PEOPLE/EVENTS DATA

Racial Segregation Status:

SETTING/SHAPE/SIZE DATA

Surroundings: Streetscape:	Urban	(Cross Reference N	otes:
Relate to Othr Bldgs	Intact			
Relate to Street:	Raised Front Yard/Setback	c .		
Massing:	Row Building/Front Porch			
Footprint:	Rectangular			
Number Stories:	2			
Bays Wide:	2	L		
Height:		Outbuildi	ing Type	Contributing Status
Width:	12			
Depth/Length: SqFt:	32			
Volume:				
Lot Width				
Lot Depth/Length:		Outbuildi	ing Notes:	
Lot SqFt:				
Acreage:				
Has Driveway:				

Architectural Style(s)

Classical Revival

Exterior & Architectural Notes:

October 2010: Constructed in 1912 by J.R. Haislip, this two-story, two-bay Classical Revival-style single-family rowhouse is one of twenty-two similar dwellings constructed from the same permit (#5628). Set on a solid concrete foundation, this brick dwelling is faced with five-course, American-bond brick. A sloping roof caps the building and is accented by a molded metal cornice. The façade (east elevation) is fenestrated with a replacement, single-leaf, paneled wood door with lights (surmounted by a single-light transom) and single and paired 1/1, double-hung, vinyl-sash windows. A concrete lintel tops each opening on the façade. A one-story, full-width porch spans the façade and is set on a solid foundation. The shed roof, covered with asphalt shingles and featuring overhanging eaves, is supported by metal filigree posts. Metal balusters complete the porch. The rear (west) elevation is clad with aluminum siding. Visible fenestration consists of sliding glass doors. A two-story deck extends from the rear elevation of the dwelling.

Site Notes:

October 2010: This two-story, single-family rowhouse is located on the west side of 14th Street, N.E. and is set back approximately twenty feet from the concrete sidewalk. The raised front yard is marked by mature shrubs and is bounded by a retaining wall. A brick walkway provides access to the property from the public right-of-way. A wood fence surrounds the backyard of the property.

NOTABLE FEATURES DATA

Feature

EXTERIOR MATERIALS DATA

	 Source	Treatment	Color	Material	Roof Component
Wall Component Material Color Treatment Source	 Source	Treatment	Color	Material	Wall Component
Structure Component Material Feature Source	Source		Feature	Material	Structure Component

Materials Notes:

WINDOW/DOOR/INTERIOR DATA

Window Location	Aperture Shape	Туре	Lights	Material	
		_			
Door Location	Aperture Shape	Туре	Pamels	Material	

Notable Interior Plan(s)

Notable Interior Feature(s)

Interior Notes:

PLAN/SURVEY/DESIGNATION DATA

Neighborhood: Subdivision: Ward/ANC:	Capitol Hill	Historic District(s)
Zoning: Contributing:		Designation Event(s)
Survey(s)		Level(s) of Investigation

PHOTOS - DIGITIZED

Caption:

Caption:



Path:	C:\Users\CHRS\Docume Databases\Capitol Hill P St\Database\Pictures\Sq	hase 1D -	11 to 15th
File:	328_14th_Street_NE_fac	ade_look	ing_NW.JPG
Date::	Photog:		
Code::		R:	Fr:



Path:	C:\Users\CHRS\Docume Databases\Capitol Hill F St\Database\Pictures\So	hase 1D -	11 to 15th
File:	328_14th_Street_NE_fa	cade_look	ing_W.JPG
Date::	Photog:		
Code::		R:	Fr:

Caption:



 Path:
 C:\Users\CHRS\Documents\CHRS Databases\Capitol Hill Phase 1D - 11 to 15th St\Database\Pictures\Square 1032 - Re-Sized\

 File:
 328_14th_Street_NE_rear_looking_E.JPG

 Date::
 Photog:

 Code::
 R:
 Fr:

PHOTOS - B/W OR NON-DIGITIZED

Photo Code	Roll	Frame(s)	Date	Photographer	Caption

MISCELLANEOUS NOTES DATA

Notes:			
PERMIT DATA			
Permit Issue Date	Number Type	Remarks	
05/29/1912	5628 Build		
Permit Notes:			

BIBLIOGRAPHIC DATA

Short Citation	Туре	Date	Remarks	
Bibliographic Notes:				
SIGNIFICANCE DATA				
Study Unit				

Date	Individual	Action
11/5/2010	Dayton (MSD), Maria	Record Updated
11/5/2010	Dayton (MSD), Maria	Record Created

ID Number: 1032-0059

BASICS DATA

ID Numbe	er: 1032-	0059	Year Built:	1912 Da	ta Source:	Permit
Number	Extended	Street		Qua	d Type of Add	Iress
330		14th Street		NE	Current	
Name(s)				Type of Name	9	
Rowhouse, 330 14th Street, N.E. Common						
TaxCode	1 TaxCode2	2 TaxCode3	Туре	Explain		
1032/005	9		Square/Lot	Current		

STATUS/PURPOSE/USE DATA

Resource Type:	Building		Sta	atus Currer	nt: Extant	
Desig. Status:	Historic		Qu	ality:		
Purpose:	Rowhouse		Co	ndition:	Good	
Function/Use		Start	Source	Stop	Source	Explain
Residential (Single Content	ngle-Family)	1912	Permit			Historic/Current

CONSTRUCTION DATA

Construction Event	Start	Source	Stop	Source	Cost Source
Orig Construction	1912	Permit			1100 Permit
Construction Event	Asso	ciation		Associated	Name
Orig Construction	Archi	tect		Landvoigh	it, A.E.
Orig Construction	Build	er		Haislip, J.	R.
Orig Construction	Owne	er		Saul, Teres	sa M.
Construction Notes:					
One of twenty-two similar	dwellings con	structed from	the same pe	ermit (#5628).	

PEOPLE/EVENTS DATA

Racial Segregation Status:

SETTING/SHAPE/SIZE DATA

Surroundings:	Urban	Cross Reference N	lotes:
Streetscape:	Intact		
Relate to Othr Bldgs	Row (1 of 22)		
Relate to Street:	Raised Front Yard/Setback	C I	
Massing:	Row Building/Front Porch		
Footprint:	Rectangular		
Number Stories:	2		
Bays Wide:	2		
Height:		Outbuilding Type	Contributing Status
Width:	12	Shed	
Depth/Length:	32		
SqFt:			
Volume:			
Lot Width			
Lot Depth/Length:		Outbuilding Notes:	
Lot SqFt:		October 2010: This one-s	tory, one-bay shed, constructed ca.
Acreage:		-	ne dwelling. The shed is clad with set on a solid foundation. A sloping
Has Driveway:]		prrugated metal, caps the shed. A

Architectural Style(s)

Classical Revival

Exterior & Architectural Notes:

October 2010: Constructed in 1912 by J.R. Haislip, this two-story, two-bay Classical Revival-style single-family rowhouse is one of twenty-two similar dwellings constructed from the same permit (#5628). Set on a solid concrete foundation, this brick dwelling is faced with five-course, American-bond brick. A sloping roof caps the building and is accented by a molded metal cornice. An interior-rear brick chimney rises from the west elevation and has a plain cap. The façade (east elevation) is fenestrated with a single-leaf, paneled wood door (surmounted by a single-light transom) and 1/1, double-hung, vinyl-sash windows. A concrete lintel tops each opening on the façade. A one-story, full-width porch spans the façade and is set on a pier foundation. The flat roof, featuring overhanging eaves, is supported by Tuscan wood columns. The rear (west) elevation is visibly pierced by 1/1, double-hung, vinyl-sash windows. Each opening is topped by a two-course, rowlock brick segmental arch.

Site Notes:

October 2010: This two-story, single-family rowhouse is located on the west side of 14th Street, N.E. and is set back approximately twenty feet from the concrete sidewalk. The raised, grassy front yard is landscaped with mature shrubs and trees and is bounded by a stone retaining wall. A concrete walkway provides access to the property from the sidewalk.

NOTABLE FEATURES DATA

Component

Feature

EXTERIOR MATERIALS DATA

Roof Component	Material	Color	Treatment	Source		
Wall Component	Material	Color	Treatment	Source		
Structure Component	Material	Feature		Source		
Materials Notes:						
WINDOW/DOOR/IN	ITERIOR DATA					
Window Location	Aperture Shape	Туре		Lights	Material	
Door Location	Aperture Shape	Туре		Pamels	Material	
Notable Interior Plan(s	5)		Notable Interi	or Feature(s)		
Interior Notes:						

PLAN/SURVEY/DESIGNATION DATA

Neighborhood: Subdivision:	Capitol Hill	Historic District(s)
Ward/ANC:		
Zoning:		Designation Event(s)
Contributina:		

contributing.

Survey(s)

Capitol Hill - Phase 1D

Level(s) of Investigation

Permit Research Reconnaissance Survey

PHOTOS - DIGITIZED

Caption:

Path:	C:\Users\CHRS\Docum Databases\Capitol Hill St\Database\Pictures\S	Phase 1D -	11 to 15th			
File:	330_14th_Street_NE_facade_looking_SW.JPG					
Date::	Photog:					
Code::		R:	Fr:			
Captior	1:					
Path:	C:\Users\CHRS\Docum	ents\CHRS				
	Databases\Capitol Hill St\Database\Pictures\S	Phase 1D - quare 1032	11 to 15th - Re-Sized\			
File:	330_14th_Street_NE_fa	cade_looki	ng_W.JPG			
Date:: Code::	Photog:	R:	Fr:			
Captior		13.	11.			
Path:	C:\Users\CHRS\Docum Databases\Capitol Hill St\Database\Pictures\S	Phase 1D -	11 to 15th			
File:	330_14th_Street_NE_re	-				
Date::	Photog:					
Code::		R:	Fr:			
Captior	n:					
Path:	C:\Users\CHRS\Docum Databases\Capitol Hill St\Database\Pictures\S	Phase 1D -				
File:	330_14th_Street_NE_sl	ned_looking	g_SE.JPG			
Date:: Code::	Photog:	R:	Fr:			
РНОТ	OS - B/W OR NON-DIG	ITIZED				
Photo (Frame(s)	Date	Photographer	Caption	

MISCELLANEOUS NOTES DATA

Notes:							
PERMIT DATA							
Permit Issue Date	Number	Туре		Remarks			
05/29/1912	5628	Build					
Permit Notes:							
BIBLIOGRAPHIC DATA							
Short Citation			Туре	Date	Remarks		
Bibliographic Notes:							
SIGNIFICANCE DATA							
Study Unit							
Code Criteria						-	

Date	Individual	Action
11/5/2010	Dayton (MSD), Maria	Record Updated
11/5/2010	Dayton (MSD), Maria	Record Created

ID Number: 1032-0058

BASICS DATA

ID Numbe	r: 1032-	0058	Year Built:	1912 Da	ata Source:	Permit
Number	Extended	Street		Qua	ad Type of Add	dress
332		14th Street		NE	Current	
Name(s)				Type of Nam	е	
Rowhous	e, 332 14th	Street, N.E.		Common		
TaxCode1	TaxCode2	TaxCode3	Туре	Explain		
1032/0058	}		Square/Lot	Current		

STATUS/PURPOSE/USE DATA

Resource Type:	Building		Sta	atus Currer	nt: Extant	
Desig. Status:	Historic		Qu	ality:		
Purpose:	Rowhouse		Co	ndition:	Good	
Function/Use		Start	Source	Stop	Source	Explain
Residential (Sin	ngle-Family)	1912	Permit			Historic/Current

CONSTRUCTION DATA

Construction Event	Start	Source	Stop	Source	Cost Source	
Orig Construction	1912	Permit			1100 Permit	
Construction Event	Asso	ciation		Associated	Name	
Orig Construction	Archi	tect		Landvoigh	t, A.E.	
Orig Construction	Build	er		Haislip, J.	R.	
Orig Construction	Owne	er		Saul, Teres	sa M.	
Construction Notes:						
One of twenty-two similar	dwellings con	structed from	the same pe	ermit (#5628).		-

PEOPLE/EVENTS DATA

Racial Segregation Status:

SETTING/SHAPE/SIZE DATA

Surroundings:	Urban	Cross Reference N	otes:
Streetscape:	Intact		
Relate to Othr Bldgs:	Row (1 of 22)		
Relate to Street:	Raised Front Yard/Setback		
Massing:	Row Building/Front Porch		
Footprint:	Rectangular		
Number Stories:	2		
Bays Wide:	2	L	
Height:		Outbuilding Type	Contributing Status
Width:	12	Shed	
Depth/Length:	32		
SqFt:			
Volume:			
Lot Width			
Lot Depth/Length:		Outbuilding Notes:	
Lot SqFt:		-	/ prefabricated shed, constructed ca.
Acreage:			e dwelling. The wood-frame shed is
Has Driveway:		asphalt shingles. Overhar	t is capped by a gabled roof of

STYLE/EXTERIOR DATA

Architectural Style(s)

Classical Revival

Exterior & Architectural Notes:

October 2010: Constructed in 1912 by J.R. Haislip, this two-story, two-bay Classical Revival-style single-family rowhouse is one of twenty-two similar dwellings constructed from the same permit (#5628). Set on a solid concrete foundation, this brick dwelling is faced with five-course, American-bond brick. A sloping roof caps the building and is accented by a molded metal cornice. An interior-rear brick chimney rises from the west elevation and has a plain cap. The façade (east elevation) is fenestrated with a single-leaf, paneled wood door with lights (surmounted by a single-light transom) and 1/1, double-hung, vinyl-sash windows. A concrete lintel tops each opening on the façade. A one-story, full-width porch spans the façade and is set on a solid foundation. The flat roof, featuring overhanging eaves, is supported by Tuscan wood columns. The rear (west) elevation is pierced by 1/1, double-hung, vinyl-sash windows. Each opening is topped by a two-course, rowlock brick segmental arch.

Site Notes:

October 2010: This two-story, single-family rowhouse is located on the west side of 14th Street, N.E. and is set back approximately twenty feet from the concrete sidewalk. The raised, grassy front yard is marked by mature shrubs and foundation plantings and is bounded by a retaining wall. A brick walkway provides access to the property from the public sidewalk. A wood fence surrounds the backyard.

NOTABLE FEATURES DATA

Component

Feature

EXTERIOR MATERIALS DATA

Roof Component	Material	Color	Treatment	Source	
Wall Component	Material	Color	Treatment	Source	
Structure Component	Material	Feature		Source	

Materials Notes:

WINDOW/DOOR/INTERIOR DATA

Window Location	Aperture Shape	Туре	Lights	Material	
Door Location	Aperture Shape	Туре	Pamels	Material	

Notable Interior Plan(s)

Notable Interior Feature(s)

Interior Notes:

PLAN/SURVEY/DESIGNATION DATA

Neighborhood: Subdivision:	Capitol Hill	Historic District(s)
Ward/ANC:		
Zoning:		Designation Event(s)
Contributing:		

Capitol Hill - Phase 1D

Level(s) of Investigation

Permit Research Reconnaissance Survey

PHOTOS - DIGITIZED

Caption:

Path:	C:\Users\CH Databases\C St\Database\	apitol Hill	Phase 1D -				
File:	332_14th_St	reet_NE_f	acade_looki	ng_NW.JPG			
Date::		Photog:					
Code::			R:	Fr:			
Caption	:						
Path: File:	C:\Users\CH Databases\C St\Database\ 332_14th_St	apitol Hill Pictures\	Phase 1D - Square 1032	- Re-Sized\			
Date::		Photog:					
Code::		i notogi	R:	Fr:			
Path: File:	C:\Users\CH Databases\C St\Database\ 332_14th_St	apitol Hill Pictures\	Phase 1D - Square 1032	- Re-Sized\			
Date::		Photog:	<u>-</u>				
Code::			R:	Fr:			
РНОТС	DS - B/W OR	NON-DIC	GITIZED				
Photo C	ode	Roll	Frame(s)	Date	Photographer	Caption	
MISCE Notes:	LLANEOUS	NOTES [DATA]
PERMI	T DATA						
	ssue Date		Number Typ		Remarks		
05/29/19	912		5628 Buil	d			

Permit Note	es:				
BIBLIOG	RAPHIC DATA				
Short Citati	on	Туре	Date	Remarks	
Bibliograph	ic Notes:				
SIGNIFIC	ANCE DATA				
Study Unit					
Code	Criteria				

Date	Individual	Action
11/5/2010	Dayton (MSD), Maria	Record Updated
11/5/2010	Dayton (MSD), Maria	Record Created

ID Number: 1032-0057

BASICS DATA

ID Numbe	er: 1032-	0057	Year Built:	1912 Da	ta Source:	Permit
Number	Extended	Street		Qua	d Type of Add	Iress
334		14th Street		NE	Current	
Name(s)				Type of Name	9	
Rowhous	se, 334 14th	Street, N.E.		Common		
TaxCode	1 TaxCode2	2 TaxCode3	Туре	Explain		
1032/005	7		Square/Lot	Current		

STATUS/PURPOSE/USE DATA

Residential (Sin	gle-Family)	1912	Permit	Otop	Course	Historic/Current		
Function/Use		Start	Source	Stop	Source	Explain		
Purpose:	Rowhouse		Co	ndition:	Good			
Desig. Status:	Historic		Quality:					
Resource Type:	Building		Status Current: Extant					

CONSTRUCTION DATA

Construction Event	Start	Source	Stop	Source	Cost Source	
Orig Construction	1912	Permit			1100 Permit	
Construction Event	Association		Associated Name			
Orig Construction	Architect		Landvoight, A.E.			
Orig Construction	Build	er	Haislip, J. R.			
Orig Construction	Owne	er		Saul, Teres	sa M.	
Construction Notes:						
One of twenty-two similar	dwellings con	structed from	the same pe	ermit (#5628).		

PEOPLE/EVENTS DATA

Racial Segregation Status:

SETTING/SHAPE/SIZE DATA

Surroundings:	Urban	Ci	oss Reference N	otes:
Streetscape:	Intact			
Relate to Othr Bldgs:	Row (1 of 22)			
Relate to Street:	Raised Front Yard/Setback	C I		
Massing:	Row Building/Front Porch			
Footprint:	Rectangular			
Number Stories:	2			
Bays Wide:	2			
Height:		Outbuilding	д Туре	Contributing Status
Width:	12			
Depth/Length:	32			
SqFt:				
Volume:				
Lot Width				
Lot Depth/Length:		Outbuilding	g Notes:	
Lot SqFt:				
Acreage:				
Has Driveway:				

Tuesday, June 25, 2013

STYLE/EXTERIOR DATA

Architectural Style(s)

Classical Revival

Exterior & Architectural Notes:

October 2010: Constructed in 1912 by J.R. Haislip, this two-story, two-bay Classical Revival-style single-family rowhouse is one of twenty-two similar dwellings constructed from the same permit (#5628). Set on a solid concrete foundation, this brick dwelling is faced with five-course, American-bond brick. A sloping roof caps the building and is accented by a molded metal cornice. An interior-rear brick chimney rises from the west elevation and has a plain cap. The façade (east elevation) is fenestrated with a single-leaf, paneled wood door with lights (surmounted by a single-light transom) and 1/1, double-hung, vinyl-sash windows. A concrete lintel tops each opening on the façade. A one-story, full-width porch spans the façade and is set on a pier foundation. The flat roof, featuring overhanging eaves, is supported by square wood posts. The rear (west) elevation is parged. Visible fenestration consists of 1/1, double-hung, vinyl-sash windows.

Site Notes:

October 2010: This two-story, single-family rowhouse is located on the west side of 14th Street, N.E. and is set back approximately twenty feet from the concrete sidewalk. The raised, grassy front yard is marked by mature shrubs and tree and is bounded by a retaining wall. A concrete walkway provides access to the property from the public sidewalk. A wood fence surrounds the backyard of the property.

NOTABLE FEATURES DATA

|--|

EXTERIOR MATERIALS DATA

Roof Component	Material	Color	Treatment	Source	
Wall Component	Material	Color	Treatment	Source	
Structure Component	t Material	Feature		Source	
Materials Notes:					
WINDOW/DOOR/I	NTERIOR DATA				
Window Location	Aperture Shape	Туре	Lig	ghts	Material
Door Location	Aperture Shape	Туре	Pa	amels	Material
Notable Interior Plan	(s)		Notable Interior F	eature(s)	
Interior Notes:					
PLAN/SURVEY/DI	ESIGNATION DATA				
Subdivision:	apitol Hill		Historic District(s))	
Ward/ANC: Zoning: Contributing:			Designation Even	nt(s)	

Level(s) of Investigation

Survey(s)

PHOTOS - DIGITIZED

Caption:

Undisplayable Image Format

Path: File:	Databases St\Databa	s\Capitol Hi se\Pictures	uments\CHR ill Phase 1D s\Square 103 _facade_lool	- 11 to 15 2 - Re-Siz	ed\			
Date:: Code::		Photog:	R:	Fr:				
Caption	:							
Path: File:	Databases St\Databa	s\Capitol Hi se\Pictures	uments\CHR ill Phase 1D s\Square 103 _facade_lool	- 11 to 15 2 - Re-Siz	ed\			
Date::		Photog:						
Code::			R:	Fr:				
Path: File: Date:: Code::	Databases St\Databa	s\Capitol Hi se\Pictures	uments\CHR ill Phase 1D s\Square 103 _rear_lookin R:	- 11 to 15 2 - Re-Siz				
рното	DS - B/W C	DR NON-D	IGITIZED					
Photo C	ode	Roll	Frame(s)	Date	Photographer	Caption	
MISCE	LLANEOU	IS NOTES	DATA					
Notes:								
PERMI	T DATA							
Permit I	ssue Date		Number Ty	ре		Remarks		
05/29/19	912		5628 Bi	ıild				
Permit N	Notes:							

BIBLIOGRAPHIC DATA

Short Citation	Туре	Date	Remarks	
D'hl's sussible Neters				
Bibliographic Notes:				
SIGNIFICANCE DATA				
Study Unit				

Date	Individual	Action
11/5/2010	Dayton (MSD), Maria	Record Updated
11/5/2010	Dayton (MSD), Maria	Record Created

ID Number: 1032-0021

BASICS DATA

ID Number:	1032-0	0021	Year Built:	1 908 [Data Source:	Permit		
Number E	xtended	Street		Qu	ad Type of Ad	ldress		
336		14th Street		NE	Current			
Name(s)				Type of Name				
Rowhouse,	336 14th \$	Street, N.E.		Common				
TaxCode1	TaxCode2	TaxCode3	Туре	Explain				
1032/0021			Square/Lot	Current				

STATUS/PURPOSE/USE DATA

Resource Type:	Building		Sta	atus Currer			
Desig. Status:	Historic		Qu				
Purpose:	Rowhouse	Condition: Good					
Function/Use		Start	Source	Stop	Source	Explain	
Residential (Sin	gle-Family)	1908	Permit			Historic/Current	

CONSTRUCTION DATA

Construction Event	Start	Source	Stop	Source	Cost Source	
Rear Addition	ca. 2000	Site Visit/Map				
Orig Construction	1908	Permit			1000 Permit	
Construction Event	Association			Associated Name		
Orig Construction	Archite	ect		Beers, A.H.		
Orig Construction	Builde	r		Hight, C.B.		
Orig Construction	Owner			Dawson, Chris Cox		
Construction Notes:						
One of ten similar dwellin	as constructed f	rom the same	e permit (#2	281).		

PEOPLE/EVENTS DATA

Racial Segregation Status:

SETTING/SHAPE/SIZE DATA

Surroundings:	Urban	Cross Reference Notes:	
Streetscape:	Intact		
Relate to Othr Bldgs	: Row (1 of 3)		
Relate to Street:	Raised Front Yard/Setback		
Massing:	Row Building/Front Porch		
Footprint:	Rectangular		
Number Stories:	2		
Bays Wide:	3		
Height:		Outbuilding Type	Contributing Status
Width:	20		
Depth/Length:	28		
SqFt:			
Volume:			
Lot Width			
Lot Depth/Length:		Outbuilding Notes:	
Lot SqFt:			
Acreage:			
Has Driveway:			

STYLE/EXTERIOR DATA

Architectural Style(s)

Classical Revival

Exterior & Architectural Notes:

October 2010: Constructed in 1908 by C.B. Hight, this two-story, three-bay Classical Revival-style single-family rowhouse is one of ten similar dwellings constructed from the same permit (#2281). Set on a solid concrete foundation, this brick dwelling is faced with Flemish-bond brick. A sloping roof caps the building and is accented by a molded metal cornice. The façade (east) elevation is fenestrated with a single-leaf, paneled wood door (surmounted by a blind transom) and 1/1, double-hung, vinyl-sash windows. A concrete jack arch, with a keystone, finishes each window opening. A one-story, one-bay porch, set on a brick pier foundation, shelters the primary entrance. The flat roof, featuring overhanging eaves, is supported by brick posts set upon brick pedestals. The rear (west) elevation is pierced by 1/1, double-hung, vinyl-sash windows. Each opening is complemented by a two-course, rowlock brick segmental arch.

A two-story addition, constructed ca. 2000, is located on the rear elevation of the dwelling. The wood-frame addition is clad with vinyl siding and is capped by a sloping roof. Visible fenestration consists of 1/1, double-hung, vinyl-sash windows.

Site Notes:

October 2010: This two-story, single-family rowhouse is located on the west side of 14th Street, N.E. and is set back approximately fifteen feet from the concrete sidewalk. The raised front yard is marked by mature shrubs and foundation plantings and is bounded by a retaining wall. A metal chain-link fence surrounds the front yard. A wood fence surrounds the backyard.

NOTABLE FEATURES DATA

Component	Featu	e			
EXTERIOR MATERIA	LS DATA				
Roof Component	Material	Color	Treatment	Source	
Wall Component	Material	Color	Treatment	Source	
Structure Component	Material	Feature		Source	
Materials Notes:					

WINDOW/DOO	WINDOW/DOOR/INTERIOR DATA								
Window Location	Aperture Shape	Туре	Lights	Material					
Door Location	Aperture Shape	Туре	Pamels	Material					
Notable Interior Plan(s)			Notable Interior Feature(s)						
Interior Notes:									
PLAN/SURVEY	//DESIGNATION DATA								
Neighborhood:	Capitol Hill		Historic District(s)						
Subdivision: Ward/ANC:									
Zoning:			Designation Event(s)						

Level(s) of Investigation

Permit Research Reconnaissance Survey

Survey(s)

Contributing:

Capitol Hill - Phase 1D

PHOTOS - DIGITIZED

Caption:

Undisplayable Image Format

File:	336_14th_Street_NE_faca	de_lookin	g_NW.JPG
Date::	Photog:		
Code::		R:	Fr:

Caption:

Path:	C:\Users\CHRS\Documents\C Databases\Capitol Hill Phase St\Database\Pictures\Square	1D - 11 t		
File:	336_14th_Street_NE_facade_	looking_	_W.JPG	
Date::	Photog:			
Code::	R	:	Fr:	

Path:	Database	s\Capitol Hil	ments\CHRS II Phase 1D - 1 \Square 1032 -	1 to 15th Re-Sized\				
File:	336_14th_	_Street_NE_	rear_looking_	SE.JPG				
Date::		Photog:						
Code::			R:	Fr:				
РНОТ	OS - B/W (DR NON-DI	GITIZED					
Photo C	Code	Roll	Frame(s)	Date	Photogra	pher	Caption	
MISCE		JS NOTES	DATA					
Notes:								
PERM	IT DATA							
Permit I	ssue Date		Number Type		Remarks			
12/16/1	908		2281 Build	ł				
Permit I	Notes:							
BIBLIC	OGRAPHIC	DATA						
Short C	itation			Туре	Date	Remarks		
D								
Bibliogr	aphic Notes	:						
SIGNI		DATA						
Study U	Init							
Code	Crit	eria						
							-	

Date	Individual	Action
11/5/2010	Dayton (MSD), Maria	Record Updated
11/5/2010	Dayton (MSD), Maria	Record Created

ID Number: 1032-0020

BASICS DATA

ID Numbe	er: 1032-	0020	Year Built:	1908 D	ata Source:	Permit
Number	Extended	Street		Qu	ad Type of Add	dress
338		14th Street		NE	Current	
Name(s)				Type of Nam	ie	
Rowhous	se, 338 14th	Street, N.E.		Common		
TaxCode	1 TaxCode2	2 TaxCode3	Туре	Explain		
1032/002	0		Square/Lot	Current		

STATUS/PURPOSE/USE DATA

Resource Type:	Building		Sta	atus Currer	nt: Extant	
Desig. Status:	Historic		Qu	ality:		
Purpose:	Rowhouse		Co	ndition:	Good	
Function/Use		Start	Source	Stop	Source	Explain
Residential (Sin	gle-Family)	1908	Permit			Historic/Current

CONSTRUCTION DATA

Construction Event	Start	Source	Stop	Source	Cost Source	
Orig Construction	1908	Permit			1000 Permit	
Construction Event	Asso	ciation		Associated	Name	
Orig Construction	Archi	itect		Beers, A. H	•	
Orig Construction	Build	ler		Hight, C.B.		
Orig Construction	Owner			Dawson, Chris Cox		
Construction Notes:						
One of ten similar dwellin	gs constructed	I from the sam	e permit (#2	2281).		

PEOPLE/EVENTS DATA

Racial Segregation Status:

SETTING/SHAPE/SIZE DATA

Surroundings: Streetscape:	Urban Intact	Cross Re	eference Notes:
Relate to Othr Bldgs:			
Relate to Street:	Raised Front Yard/Setback		
Massing:	Row Building/Flat Front		
Footprint:	Rectangular		
Number Stories:	2		
Bays Wide:	3	<u> </u>	
Height:		Outbuilding Type	Contributing Status
Width:	20		
Depth/Length: SqFt:	28		
Volume:			
Lot Width			
Lot Depth/Length:		Outbuilding Notes	s:
Lot SqFt:			
Acreage:			
Has Driveway:			

Tuesday, June 25, 2013

Architectural Style(s)

Classical Revival

Exterior & Architectural Notes:

October 2010: Constructed in 1908 by C.B. Hight, this two-story, three-bay Classical Revival-style single-family rowhouse is one of ten similar dwellings constructed from the same permit (#2281). Set on a solid concrete foundation, this brick dwelling is faced with Flemish-bond brick. A sloping roof caps the building and is accented by a molded metal cornice. An exterior-rear brick chimney rises from the rear elevation and has a plain cap. The façade (east) elevation is fenestrated with a single-leaf wood door (surmounted by a single-light transom) and 1/1, double-hung, vinyl-sash windows. A concrete jack arch, with a keystone, finishes each window opening and a plain concrete jack arch tops the door opening. The foundation is pierced by a single-light vinyl awning window. The rear (west) elevation is pierced by a single-leaf door and 1/1, double-hung, vinyl-sash windows. Each opening is complemented by a two-course, rowlock brick segmental arch. The rear (west) elevation is pierced by a single-leaf door and 1/1, double-hung, vinyl-sash windows. All openings are accented by a two-course, rowlock brick segmental arch.

Site Notes:

October 2010: This two-story, single-family rowhouse is located on the west side of 14th Street, N.E. and is set back approximately fifteen feet from the concrete sidewalk. The raised, grassy front yard is marked by mature shrubs and is bounded by a stone retaining wall. A stone walkway provides access to the property from the public sidewalk. A wood fence surrounds the backyard.

NOTABLE FEATURES DATA

Componen	t
Componen	ι

Feature

EXTERIOR MATERIALS DATA

Roof Component	Material	Color	Treatment	Source	
Wall Component	Material	Color	Treatment	Source	
Structure Component	Material	Feature		Source	

Materials Notes:

WINDOW/DOOR/INTERIOR DATA

Window Location	Aperture Shape	Туре	Lights	Material	
Door Location	Aperture Shape	Туре	Pamels	Material	

Notable Interior Plan(s)

Notable Interior Feature(s)

Interior Notes:

PLAN/SURVEY/DESIGNATION DATA

Neighborhood:	Capitol Hill	Historic District(s)	
Subdivision:			
Ward/ANC:			
Zoning:		Designation Event(s)	
Contributing:			

Survey	(s)				Level(s) of Investigation	1	
Capitol	l Hill - Phase 1D				Permit Research		
					Reconnaissance Surv	vey	
PHOT	OS - DIGITIZE	D					
Caption	1:						
					Undisplay	able Image Format	
Path:	C:\Users\CHR	S\Docum	ents\CHRS		enalopiaj	abie inage i einiat	
r aur.	Databases\Ca	pitol Hill	Phase 1D - 1				
File:	St\Database\F 338_14th_Stre						
Date::		hotog:		g_1111.01 C			
Code::	·	notog.	R:	Fr:			
Caption).						
Caption							
Path:	C:\Users\CHR Databases\Ca			1 to 15th			
	St\Database\F	victures\S	quare 1032 -	Re-Sized\			
File:	338_14th_Stre		acade_lookin	g_SW.JPG			
Date::	F	hotog:	р.	F			
Code::			R:	Fr:			
Caption	1:						
Path:	C:\Users\CHR						
	Databases\Ca St\Database\F	pitol Hill Pictures\S	Phase 1D - 1 ouare 1032 -	1 to 15th Re-Sized\			
File:	338_14th_Stre		-				
Date::	F	hotog:					
Code::			R:	Fr:			
PHOT	OS - B/W OR I	NON-DIG	ITIZED				
Photo C	Code	Roll	Frame(s)	Date	Photographer	Caption	
MISCE		IOTES D	ATA				
Notes:							
PERM	IT DATA						
Permit 12/16/1	Issue Date	Ν	Jumber Type 2281 Build	1	Remarks		
			2201 DUIIC	I			
Permit	Notes:						

BIBLIOGRAPHIC DATA

Short Citation	۱	Туре	Date	Remarks	
Bibliographic	Notes:				
SIGNIFICA	NCE DATA				
a					
Study Unit					

Date	Individual	Action
11/5/2010	Dayton (MSD), Maria	Record Updated
11/5/2010	Dayton (MSD), Maria	Record Created

ID Number: 1032-0019

BASICS DATA

ID Number:	1032-0	0019	Year Built:	1908	Data Source:	Permit
Number E	xtended	Street		C	Quad Type of Ad	ddress
340		14th Street		Ν	IE Current	
Name(s)				Type of Na	ame	
Rowhouse, 340 14th Street, N.E.			Common			
TaxCode1	TaxCode2	TaxCode3	Туре	Explain		
1032/0019			Square/Lot	Current		

STATUS/PURPOSE/USE DATA

Resource Type:	Building		Sta	atus Currer	nt: Extant	
Desig. Status:	Historic		Qu	ality:		
Purpose:	Rowhouse		Co	ndition:	Good	
Function/Use		Start	Source	Stop	Source	Explain
Residential (Sin	gle-Family)	1908	Permit			Historic/Current

CONSTRUCTION DATA

Construction Event	Start	Source	Stop	Source	Cost Source	
Rear Addition	ca. 1980	Site Visit/Map				
Orig Construction	1908	Permit			1000 Permit	
Construction Event	Association			Associated Name		
Orig Construction	Architect			Beers, A. H.		
Orig Construction	Builde	r		Hight, C.B.		
Orig Construction	Owner			Dawson, C	Dawson, Chris Cox	
Construction Notes:						
One of ten similar dwellin	as constructed f	rom the same	permit (#2	281).		

PEOPLE/EVENTS DATA

Racial Segregation Status:

SETTING/SHAPE/SIZE DATA

Surroundings:	Urban	Cross Reference	e Notes:
Streetscape:	Intact		
Relate to Othr Bldgs	E Row (1 of 3)		
Relate to Street:	Raised Front Yard/Setback	ζ	
Massing:	Row Building/Front Porch		
Footprint:	Rectangular		
Number Stories:	2		
Bays Wide:	3		
Height:		Outbuilding Type	Contributing Status
Width:	20		
Depth/Length:	28		
SqFt:			
Volume:			
Lot Width			
Lot Depth/Length:		Outbuilding Notes:	
Lot SqFt:			
Acreage:			
Has Driveway:			

STYLE/EXTERIOR DATA

Architectural Style(s)

Classical Revival

Exterior & Architectural Notes:

October 2010: Constructed in 1908 by C.B. Hight, this two-story, three-bay Classical Revival-style single-family rowhouse is one of ten similar dwellings constructed from the same permit (#2281). Set on a solid concrete foundation, this brick dwelling is faced with Flemish-bond brick. A sloping roof caps the building and is accented by a molded metal cornice. An exterior-rear brick chimney rises from the west elevation. The façade (east) elevation is fenestrated with a single-leaf, flush wood door with lights (surmounted by a single-light transom) and 1/1, double-hung, vinyl-sash windows. A concrete jack arch, with a keystone, finishes each window opening. Paired one-light vinyl sliding windows pierce the foundation and are finished with a concrete lintel. A one-story, one-bay porch, set on a solid foundation, shelters the primary entrance. The flat roof, featuring overhanging eaves, is supported by square wood posts. The north (side) elevation is fenestrated with one-light vinyl awning windows. The rear (west) elevation is pierced by 1/1, double-hung, vinyl-sash windows and a single-leaf, flush wood door. Each opening is complemented by a two-course, rowlock brick segmental arch.

A one-story, one-bay addition, constructed ca. 1980, extends from the rear elevation of the dwelling. Set on a solid foundation, this wood-frame addition is clad with T-111 siding. A sloping roof, with overhanging eaves, caps the addition. A single-leaf door pierces the west elevation.

Site Notes:

October 2010: This two-story, single-family rowhouse is located on the west side of 14th Street, N.E. and is set back approximately fifteen feet from the concrete sidewalk. The raised front yard is marked by mature shrubs and is bounded by a stone retaining wall.

NOTABLE FEATURES DATA

Feature

EXTERIOR MATERIALS DATA					
Roof Component	Material	Color	Treatment	Source	
Wall Component	Material	Color	Treatment	Source	
Structure Component	Material	Feature		Source	
Materials Notes:					

WINDO	W/DOOR/	INTERIOR DATA				
Window	Location	Aperture Shape	Туре	Lights	Material	
Door Loo	cation	Aperture Shape	Туре	Pamels	Material	
Notable	Interior Plan	(S)		Notable Interior Feature(s)		
Interior N	Notes:					
PLAN/S	SURVEY/D	ESIGNATION DATA				
Neighbo Subdivis Ward/AN	ion:	Capitol Hill		Historic District(s)		
Zoning: Contribu	-			Designation Event(s)		
Survey(s				Level(s) of Investigation		
Capitol	Hill - Phase	1D		Permit Research Reconnaissance Survey		
РНОТС	S - DIGITI	ZED				
Caption:						
Path: File:	Databases St\Databas	CHRS\Documents\CHRS \Capitol Hill Phase 1D - se\Pictures\Square 1032 Street_NE_facade_look	11 to 15th ? - Re-Sized\			
Date:: Code::		Photog: R:	Fr:			
Caption:						
Path: File:	Databases St\Databas	CHRS\Documents\CHRS \Capitol Hill Phase 1D - se\Pictures\Square 1032 Street_NE_facade_look	11 to 15th ? - Re-Sized\			
Date::		Photog:				

R: Fr:

Code::

Path:	Database	\CHRS\Docur es\Capitol Hil ase\Pictures\	ments\CHRS I Phase 1D - 1 Square 1032 -	1 to 15th Re-Sized\				
File:	340_14th	_Street_NE_	rear_looking_	E.JPG				
Date::		Photog:						
Code::			R:	Fr:				
PHOT	OS - B/W	OR NON-DI	GITIZED					
Photo (Code	Roll	Frame(s)	Date	Photograp	bher	Caption	
MISCE		US NOTES I	DATA					
Notes:								
PERM	IT DATA							
-	Issue Date		Number Type		Remarks			 _
12/16/1	908		2281 Build	1				
Permit	Notes:							1
BIBLI	OGRAPHI	C DATA						
Short C	Citation			Туре	Date	Remarks		-
D								
Bibliogr	aphic Notes	5:]
SIGNI	FICANCE	DATA						
Study L	Jnit							
Code	Cri	teria						

Date	Individual	Action
11/5/2010	Dayton (MSD), Maria	Record Updated
11/5/2010	Dayton (MSD), Maria	Record Created

ID Number: 1032-0018

BASICS DATA

ID Numbe	r: 1032-	0018	Year Built:	1908	Da	ta Source:	Permit
Number	Extended	Street			Qua	d Type of Ad	dress
1391		D Street			NE	Current	
Name(s)				Type of	Name	e	
Single Dw	elling, 1391	D Street, N.E		Commo	on		
TaxCode1	TaxCode2	2 TaxCode3	Туре	Explair	n		
1032/0018	6		Square/Lot	Curren	It		

STATUS/PURPOSE/USE DATA

Resource Type:	Building		Sta	atus Currer	nt: Extant	
Desig. Status:	Historic		Qu	ality:		
Purpose:	Residential		Co	ndition:	Good	
Function/Use		Start	Source	Stop	Source	Explain
Residential (Sin	gle-Family)	1908	Permit			Historic/Current

CONSTRUCTION DATA

Construction Event	Start	Source	Stop	Source	Cost Source	
Orig Construction	1908	Permit			1000 Permit	
Construction Event	Asso	ciation		Associated	Name	
Orig Construction	Archi	tect		Beers, A. H		
Orig Construction	Build	er		Hight, C.B.		
Orig Construction	Owne	er		Dawson, C	hris Cox	
Construction Notes:						
One of ten similar dwelling	gs constructed	from the sam	e permit (#2	281).		

PEOPLE/EVENTS DATA

Racial Segregation Status:

SETTING/SHAPE/SIZE DATA

Surroundings:	Urban	Cross Re	eference Notes:
Streetscape:	Intact		
Relate to Othr Bldgs	S: Attached (1 side)		
Relate to Street:	Raised Front Yard/Setback		
Massing:	Vertical Box		
Footprint:	Rectangular		
Number Stories:	2		
Bays Wide:	3		
Height:		Outbuilding Type	Contributing Status
Width:	20		
Depth/Length:	28		
SqFt:			
Volume:			
Lot Width			
Lot Depth/Length:		Outbuilding Notes	S:
Lot SqFt:			
Acreage:			
Has Driveway:			

Tuesday, June 25, 2013

STYLE/EXTERIOR DATA

Architectural Style(s)

Classical Revival

Exterior & Architectural Notes:

October 2010: Constructed in 1908 by C.B. Hight, this two-story, three-bay Classical Revival-style single-family rowhouse is one of ten similar dwellings constructed from the same permit (#2281). Set on a solid concrete foundation, this brick dwelling is faced with Flemish-bond brick. A sloping roof caps the building and is accented by a molded metal cornice. An exterior-rear brick chimney rises from the south elevation. The façade (north) elevation is fenestrated with a replacement, single-leaf, paneled wood door with lights (surmounted by a single-light transom) and 1/1, double-hung, vinyl-sash windows with false 6/6 vinyl muntins. A concrete jack arch, with a keystone, finishes each window opening and a plain jack arch tops the door opening. The east (side) elevation is fenestrated with 1/1, double-hung, vinyl-sash windows with false 6/6 vinyl muntins. The rear (south) elevation is pierced by 1/1, double-hung, vinyl-sash windows with false 6/6 vinyl muntins. The rear (south) elevation is pierced by 1/1, double-hung, vinyl-sash windows with false 6/6 vinyl muntins. The rear (south) elevation is pierced by 1/1, double-hung, vinyl-sash windows with false 6/6 vinyl muntins. Each opening is complemented by a two-course, rowlock brick segmental arch.

Site Notes:

October 2010: This two-story, single-family rowhouse is located on the southwest corner of D Street, N.E. and 14th Street, N.E. and is set back approximately fifteen feet from the concrete sidewalk. The raised, front yard is landscaped with mature shrubs and foundation plantings and is bounded by a stone retaining wall. Stone steps provide access to the property from the public sidewalk. A wood fence surrounds the backyard.

NOTABLE FEATURES DATA

Compon	ent
--------	-----

Feature

EXTERIOR MATERIALS DATA

Wall Component Material Color Treatment Source
Structure Component Material Feature Source

Materials Notes:

WINDOW/DOOR/INTERIOR DATA

Window Location	Aperture Shape	Туре	Lights	Material	
Door Location	Aperture Shape	Туре	Pamels	Material	

Notable Interior Plan(s)

Notable Interior Feature(s)

Interior Notes:

PLAN/SURVEY/DESIGNATION DATA

Neighborhood: Subdivision: Ward/ANC:	Capitol Hill	Historic District(s)
Zoning:		Designation Event(s)
Contributing:		
Survey(s)		Level(s) of Investigation

Tuesday, June 25, 2013

PHOTOS - DIGITIZED

Caption:

Path:	C:\Users\CHRS\Do			o 15th			
	Databases\Capitol St\Database\Picture						
File:	1391_D_Street_NE	-					
Date::	Photog	j:					
Code::		R:		Fr:			
Caption	:						
					Undispla	ayable Image F	ormat
Path:	C:\Users\CHRS\Doo Databases\Capitol St\Database\Picture	Hill Phase ⁻ es\Square 1	1D - 11 t 1032 - Re	e-Sized\			
File:	1391_D_Street_NE		oking_S	W.JPG			
Date:: Code::	Photog	j: R:		Fr:			
0000		κ.					
Path:	C:\Users\CHRS\Do	cuments\CI	HRS				
File: Date::	C:\Users\CHRS\Do Databases\Capitol St\Database\Picture 1391_D_Street_NE Photog	Hill Phase ⁻ es\Square 1 _rear_looki j:	1D - 11 ti 1032 - Re ng_NE.J	e-Sized\ IPG			
File:	Databases\Capitol St\Database\Picture 1391_D_Street_NE	Hill Phase es\Square 1 _rear_looki	1D - 11 ti 1032 - Re ng_NE.J	e-Sized\			
File: Date:: Code::	Databases\Capitol St\Database\Picture 1391_D_Street_NE Photog	Hill Phase f es\Square f _rear_looki j: R:	1D - 11 t 1032 - Re ng_NE.J	e-Sized\ IPG			
File: Date:: Code::	Databases\Capitol St\Database\Picture 1391_D_Street_NE Photog	Hill Phase f es\Square f _rear_looki j: R:	1D - 11 tr 1032 - Re ng_NE.J	e-Sized\ IPG	Photographer	Caption	
File: Date:: Code:: PHOT(Databases\Capitol St\Database\Picture 1391_D_Street_NE Photog	Hill Phase f es\Square f _rear_looki ;: R: DIGITIZEE	1D - 11 tr 1032 - Re ng_NE.J	ə-Sized\ IPG Fr:	Photographer	Caption	
File: Date:: Code:: PHOT(Photo C	Databases\Capitol St\Database\Picture 1391_D_Street_NE Photog	Hill Phase f es\Square f _rear_looki ;: R: DIGITIZEE Fram	1D - 11 tr 1032 - Re ng_NE.J	ə-Sized\ IPG Fr:	Photographer	Caption	
File: Date:: Code:: PHOT(Photo C	Databases\Capitol St\Database\Picture 1391_D_Street_NE Photog OS - B/W OR NON- Code Roll	Hill Phase f es\Square f _rear_looki ;: R: DIGITIZEE Fram	1D - 11 tr 1032 - Re ng_NE.J	ə-Sized\ IPG Fr:	Photographer	Caption	
File: Date:: Code:: PHOT(Photo C MISCE	Databases\Capitol St\Database\Picture 1391_D_Street_NE Photog OS - B/W OR NON- Code Roll	Hill Phase f es\Square f _rear_looki ;: R: DIGITIZEE Fram	1D - 11 tr 1032 - Re ng_NE.J	ə-Sized\ IPG Fr:	Photographer	Caption	
File: Date:: Code:: PHOT(Photo C MISCE Notes:	Databases\Capitol St\Database\Picture 1391_D_Street_NE Photog OS - B/W OR NON- Code Roll	Hill Phase f es\Square f _rear_looki ;: R: DIGITIZEE Fram	1D - 11 tr 1032 - Re ng_NE.J	ə-Sized\ IPG Fr:	Photographer	Caption	
File: Date:: Code:: PHOT(Photo C MISCE Notes: PERM	Databases\Capitol St\Database\Picture 1391_D_Street_NE Photog DS - B/W OR NON- Code Roll	Hill Phase f es\Square f _rear_looki ;: R: DIGITIZEE Fram	1D - 11 t 1032 - Re ng_NE.J	ə-Sized\ IPG Fr:	Photographer	Caption	
File: Date:: Code:: PHOT(Photo C MISCE Notes: PERM	Databases\Capitol St\Database\Picture 1391_D_Street_NE Photog DS - B/W OR NON- Code Roll ELLANEOUS NOTE	Hill Phase ' es\Square 1 _rear_looki :: BIGITIZEE Fram S DATA	1D - 11 t 1032 - Re ng_NE.J	ə-Sized\ IPG Fr:		Caption	
File: Date:: Code:: Photo C MISCE Notes: PERMI Permit I	Databases\Capitol St\Database\Picture 1391_D_Street_NE Photog DS - B/W OR NON- Code Roll ELLANEOUS NOTE	Hill Phase ' es\Square 1 _rear_looki :: BIGITIZEE Fram S DATA	1D - 11 t 1032 - Re ng_NE.J D ne(s)	ə-Sized\ IPG Fr:		Caption	

BIBLIOGRAPHIC DATA

Short Citation	Туре	Date	Remarks	
Bibliographic Notes:				
SIGNIFICANCE DATA				
Study Unit				

Date	Individual	Action
11/5/2010	Dayton (MSD), Maria	Record Updated
11/5/2010	Dayton (MSD), Maria	Record Created

ID Number: 1032-0017

BASICS DATA

ID Number	n 1032-	0017	Year Built:	1908	Data Source:	Permit
Number	Extended	Street		Q	uad Type of Ad	dress
1389		D Street		N	E Current	
Name(s)				Type of Na	me	
Single Dw	elling, 1389	D Street, N.E		Common		
TaxCode1	TaxCode2	TaxCode3	Туре	Explain		
1032/0017			Square/Lot	Current		

STATUS/PURPOSE/USE DATA

Resource Type:	Building		Sta	atus Currer	nt: Extant	
Desig. Status: Historic			Qu	ality:		
Purpose:	Residential		Co	ndition:	Good	
Function/Use		Start	Source	Stop	Source	Explain
Residential (Sin	gle-Family)	1908	Permit			Historic/Current

CONSTRUCTION DATA

Construction Event	Start	Source	Stop	Source	Cost Source	
Orig Construction	1908	Permit			1000 Permit	
Construction Event	Asso	ciation		Associated	Name	
Orig Construction	Archi	tect		Beers, A. H		
Orig Construction	Build	er		Hight, C.B.		
Orig Construction	Owne	er		Dawson, C	hris Cox	
Construction Notes:						
One of ten similar dwelling	gs constructed	from the sam	e permit (#2	281).		

PEOPLE/EVENTS DATA

Racial Segregation Status:

SETTING/SHAPE/SIZE DATA

Surroundings:	Urban	(Cross Reference N	Notes:
Streetscape: Relate to Othr Bldgs	Intact			
Relate to Street:	Attached (1 side) Raised Front Yard/Setback	-		
Massing:	Vertical Box/front porch	•		
Footprint:	Rectangular			
Number Stories:	2			
Bays Wide:	3	L		
Height:		Outbuildi	ng Type	Contributing Status
Width:	20			
Depth/Length:	28			
SqFt:				
Volume:				
Lot Width				
Lot Depth/Length:		Outbuildi	ng Notes:	
Lot SqFt:				
Acreage:				
Has Driveway:				

Tuesday, June 25, 2013

Architectural Style(s)

Classical Revival

Exterior & Architectural Notes:

October 2010: Constructed in 1908 by C.B. Hight, this two-story, three-bay Classical Revival-style single-family rowhouse is one of ten similar dwellings constructed from the same permit (#2281). Set on a solid concrete foundation, this brick dwelling is faced with Flemish-bond brick. A sloping roof caps the building and is accented by a molded metal cornice. An exterior-rear brick chimney rises from the south elevation. The façade (north) elevation is fenestrated with a single-leaf, paneled wood door (surmounted by a single-light transom) and 1/1, double-hung, vinyl-sash windows. A concrete jack arch, with a keystone, finishes each window opening. A one-story, one-bay porch, set on a pier foundation, shelters the primary entrance. The flat roof, featuring overhanging eaves, is supported by paneled square wood posts. The rear (south) elevation is pierced by a single-leaf door with lights and 1/1, double-hung, vinyl-sash windows. Each opening is complemented by a two-course, rowlock brick segmental arch.

Site Notes:

October 2010: This two-story, single-family rowhouse is located on the south side of D Street, N.E. and is set back approximately fifteen feet from the concrete sidewalk. The raised, front yard is landscaped with mature shrubs and foundation plantings and is bounded by a retaining wall. A wood fence surrounds the backyard of the property.

NOTABLE FEATURES DATA

EXTERIOR MATERIALS DATA

-						
Roof Component	Material	Color	Treatment	Source		
Wall Component	Material	Color	Treatment	Source		
Structure Componen	t Material	Feature		Source		
Materials Notes:						
WINDOW/DOOR/I	NTERIOR DATA					
Window Location	Aperture Shape	Туре	Lię	ghts	Material	
Door Location	Aperture Shape	Туре	Pa	amels	Material	
Notable Interior Plan	(\$)		Notable Interior F	eature(s)		
Interior Notes:						
PLAN/SURVEY/D	ESIGNATION DATA					
Neighborhood: C Subdivision: Ward/ANC:	apitol Hill		Historic District(s))		
Zoning: Contributing:			Designation Even	nt(s)		

Level(s) of Investigation

Survey(s)

PHOTOS - DIGITIZED

Caption:

Path:	C:\Users\CHRS\Do Databases\Capitol St\Database\Pictur	Hill Phase 1D -				
File:	1389_D_Street_NE	_facade_looking	g_S.JPG			
Date::	Photog		_			
Code::		R:	Fr:			
Caption	:					
				Undispla	yable Image	Format
Path: File:	C:\Users\CHRS\Do Databases\Capitol St\Database\Pictur 1389_D_Street_NE	Hill Phase 1D - es\Square 1032	- Re-Sized\			
Date::	Photog					
Code::		R:	Fr:			
Caption						
Path: File: Date::	C:\Users\CHRS\Do Databases\Capitol St\Database\Pictur 1389_D_Street_NE Photog	Hill Phase 1D - es\Square 1032 _rear_looking_l	- Re-Sized\			
Code::		R:	Fr:			
рното	DS - B/W OR NON-	DIGITIZED				
Photo C	code Roll	Frame(s)	Date	Photographer	Caption	
MISCE	LLANEOUS NOTE	S DATA				
Notes:						_
	T DATA					
PERMI	T DATA ssue Date	Number Typ	e	Remarks		
PERMI	ssue Date	Number Typ 2281 Bui		Remarks		
PERMI Permit I	ssue Date 908			Remarks		

BIBLIOGRAPHIC DATA

Short Citation	Туре	Date	Remarks	
D'hl's sussible Neters				
Bibliographic Notes:				
SIGNIFICANCE DATA				
Study Unit				

Date	Individual	Action
11/5/2010	Dayton (MSD), Maria	Record Updated
11/5/2010	Dayton (MSD), Maria	Record Created

BASICS DATA

ID Numbe	er: 1032-	0016	Year Built:	1908	Data Source:	Permit
Number	Extended	Street			Quad Type of Ad	dress
351		Tennessee A	Avenue		NE Current	
Name(s)				Туре о	f Name	
Rowhous	e, 351 Tenn	essee Avenue	e, N.E.	Comm	on	
TaxCode1	TaxCode2	2 TaxCode3	Туре	Explai	n	
1032/001	6		Square/Lot	Curre	nt	

STATUS/PURPOSE/USE DATA

Resource Type:	Building		Sta	Status Current: Extant				
Desig. Status:	Historic		Qu	ality:				
Purpose:	Rowhouse		Co	ndition:	Good	Explain		
Function/Use		Start	Source	Stop	Source			
Residential (Sin	gle-Family)	1908	Permit			Historic/Current		

CONSTRUCTION DATA

Construction Event	Start	Source	Stop	Source	Cost Source	
Addition	ca. 1975	Site Visit/Map				
Orig Construction	1908	Permit			1000 Permit	
Construction Event	Associa	ation		Associated Name		
Orig Construction	Archite	ect		Beers, A. H.		
Orig Construction	Builde	r		Hight, C.B.		
Orig Construction	Owner			Dawson, C	hris Cox	
Construction Notes:						
One of ten similar dwellin	gs constructed f	rom the same	permit (#2	281).		

PEOPLE/EVENTS DATA

Racial Segregation Status:

SETTING/SHAPE/SIZE DATA

Surroundings:	Urban	Cross Reference Notes:	
Streetscape:	Intact		
Relate to Othr Bldgs	Row End (1 of 5)		
Relate to Street:	Raised Front Yard/Setback		
Massing:	Row Building/Front Porch		
Footprint:	Rectangular		
Number Stories:	2		
Bays Wide:	3		
Height:		Outbuilding Type	Contributing Status
Width:	20		
Depth/Length:	28		
SqFt:			
Volume:			
Lot Width			
Lot Depth/Length:		Outbuilding Notes:	
Lot SqFt:			
Acreage:			
Has Driveway:			

STYLE/EXTERIOR DATA

Architectural Style(s)

Classical Revival

Exterior & Architectural Notes:

October 2010: Constructed in 1908 by C.B. Hight, this two-story, three-bay Classical Revival-style single-family rowhouse is one of ten similar dwellings constructed from the same permit (#2281). Set on a solid concrete foundation, this brick dwelling is faced with Flemish-bond brick. A sloping roof caps the building and is accented by a molded metal cornice. An exterior-rear brick chimney rises from the southeast elevation. The façade (northwest) elevation is fenestrated with a single-leaf, paneled wood door (surmounted by a single-light transom) and one-light wood casement windows. A concrete jack arch, with a keystone, finishes each window opening. A one-story, one-bay porch, set on a solid foundation, shelters the primary entrance. The shed roof, covered with asphalt shingles and featuring overhanging eaves, is supported by square wood posts. The northeast (side) elevation is fenestrated with single-light wood casement windows. The rear (southeast) elevation is also pierced by single-light wood casement windows. Each opening on the rear elevation is complemented by a two-course, rowlock brick segmental arch.

A two-story bay, capped by a sloping roof of asphalt shingles, projects from the northeast elevation and was constructed ca. 1975. The northwest elevation of the bay is stuccoed and the northeast elevation is faced with Flemish-bond brick. Visible fenestration consists of one-light wood fixed windows and one-light wood casement windows.

Site Notes:

October 2010: This two-story, single-family rowhouse is located on the southeast side of Tennessee Avenue, N.E. and is set back approximately fifteen feet from the concrete sidewalk. The raised front yard is marked by mature shrubs and foundation plantings and is bounded by a brick wall topped by a metal milled point fence. Brick steps provide access to the property. A wood fence surrounds the backyard of the property.

NOTABLE FEATURES DATA

Component

Feature

EXTERIOR MATERIALS DATA							
Roof Component	Material	Color	Treatment	Source			
Wall Component	Material	Color	Treatment	Source			
Structure Component	Material	Feature		Source			
Materials Notes:							

WINDOW/DOOR/	INTERIOR DATA					
Window Location	Aperture Shape	Туре	Lights	Material		
Door Location	Aperture Shape	Туре	Pamels	Material		
Notable Interior Plar	n(s)		Notable Interior Feature(s)			
Interior Notes:						
PLAN/SURVEY/D	ESIGNATION DATA					
Neighborhood: (Subdivision: Ward/ANC:	Capitol Hill		Historic District(s)			
Zoning: Contributing:			Designation Event(s)			
Survey(s)			Level(s) of Investigation			
Capitol Hill - Phase	e 1D		Permit Research			
			Reconnaissance Survey			
PHOTOS - DIGIT	IZED					
Caption:						

Undisplayable Image Format

Path:	C:\Users\CHRS\Documents\CHI Databases\Capitol Hill Phase 10 St\Database\Pictures\Square 10	D - 11 to 15th
File:	351_Tennessee_Avenue_NE_fa S.JPG	cade_looking_
Date::	Photog:	
Code::	R:	Fr:
Caption		

Path:	Databases\ St\Database	HRS\Docume Capitol Hill P e\Pictures\Sc	hase 1D - quare 1032	11 to 15th - Re-Sized\			
File:	351_Tennes SE.JPG	ennessee_Avenue_NE_facade_looking_ /G					
Date::		Photog:					
Code::			R:	Fr:			

Path:	C:\Users\CHRS\Documer Databases\Capitol Hill Ph St\Database\Pictures\Squ	nase 1D	- 11 to 15th
File:	351_Tennessee_Avenue_ PG	_NE_rea	_looking_N.J
Date::	Photog:	-	_
Code:: Caption:		R:	Fr:

Path:	C:\Users\CHRS\Document Databases\Capitol Hill Pha St\Database\Pictures\Squa	ase 1D	11 to 15th
File:	351_Tennessee_Avenue_I .JPG	NE_side	e_looking_SE
Date::	Photog:		
Code::		R:	Fr:

PHOTOS - B/W OR N	NON-DIGITIZED
-------------------	---------------

Photographer Capt	Date	Frame(s)	e Roll	Photo Code
-------------------	------	----------	--------	------------

MISCELLANEOUS NOTES DATA

Notes:			

PERMIT DATA

Permit Issue [Date	Number	Tvpe		Remarks		
12/16/1908			Build				
Permit Notes:							
BIBLIOGRA	PHIC DATA						
Short Citation				Туре	Date	Remarks	
Bibliographic I	Notes:						
SIGNIFICAN							
Study Unit							
Code	Criteria						

Date	Individual	Action
11/5/2010	Dayton (MSD), Maria	Record Updated
11/5/2010	Dayton (MSD), Maria	Record Created

BASICS DATA

ID Numbe	Number: 1032-0015		Year Built:	1908	Data Source:	Permit
Number	Extended	Street			Quad Type of A	ddress
349		Tennessee A	Venue		NE Current	
Name(s)				Туре о	f Name	
Rowhous	se, 349 Tenn	essee Avenue	e, N.E.	Comm	on	
TaxCode	1 TaxCode2	2 TaxCode3	Туре	Explai	n	
1032/001	5		Square/Lot	Curre	nt	

STATUS/PURPOSE/USE DATA

Resource Type:		Sta	atus Currer	nt: Extant				
Desig. Status: Historic			Qu	ality:				
Purpose:	Rowhouse		Co	ndition:	Good			
Function/Use		Start	Source	Stop	Source	Explain		
Residential (Sin	gle-Family)	1908	Permit			Historic/Current		

CONSTRUCTION DATA

Construction Event	Start	Source	Stop	Source	Cost Source	
Rear Addition	ca. 1980	Site Visit/Map				
Orig Construction	1908	Permit			1000 Permit	
Construction Event	Associa	ation		Associated Name		
Orig Construction	Architect			Beers, A. H.		
Orig Construction	Builder			Hight, C.B.		
Orig Construction	Owner			Dawson, Chris Cox		
Construction Notes:						
One of ten similar dwellin	as constructed f	rom the same	permit (#2	281).		

PEOPLE/EVENTS DATA

Racial Segregation Status:

SETTING/SHAPE/SIZE DATA

Surroundings:	Urban	Cross Reference Notes:	
Streetscape:	Intact		
Relate to Othr Bldgs	: Row (1 of 5)		
Relate to Street:	Raised Front Yard/Setback		
Massing:	Row Building/Front Porch		
Footprint:	Rectangular		
Number Stories:	2		
Bays Wide:	3		
Height:		Outbuilding Type	Contributing Status
Width:	20		
Depth/Length:	28		
SqFt:			
Volume:			
Lot Width			
Lot Depth/Length:		Outbuilding Notes:	
Lot SqFt:			
Acreage:			
Has Driveway:			

STYLE/EXTERIOR DATA

Architectural Style(s)

Classical Revival

Exterior & Architectural Notes:

October 2010: Constructed in 1908 by C.B. Hight, this two-story, three-bay Classical Revival-style single-family rowhouse is one of ten similar dwellings constructed from the same permit (#2281). Set on a solid concrete foundation, this brick dwelling is faced with Flemish-bond brick. A sloping roof caps the building and is accented by a molded metal cornice. An exterior-rear brick chimney rises from the southeast elevation. The façade (northwest) elevation is fenestrated with a single-leaf, paneled wood door with lights (surmounted by a single-light transom) and 1/1, double-hung, vinyl-sash windows. A concrete jack arch, with a keystone, finishes each window opening. A one-story, one-bay porch, set on a solid parged foundation, shelters the primary entrance. The flat roof, featuring overhanging eaves, is supported by Tuscan wood columns. The rear (southeast) elevation is also pierced by 1/1, double-hung, vinyl-sash windows. Each opening on the rear elevation is complemented by a two-course, rowlock brick segmental arch.

A one-story, one-bay addition extends from the rear elevation of the dwelling and was constructed ca. 1980. The woodframe addition is clad with German vinyl siding and is capped by a sloping roof of asphalt shingles. A single-leaf door with lights pierces the southeast elevation.

Site Notes:

October 2010: This two-story, single-family rowhouse is located on the southeast side of Tennessee Avenue, N.E. and is set back approximately fifteen feet from the concrete sidewalk. The raised, grassy front yard is marked by mature shrubs and is bounded by a retaining wall. A metal bow and picket fence surrounds the front yard. A wood fence encloses the backyard of the property.

NOTABLE FEATURES DATA

Cam		+
Com	ווכוכו	em

Feature

EXTERIOR MATERIALS DATA

		Treatment	Source
Material	Color	Treatment	Source
Material	Feature		Source

WINDOW/DOOF	R/INTERIOR DATA				
Window Location	Aperture Shape	Туре	Lights	Material	
Door Location	Aperture Shape	Туре	Pamels	Material	
Notable Interior Pla	an(s)		Notable Interior Feature(s)		
Interior Notes:					
PLAN/SURVEY/	DESIGNATION DATA				
Neighborhood:	Capitol Hill		Historic District(s)		

Subdivision:		
Ward/ANC:		
Zoning:	Designation Event(s)	
Contributing:		
Survey(s)	Level(s) of Investigation	
Capitol Hill - Phase 1D	Permit Research	
	Reconnaissance Survey	

PHOTOS - DIGITIZED

Caption:

Path:	C:\Users\CHRS\Docun Databases\Capitol Hill St\Database\Pictures\\$	Phase 1D	- 11 to 15th
File:	349_Tennessee_Aven E.JPG	ue_NE_faca	ade_looking_
Date::	Photog:		
Code::		R:	Fr:
aption			

Path:	C:\Users\CHRS\Doc Databases\Capitol H St\Database\Picture	lill Phase 1D -	11 to 15th
File:	349_Tennessee_Ave SE.JPG	enue_NE_faca	de_looking_
Date::	Photog:		
Code::		R:	Fr:

Undisplayable Image Format

Path:	Database: St\Databa	CHRS\Docun s\Capitol Hill se\Pictures\\$	Phase 1D - Square 1032	- Re-Sized\				
File:	349_Tenn W.JPG	essee_Aven	ue_NE_rear_	looking_N				
Date::		Photog:						
Code::			R:	Fr:				
РНОТ	OS - B/W (DR NON-DIC	GITIZED					
Photo C	Code	Roll	Frame(s)	Date	e Photog	rapher	Caption	
MISCE		IS NOTES I	DATA					
Notes:								
PERM	IT DATA							
	ssue Date		Number Typ		Remarks			
12/16/1	908		2281 Bui	d				
Permit I	Notes:							
BIBLIC	OGRAPHIC	DATA						
Short C	itation			Туре	Date	Remarks		
Biblioar	aphic Notes	:						
		-						
SIGNI		ΔΤΑ						
Study U								
Code	Crit	eria						

Date	Individual	Action
11/5/2010	Dayton (MSD), Maria	Record Updated
11/5/2010	Dayton (MSD), Maria	Record Created

BASICS DATA

ID Numbe	er: 1032-	0014	Year Built:	1908	Da	ta Source:	Permit
Number	Extended	Street			Qua	d Type of Ad	dress
347		Tennessee A	venue		NE	Current	
Name(s)				Туре о	f Name	e	
Rowhous	se, 347 Tenn	essee Avenue	e, N.E.	Comm	on		
TaxCode1	TaxCode2	2 TaxCode3	Туре	Explai	n		
1032/001	4		Square/Lot	Curre	nt		

STATUS/PURPOSE/USE DATA

Resource Type:	Building		Sta	atus Currer	nt: Extant	
Desig. Status:	Historic		Qu	ality:		
Purpose:	Rowhouse		Co	ndition:	Good	
Function/Use		Start	Source	Stop	Source	Explain
Residential (Sin	ngle-Family)	1908	Permit			Historic/Current

CONSTRUCTION DATA

Construction Event	Start	Source	Stop	Source	Cost Source
Rear Addition	ca. 1995	Site Visit/Map			
Orig Construction	1908	Permit			1000 Permit
Construction Event	Association			Associated Name	
Orig Construction	Architect			Beers, A. H.	
Orig Construction	Builde	r		Hight, C.B.	
Orig Construction	Owner			Dawson, Chris Cox	
Construction Notes:					
One of ten similar dwellin	as constructed f	rom the same	permit (#2	281).	

PEOPLE/EVENTS DATA

Racial Segregation Status:

SETTING/SHAPE/SIZE DATA

Surroundings:	Urban	Cross Reference Notes:	
Streetscape:	Intact		
Relate to Othr Bldgs	🗄 Row (1 of 5)		
Relate to Street:	Raised Front Yard/Setback		
Massing:	Row Building/Front Porch		
Footprint:	Rectangular		
Number Stories:	2		
Bays Wide:	3		
Height:		Outbuilding Type	Contributing Status
Width:	20		
Depth/Length:	28		
SqFt:			
Volume:			
Lot Width			
Lot Depth/Length:		Outbuilding Notes:	
Lot SqFt:			
Acreage:			
Has Driveway:			

STYLE/EXTERIOR DATA

Architectural Style(s)

Classical Revival

Exterior & Architectural Notes:

October 2010: Constructed in 1908 by C.B. Hight, this two-story, three-bay Classical Revival-style single-family rowhouse is one of ten similar dwellings constructed from the same permit (#2281). Set on a solid concrete foundation, this brick dwelling is faced with Flemish-bond brick. A sloping roof caps the building and is accented by a molded metal cornice. An exterior-rear brick chimney rises from the southeast elevation. The façade (northwest) elevation is fenestrated with a single-leaf, paneled wood door with lights (surmounted by a single-light transom) and 1/1, double-hung, vinyl-sash windows. A concrete jack arch, with a keystone, finishes each window opening. A one-story, full-width porch spans the façade and is set on a solid brick foundation. The flat roof, featuring overhanging eaves, is supported by brick posts set upon brick pedestals. Metal balusters finish the porch.

A two-story, full-width addition is located on the rear (southeast) elevation and was constructed ca. 1995. The woodframe addition is clad with vinyl siding and is capped by a sloping roof with overhanging eaves. Visible fenestration consists of a single-leaf, paneled door with lights, paired 1/1, double-hung, vinyl-sash windows with false 4/4 vinyl muntins, and 1/1, double-hung, vinyl-sash windows with false 6/6 vinyl muntins.

Site Notes:

October 2010: This two-story, single-family rowhouse is located on the southeast side of Tennessee Avenue, N.E. and is set back approximately fifteen feet from the concrete sidewalk. The raised front yard is marked by mature shrubs and is bounded by a stone retaining wall. A concrete walkway provides access to the property from the public sidewalk. A wood fence surrounds the backyard of the property.

NOTABLE FEATURES DATA

Com	non	ont
COIII	μυπ	en

Feature

EXTERIOR MATERIALS DATA

Material	Color	Treatment	Source	
Material	Color	Treatment	Source	
Material	Feature		Source	
	Material	Material Color	Material Color Treatment	Material Color Treatment Source

WINDOW/DOOR	/INTERIOR DATA				
Window Location	Aperture Shape	Туре	Lights	Material	
Door Location	Aperture Shape	Туре	Pamels	Material	
Notable Interior Plan(s)		Notable Interior Feature(s)			
Interior Notes:					
PLAN/SURVEY/	DESIGNATION DATA				
Neighborhood:	Capitol Hill		Historic District(s)		

	Reconnaissance Survey	
Capitol Hill - Phase 1D	Permit Research	
Survey(s)	Level(s) of Investigation	
Contributing:		
Zoning:	Designation Event(s)	
Ward/ANC:		
Subdivision:		

PHOTOS - DIGITIZED

Caption:

Path:	Database	CHRS\Docume s\Capitol Hill P ise\Pictures\Sq	hase 1D -	· 11 to 15th
File:	347_Tenn E.JPG	essee_Avenue	e_NE_faca	ide_looking_
Date::		Photog:		
Code::			R:	Fr:
Caption:	:			

Path:	C:\Users\CHRS\Docum Databases\Capitol Hill St\Database\Pictures\S	Phase 1D -	11 to 15th
File:	347_Tennessee_Avenu S.JPG	ie_NE_faca	de_looking_
Date::	Photog:		
Code::		R:	Fr:

Undisplayable Image Format

Path:	Databases	Capitol Hi	Iments\CHRS III Phase 1D - 11 \\Square 1032 - F					
File:			nue_NE_rear_lo					
Date::		Photog:						
Code::			R:	Fr:				
PHOT	OS - B/W O	R NON-D	IGITIZED					
Photo (Code	Roll	Frame(s)	Date	Photogra	pher	Caption	
MISCE	ELLANEOU	S NOTES	DATA					
Notes:								
PERM	IT DATA							
Permit	Issue Date		Number Type		Remarks			
12/16/1	908		2281 Build					
Permit	Notes:							
BIBLI	OGRAPHIC	DATA						
Short C				Туре	Date	Remarks		
Bibliogr	aphic Notes:							
SIGNI	FICANCE D	ΑΤΑ						
Study L	Jnit							
Code	Crite	eria						

Date	Individual	Action
11/5/2010	Dayton (MSD), Maria	Record Updated
11/5/2010	Dayton (MSD), Maria	Record Created

ID Number: 1032-0013

BASICS DATA

ID Numbe	ID Number: 1032-0013		Year Built:	1908	Data Source:	Permit
Number	Extended	Street		Q	uad Type of Ad	ldress
345		Tennessee /	Avenue	Ν	E Current	
Name(s)				Type of Na	me	
Rowhous	e, 345 Tenn	essee Avenu	e, N.E.	Common		
TaxCode1	TaxCode2	TaxCode3	Туре	Explain		
1032/0013	5		Square/Lot	Current		

STATUS/PURPOSE/USE DATA

Resource Type:	Building		Sta	atus Currer	nt: Extant	
Desig. Status:	Historic		Qu	ality:		
Purpose:	Rowhouse		Co	ndition:	Good	
Function/Use		Start	Source	Stop	Source	Explain
Residential (Sir	ngle-Family)	1908	Permit			Historic/Current

CONSTRUCTION DATA

Construction Event	Start	Source	Stop	Source	Cost Source	
Orig Construction	1908	Permit			1000 Permit	
Construction Event	Asso	ciation		Associated	Name	
Orig Construction	Archi	itect		Beers, A. H	•	
Orig Construction	Build	ler		Hight, C.B.		
Orig Construction	Owne	er		Dawson, C	hris Cox	
Construction Notes:						
One of ten similar dwellin	gs constructed	I from the sam	e permit (#2	281).		

PEOPLE/EVENTS DATA

Racial Segregation Status:

SETTING/SHAPE/SIZE DATA

Surroundings: Streetscape:	Urban	Cross Refere	nce Notes:
Relate to Othr Bldgs	Intact		
Relate to Street:	Raised Front Yard/Setback		
Massing:	Row Building/Front Porch		
Footprint:	Rectangular		
Number Stories:	2		
Bays Wide:	3	<u>.</u>	
Height:		Outbuilding Type	Contributing Status
Width:	20		
Depth/Length:	28		
SqFt:			
Volume:			
Lot Width			
Lot Depth/Length:		Outbuilding Notes:	
Lot SqFt:			
Acreage:			
Has Driveway:			

Tuesday, June 25, 2013

STYLE/EXTERIOR DATA

Architectural Style(s)

Classical Revival

Exterior & Architectural Notes:

October 2010: Constructed in 1908 by C.B. Hight, this two-story, three-bay Classical Revival-style single-family rowhouse is one of ten similar dwellings constructed from the same permit (#2281). Set on a solid concrete foundation, this brick dwelling is faced with Flemish-bond brick. A sloping roof caps the building and is accented by a molded metal cornice. An exterior-rear brick chimney rises from the southeast elevation. The façade (northwest) elevation is fenestrated with a replacement, single-leaf, paneled wood door with lights (surmounted by a single-light transom), paired one-light vinyl sliding windows, and 1/1, double-hung, vinyl-sash windows. A concrete jack arch, with a keystone, finishes each window opening. A one-story, one-bay porch shelters the primary entrance and is set on a brick pier foundation. The flat roof, featuring overhanging eaves, is supported by metal filigree posts. Metal balusters finish the porch. The rear (southeast) elevation is fenestrated with 1/1, double-hung, vinyl-sash windows. Each opening is accented by a two-course, rowlock brick segmental arch.

A two-story, enclosed porch extends from the rear elevation of the dwelling and is capped by a sloping roof. The woodframe porch is clad with German vinyl siding and is fenestrated with a single-leaf, paneled door with lights and 1/1, double-hung, vinyl-sash windows.

Site Notes:

October 2010: This two-story, single-family rowhouse is located on the southeast side of Tennessee Avenue, N.E. and is set back approximately fifteen feet from the concrete sidewalk. The raised front yard is marked by mature shrubs and is bounded by a stone retaining wall. A metal chain-link fence surrounds the yard. A wood fence surrounds the backyard.

NOTABLE FEATURES DATA

Component		Feature				
EXTERIOR MATE	RIALS DATA					
Roof Component	Material	Color	Treatment	Source		
Wall Component	Material	Color	Treatment	Source		
Structure Componen	nt Material	Feature		Source		
Materials Notes:						
WINDOW/DOOR/I	INTERIOR DATA					
Window Location	Aperture Shape	Туре	L	ights	Material	
Door Location	Aperture Shape	Туре	Ρ	amels	Material	
Notable Interior Plan	(s)		Notable Interior I	Feature(s)		
Interior Notes:]
PLAN/SURVEY/D	ESIGNATION DA	ATA				
Subdivision:	Capitol Hill		Historic District(s	5)		
Ward/ANC: Zoning:			Designation Eve	nt(s)		

Tuesday, June 25, 2013

Contributing:

Survey(s)

Capitol Hill - Phase 1D

Level(s) of Investigation

Permit Research Reconnaissance Survey

PHOTOS - DIGITIZED

Caption:

Path:	Databas	\CHRS\Docum es\Capitol Hill I ase\Pictures\S	Phase 1D - 1				
File:		nessee_Avenue					
Date:: Code::		Photog:	R:	Fr:			
Code	:		κ.	ГІ.			
Path:	Databas	\CHRS\Docum es\Capitol Hill I ase\Pictures\S	Phase 1D - 1				
File:		nessee_Avenu	-				
Date:: Code::		Photog:	R:	Fr:			
Caption	:						
Path:	Databas	\CHRS\Docum es\Capitol Hill I ase\Pictures\S	Phase 1D - 1				
File:		nessee_Avenu	-				
Date:: Code::		Photog:	R:	Fr:			
рното	DS - B/W	OR NON-DIG	ITIZED				
Photo C		Roll	Frame(s)	Date	Photographer	Caption	
MICOL			A.T.A				
	LLANEO	US NOTES D					
Notes:							
<u> </u>							
PERMI	T DATA						

Permit Issue Date	Number	Туре		Remarks			
12/16/1809	2281	Build					-
Permit Notes:]
BIBLIOGRAPHIC DATA							
Short Citation			Туре	Date	Remarks		-
Bibliographic Notes:]
SIGNIFICANCE DATA							
Study Unit							
Code Criteria						-	

Date	Individual	Action
11/5/2010	Dayton (MSD), Maria	Record Updated
11/5/2010	Dayton (MSD), Maria	Record Created

ID Number: 1032-0012

BASICS DATA

ID Numbe	r: 1032-	0012	Year Built:	1908	Data Source:	Permit
Number	Extended	Street		Q	uad Type of Ac	ldress
343		Tennessee /	Avenue	N	E Current	
Name(s)				Type of Na	ime	
Rowhous	e, 343 Tenn	essee Avenu	e, N.E.	Common		
TaxCode1	TaxCode2	TaxCode3	Туре	Explain		
1032/0012	2		Square/Lot	Current		

STATUS/PURPOSE/USE DATA

Resource Type:	Building		nt: Extant			
Desig. Status:	Historic	Quality:				
Purpose:	Rowhouse		Condition: Good			
Function/Use		Start	Source	Stop	Source	Explain
Residential (Sir	ngle-Family)	1908	Permit			Historic/Current

CONSTRUCTION DATA

Construction Event	Start	Source	Stop	Source	Cost Source	
Orig Construction	1908	Permit			1000 Permit	
Construction Event	Asso	ciation		Associated	Name	
Orig Construction	Archi	itect		Beers, A. H	•	
Orig Construction	Build	ler		Hight, C.B.		
Orig Construction	Owne	er		Dawson, C	hris Cox	
Construction Notes:						
One of ten similar dwellin	gs constructed	I from the sam	e permit (#2	281).		

PEOPLE/EVENTS DATA

Racial Segregation Status:

SETTING/SHAPE/SIZE DATA

Surroundings:	Urban		Cross Reference N	Notes:	
Streetscape:	Intact				
Relate to Othr Bldgs:	Row End (1 of 5)				
Relate to Street:	Raised Front Yard/Setback	۲.			
Massing:	Row Building/Front Porch				
Footprint:	Rectangular				
Number Stories:	2				
Bays Wide:	3				
Height:		Outbuild	ling Type	Contributing Status	
Width:	20				
Depth/Length:	28				
SqFt:					
Volume:					
Lot Width					
Lot Depth/Length:		Outbuild	ling Notes:		
Lot SqFt:					
Acreage:					
Has Driveway:					

Tuesday, June 25, 2013

STYLE/EXTERIOR DATA

Architectural Style(s)

Classical Revival

Exterior & Architectural Notes:

October 2010: Constructed in 1908 by C.B. Hight, this two-story, three-bay Classical Revival-style single-family rowhouse is one of ten similar dwellings constructed from the same permit (#2281). Set on a solid concrete foundation, this brick dwelling is faced with Flemish-bond brick. A sloping roof caps the building and is accented by a molded metal cornice. An exterior-rear brick chimney rises from the southeast elevation. The façade (northwest) elevation is fenestrated with a single-leaf, paneled wood door with lights (surmounted by a single-light transom) and 1/1, double-hung, vinyl-sash windows. A concrete jack arch, with a keystone, finishes each window opening. A one-story, full-width porch shelters the primary entrance and is set on a brick pier foundation with decorative concrete block infill. The flat roof, featuring overhanging eaves, is supported by brick posts set upon brick pedestals. Metal balusters finish the porch. The rear (southeast) elevation is fenestrated with 1/1, double-hung, vinyl-sash windows. Each opening is accented by a two-course, rowlock brick segmental arch.

A one-story, enclosed porch, set on a brick pier foundation, extends from the rear elevation of the dwelling. A sloping roof caps the enclosed porch, which is fenestrated with a single-leaf door and paired, one-light vinyl sliding windows.

Site Notes:

October 2010: This two-story, single-family rowhouse is located on the southeast side of Tennessee Avenue, N.E. and is set back approximately fifteen feet from the concrete sidewalk. The raised, grassy front yard is marked by mature shrubs and is surrounded by a stone retaining wall. A metal chain-link fence encloses the front yard. A concrete walkway provides access to the property from the public sidewalk. A metal chain-link fence surrounds the backyard.

NOTABLE FEATURES DATA

Component	Fea	ature				
EXTERIOR MATE	RIALS DATA					
Roof Component	Material	Color	Treatment	Source		
Wall Component	Material	Color	Treatment	Source		
Structure Componen	t Material	Feature		Source		
Materials Notes:						
WINDOW/DOOR/I	NTERIOR DATA					
Window Location	Aperture Shape	Туре	Lig	phts	Material	
Door Location	Aperture Shape	Туре	Pa	mels	Material	
Notable Interior Plan	(s)		Notable Interior Fe	eature(s)		
Interior Notes:						
PLAN/SURVEY/D	ESIGNATION DATA					
Subdivision:	apitol Hill		Historic District(s)			
Ward/ANC: Zoning:			Designation Event	t(s)		

Tuesday, June 25, 2013

Contributing:

Survey(s)

Capitol Hill - Phase 1D

Level(s) of Investigation

Permit Research Reconnaissance Survey

PHOTOS - DIGITIZED

Caption:

Path:	Database	CHRS\Docum s\Capitol Hill se\Pictures\S	Phase 1D - 1				
File:		essee_Avenu	-				
Date::		Photog:					
Code::			R:	Fr:			
Caption	:						
Path:	Database	CHRS\Docum s\Capitol Hill se\Pictures\S	Phase 1D - 1				
File:		essee_Avenu	-				
Date:: Code::		Photog:	R:	Fr:			
Caption	:						
Path:	Database	CHRS\Docum s\Capitol Hill se\Pictures\S	Phase 1D - 1				
File:		essee_Avenu	-				
Date::		Photog:					
Code::			R:	Fr:			
рното)S - B/W (DR NON-DIG	ITIZED				
Photo C		Roll	Frame(s)	Date	Photographer	Caption	
MISCE	LLANEOU	IS NOTES D	ΑΤΑ				
Notes:							
PERMI	T DATA						

Permit Issue Date	Number	Туре		Remarks			
12/16/1908	2281	Build					
Permit Notes:						 	
BIBLIOGRAPHIC DAT	A						
Short Citation			Туре	Date	Remarks		_
Bibliographic Notes:							
SIGNIFICANCE DATA							
Study Unit							
Code Criteria							

Date	Individual	Action
11/5/2010	Dayton (MSD), Maria	Record Updated
11/5/2010	Dayton (MSD), Maria	Record Created

ID Number: 1032-0056

BASICS DATA

ID Numbe	er: 1032-	0056	Year Built:	1916 Da	ata Source:	Permit
Number	Extended	Street		Qua	d Type of Ad	dress
333		Tennessee /	Avenue	NE	Current	
Name(s)				Type of Name	е	
Rowhous	se, 333 Tenn	essee Avenu	e, N.E.	Common		
TaxCode	1 TaxCode2	2 TaxCode3	Туре	Explain		
1032/005	6		Square/Lot	Current		

STATUS/PURPOSE/USE DATA

	source Type: Building			Status Current: Extant				
Desig. Status:	Historic		Qu	ality:				
Purpose:	Rowhouse		Co	ndition:	Fair			
Function/Use		Start	Source	Stop	Source	Explain		
Residential (Sin	gle-Family)	1916	Permit			Historic/Current		

CONSTRUCTION DATA

Construction Event	Start	Source	Stop	Source	Cost Source	
Rear Addition	ca. 2005					
Orig Construction	1916	Permit			2500 Permit	
Construction Event	Asso	ciation		Associated Name		
Orig Construction	Archi	Architect		Landvoight, A.E.		
Orig Construction	Build	ler		Kite, Harry A.		
Orig Construction	Owne	er		Kite, Harry A.		
Construction Notes:						
One of seven similar dwe	ellings construc	ted from the s	same permit	(#3290).		

PEOPLE/EVENTS DATA

Racial Segregation Status:

SETTING/SHAPE/SIZE DATA

Surroundings:	Urban	Cro	ss Reference Notes:	
Streetscape:	Intact			
Relate to Othr Bldgs:	Row End (1 of 7)			
Relate to Street:	Raised Front Yard/Setback	C I		
Massing:	Row Building/Front Porch			
Footprint:	Rectangular			
Number Stories:	2			
Bays Wide:	2			
Height:		Outbuilding	Туре	Contributing Status
Width:	18	Garage		
Depth/Length:	30			
SqFt:				
Volume:				
Lot Width				
Lot Depth/Length:		Outbuilding	Notes:	
Lot SqFt:		October 20	10: A one-story, one-b	ay garage, constructed ca.
Acreage:				dwelling. The wood-frame
Has Driveway:		• •	lad with plywood and etal door pierces the s	is capped by a sloping roof. A outheast elevation.

STYLE/EXTERIOR DATA

Architectural Style(s)

Classical Revival

Exterior & Architectural Notes:

October 2010: Constructed in 1916 by Harry A. Kite, this two-story, two-bay Classical Revival-style single-family rowhouse is one of seven similar dwellings constructed from the same permit (#3290). Set on a solid concrete foundation, this brick dwelling is faced with Flemish-bond brick. A basketweave-bond brick stringcourse spans the façade above the first story openings and a soldier brick stringcourse spans the façade above the first story openings and a soldier brick stringcourse spans the façade above the second story openings. A sloping roof caps the building and is fronted along the façade by a false mansard roof of slate shingles. A molded metal cornice with block modillions finishes the roof. A pedimented, blind dormer marks the false mansard roof. An exterior-rear brick chimney rises from the southeast elevation and has a plain cap. The façade (northwest elevation) is fenestrated with a single-leaf, paneled wood door with lights (surmounted by a blind transom) and paired and triple 1/1, double-hung, vinyl-sash windows. A stoop extends from the façade of the dwelling and is set on a pier foundation.

A two-story addition extends from the rear (southeast) elevation of the dwelling and was constructed ca. 2005. The woodframe addition is clad with Hardieplank siding and is fenestrated with a single-leaf door with lights and single and paired 1/1, double-hung, vinyl-sash windows.

Site Notes:

October 2010: This two-story, single-family rowhouse is located on the southeast side of Tennessee Avenue, N.E. and is set back approximately fifteen feet from the concrete sidewalk. The raised, grassy front yard is marked by mature shrubs and is bounded by a stone retaining wall. A metal chain-link fence surrounds the front yard of the property, which is accessed via a concrete walkway.

NOTABLE FEATURES DATA

Com	nonont	
COIII	ponent	

Feature

EXTERIOR MATERIALS DATA

Roof Component	Material	Color	Treatment	Source	
Wall Component	Material	Color	Treatment	Source	
Structure Component	Material	Feature		Source	
Materials Notes:					

WINDOW/DOO	R/INTERIOR DATA				
Window Location	Aperture Shape	Туре	Lights	Material	
Door Location	Aperture Shape	Туре	Pamels	Material	
Notable Interior P	lan(s)		Notable Interior Feature(s)		
Interior Notes:					
PLAN/SURVEY	/DESIGNATION DATA				
Neighborhood:	Capitol Hill		Historic District(s)		
Subdivision: Ward/ANC:					
Zoning:			Designation Event(s)		

Contributing:

Survey(s)

Capitol Hill - Phase 1D

Level(s) of Investigation Permit Research

Reconnaissance Survey

PHOTOS - DIGITIZED

Caption:

Path:	C:\Users\CHRS\Doc Databases\Capitol H St\Database\Picture	lill Phase 1D	- 11 to 15th
File:	333_Tennessee_Ave SSE.JPG	enue_NE_faca	ade_looking_
Date::	Photog:		
Code::		R:	Fr:

Path:	Databases\ St\Databas	Capitol Hill e\Pictures\	nents\CHRS Phase 1D - 11 Square 1032 - F	Re-Sized\				
File:	333_Tenne W.JPG	ssee_Aven	ue_NE_rear_lo	oking_NN				
Date::		Photog:						
Code::			R:	Fr:				
РНОТС	DS - B/W OI	R NON-DIG	GITIZED					
Photo C	ode	Roll	Frame(s)	Date	Photogr	apher	Caption	
MISCE	LLANEOUS	S NOTES [DATA					
Notes:								
PERM	T DATA							
Permit I	ssue Date	I	Number Type		Remarks			
02/01/1	916		3290 Build					
Permit I	Notes:							
BIBLIC	GRAPHIC	DATA						
Short C	itation			Туре	Date	Remarks		_
Bibliogra	aphic Notes:							
SIGNI		ATA						
Study U	nit							
Code	Crite	ria					_	

Date	Individual	Action
11/5/2010	Dayton (MSD), Maria	Record Updated
11/5/2010	Dayton (MSD), Maria	Record Created

ID Number: 1032-0055

BASICS DATA

ID Numbe	r: 1032-	0055	Year Built:	1916	Data	a Source:	Permit
Number	Extended	Street			Quad	Type of Ad	dress
331		Tennessee /	Avenue		NE	Current	
Name(s)				Type of	Name		
Rowhous	e, 331 Tenn	essee Avenue	e, N.E.	Commo	on		
TaxCode1	TaxCode2	TaxCode3	Туре	Explain	1		
1032/0055	5		Square/Lot	Curren	t		

STATUS/PURPOSE/USE DATA

Resource Type:	Building		Sta	Status Current: Extant				
Desig. Status:	tus: Historic Rowhouse			Quality: Condition: Good				
Purpose:								
Function/Use		Start	Source	Stop	Source	Explain		
Residential (Sin	gle-Family)	1916	Permit			Historic/Current		

CONSTRUCTION DATA

Construction Event	Start	Source	Stop	Source	Cost Source	
Orig Construction	1916	Permit			2500 Permit	
Construction Event	Association		Associated Name			
Orig Construction	Architect			Landvoight, A.E.		
Orig Construction	Build	Builder		Kite, Harry A.		
Orig Construction	Owne	Owner		Kite, Harry A.		
Construction Notes:						
One of seven similar dwe	llings construc	ted from the s	ame permit	(#3290).		

PEOPLE/EVENTS DATA

Racial Segregation Status:

SETTING/SHAPE/SIZE DATA

Surroundings:	Urban	(Cross Reference N	lotes:
Streetscape:	Intact	Γ		
Relate to Othr Bldgs:	Row (1 of 7)			
Relate to Street:	Raised Front Yard/Setback	(
Massing:	Row Building/Front Porch			
Footprint:	Rectangular			
Number Stories:	2			
Bays Wide:	2	Ľ		
Height:		Outbuildi	ing Type	Contributing Status
Width:	18			
Depth/Length:	30			
SqFt:				
Volume:				
Lot Width				
Lot Depth/Length:		Outbuildi	ing Notes:	
Lot SqFt:				
Acreage:				
Has Driveway:]			

Architectural Style(s)

Classical Revival

Exterior & Architectural Notes:

October 2010: Constructed in 1916 by Harry A. Kite, this two-story, two-bay Classical Revival-style single-family rowhouse is one of seven similar dwellings constructed from the same permit (#3290). Set on a solid concrete foundation, this brick dwelling is faced with Flemish-bond brick. A basketweave-bond brick stringcourse spans the façade above the first story openings and a soldier brick stringcourse spans the façade above the second story openings. A sloping roof caps the building and is fronted along the façade by a false mansard roof of slate shingles. A molded metal cornice with block modillions finishes the roof. A pedimented, blind dormer marks the false mansard roof. An exterior-rear brick chimney rises from the southeast elevation and has a plain cap. The façade (northwest elevation) is fenestrated with a single-leaf, wood-frame glass door (surmounted by a single-light transom) and paired and triple 1/1, double-hung, vinyl-sash windows. A one-story, two-bay porch shelters the primary entrance and is set on a brick pier foundation. The metal awning roof is supported by metal filigree posts. Metal balusters finish the porch.

A two-story, full-width addition is located on the rear (southeast) elevation and was constructed ca. 2000. The addition is faced with stretcher-bond brick and is capped by a sloping roof. Visible fenestration consists of a single-leaf, paneled wood door with lights and paired 1/1, double-hung, vinyl-sash windows with false 6/6 vinyl muntins. A fanlight surmounts the first story window opening.

Site Notes:

October 2010: This two-story, single-family rowhouse is located on the southeast side of Tennessee Avenue, N.E. and is set back approximately fifteen feet from the concrete sidewalk. The raised, grassy front yard is marked by mature shrubs and is surrounded by a stone retaining wall that is topped by a metal milled point fence. Brick steps provide access to the property. A wood fence surrounds the backyard.

NOTABLE FEATURES DATA

Feature

EXTERIOR MATERIALS DATA

Roof Component	Material	Color	Treatment	Source		
Wall Component	Material	Color	Treatment	Source		
Structure Component	Material	Feature		Source		
Materials Notes:						
WINDOW/DOOR/IN	TERIOR DATA					
Window Location	Aperture Shape	Туре	Li	ghts	Material	
Door Location	Aperture Shape	Туре	Pa	amels	Material	
Notable Interior Plan(5)		Notable Interior F	Feature(s)		
Interior Notes:						
PLAN/SURVEY/DE	SIGNATION DATA					
Neighborhood: Ca	apitol Hill		Historic District(s)		

Subdivision:

Ward/ANC:		
Zoning:	Designation Event(s)	
Contributing:		
Survey(s)	Level(s) of Investigation	
Capitol Hill - Phase 1D	Permit Research	
	Reconnaissance Survey	

PHOTOS - DIGITIZED

Caption:

Path:	C:\Users\CHRS\Documents\CHRS Databases\Capitol Hill Phase 1D - 11 to 15th St\Database\Pictures\Square 1032 - Re-Sized\
File:	331_Tennessee_Avenue_NE_facade_looking_ E.JPG
Date::	Photog:
Code::	R: Fr:
Caption	
Path:	C:\Users\CHRS\Documents\CHRS Databases\Capitol Hill Phase 1D - 11 to 15th St\Database\Pictures\Square 1032 - Re-Sized\
File:	331_Tennessee_Avenue_NE_facade_looking_

	S.JPG	-	_	_	-	U_
Date::		Photog:				
Code::				R:	Fr:	

Caption:

Path:	C:\Users\CHRS\Document Databases\Capitol Hill Pha St\Database\Pictures\Squa	ase 1D - 1 are 1032 -	Re-Sized	
File:	331_Tennessee_Avenue_N W.JPG	NE_rear_l	ooking_N	
Date::	Photog:			
Code::		R:	Fr:	

PHOTOS - B/W OR NON-DIGITIZED

Photo Code

Roll Frame(s)

Photographer

Date

Caption

MISCELLANEOUS NOTES DATA

Notes:

PERMIT DATA					
Permit Issue Date	Number	Туре	Remarks		
02/01/1916	3290	Build			
Permit Notes:					_
BIBLIOGRAPHIC DAT	A				
Short Citation		Туре	Date	Remarks	_
Bibliographic Notes:					 7
SIGNIFICANCE DATA					
Study Unit					
Code Criteria					

Date	Individual	Action
11/5/2010	Dayton (MSD), Maria	Record Updated
11/5/2010	Dayton (MSD), Maria	Record Created

ID Number: 1032-0054

BASICS DATA

ID Numbe	er: 1032-	0054	Year Built:	1916	Data Source:	Permit
Number	Extended	Street			Quad Type of Ad	ldress
329		Tennessee A	Avenue		NE Current	
Name(s)				Type of	Name	
Rowhous	e, 329 Tenn	essee Avenue	e, N.E.	Commo	n	
TaxCode1	TaxCode2	TaxCode3	Туре	Explain		
1032/0054	4		Square/Lot	Curren	t	

STATUS/PURPOSE/USE DATA

Resource Type:	Building		Sta	atus Currer	nt: Extant	
Desig. Status:	Historic		Qu	ality:		
Purpose:	Rowhouse		Co	ndition:	Good	
Function/Use		Start	Source	Stop	Source	Explain
Residential (Sir	ngle-Family)	1916	Permit			Historic/Current

CONSTRUCTION DATA

Construction Event	Start	Source	Stop	Source	Cost Source	
Orig Construction	1916	Permit			2500 Permit	
Construction Event	Association		Associated Name			
Orig Construction	Arch	itect		Landvoigh	t, A.E.	
Orig Construction	Build	Builder		Kite, Harry A.		
Orig Construction	Owne	er		Kite, Harry	Α.	
Construction Notes:						
One of seven similar dwe	llings construc	ted from the s	ame permit	(#3290).		

PEOPLE/EVENTS DATA

Racial Segregation Status:

SETTING/SHAPE/SIZE DATA

Surroundings: Streetscape:	Urban Intact	(L	Cross Reference N	Notes:
Relate to Othr Bldgs				
Relate to Street:	Raised Front Yard/Setback	ι .		
Massing:	Row Building/Front Porch			
Footprint:	Rectangular			
Number Stories:	2			
Bays Wide:	2	L		
Height:		Outbuildi	ng Type	Contributing Status
Width:	18			
Depth/Length:	30			
SqFt:				
Volume:				
Lot Width				
Lot Depth/Length:		Outbuildi	ng Notes:	
Lot SqFt:				
Acreage:				
Has Driveway:				

Tuesday, June 25, 2013

Architectural Style(s)

Classical Revival

Exterior & Architectural Notes:

October 2010: Constructed in 1916 by Harry A. Kite, this two-story, two-bay Classical Revival-style single-family rowhouse is one of seven similar dwellings constructed from the same permit (#3290). Set on a solid concrete foundation, this brick dwelling is faced with Flemish-bond brick. A basketweave-bond brick stringcourse spans the façade above the first story openings and a soldier brick stringcourse spans the façade above the second story openings. A sloping roof caps the building and is fronted along the façade by a false mansard roof of slate shingles. A molded metal cornice with block modillions finishes the roof. A pedimented dormer marks the false mansard roof. An exterior-rear brick chimney rises from the southeast elevation and has a plain cap. The façade (northwest elevation) is fenestrated with a single-leaf, paneled wood door with lights (surmounted by a single-light transom) and paired and triple 1/1, double-hung, vinyl-sash windows. A one-story, full-width porch spans the façade and is set on a brick pier foundation with decorative concrete block infill. The flat roof, featuring overhanging eaves, is supported by brick posts set upon brick pedestals.

A two-story, full-width enclosed porch, capped by a sloping roof, is located on the rear (southeast) elevation of the dwelling. The wood-frame enclosed porch is clad with German vinyl siding and is fenestrated with sliding glass doors and 1/1, double-hung, vinyl-sash windows.

Site Notes:

October 2010: This two-story, single-family rowhouse is located on the southeast side of Tennessee Avenue, N.E. and is set back approximately fifteen feet from the concrete sidewalk. The raised, grassy front yard is marked by mature shrubs and is bounded by a retaining wall. A metal chain-link fence surrounds the front yard of the property. A concrete walkway provides access to the property from the public sidewalk. A wood fence surrounds the backyard of the property.

NOTABLE FEATURES DATA

|--|

EXTERIOR MATERIALS DATA

Roof Component	Material	Color	Treatment	Source		
Wall Component	Material	Color	Treatment	Source		
Structure Component	Material	Feature		Source		
Materials Notes:						
WINDOW/DOOR/IN	TERIOR DATA					
Window Location	Aperture Shape	Туре	Li	ghts	Material	
Door Location	Aperture Shape	Туре	Pa	amels	Material	
Notable Interior Plan(5)		Notable Interior F	Feature(s)		
Interior Notes:						
PLAN/SURVEY/DE	SIGNATION DATA					
Neighborhood: Ca	apitol Hill		Historic District(s)		

Subdivision:

Ward/ANC:		
Zoning:	Designation Event(s)	
Contributing:		
Survey(s)	Level(s) of Investigation	
Capitol Hill - Phase 1D	Permit Research	
	Reconnaissance Survey	

PHOTOS - DIGITIZED

Caption:

Path:	C:\Users\CHRS\Documents\CHRS Databases\Capitol Hill Phase 1D - 11 to 15th
File:	St\Database\Pictures\Square 1032 - Re-Sized\ 329_Tennessee_Avenue_NE_facade_looking_
THE.	E.JPG
Date::	Photog:
Code::	R: Fr:
Path:	C:\Users\CHRS\Documents\CHRS Databases\Capitol Hill Phase 1D - 11 to 15th
File	St\Database\Pictures\Square 1032 - Re-Sized\
File:	329_Tennessee_Avenue_NE_facade_looking_ SSE.JPG
Date::	Photog:

Date::	Photog:		
Code::		R:	Fr:

Caption:

Path:	C:\Users\CHRS\Document Databases\Capitol Hill Pha St\Database\Pictures\Squa	ase 1D - 1 are 1032 ·	Re-Sized
File:	329_Tennessee_Avenue_N W.JPG	NE_rear_l	ooking_N
Date::	Photog:		
Code::		R:	Fr:

PHOTOS - B/W OR NON-DIGITIZED

Photo Code

Roll Frame(s)

Photographer

Date

Caption

MISCELLANEOUS NOTES DATA

Notes:

PERMIT DATA					
Permit Issue Date	Number	Туре	Remarks		
02/01/1916	3290	Build			
Permit Notes:					_
BIBLIOGRAPHIC DAT	A				
Short Citation		Туре	Date	Remarks	_
Bibliographic Notes:					 7
SIGNIFICANCE DATA					
Study Unit					
Code Criteria					

Date	Individual	Action
11/5/2010	Dayton (MSD), Maria	Record Updated
11/5/2010	Dayton (MSD), Maria	Record Created

ID Number: 1032-0053

BASICS DATA

ID Numbe	r: 1032-	0053	Year Built:	1916	Data Source:	Permit
Number	Extended	Street			Quad Type of Ad	dress
327		Tennessee /	Avenue		NE Current	
Name(s)				Туре о	f Name	
Rowhous	e, 327 Tenn	essee Avenue	e, N.E.	Comm	on	
TaxCode1	TaxCode2	2 TaxCode3	Туре	Explai	n	
1032/0053	3		Square/Lot	Curre	nt	

STATUS/PURPOSE/USE DATA

Resource Type:	Building		Sta	atus Currer	nt: Extant	
Desig. Status:	Historic		Qu	ality:		
Purpose:	Rowhouse		Co	ndition:	Good	
Function/Use		Start	Source	Stop	Source	Explain
Residential (Sir	ngle-Family)	1916	Permit			Historic/Current

CONSTRUCTION DATA

Construction Event	Start	Source	Stop	Source	Cost Source	
Orig Construction	1916	Permit			2500 Permit	
Construction Event	Asso	ciation		Associated	Name	
Drig Construction	Archi	tect		Landvoigh	t, A.E.	
Drig Construction	Build	er		Kite, Harry	Α.	
orig Construction	Owne	er		Kite, Harry	A.	
onstruction Notes:						
One of seven similar dwe	llings construc	ted from the s	ame permit	(#3290).		

PEOPLE/EVENTS DATA

Racial Segregation Status:

SETTING/SHAPE/SIZE DATA

Surroundings:	Urban		Cross Reference Notes:	
Streetscape: Relate to Othr Bldgs:	Intact			
Relate to Street:	Row (1 of 7) Raised Front Yard/Setback			
Massing:	Row Building/Front Porch			
Footprint:	Rectangular			
Number Stories:	2			
Bays Wide:	2			
Height:		Outbuild	ling Type	Contributing Status
Width:	18			
Depth/Length:	30			
SqFt:				
Volume:				
Lot Width				
Lot Depth/Length:		Outbuild	ding Notes:	
Lot SqFt:				
Acreage:				
Has Driveway:				

Tuesday, June 25, 2013

Architectural Style(s)

Classical Revival

Exterior & Architectural Notes:

October 2010: Constructed in 1916 by Harry A. Kite, this two-story, two-bay Classical Revival-style single-family rowhouse is one of seven similar dwellings constructed from the same permit (#3290). Set on a solid concrete foundation, this brick dwelling is faced with Flemish-bond brick. A basketweave-bond brick stringcourse spans the façade above the first story openings and a soldier brick stringcourse spans the façade above the second story openings. A sloping roof caps the building and is fronted along the façade by a false mansard roof of slate shingles. A molded metal cornice with block modillions finishes the roof. A pedimented, blind dormer marks the false mansard roof. An exterior-rear brick chimney rises from the southeast elevation and has a plain cap. The façade (northwest elevation) is fenestrated with a single-leaf, paneled wood door (surmounted by a single-light transom) and paired and triple 1/1, double-hung, vinyl-sash windows. A one-story, full-width porch spans the façade and is set on a brick pier foundation. The foundation has been infilled with a single-leaf, paneled wood door with lights and two-light wood windows. The flat roof, featuring overhanging eaves, is supported by brick posts set upon brick pedestals.

A two-story, full-width enclosed porch, capped by a sloping roof, is located on the rear (southeast) elevation of the dwelling. The wood-frame enclosed porch is clad with bricktex siding and is fenestrated with a single-leaf, paneled wood door with lights and paired 1/1, double-hung, vinyl-sash windows.

Site Notes:

October 2010: This two-story, single-family rowhouse is located on the southeast side of Tennessee Avenue, N.E. and is set back approximately fifteen feet from the concrete sidewalk. The raised, grassy front yard is marked by mature shrubs and is bounded by a stone retaining wall. A metal chain-link fence surrounds the front yard of the property. A concrete walkway provides access to the property from the sidewalk. A wood fence surrounds the backyard.

NOTABLE FEATURES DATA

EXTERIOR MATERIALS DATA

Roof Component	Material	Color	Treatment	Source		
Wall Component	Material	Color	Treatment	Source		
Structure Component	Material	Feature		Source		
Materials Notes:						
WINDOW/DOOR/IN	TERIOR DATA					
Window Location	Aperture Shape	Туре	Li	ghts	Material	
Door Location	Aperture Shape	Туре	Pa	amels	Material	
Notable Interior Plan(5)		Notable Interior F	Feature(s)		
Interior Notes:						
PLAN/SURVEY/DE	SIGNATION DATA					
Neighborhood: Ca	apitol Hill		Historic District(s)		

Subdivision:

Ward/ANC:		
Zoning:	Designation Event(s)	
Contributing:		
Survey(s)	Level(s) of Investigation	
Capitol Hill - Phase 1D	Permit Research	
	Reconnaissance Survey	

PHOTOS - DIGITIZED

Caption:

Path:	C:\Users\CHRS\Documents\CHRS Databases\Capitol Hill Phase 1D - 11 to 15th St\Database\Pictures\Square 1032 - Re-Sized\
File:	327_Tennessee_Avenue_NE_facade_looking_ E.JPG
Date::	Photog:
Code::	R: Fr:
Caption	
Path:	C:\Users\CHRS\Documents\CHRS Databases\Capitol Hill Phase 1D - 11 to 15th St\Database\Pictures\Square 1032 - Re-Sized\
File:	327_Tennessee_Avenue_NE_facade_looking_

	S.JPG			
Date::		Photog:		
Code::			R:	Fr:

Caption:

Path:	C:\Users\CHRS\Documents\CH Databases\Capitol Hill Phase 1 St\Database\Pictures\Square 1	ID - 11 to 15t 032 - Re-Size	zed\
File:	327_Tennessee_Avenue_NE_r W.JPG	ear_looking_	<u>3_N</u>
Date::	Photog:		
Code::	R:	Fr:	

PHOTOS - B/W OR NON-DIGITIZED

Photo Code

Roll Frame(s)

Photographer

Date

Caption

MISCELLANEOUS NOTES DATA

Notes:

PERMIT DATA					
Permit Issue Date	Number Type		Remarks		
02/01/1916	3290 Build				-
Permit Notes:					_
BIBLIOGRAPHIC DAT	A				
Short Citation		Туре	Date	Remarks	 -
Bibliographic Notes:]
SIGNIFICANCE DATA					
Study Unit					
Code Criteria					

Date	Individual	Action
11/5/2010	Dayton (MSD), Maria	Record Updated
11/5/2010	Dayton (MSD), Maria	Record Created

BASICS DATA

ID Numbe	er: 1032 -	0052	Year Built:	1916	Data Source:	Permit
Number	Extended	Street		Qu	ad Type of Ad	dress
325		Tennessee A	Avenue	N	E Current	
Name(s)				Type of Na	ne	
Rowhous	se, 325 Tenn	essee Avenu	e, N.E.	Common		
TaxCode	1 TaxCode2	2 TaxCode3	Туре	Explain		
1032/005	2		Square/Lot	Current		

STATUS/PURPOSE/USE DATA

Resource Type:	Building		Sta	atus Currer	nt: Extant	
Desig. Status:	Historic		Qu	ality:		
Purpose:	Rowhouse		Co	ndition:	Good	
Function/Use		Start	Source	Stop	Source	Explain
Residential (Sin	gle-Family)	1916	Permit			Historic/Current

CONSTRUCTION DATA

Construction Event	Start	Source	Stop	Source	Cost Source	
Rear Addition	ca. 2000	Site Visit/Map				
Orig Construction	1916	Permit			2500 Permit	
Construction Event	Associa	ation		Associated	Name	
Orig Construction	Archite	ect		Landvoight	t, A.E.	
Orig Construction	Builder			Kite, Harry A.		
Orig Construction	Owner			Kite, Harry	Α.	
Construction Notes:						

PEOPLE/EVENTS DATA

Racial Segregation Status:

SETTING/SHAPE/SIZE DATA

Surroundings:	Urban	Cross Reference Notes:	
Streetscape:	Intact		
Relate to Othr Bldgs	: Row (1 of 7)		
Relate to Street:	Raised Front Yard/Setback		
Massing:	Row Building/Front Porch		
Footprint:	Rectangular		
Number Stories:	2		
Bays Wide:	2		
Height:		Outbuilding Type	Contributing Status
Width:	18		
Depth/Length:	30		
SqFt:			
Volume:			
Lot Width			
Lot Depth/Length:		Outbuilding Notes:	
Lot SqFt:			
Acreage:			
Has Driveway:			

STYLE/EXTERIOR DATA

Architectural Style(s)

Classical Revival

Exterior & Architectural Notes:

October 2010: Constructed in 1916 by Harry A. Kite, this two-story, two-bay Classical Revival-style single-family rowhouse is one of seven similar dwellings constructed from the same permit (#3290). Set on a solid concrete foundation, this brick dwelling is faced with Flemish-bond brick. A basketweave-bond brick stringcourse spans the façade above the first story openings and a soldier brick stringcourse spans the façade above the second story openings. A sloping roof caps the building and is fronted along the façade by a false mansard roof of slate shingles. A molded metal cornice with block modillions finishes the roof. A pedimented dormer, holding three twelve-light wood casement windows, marks the false mansard roof. An exterior-rear brick chimney rises from the southeast elevation and has a plain cap. The façade (northwest elevation) is fenestrated with a single-leaf, paneled wood door with lights (surmounted by a single-light transom) and paired and triple 1/1, double-hung, vinyl-sash windows. A one-story, full-width porch spans the façade and is set on a brick pier foundation with brick infill. The foundation is pierced by a single-leaf, paneled wood door with lights. The flat roof, featuring overhanging eaves, is supported by brick posts set upon brick pedestals. Metal balusters finish the porch.

A two-story, full-width addition, capped by a sloping roof, is located on the rear (southeast) elevation of the dwelling. Constructed ca. 2000, this addition replaced an earlier two-story porch and is set on a solid brick foundation. A singleleaf, paneled wood door with lights and six-light wood windows pierce the foundation. The wood-frame addition is clad with Hardieplank siding and is fenestrated with double-leaf, wood-frame glass doors and 1/1, double-hung, vinyl-sash windows.

Site Notes:

October 2010: This two-story, single-family rowhouse is located on the southeast side of Tennessee Avenue, N.E. and is set back approximately fifteen feet from the concrete sidewalk. The raised, grassy front yard is marked by mature shrubs and is bounded by a retaining wall. A metal chain-link fence partially surrounds the front yard. The backyard is paved with concrete.

NOTABLE FEATURES DATA

Component

Feature

EXTERIOR MATERIALS DATA

Roof Component	Material	Color	Treatment	Source	
Wall Component	Material	Color	Treatment	Source	
Structure Component	Material	Feature		Source	

Material	s Notes:
----------	----------

Window Location	Aperture Shape	Туре	Lights	Material
Door Location	Aperture Shape	Туре	Pamels	Material
Notable Interior Plan	u(s)		Notable Interior Feature(s)	
nterior Notes:				
	ESIGNATION DATA			
PLAN/SURVEY/D	ESIGNATION DATA		Historic District(s)	
PLAN/SURVEY/D Neighborhood: C Subdivision: Ward/ANC: Zoning:			Historic District(s)	
PLAN/SURVEY/D Neighborhood: C Subdivision: Ward/ANC:				
PLAN/SURVEY/D Neighborhood: C Subdivision: Ward/ANC: Zoning:				

Caption:

Path:	C:\Users\CHRS\Documen Databases\Capitol Hill Ph St\Database\Pictures\Squ	ase 1D -	11 to 15th
File:	325_Tennessee_Avenue_ E.JPG	NE_faca	de_looking_
Date::	Photog:		
Code::		R:	Fr:

Caption:

Undisplayable Image Format

Path:	C:\Users\CHRS\Docum Databases\Capitol Hill St\Database\Pictures\S	Phase 1D - quare 1032	11 to 15th ? - Re-Sized\
File:	325_Tennessee_Avenu SSE.JPG	e_NE_faca	de_looking_
Date::	Photog:		
Code::		R:	Fr:

Path:	Databases\ St\Databas	Capitol Hill e\Pictures\	nents\CHRS Phase 1D - 11 Square 1032 - I	Re-Sized\				
File:	325_Tenne W.JPG	ssee_aven	ue_NE_rear_lo	oking_N				
Date::		Photog:						
Code::			R:	Fr:				
PHOT	OS - B/W OI	R NON-DI	GITIZED					
Photo C	Code	Roll	Frame(s)	Date	Photogr	rapher	Caption	
MISCE		S NOTES I	DATA					
Notes:								
PERM								
Permit	ssue Date		Number Type		Remarks			
02/11/1	916		3290 Build					_
Permit I	Notes:							_
BIBLIC	OGRAPHIC	DATA						
Short C	itation			Туре	Date	Remarks		_
Bibliogr	aphic Notes:							
SIGNI		ATA						
Study L	Init							
Code	Crite	ria					_	

Date	Individual	Action
11/5/2010	Dayton (MSD), Maria	Record Updated
11/5/2010	Dayton (MSD), Maria	Record Created

ID Number: 1032-0051

BASICS DATA

ID Numbe	r: 1032-	0051	Year Built:	1916	Da	ta Source:	Permit
Number	Extended	Street		(Qua	d Type of Ad	dress
323		Tennessee /	Avenue	I	NE	Current	
Name(s)				Type of N	ame)	
Rowhous	e, 323 Tenn	essee Avenu	e, N.E.	Common	l		
TaxCode1	TaxCode2	TaxCode3	Туре	Explain			
1032/0051	l		Square/Lot	Current			

STATUS/PURPOSE/USE DATA

Resource Type:	Building		Sta	atus Currer	nt: Extant	
Desig. Status:	Historic		Qu	ality:		
Purpose:	Rowhouse		Co	ndition:	Good	
Function/Use		Start	Source	Stop	Source	Explain
Residential (Sir	ngle-Family)	1916	Permit			Historic/Current

CONSTRUCTION DATA

Construction Event	Start	Source	Stop	Source	Cost Source	
Orig Construction	1916	Permit			2500 Permit	
Construction Event	Association			Associated Name		
Drig Construction	Architect			Landvoight, A.E.		
Drig Construction	Builder			Kite, Harry A.		
orig Construction	Owner			Kite, Harry	A.	
onstruction Notes:						
One of seven similar dwe	llings construc	ted from the s	ame permit	(#3290).		

PEOPLE/EVENTS DATA

Racial Segregation Status:

SETTING/SHAPE/SIZE DATA

Surroundings:	Urban		Cross Reference No	tes:
Streetscape:	Intact			
Relate to Othr Bldgs:	Row (1 of 7)			
Relate to Street:	Raised Front Yard/Setback			
Massing:	Row Building/Front Porch			
Footprint:	Rectangular			
Number Stories:	2			
Bays Wide:	2			
Height:		Outbuild	ling Type	Contributing Status
Width:	18			
Depth/Length:	30			
SqFt:				
Volume:				
Lot Width				
Lot Depth/Length:		Outbuild	ling Notes:	
Lot SqFt:				
Acreage:				
Has Driveway:				

Tuesday, June 25, 2013

Architectural Style(s)

Classical Revival

Exterior & Architectural Notes:

October 2010: Constructed in 1916 by Harry A. Kite, this two-story, two-bay Classical Revival-style single-family rowhouse is one of seven similar dwellings constructed from the same permit (#3290). Set on a solid concrete foundation, this brick dwelling is faced with Flemish-bond brick. A basketweave-bond brick stringcourse spans the façade above the first story openings and a soldier brick stringcourse spans the façade above the second story openings. A sloping roof caps the building and is fronted along the façade by a false mansard roof of slate shingles. A molded metal cornice with block modillions finishes the roof. A pedimented dormer, holding a louvered vent and a twelve-light wood window, marks the false mansard roof. An exterior-rear brick chimney rises from the southeast elevation and has a plain cap. The façade (northwest elevation) is fenestrated with a single-leaf, wood-frame glass door (surmounted by a single-light transom) and paired and triple 1/1, double-hung, wood-sash windows. A one-story, full-width porch spans the façade and is set on a brick pier foundation with wood lattice infill. The flat roof, featuring overhanging eaves and block modillions, is supported by brick posts set upon brick pedestals. Metal balusters finish the porch. A gabled bay rises from the roof the dwelling and provides access to the roof from the interior of the dwelling.

A two-story, full-width enclosed porch, capped by a sloping roof, is located on the rear (southeast) elevation of the dwelling. The wood-frame enclosed porch is clad with aluminum siding and is fenestrated by a single-leaf, paneled wood door with lights and 6/6, double-hung, wood-sash windows.

Site Notes:

October 2010: This two-story, single-family rowhouse is located on the southeast side of Tennessee Avenue, N.E. and is set back approximately fifteen feet from the concrete sidewalk. The raised, grassy front yard is marked by mature shrubs and is bounded by a stone retaining wall. A concrete walkway provides access to the property from the public sidewalk. The backyard is paved with concrete.

NOTABLE FEATURES DATA

|--|

EXTERIOR MATERIALS DATA

Roof Component	Material	Color	Treatment	Source	
Wall Component	Material	Color	Treatment	Source	
Structure Componer	nt Material	Feature		Source	
Materials Notes:					
WINDOW/DOOR/	INTERIOR DATA				
Window Location	Aperture Shape	Туре	L	ights	Material
Door Location	Aperture Shape	Туре	F	Pamels	Material
Notable Interior Plan(s)		Notable Interior Feature(s)			
Interior Notes:					

PLAN/SURVEY/DESIGNATION DATA

Neighborhood:	Capitol Hill	Historic District(s)	
Subdivision:			
Ward/ANC:			
Zoning:		Designation Event(s)	
Contributing:			
Survey(s)		Level(s) of Investigation	
Capitol Hill - Ph	nase 1D	Permit Research	
		Reconnaissance Survey	
PHOTOS - DIC	GITIZED		
Caption:			

Path: File:	C:\Users\CHRS\Document Databases\Capitol Hill Pha St\Database\Pictures\Squa 323_Tennessee_Avenue_N E.JPG	ase 1D - 11 are 1032 - F	Re-Sized\
Date::	Photog:		
Code::		R:	Fr:

Caption:

Path:	Database	CHRS\Docume s\Capitol Hill F se\Pictures\So	hase 1D -	11 to 15th
File:	323_Tenn S.JPG	essee_Avenue	e_NE_faca	de_looking_
Date::		Photog:		
Code::			R:	Fr:

Caption:

Path: File:	Databases St\Databas	Capitol Hil	ments\CHRS II Phase 1D - 11 Square 1032 - R nue_NE_rear_loo				
Date::		Photog:					
Code::			R:	Fr:			
РНОТС	DS - B/W OI	r non-di	GITIZED				
Photo C	ode	Roll	Frame(s)	Date	Photographer	Caption	
MISCE		S NOTES	DATA				

Notes:

PERMIT DATA

Permit Issue Date	Number	Type		Remarks		
02/01/1916		Build		Romano		
Permit Notes:						
BIBLIOGRAPHIC DATA						
Short Citation			Туре	Date	Remarks	
Bibliographic Notes:						
SIGNIFICANCE DATA						
Study Unit						
Code Criteria						

Date	Individual	Action
11/5/2010	Dayton (MSD), Maria	Record Updated
11/5/2010	Dayton (MSD), Maria	Record Created

ID Number: 1032-0050

BASICS DATA

ID Number: 1032-		0050	Year Built:	1916	1916 Data Source: Perr			
Number	Extended	Street		(Quad Type of Ad	dress		
321		Tennessee /	Avenue	I	NE Current			
Name(s)				Type of N	ame			
Rowhous	e, 321 Tenn	essee Avenu	e, N.E.	Common				
TaxCode1	TaxCode2	2 TaxCode3	Туре	Explain				
1032/0050)		Square/Lot	Current				

STATUS/PURPOSE/USE DATA

Resource Type:	Building		Sta	atus Currer	nt: Extant	
Desig. Status:	Historic		Qu	ality:		
Purpose:	Rowhouse		Co	ndition:	Good	
Function/Use		Start	Source	Stop	Source	Explain
Residential (Sir	ngle-Family)	1916	Permit			Historic/Current

CONSTRUCTION DATA

Construction Event	Start	Source	Stop	Source	Cost Source	
Orig Construction	1916	Permit			2500 Permit	
Construction Event	Asso	ciation		Associated	Name	
Orig Construction	Arch	itect		Landvoigh	t, A.E.	
Orig Construction	Build	ler		Kite, Harry	Α.	
Orig Construction	Owne	er		Kite, Harry	Α.	
Construction Notes:						
One of seven similar dwe	llings construc	ted from the s	ame permit	(#3290).		

PEOPLE/EVENTS DATA

Racial Segregation Status:

SETTING/SHAPE/SIZE DATA

Surroundings: Streetscape:	Urban Intact	C	ross Reference Notes:	
Relate to Othr Bldgs:				
Relate to Street:	Raised Front Yard/Setback	c l		
Massing:	Row Building/Flat Front			
Footprint:	Rectangular			
Number Stories:	2			
Bays Wide:	2			
Height:		Outbuilding	д Туре	Contributing Status
Width:	18			
Depth/Length:	30			
SqFt:				
Volume:				
Lot Width				
Lot Depth/Length:		Outbuilding	g Notes:	
Lot SqFt:				
Acreage:				
Has Driveway:				

Architectural Style(s)

Classical Revival

Exterior & Architectural Notes:

October 2010: Constructed in 1916 by Harry A. Kite, this two-story, two-bay Classical Revival-style single-family rowhouse is one of seven similar dwellings constructed from the same permit (#3290). Set on a solid concrete foundation, this brick dwelling is faced with Flemish-bond brick. A basketweave-bond brick stringcourse spans the façade above the first story openings and a soldier brick stringcourse spans the façade above the first story openings and a soldier brick stringcourse spans the façade above the second story openings. A sloping roof caps the building and is fronted along the façade by a false mansard roof of asphalt shingles. A molded metal cornice with block modillions finishes the roof. A pedimented blind dormer marks the false mansard roof. An exterior-rear brick chimney rises from the southeast elevation and has a plain cap. The façade (northwest elevation) is fenestrated with a single-leaf, wood-frame glass door (accented by a Colonial Revival-style door surround) and paired and triple 1/1, double-hung, vinyl-sash windows. The original one-story, full-width porch has been removed, but the stoop remains and is set on a solid brick foundation.

A two-story, full-width enclosed porch, capped by a sloping roof, is located on the rear (southeast) elevation of the dwelling. The wood-frame enclosed porch is clad with German vinyl siding and is fenestrated by double-leaf glass doors and 1/1, double-hung, vinyl-sash windows.

Site Notes:

October 2010: This two-story, single-family rowhouse is located on the southeast side of Tennessee Avenue, N.E. and is set back approximately fifteen feet from the concrete sidewalk. The raised front yard is marked by mature shrubs and is bounded by a retaining wall. A wood fence surrounds the backyard of the property.

NOTABLE FEATURES DATA

Component	Feat	ure				
EXTERIOR MATER	RIALS DATA					
Roof Component	Material	Color	Treatment	Source		
Wall Component	Material	Color	Treatment	Source		
Structure Component	Material	Feature		Source		
Materials Notes:						
WINDOW/DOOR/IN	ITERIOR DATA					
Window Location	Aperture Shape	Туре	Lig	lhts	Material	
Door Location	Aperture Shape	Туре	Pa	mels	Material	
Notable Interior Plan(s	3)		Notable Interior Fe	eature(s)		
Interior Notes:						
PLAN/SURVEY/DE	SIGNATION DATA					
Neighborhood: Ca Subdivision: Ward/ANC:	pitol Hill		Historic District(s)			
Zonina:			Designation Even	t(s)		
Tuesday, June 25,	2013			II	D_Number: 1032-0	0050 Page 2

Contributing:

Survey(s)

Capitol Hill - Phase 1D

Level(s) of Investigation

Permit Research Reconnaissance Survey

PHOTOS - DIGITIZED

Caption:

Path:	Database		nents\CHRS I Phase 1D - 1 Square 1032 -				
File:			ue_NE_facad				
Date::		Photog:					
Code::			R:	Fr:			
Caption	:						
						· · · · - ·	
					Undispla	yable Image Format	
Path:	Database	•	nents\CHRS Phase 1D - 1 Square 1032 -				
File:	321_Tenr SE.JPG	lessee_Aven	ue_NE_facad	e_looking_			
Date::		Photog:					
Code::			R:	Fr:			
Caption	:						
					Undiania	vabla Imaga Carmat	
					Undispla	yable Image Format	
Path:	Database		nents\CHRS I Phase 1D - 1 Square 1032 -				
File:	321_Tenr W.JPG	essee_Aven	ue_NE_rear_I	ooking_N			
Date::		Photog:					
Code::			R:	Fr:			
РНОТ	OS - B/W (OR NON-DIG	GITIZED				
Photo C	Code	Roll	Frame(s)	Date	Photographer	Caption	
MISCE		JS NOTES [DATA				
Notes:							

PERMIT DATA

Permit Issue Date	Number	Туре		Remarks			
02/01/1916	3290	Build					
Permit Notes:							
BIBLIOGRAPHIC DATA							
Short Citation			Туре	Date	Remarks		
Bibliographic Notes:							
SIGNIFICANCE DATA							
Study Unit							
Code Criteria						_	

Date	Individual	Action
11/5/2010	Dayton (MSD), Maria	Record Updated
11/5/2010	Dayton (MSD), Maria	Record Created

ID Number: 1032-0032

BASICS DATA

ID Numbe	r: 1032-	0032	Year Built:	1911 D.	ata Source:	Permit
Number	Extended	Street		Qua	ad Type of Add	dress
319		Tennessee /	Avenue	NE	Current	
Name(s)				Type of Nam	е	
Rowhous	e, 319 Tenn	essee Avenu	e, N.E.	Common		
TaxCode1	TaxCode2	2 TaxCode3	Туре	Explain		
1032/0032	2		Square/Lot	Current		

STATUS/PURPOSE/USE DATA

Resource Type:	Building		Sta	atus Currer	nt: Extant	
Desig. Status:	Historic		Qu	ality:		
Purpose:	Rowhouse		Co	ndition:	Good	
Function/Use		Start	Source	Stop	Source	Explain
Residential (Sir	ngle-Family)	1911	Permit			Historic/Current

CONSTRUCTION DATA

Construction Event Association Associated Name
Construction Event Association Associated Name
Orig Construction Architect Turner, Samuel R.
Orig Construction Builder Burn, James D.
Orig Construction Owner Burn, James D.
Construction Notes:

PEOPLE/EVENTS DATA

Racial Segregation Status:

SETTING/SHAPE/SIZE DATA

Surroundings:	Urban	Cross Reference Notes:	
Streetscape:	Intact		
Relate to Othr Bldgs	Row End (1 of 10)		
Relate to Street:	Raised Front Yard/Setback		
Massing:	Row Building/Front Porch		
Footprint:	Rectangular		
Number Stories:	2		
Bays Wide:	3		
Height:		Outbuilding Type	Contributing Status
Width:	19		
Depth/Length:	33		
SqFt:			
Volume:			
Lot Width			
Lot Depth/Length:		Outbuilding Notes:	
Lot SqFt:			
Acreage:			
Has Driveway:			

Architectural Style(s)

Classical Revival

Exterior & Architectural Notes:

October 2010: Constructed in 1911 by James D. Burn, this two-story, three-bay Classical Revival-style single-family rowhouse is one of ten similar dwellings constructed from the same permit (#5861). Set on a solid brick foundation, this brick dwelling is faced with Flemish-bond brick. A sloping roof caps the building and is accented by a molded metal cornice. The façade (northwest elevation) is fenestrated with a single-leaf, flush wood door with a diamond light (surmounted by a single-light transom) and 1/1, double-hung, vinyl-sash windows. A one-story, one-bay porch is located on the façade and is set on a brick pier foundation with brick infill. A single-leaf, paneled wood door with lights pierces the foundation. The flat roof of the porch features overhanging eaves and is supported by metal filigree posts. Metal balusters finish the porch. The rear (southeast) elevation is fenestrated with a 2/2, double-hung, wood-sash window and single and paired 1/1, double-hung, vinyl-sash windows. A two-course, rowlock brick segmental arch tops each opening.

A one-story, one-bay addition extends from the rear elevation and was constructed ca. 1970. Constructed of brick, this addition is capped by a sloping roof. Visible fenestration consists of 1/1, double-hung, wood-sash windows.

Site Notes:

October 2010: This two-story, single-family rowhouse is located on the southeast side of Tennessee Avenue, N.E. and is set back approximately fifteen feet from the concrete sidewalk. The raised, grassy front yard is marked by mature shrubs and small trees and is bounded by a stone retaining wall that is topped by a metal fence. A concrete walkway provides access to the property from the sidewalk. A wood fence surrounds the backyard of the property.

NOTABLE FEATURES DATA

Component	F	eature			
EXTERIOR MATERIA	LS DATA				
Roof Component	Material	Color	Treatment	Source	
Wall Component	Material	Color	Treatment	Source	
Structure Component	Material	Feature		Source	
Materials Notes:					

WINDOW/DOOR/	INTERIOR DATA						
Window Location	Aperture Shape	Туре	Lights	Material			
Door Location	Aperture Shape	Туре	Pamels	Material			
Notable Interior Plar	n(s)		Notable Interior Feature(s)				
Interior Notes:							
PLAN/SURVEY/E	DESIGNATION DATA						
-	Capitol Hill		Historic District(s)				
Subdivision: Ward/ANC: Zoning: Contributing:			Designation Event(s)				
Survey(s)			Level(s) of Investigation				
Capitol Hill - Phase 1D			Permit Research Reconnaissance Survey				

PHOTOS - DIGITIZED

Caption:

Undisplayable Image Format

Path:	C:\Users\CHRS\Documents\CHRS Databases\Capitol Hill Phase 1D - 11 to 15th St\Database\Pictures\Square 1032 - Re-Sized\	
File:	319_Tennessee_Avenue_NE_facade_looking_ S.JPG	
Date::	Photog:	
Code::	R: Fr:	
Caption		ludioulouchie imene Fermet
		Undisplayable Image Format
Path:	C:\Users\CHRS\Documents\CHRS Databases\Capitol Hill Phase 1D - 11 to 15th St\Database\Pictures\Square 1032 - Re-Sized\	
File:	319_Tennessee_Avenue_NE_facade_looking_ SE.JPG	

Date:: Photog: Code:: R: Fr:

Undisplayable Image Format

Path:	Database		nents\CHRS Phase 1D - 1 Square 1032 -					
File:	319_Tenn W.JPG	essee_Aven	ue_NE_rear_lo	ooking_N				
Date::		Photog:						
Code::			R:	Fr:				
РНОТС	OS - B/W (DR NON-DIC	GITIZED					
Photo C	Code	Roll	Frame(s)	Date	Photogra	apher	Caption	
MISCE		IS NOTES [DATA					
Notes:								
PERMI	IT DATA							
Permit I	ssue Date		Number Type		Remarks			
06/17/1	911		5861 Build	l				
Permit I	Notes:							
BIBLIC	OGRAPHIC	DATA						
Short C	itation			Туре	Date	Remarks		
Bibliogr	aphic Notes							
SIGNIE	FICANCE I	ΔΤΑ						
Study U								
Code	Crit	eria					_	

Date	Individual	Action
11/5/2010	Dayton (MSD), Maria	Record Updated
11/5/2010	Dayton (MSD), Maria	Record Created

ID Number: 1032-0031

BASICS DATA

ID Numbe	er: 1032-	0031	Year Built:	1911	Da	ta Source:	Permit
Number	Extended	Street			Qua	d Type of Ad	dress
317		Tennessee /	Avenue		NE	Current	
Name(s)				Type of	Name)	
Rowhous	e, 317 Tenn	essee Avenu	e, N.E.	Commo	on		
TaxCode1	TaxCode2	2 TaxCode3	Туре	Explain	n		
1032/003	1		Square/Lot	Curren	ht		

STATUS/PURPOSE/USE DATA

Resource Type:	Building		Sta	atus Currer	nt: Extant	
Desig. Status:	Historic		ality:			
Purpose:	Rowhouse		Co	ndition:	Good	
Function/Use		Start	Source	Stop	Source	Explain
Residential (Single-Family)		1911	Permit			Historic/Current

CONSTRUCTION DATA

Construction Event	Start	Source	Stop	Source	Cost Source
Orig Construction	1911	Permit			2500 Permit
Construction Event	Asso	ciation		Associated	Name
Orig Construction	Arch	itect		Turner, Sa	muel R.
Orig Construction	Build	ler		Burn, Jame	es D.
Orig Construction	Owne	er		Burn, Jame	es D.
Construction Notes:					
One of ten similar dwellin	ngs constructed	I from the sam	ne permit (#5	5861).	

PEOPLE/EVENTS DATA

Racial Segregation Status:

SETTING/SHAPE/SIZE DATA

Surroundings:	Urban		Cross Reference N	lotes:
Streetscape:	Intact			
Relate to Othr Bldgs:	Row (1 of 10)			
Relate to Street:	Raised Front Yard/Setback	ι .		
Massing:	Row Building/Front Porch			
Footprint:	Rectangular			
Number Stories:	2			
Bays Wide:	3			
Height:		Outbuild	ling Type	Contributing Status
Width:	19			
Depth/Length:	33			
SqFt:				
Volume:				
Lot Width				
Lot Depth/Length:		Outbuild	ling Notes:	
Lot SqFt:				
Acreage:				
Has Driveway:				

Architectural Style(s)

Classical Revival

Exterior & Architectural Notes:

October 2010: Constructed in 1911 by James D. Burn, this two-story, three-bay Classical Revival-style single-family rowhouse is one of ten similar dwellings constructed from the same permit (#5861). Set on a solid brick foundation, this brick dwelling is faced with Flemish-bond brick. A sloping roof caps the building and is accented by a molded metal cornice. The façade (northwest elevation) is fenestrated with a single-leaf, paneled wood door (surmounted by a single-light transom) and 1/1, double-hung, vinyl-sash windows with false 9/1 vinyl muntins. A one-story, one-bay porch is located on the façade and is set on a solid brick foundation. The flat roof of the porch features overhanging eaves and is supported by metal filigree posts. Metal balusters finish the porch.

A two-story, full-width enclosed porch extends from the southeast elevation and is capped by a sloping roof. The woodframe enclosed porch is clad with German vinyl siding and is fenestrated by double-leaf doors, glass blocks, and an oriel window. The oriel is composed of a central single-light fixed vinyl window and flanking 1/1, double-hung, vinyl-sash windows.

Site Notes:

October 2010: This two-story, single-family rowhouse is located on the southeast side of Tennessee Avenue, N.E. and is set back approximately fifteen feet from the concrete sidewalk. The raised front yard is landscaped with mature shrubs and small trees and is bounded by a retaining wall. A metal milled point fence surrounds the front yard. The backyard is paved with concrete and is surrounded by a wood fence.

NOTABLE FEATURES DATA

Component

Feature

EXTERIOR MATERIALS DATA

Roof Component	Material	Color	Treatment	Source	
Wall Component	Material	Color	Treatment	Source	
Structure Component	Material	Feature		Source	
Materials Notes:					

WINDOW/DOOR/INTERIOR DATA

Mindow Looption	Anortura Chana	Turne	Linka	Material	
Window Location	Aperture Shape	Туре	Lights	Material	
Developer	An ordered Objection	Tana	Develo	Matadal	
Door Location	Aperture Shape	Туре	Pamels	Material	
Notable Interior P	lan(s)		Notable Interior Feature(s)		
Interior Notes:]
PLAN/SURVEY	/DESIGNATION DATA				
Neighborhood:	Capitol Hill		Historic District(s)		
Subdivision:					
Ward/ANC:					
Zoning:			Designation Event(s)		
Contribution					

Survey(s)

Capitol Hill - Phase 1D

Level(s) of Investigation

Permit Research Reconnaissance Survey

PHOTOS - DIGITIZED

Caption:

Undisplayab	le Image	Format
-------------	----------	--------

Path:	Databases		nents\CHRS Phase 1D - 1 Square 1032 -			
File:			ie_NE_facade			
Date::		Photog:	_	_		
Code::			R:	Fr:		
Caption	:					
					Undispla	yable Image Format
Path: File:	Databases St\Databas 317_Tenne	e\Pictures\S	nents\CHRS Phase 1D - 1 Square 1032 - ue_NE_facade	Re-Sized\		
	SSE.JPG					
Date:: Code::		Photog:	R:	Fr:		
Caption						
Path:	Databases St\Databas	e\Pictures\S	Phase 1D - 1 Square 1032 -	Re-Sized\	Undispla	yable Image Format
File:	317_Tenne W.JPG		ue_NE_rear_l	ooking_N		
Date::		Photog:	р.	F		
Code::			R:	Fr:		
РНОТ	OS - B/W O	R NON-DIG	BITIZED			
Photo C	Code	Roll	Frame(s)	Date	Photographer	Caption
MISCE		S NOTES D	ΑΤΑ			
Notes:						
NOLES.						
L						
PERM						

06/17/1911		5861 Build					
Permit Notes:	:						
BIBLIOGRA	APHIC DATA						
Short Citation	1		Туре	Date	Remarks	 	
Bibliographic	Notes:						
SIGNIFICA	NCE DATA						
Study Unit							
Code	Criteria						

Date	Individual	Action
11/5/2010	Dayton (MSD), Maria	Record Updated
11/5/2010	Dayton (MSD), Maria	Record Created

ID Number: 1032-0030

BASICS DATA

ID Number: 1032-0030		Year Built:	1911	Da	ta Source:	Permit	
Number	Extended	Street			Qua	d Type of Ad	dress
315		Tennessee /	Avenue		NE	Current	
Name(s)				Type of	Name	•	
Rowhous	e, 315 Tenn	essee Avenu	e, N.E.	Commo	on		
TaxCode	TaxCode2	2 TaxCode3	Туре	Explain	1		
1032/003	D		Square/Lot	Curren	t		

STATUS/PURPOSE/USE DATA

Resource Type:	Building		Sta	atus Currer	nt: Extant	
Desig. Status:	Historic		ality:			
Purpose:	Rowhouse		Co	ndition:	Good	
Function/Use		Start	Source	Stop	Source	Explain
Residential (Single-Family)		1911	Permit			Historic/Current

CONSTRUCTION DATA

Construction Event	Start	Source	Stop	Source	Cost Source	
Orig Construction	1911	Permit			2500 Permit	
Construction Event	Asso	ciation		Associated	Name	
Orig Construction	Archi	itect		Turner, Sa	muel R.	
Orig Construction	Build	ler		Burn, Jame	es D.	
Orig Construction	Owne	er		Burn, Jame	es D.	
Construction Notes:						
One of ten similar dwellin	gs constructed	I from the sam	e permit (#5	5861).		

PEOPLE/EVENTS DATA

Racial Segregation Status:

SETTING/SHAPE/SIZE DATA

Surroundings:	Urban	(Cross Reference N	otes:
Streetscape:	Intact			
Relate to Othr Bldgs:	Row (1 of 10)			
Relate to Street:	Raised Front Yard/Setback	κ (
Massing:	Row Building/Front Porch			
Footprint:	Rectangular			
Number Stories:	2			
Bays Wide:	3	L		
Height:		Outbuildi	ing Type	Contributing Status
Width:	19			
Depth/Length:	33			
SqFt:				
Volume:				
Lot Width				
Lot Depth/Length:		Outbuildi	ng Notes:	
Lot SqFt:				
Acreage:				
Has Driveway:				

Architectural Style(s)

Classical Revival

Exterior & Architectural Notes:

October 2010: Constructed in 1911 by James D. Burn, this two-story, three-bay Classical Revival-style single-family rowhouse is one of ten similar dwellings constructed from the same permit (#5861). Set on a solid brick foundation, this brick dwelling is faced with Flemish-bond brick. A sloping roof caps the building and is accented by a molded metal cornice. The façade (northwest elevation) is fenestrated with a single-leaf, wood-frame glass door (surmounted by a single-light transom) and 1/1, double-hung, vinyl-sash windows with false 9/1 vinyl muntins. A one-story, one-bay porch is located on the façade and is set on a brick pier foundation. The flat roof of the porch features overhanging eaves and is supported by brick posts set upon brick pedestals. Metal balusters finish the porch. Visible fenestration on the rear (southeast) elevation consists of 1/1, double-hung, vinyl-sash windows. Each opening is topped by a two-course, rowlock brick segmental arch.

A one-story, one-bay porch extends from the rear elevation of the dwelling. The sloping roof is supported by metal filigree posts.

Site Notes:

October 2010: This two-story, single-family rowhouse is located on the southeast side of Tennessee Avenue, N.E. and is set back approximately fifteen feet from the concrete sidewalk. The raised, grassy front yard is marked by mature shrubs and is bounded by a stone retaining wall. A metal milled point fence surrounds the front yard, which is accessed via a concrete walkway. A wood fence surrounds the backyard.

NOTABLE FEATURES DATA

Component

Feature

EXTERIOR MATERIALS DATA

Roof Component	Material	Color	Treatment	Source	
Wall Component	Material	Color	Treatment	Source	
Structure Component	Material	Feature		Source	
Materials Notes:					

WINDOW/DOOR/INTERIOR DATA

Window Location	Aperture Shape	Туре	Lights	Material	
Door Location	Aperture Shape	Туре	Pamels	Material	
Notable Interior Pl	lan(s)		Notable Interior Feature(s)		
Interior Notes:					
PLAN/SURVEY	/DESIGNATION DATA				
Neighborhood:	Capitol Hill		Historic District(s)		
Subdivision:					
Ward/ANC:					
Zoning:			Designation Event(s)		

Survey(s)

Capitol Hill - Phase 1D

Level(s) of Investigation

Permit Research Reconnaissance Survey

PHOTOS - DIGITIZED

Caption:

Undisplayable Image Format

Path:	Databases		nents\CHRS Phase 1D - 11 Square 1032 - F			
File:	315_Tenne E.JPG	essee_Avenu	ue_NE_facade_	_looking_		
Date::		Photog:				
Code::			R:	Fr:		
Caption	:					
					Undispla	yable Image Format
Path:	Databases St\Databas	e\Pictures\S	Phase 1D - 11 Square 1032 - F	Re-Sized\		
File:	315_Tenne S.JPG	essee_Avenu	ie_NE_facade_	_looking_		
Date::		Photog:				
Code::			R:	Fr:		
Path: File:	Databases St\Databas	e\Pictures\S	nents\CHRS Phase 1D - 11 Square 1032 - F Jue_NE_rear_lo	Re-Sized\	Undispla	yable Image Format
Date::		Photog:				
Code::		0	R:	Fr:		
PHOTO	DS - B/W O	R NON-DIG	BITIZED			
Photo C	ode	Roll	Frame(s)	Date	Photographer	Caption
MISCE		S NOTES D	ΑΤΑ			
Notes:						
PERMI	Τ DATA					

06/17/1911		5861 Build					
Permit Notes:	:						
BIBLIOGRA	APHIC DATA						
Short Citation	1		Туре	Date	Remarks	 	
Bibliographic	Notes:						
SIGNIFICA	NCE DATA						
Study Unit							
Code	Criteria						

Date	Individual	Action
11/5/2010	Dayton (MSD), Maria	Record Updated
11/5/2010	Dayton (MSD), Maria	Record Created

BASICS DATA

ID Numbe	er: 1032-	0029	Year Built:	1911 Da	ata Source:	Permit
Number	Extended	Street		Qua	d Type of Ad	dress
313		Tennessee /	Avenue	NE	Current	
Name(s)				Type of Name	Э	
Rowhous	se, 313 Tenn	essee Avenu	e, N.E.	Common		
TaxCode1	1 TaxCode2	2 TaxCode3	Туре	Explain		
1032/002	9		Square/Lot	Current		

STATUS/PURPOSE/USE DATA

Resource Type:	Building		Sta	atus Currer	nt: Extant	
Desig. Status:	Historic		Qu	ality:		
Purpose:	Rowhouse		Co	ndition:	Good	
Function/Use		Start	Source	Stop	Source	Explain
Residential (Sin	ngle-Family)	1911	Permit			Historic/Current

CONSTRUCTION DATA

Construction Event	Start	Source	Stop	Source	Cost Source	
Rear Addition	ca. 2000	Site Visit/Map				
Orig Construction	1911	Permit			2500 Permit	
Construction Event	Association			Associated Name		
Orig Construction	Architect			Turner, Samuel R.		
Orig Construction	Builde	r		Burn, Jame	es D.	
Orig Construction	Owner			Burn, Jame	es D.	
Construction Notes:						
One of ten similar dwellin	gs constructed f	rom the same	e permit (#5	861).		

PEOPLE/EVENTS DATA

Racial Segregation Status:

SETTING/SHAPE/SIZE DATA

Surroundings:	Urban	Cros	s Reference Notes:	
Streetscape:	Intact			
Relate to Othr Bldgs	: Row (1 of 10)			
Relate to Street:	Raised Front Yard/Setback	ĸ		
Massing:	Row Building/Front Porch			
Footprint:	Rectangular			
Number Stories:	2			
Bays Wide:	3			
Height:		Outbuilding T	уре	Contributing Status
Width:	19			
Depth/Length:	33			
SqFt:				
Volume:				
Lot Width				
Lot Depth/Length:		Outbuilding N	lotes:	
Lot SqFt:				
Acreage:				
Has Driveway:				

Architectural Style(s)

Classical Revival

Exterior & Architectural Notes:

October 2010: Constructed in 1911 by James D. Burn, this two-story, three-bay Classical Revival-style single-family rowhouse is one of ten similar dwellings constructed from the same permit (#5861). Set on a solid brick foundation, this brick dwelling is faced with Flemish-bond brick. A sloping roof caps the building and is accented by a molded metal cornice. The façade (northwest elevation) is fenestrated with a single-leaf, paneled wood door with lights (surmounted by a single-light transom) and 9/1, double-hung, wood-sash windows. A one-story, one-bay porch is located on the façade and is set on a brick pier foundation with decorative concrete block infill. The flat roof of the porch features overhanging eaves and is supported by metal filigree posts. Metal balusters finish the porch. Visible fenestration on the rear (southeast) elevation consists of 2/2, double-hung, wood-sash windows. Each opening is topped by a two-course, rowlock brick segmental arch.

A one-story, full-width addition extends from the rear elevation and was constructed ca. 2000. The wood-frame addition is clad with Hardieplank siding and is capped by a sloping roof. Asphalt shingles cover the roof. Visible fenestration consists of 1/1, double-hung, vinyl-sash windows.

Site Notes:

October 2010: This two-story, single-family rowhouse is located on the southeast side of Tennessee Avenue, N.E. and is set back approximately fifteen feet from the concrete sidewalk. The raised, front yard is marked by mature shrubs and foundation plantings and is bounded by a retaining wall. A metal milled point fence surrounds the front yard. A wood fence surrounds the backyard of the property.

NOTABLE FEATURES DATA

Com		~ ~
Com	ροπ	en

Feature

EXTERIOR MATERIALS DATA

Material	Color	Treatment	Source	
Material	Color	Treatment	Source	
Material	Feature		Source	
	Material	Material Color	Material Color Treatment	Material Color Treatment Source

WINDOW/DOO	R/INTERIOR DATA				
Window Location	Aperture Shape	Туре	Lights	Material	
Door Location	Aperture Shape	Туре	Pamels	Material	
Notable Interior P	lan(s)		Notable Interior Feature(s)		
Interior Notes:					
PLAN/SURVEY	/DESIGNATION DATA				
Neighborhood:	Capitol Hill		Historic District(s)		
Subdivision:					
Ward/ANC:					
Zoning:			Designation Event(s)		
Contributing:					

Level(s) of Investigation

Permit Research Reconnaissance Survey

Survey(s)

Capitol Hill - Phase 1D

PHOTOS - DIGITIZED

Caption:

Undisplayable Image Format

Undisplayable Image Format

Path:	C:\Users\CHRS\Docum Databases\Capitol Hill St\Database\Pictures\S	Phase 1D -	11 to 15th
File:	313_Tennessee_Avenu NE.JPG	ue_NE_faca	de_looking_
Date::	Photog:		
Code::		R:	Fr:
Caption:			

Path:	C:\Users\CHRS\Documer Databases\Capitol Hill Ph St\Database\Pictures\Squ	nase 1D -	11 to 15th
File:	313_Tennessee_Avenue_ SSE.JPG	_NE_faca	de_looking_
Date::	Photog:		
Code::		R:	Fr:

Undisplayable Image Format

Path:	Database		nents\CHRS Phase 1D - 11 Square 1032 -					
File:	313_Tenn W.JPG	essee_Aven	ue_NE_rear_lo	ooking_N				
Date::		Photog:						
Code::			R:	Fr:				
PHOT	OS - B/W (DR NON-DIC	GITIZED					
Photo C	Code	Roll	Frame(s)	Date	Photogra	apher	Caption	
MISCE		IS NOTES E	DATA					
Notes:								
PERM	IT DATA							
Permit	Issue Date	I	Number Type		Remarks			
06/17/1	911		5861 Build					
Permit	Notes:							
BIBLIC	OGRAPHIC	DATA						
Short C	itation			Туре	Date	Remarks		
Biblioar	aphic Notes							
Dibilogi		•						
SIGNU	FICANCE I							
Study L								
Code	Crit	eria					_	

Date	Individual	Action
11/5/2010	Dayton (MSD), Maria	Record Updated
11/5/2010	Dayton (MSD), Maria	Record Created

ID Number: 1032-0028

BASICS DATA

ID Numbe	er: 1032 ·	0028	Year Built:	1911	Da	ta Source:	Permit
Number	Extended	Street			Qua	d Type of Ad	dress
311		Tennessee /	Avenue		NE	Current	
Name(s)				Type of	Name)	
Rowhous	se, 311 Tenn	essee Avenu	e, N.E.	Comm	on		
TaxCode	1 TaxCode2	2 TaxCode3	Туре	Explair	า		
1032/002	8		Square/Lot	Curre	nt		

STATUS/PURPOSE/USE DATA

Resource Type:	Building		Sta	atus Currer	nt: Extant	
Desig. Status:	Historic		Qu	ality:		
Purpose:	Rowhouse		Co	ndition:	Good	
Function/Use		Start	Source	Stop	Source	Explain
Residential (Sir	ngle-Family)	1911	Permit			Historic/Current

CONSTRUCTION DATA

Construction Event	Start	Source	Stop	Source	Cost Source
Orig Construction	1911	Permit			2500 Permit
Construction Event	Asso	ciation		Associated	Name
Orig Construction	Arch	itect		Turner, Sa	muel R.
Orig Construction	Build	ler		Burn, Jame	es D.
Orig Construction	Owne	er		Burn, Jame	es D.
Construction Notes:					
One of ten similar dwellin	igs constructed	I from the sam	e permit (#5	5861).	

PEOPLE/EVENTS DATA

Racial Segregation Status:

SETTING/SHAPE/SIZE DATA

Surroundings:	Urban		Cross Reference N	lotes:
Streetscape:	Intact			
Relate to Othr Bldgs:	Row (1 of 10)			
Relate to Street:	Raised Front Yard/Setback	ι .		
Massing:	Row Building/Front Porch			
Footprint:	Rectangular			
Number Stories:	2			
Bays Wide:	3			
Height:		Outbuild	ling Type	Contributing Status
Width:	19			
Depth/Length:	33			
SqFt:				
Volume:				
Lot Width				
Lot Depth/Length:		Outbuild	ling Notes:	
Lot SqFt:				
Acreage:				
Has Driveway:				

Architectural Style(s)

Classical Revival

Exterior & Architectural Notes:

October 2010: Constructed in 1911 by James D. Burn, this two-story, three-bay Classical Revival-style single-family rowhouse is one of ten similar dwellings constructed from the same permit (#5861). Set on a solid brick foundation, this brick dwelling is faced with Flemish-bond brick. A sloping roof caps the building and is accented by a molded metal cornice. The façade (northwest elevation) is fenestrated with a single-leaf, wood door (surmounted by a single-light transom) and 9/1, double-hung, wood-sash windows. A concrete lintel accents each opening. A one-story, one-bay porch is located on the façade and is set on a brick pier foundation with decorative concrete block infill. The flat roof of the porch features overhanging eaves and is supported by metal filigree posts. Metal balusters finish the porch. Visible fenestration on the rear (southeast) elevation consists of 2/2, double-hung, wood-sash windows and a single-leaf, paneled wood door. Each opening is topped by a two-course, rowlock brick segmental arch.

A one-story, one-bay porch projects from the rear elevation and is set on a solid brick foundation. Metal filigree posts support the metal awning roof.

Site Notes:

October 2010: This two-story, single-family rowhouse is located on the southeast side of Tennessee Avenue, N.E. and is set back approximately fifteen feet from the concrete sidewalk. The raised, grassy front yard is marked by mature shrubs and is bounded by a stone retaining wall. A metal milled point fence surrounds the front yard, which is accessed via a concrete and stone walkway. A metal chain-link fence surrounds the backyard of the property.

NOTABLE FEATURES DATA

Component

Feature

EXTERIOR MATERIALS DATA

Roof Component	Material	Color	Treatment	Source	
Wall Component	Material	Color	Treatment	Source	
Structure Component	Material	Feature		Source	
Materials Notes:					

WINDOW/DOOR/INTERIOR DATA

Window Location	Aperture Shape	Туре	Lights	Material	
Describer		Tara	Devide		
Door Location	Aperture Shape	Туре	Pamels	Material	
Notable Interior Pl	an(s)		Notable Interior Feature(s)		
Interior Notes:					
PLAN/SURVEY	/DESIGNATION DATA				
Neighborhood:	Capitol Hill		Historic District(s)		
Subdivision:					
Ward/ANC:					
Zoning:			Designation Event(s)		;
Contribution					

Survey(s)

Capitol Hill - Phase 1D

Level(s) of Investigation

Permit Research Reconnaissance Survey

PHOTOS - DIGITIZED

Caption:

Undisplayable Image Format

File: 311_Tennessee_Avenue_NE_facade_looking EJPG Date:: Photog: Code:: R: Fr: Caption: IUndisplayable Image Format Path:: C:\Users\CHRS\Documents\CHRS Databases\Capitol Hill Phase 10 - 11 to 15th St\Database\Ficetives\Square 1032 - Re-Sized\ File: 311_Tennessee_Avenue_NE_facade_looking S.JPG Superstring Date:: Photog: Code:: Caption: IUndisplayable Image Format Path:: C:\Users\CHRS\Documents\CHRS Database\Fictures\Square 1032 - Re-Sized\ Date:: Photog: Caption: IUndisplayable Image Format Path:: C:\Users\CHRS\Documents\CHRS Database\Fictures\Square 1032 - Re-Sized\ File:: 311_Tennessee_Avenue_NE_rear_looking_N WrJG Date:: Photog: Code:: R: Term: Fr: PHOTOS - B/W OR NON-DIGITIZED Photographer Photo Code Roll Frame(s) Date Photographer	Path:	Databases	Capitol Hill	nents\CHRS I Phase 1D - 1 Square 1032 -				
Code: R: Fr: Caption: Undisplayable Image Format Path: C:\Users\CHRS\Documents\CHRS Databases\Pictures\Square 1032 - Re-Sized\ File: 311_Tennessee_Avenue_NE_facade_looking_ S.JPG Date: Photog: Code: R: Fr: Caption: Image Format Databases\Capitol Hill Phase 1D - 11 to 15th StDatabases\Capitol Hill Phase 1D - 11 to 15th StData	File:		essee_Aven	ue_NE_facad	e_looking_			
Caption: Undisplayable Image Format Undisplayable Image Format Path: C:\Users\CHRS\Documents\CHRS Database\Pictures\Square 1032 - Re-Sized\ File: 311_Tennessee_Avenue_NE_facade_looking_ SJPG Date:: Photog: Code:: R: Fr: Caption: Undisplayable Image Format Path: C:\Users\CHRS\Documents\CHRS Database\Pictures\Square 1032 - Re-Sized\ File: 311_Tennessee_Avenue_NE_rear_looking_N W.JPG Date:: Photog: Code:: R: Fr: PHOTOS - B/W OR NON-DIGITIZED			Photog:					
Path: C:\Users\CHRS\Documents\CHRS Databasee\Capitol Hill Phase 1D - 11 to 15th St\Database\Pictures\Square 1032 - Re-Sized\ File: 311_Tennessee_Avenue_NE_facade_looking_ S.JPG Date: Photog: Code:: R: Fr: Code:: Caption: Undisplayable Image Format Path: C:\Users\CHRS\Documents\CHRS Databasee\Capitol Hill Phase 1D - 11 to 15th St\Database\Userstore Path: C:\Users\CHRS\Documents\CHRS Databasee\Capitol Hill Phase 1D - 11 to 15th St\Database\Userstore Path: C:\Users\CHRS\Documents\CHRS Databasee\Capitol Hill Phase 1D - 11 to 15th St\Database\Userstore Path: C:\Users\CHRS\Documents\CHRS Databasee\Capitol Hill Phase 1D - 11 to 15th St\Database\Userstore File: 311_Tennessee_Avenue_NE_rear_looking_N W.JPG Date: Photog: Code:: R: Fir. Photog: Code:: R: R: Fr:	Code::			R:	Fr:			
Path: C:\Users\CHRS\Documents\CHRS Databases\Capitol Hill Phase 1D - 11 to 15th St\Database\Pictures\Square 1032 - Re-Sized\ File: 311_Tennessee_Avenue_NE_facade_looking_ S.JPG Date:: Photog: Code:: R: Fr: Caption: Image: Code: C	Caption	:						
Databases\Capitol Hill Phase 1D - 11 to 15th St\Database\Pictures\Square 1032 - Re-Sized\ File: 311_Tennessee_Avenue_NE_facade_looking_ S.JPG Date:: Photog: Code:: R: Caption: Image: Signal State Sta						Undispla	yable Image Format	
S.JPG Date:: Photog: Code:: R: Fr: Caption: Image Format Path: C:\Users\CHRS\Documents\CHRS Databases\Capitol Hill Phase 1D - 11 to 15th St\Database\Pictures\Square 1032 - Re-Sized\ File: 311_Tennessee_Avenue_NE_rear_looking_N W.JPG Date: Photog: Code:: R: Fr:		Databases St\Databas	Capitol Hill se\Pictures\	l Phase 1D - 1 Square 1032 -	Re-Sized			
Code:: R: Fr: Caption: Undisplayable Image Format Path: C:\Users\CHRS\Documents\CHRS Databases\Capitol Hill Phase 1D - 11 to 15th St\Databases\Pictures\Square 1032 - Re-Sized\ File: 311_Tennessee_Avenue_NE_rear_looking_N W.JPG Date:: Photog: Code:: R: Fr:	File:		essee_Aven	ue_NE_facad	e_looking_			
Caption: Undisplayable Image Format Path: C:\Users\CHRS\Documents\CHRS Databases\Capitol Hill Phase 1D - 11 to 15th St\Database\Pictures\Square 1032 - Re-Sized\ File: 311_Tennessee_Avenue_NE_rear_looking_N W.JPG Date:: Photog: Code:: R: Fr: PHOTOS - B/W OR NON-DIGITIZED	Date::		Photog:					
Path: C:\Users\CHRS\Documents\CHRS Databases\Capitol Hill Phase 1D - 11 to 15th St\Database\Pictures\Square 1032 - Re-Sized\ File: 311_Tennessee_Avenue_NE_rear_looking_N W.JPG Date:: Photog: Code:: R: Fr:	Code::			R:	Fr:			
Date:: Photog: Code:: R: Fr: PHOTOS - B/W OR NON-DIGITIZED		Databases St\Databas 311_Tenne	<pre>\Capitol Hill se\Pictures\?</pre>	l Phase 1D - 1 Square 1032 -	Re-Sized	Undispla	yable Image Format	
PHOTOS - B/W OR NON-DIGITIZED	Date::		Photog:					
	Code::		_	R:	Fr:			
Photo Code Roll Frame(s) Date Photographer Caption	РНОТС	DS - B/W O	R NON-DI	GITIZED				
	Photo C	ode	Roll	Frame(s)	Date	Photographer	Caption	
MISCELLANEOUS NOTES DATA	MISCE	LLANEOU	S NOTES [DATA				
Notes:	Notes:							
PERMIT DATA	PERMI	T DATA						
Permit Issue Date Number Type Remarks	Permit I	ssue Date		Number Type	•	Remarks		

06/17/1911		5861 Build					
Permit Notes:	:						
BIBLIOGRA	APHIC DATA						
Short Citation	1		Туре	Date	Remarks	 	
Bibliographic	Notes:						
SIGNIFICA	NCE DATA						
Study Unit							
Code	Criteria						

Date	Individual	Action
11/5/2010	Dayton (MSD), Maria	Record Updated
11/5/2010	Dayton (MSD), Maria	Record Created

ID Number: 1032-0027

BASICS DATA

ID Numbe	er: 1032-	0027	Year Built:	1911	Dat	a Source:	Permit
Number	Extended	Street		(Quad	Type of Add	dress
309		Tennessee /	Avenue	I	NE	Current	
Name(s)				Type of N	ame		
Rowhous	e, 309 Tenn	essee Avenu	e, N.E.	Common			
TaxCode	TaxCode2	2 TaxCode3	Туре	Explain			
1032/002	7		Square/Lot	Current			

STATUS/PURPOSE/USE DATA

Resource Type:	Building		Sta	atus Currer	nt: Extant	
Desig. Status:	Historic		Qu	ality:		
Purpose:	Rowhouse		Co	ndition:	Good	
Function/Use		Start	Source	Stop	Source	Explain
Residential (Sir	ngle-Family)	1911	Permit			Historic/Current

CONSTRUCTION DATA

Construction Event	Start	Source	Stop	Source	Cost Source
Orig Construction	1911	Permit			2500 Permit
Construction Event	Asso	ciation		Associated	Name
Orig Construction	Arch	itect		Turner, Sa	muel R.
Orig Construction	Build	ler		Burn, Jam	es D.
Orig Construction	Owne	er		Burn, Jame	es D.
Construction Notes:					
One of ten similar dwellin	ngs constructed	I from the sam	ne permit (#	5861).	

PEOPLE/EVENTS DATA

Racial Segregation Status:

SETTING/SHAPE/SIZE DATA

Surroundings:	Urban		Cross Reference N	lotes:	
Streetscape: Relate to Othr Bldgs:	Intact				
Relate to Street:	Raised Front Yard/Setback				
Massing:	Row Building/Front Porch				
Footprint:	Rectangular				
Number Stories:	2				
Bays Wide:	3	I	L		
Height:		Outbuild	ling Type	Contributing Status	
Width:	19	-			
Depth/Length:	33				
SqFt:					
Volume:					
Lot Width					
Lot Depth/Length:		Outbuild	ling Notes:		
Lot SqFt:					
Acreage:					
Has Driveway:]				

Architectural Style(s)

Classical Revival

Exterior & Architectural Notes:

October 2010: Constructed in 1911 by James D. Burn, this two-story, three-bay Classical Revival-style single-family rowhouse is one of ten similar dwellings constructed from the same permit (#5861). Set on a solid brick foundation, this brick dwelling is faced with Flemish-bond brick. A sloping roof caps the building and is accented by a molded metal cornice. The façade (northwest elevation) is fenestrated with a single-leaf, paneled wood door with lights (surmounted by a single-light transom) and 1/1, double-hung, vinyl-sash windows. A concrete lintel accents each opening. A one-story, one-bay porch is located on the façade and is set on a brick pier foundation with decorative concrete block infill. The flat roof of the porch features overhanging eaves and is supported by metal filigree posts. Metal balusters finish the porch. Visible fenestration on the rear (southeast) elevation consists of a single-leaf door and 1/1, double-hung, vinyl-sash windows. Each opening is topped by a two-course, rowlock brick segmental arch.

Site Notes:

October 2010: This two-story, single-family rowhouse is located on the southeast side of Tennessee Avenue, N.E. and is set back approximately fifteen feet from the concrete sidewalk. The raised, grassy front yard is marked by mature shrubs and is bounded by a retaining wall. A metal chain-link fence surrounds the front yard. A wood fence surrounds the backyard.

NOTABLE FEATURES DATA

Component

Feature

EXTERIOR MATERIALS DATA

Roof Component Material Color Treatment Source	
Wall Component Material Color Treatment Source	
Structure Component Material Feature Source	

Materials Notes:

WINDOW/DOOR/INTERIOR DATA

Window Location	Aperture Shape	Туре	Lights	Material	
Door Location	Aperture Shape	Туре	Pamels	Material	

Notable Interior Plan(s)

Notable Interior Feature(s)

Interior Notes:

PLAN/SURVEY/DESIGNATION DATA

Neighborhood: Subdivision: Ward/ANC:	Capitol Hill	Historic District(s)
Zoning: Contributing:		Designation Event(s)
Survey(s)		Level(s) of Investigation

PHOTOS - DIGITIZED

Caption:

Undisplayable Image Format

Path:	Databases		ents\CHRS Phase 1D - 11 Square 1032 - F			
File:	309_Tenne NE.JPG	essee_Avenu	ue_NE_facade_	looking_		
Date::		Photog:				
Code::			R:	Fr:		
Caption	:					
					Undispla	ayable Image Format
Path:	Databases St\Databas	se\Pictures\S	Phase 1D - 11 Square 1032 - F	Re-Sized\		
File:	309_Tenne SSE.JPG	essee_Avenu	ie_NE_facade_	_looking_		
Date::		Photog:				
Code::			R:	Fr:		
Path: File:	Databases St\Databas	se\Pictures\S	eents\CHRS Phase 1D - 11 Square 1032 - F Ie_NE_rear_lo	Re-Sized\	Undispla	ayable Image Format
Date::		Photog:				
Code::			R:	Fr:		
		R NON-DIG				
Photo C	Code	Roll	Frame(s)	Date	Photographer	Caption
MISCE		S NOTES D	АТА			
Notes:						
PERMI	IT DATA					
Permit I	ssue Date	1	Number Type		Remarks	
06/17/19			5861 Build			

Permit Note	es:				
BIBLIOG	RAPHIC DATA				
Short Citati	on	Туре	Date	Remarks	
Bibliograph	ic Notes:				
SIGNIFIC	ANCE DATA				
Study Unit					
Code	Criteria				

Date	Individual	Action
11/5/2010	Dayton (MSD), Maria	Record Updated
11/5/2010	Dayton (MSD), Maria	Record Created

ID Number: 1032-0026

BASICS DATA

ID Numbe	ID Number: 1032-0026		Year Built:	1911 Da	ata Source:	Permit
Number	Extended	Street		Qua	ad Type of Ad	dress
307		Tennessee /	Avenue	NE	Current	
Name(s)				Type of Nam	e	
Rowhous	se, 307 Tenn	essee Avenu	e, N.E.	Common		
TaxCode	1 TaxCode2	2 TaxCode3	Туре	Explain		
1032/002	6		Square/Lot	Current		

STATUS/PURPOSE/USE DATA

Resource Type:	Building		Sta	atus Currer	nt: Extant	
Desig. Status:	Historic		Qu	ality:		
Purpose:	Rowhouse		Co	ndition:	Good	
Function/Use		Start	Source	Stop	Source	Explain
Residential (Sir	ngle-Family)	1911	Permit			Historic/Current

CONSTRUCTION DATA

Construction Event	Start	Source	Stop	Source	Cost Source	
Orig Construction	1911	Permit			2500 Permit	
Construction Event	Asso	ciation		Associated Name		
Orig Construction	Arch	Architect		Turner, Samuel R.		
Orig Construction	Build	ler		Burn, James D.		
Orig Construction	Own	er		Burn, Jame	es D.	
Construction Notes:						
One of ten similar dwellin	ngs constructed	I from the sam	ne permit (#	5861).		

PEOPLE/EVENTS DATA

Racial Segregation Status:

SETTING/SHAPE/SIZE DATA

Surroundings:	Urban		Cross Reference N	lotes:
Streetscape:	Intact			
Relate to Othr Bldgs:	Row (1 of 10)			
Relate to Street:	Raised Front Yard/Setback	ι .		
Massing:	Row Building/Front Porch			
Footprint:	Rectangular			
Number Stories:	2			
Bays Wide:	3			
Height:		Outbuild	ling Type	Contributing Status
Width:	19			
Depth/Length:	33			
SqFt:				
Volume:				
Lot Width				
Lot Depth/Length:		Outbuild	ling Notes:	
Lot SqFt:				
Acreage:				
Has Driveway:				

Architectural Style(s)

Classical Revival

Exterior & Architectural Notes:

October 2010: Constructed in 1911 by James D. Burn, this two-story, three-bay Classical Revival-style single-family rowhouse is one of ten similar dwellings constructed from the same permit (#5861). Set on a solid brick foundation, this brick dwelling is faced with Flemish-bond brick. A sloping roof caps the building and is accented by a molded metal cornice. The façade (northwest elevation) is fenestrated with a single-leaf, paneled wood door with lights (surmounted by a single-light transom) and 1/1, double-hung, vinyl-sash windows. A concrete lintel accents each opening. A one-story, one-bay porch is located on the façade and is set on a brick pier foundation with decorative concrete block infill. The flat roof of the porch features overhanging eaves and is supported by metal filigree posts. Metal balusters finish the porch. Visible fenestration on the rear (southeast) elevation consists of a single-leaf door, 1/1, double-hung, vinyl-sash windows, and an oriel window. The oriel is composed of 1/1, double-hung, vinyl-sash windows. Each opening is topped by a two-course, rowlock brick segmental arch. A one-story, one-bay porch shelters the door and is set on a pier foundation with wood lattice infill. A metal awning, supported by metal filigree posts, caps the porch.

Site Notes:

October 2010: This two-story, single-family rowhouse is located on the southeast side of Tennessee Avenue, N.E. and is set back approximately fifteen feet from the concrete sidewalk. The raised, grassy front yard is marked by mature shrubs and is bounded by a stone retaining wall. A metal chain-link fence surrounds the front yard, which is accessed via a concrete walkway. The backyard is laid with brick and is surrounded by a metal chain-link fence.

NOTABLE FEATURES DATA

Component

Feature

EXTERIOR MATERIALS DATA

Roof Component	Material	Color	Treatment	Source	
Wall Component	Material	Color	Treatment	Source	
Structure Component	Material	Feature		Source	
Materials Notes:					

WINDOW/DOOR/INTERIOR DATA

Window Location	Aperture Shape	Туре	Lights	Material	
Door Location	Aperture Shape	Туре	Pamels	Material	
Notable Interior Pla	an(s)		Notable Interior Feature(s)		
Interior Notes:					
PLAN/SURVEY/	DESIGNATION DATA				
Neighborhood:	Capitol Hill		Historic District(s)		
Subdivision:					
Ward/ANC:					
Zoning:			Designation Event(s)		
Contributing:					

Survey((s)				Level(s) of Investigat	ion
Capitol	Hill - Phase 1D				Permit Research Reconnaissance Su	ırvey
РНОТ	OS - DIGITIZED)				
Caption	.:					
Path:	C:\Users\CHR\$ Databases\Cap			l to 15th	Undispla	ayable Image Format
File:	St\Database\Pi 307_Tennesse E.JPG					
Date::		notog:				
Code::		ieteg.	R:	Fr:		
Caption	:					
					Undispla	ayable Image Format
Path:	C:\Users\CHR Databases\Cap St\Database\Pi	oitol Hill F	Phase 1D - 1			
File:	307_Tennesse S.JPG	e_Avenu	e_NE_facade	_looking_		
Date::		notog:				
Code::			R:	Fr:		
Caption	::					
					Undispla	ayable Image Format
Path:	C:\Users\CHRS Databases\Cap St\Database\Pi	oitol Hill F	hase 1D - 1 ⁻			
File:	307_Tennesse W.JPG		-			
Date::		notog:				
Code::		Ū	R:	Fr:		
PHOT	OS - B/W OR N					
Photo C			Frame(s)	Date	Photographer	Caption
1 11010 C			1 101110(5)	Dale	i notographer	барион
MISCE		OTES D	ATA			
Notes:						
PERM	IT DATA					
Permit I	Issue Date	N	umber Type		Remarks	
06/17/1	911		5861 Build			

Permit Note	es:				
BIBLIOGF	RAPHIC DATA				
Short Citatio	on	Туре	Date	Remarks	
Bibliographi	ic Notes:				
SIGNIFIC	ANCE DATA				
Study Unit					
Code	Criteria				

ID Number: 1032-0025

BASICS DATA

ID Numbe	ID Number: 1032-0025		Year Built:	1911 Data Source:			Permit
Number	Extended	Street			Qua	d Type of Ad	dress
305		Tennessee /	Avenue		NE	Current	
Name(s)				Type of	Name)	
Rowhous	se, 305 Tenn	essee Avenue	e, N.E.	Commo	n		
TaxCode	1 TaxCode2	2 TaxCode3	Туре	Explain			
1032/002	5		Square/Lot	Curren	t		

STATUS/PURPOSE/USE DATA

Resource Type:	Building		Sta	atus Currer	nt: Extant	
Desig. Status:	Historic		Qu	ality:		
Purpose:	Rowhouse		Co	ndition:	Good	
Function/Use		Start	Source	Stop	Source	Explain
Residential (Sir	ngle-Family)	1911	Permit			Historic/Current

CONSTRUCTION DATA

Construction Event	Start	Source	Stop	Source	Cost Source		
Orig Construction	1911	Permit			2500 Permit		
Construction Event	Association		Associated Name		Name		
Orig Construction	Architect			Turner, Samuel R.			
Orig Construction	Build	ler		Burn, James D.			
Orig Construction	Owne	er		Burn, Jame	es D.		
Construction Notes:							
One of ten similar dwellin	gs constructed	I from the sam	e permit (#5	5861).			

PEOPLE/EVENTS DATA

Racial Segregation Status:

SETTING/SHAPE/SIZE DATA

Surroundings:	Urban		Cross Reference N	lotes:
Streetscape:	Intact			
Relate to Othr Bldgs:				
Relate to Street:	Raised Front Yard/Setback	۲ ۲		
Massing:	Row Building/Front Porch			
Footprint:	Rectangular			
Number Stories:	2			
Bays Wide:	3			
Height:		Outbuild	ling Type	Contributing Status
Width:	19			
Depth/Length:	33			
SqFt:				
Volume:				
Lot Width				
Lot Depth/Length:		Outbuild	ling Notes:	
Lot SqFt:				
Acreage:				
Has Driveway:				

Architectural Style(s)

Classical Revival

Exterior & Architectural Notes:

October 2010: Constructed in 1911 by James D. Burn, this two-story, three-bay Classical Revival-style single-family rowhouse is one of ten similar dwellings constructed from the same permit (#5861). Set on a solid brick foundation, this brick dwelling is faced with Flemish-bond brick. A sloping roof caps the building and is accented by a molded metal cornice. The façade (northwest elevation) is fenestrated with a single-leaf, paneled metal door with an oval light (surmounted by a single-light transom) and 1/1, double-hung, vinyl-sash windows. A concrete lintel accents each opening. A one-story, one-bay porch is located on the façade and is set on a stone-veneered pier foundation with stone infill. The flat roof of the porch features overhanging eaves and is supported by stone posts set upon stone pedestals. Metal balusters finish the porch. Visible fenestration on the rear (southeast) elevation consists of 1/1, double-hung, vinyl-sash windows. Each opening is topped by a two-course, rowlock brick segmental arch.

Site Notes:

October 2010: This two-story, single-family rowhouse is located on the southeast side of Tennessee Avenue, N.E. and is set back approximately fifteen feet from the concrete sidewalk. The raised, grassy front yard is marked by mature shrubs and is bounded by a stone retaining wall. A metal chain-link fence surrounds the front yard, which is accessed via a concrete walkway. The backyard is laid with brick and is surrounded by a wood fence.

NOTABLE FEATURES DATA

Comp	onent
------	-------

Feature

EXTERIOR MATERIALS DATA

Roof Component	Material	Color	Treatment	Source	
Wall Component	Material	Color	Treatment	Source	
Structure Component	Material	Feature		Source	

Materials Notes:

WINDOW/DOOR/INTERIOR DATA

Window Location	Aperture Shape	Туре	Lights	Material	
Door Location	Aperture Shape	Туре	Pamels	Material	

Notable Interior Plan(s)

Notable Interior Feature(s)

Interior Notes:

PLAN/SURVEY/DESIGNATION DATA

Neighborhood: Subdivision: Ward/ANC:	Capitol Hill	Historic District(s)
Zoning: Contributing:		Designation Event(s)
Survey(s)		Level(s) of Investigation

PHOTOS - DIGITIZED

Caption:

Undisplayable Image Format

Path:	Path: C:\Users\CHRS\Documents\CHRS Databases\Capitol Hill Phase 1D - 11 to 15th St\Database\Pictures\Square 1032 - Re-Sized\							
File:	305_Tenno E.JPG	essee_Avenu	ue_NE_facade_l	ooking_				
Date::		Photog:						
Code::			R:	Fr:				
Caption	:							
					Undispla	ayable Image Format		
Path:	Databases St\Databas	se\Pictures\S	Phase 1D - 11 t Square 1032 - Ro	e-Sized\				
File:	305_Tenno SE.JPG	essee_Avenu	le_NE_facade_l	ooking_				
Date::		Photog:						
Code::			R:	Fr:				
Path: File:	Databases St\Databas	se\Pictures\S	nents\CHRS Phase 1D - 11 t Square 1032 - Ro Je_NE_rear_loo	e-Sized\	Undispla	ayable Image Format		
Date::		Photog:						
Code::			R:	Fr:				
рното	os - B/W C	R NON-DIG	BITIZED					
Photo C	Code	Roll	Frame(s)	Date	Photographer	Caption		
MISCE		S NOTES D	ΑΤΑ					
Notes:								
PERMI	IT DATA							
Permit I	ssue Date	1	Number Type		Remarks			
06/17/19			5861 Build					

Permit Note	es:				
BIBLIOG	RAPHIC DATA				
Short Citati	on	Туре	Date	Remarks	
Bibliograph	ic Notes:				
SIGNIFIC	ANCE DATA				
Study Unit					
Code	Criteria				

Date	Individual	Action
11/5/2010	Dayton (MSD), Maria	Record Updated
11/5/2010	Dayton (MSD), Maria	Record Created

ID Number: 1032-0024

BASICS DATA

ID Numbe	er: 1032 -	0024	Year Built:	1911	Data Source:	Permit
Number	Extended	Street		Qu	ad Type of Ac	dress
303		Tennessee A	Avenue	N	E Current	
Name(s)				Type of Na	ne	
Rowhouse, 303 Tennessee Avenue, N.E.			Common			
TaxCode	1 TaxCode2	2 TaxCode3	Туре	Explain		
1032/002	4		Square/Lot	Current		

STATUS/PURPOSE/USE DATA

Resource Type:	•				nt: Renovated	
Desig. Status:	Historic		Qu	ality:		
Purpose:	Rowhouse		Co	ndition:	Good	
Function/Use		Start	Source	Stop	Source	Explain
Residential (Sin	gle-Family)	1911	Permit			Historic/Current

CONSTRUCTION DATA

Construction Event	Start	Source	Stop	Source	Cost Source		
Addition (Top)	ca. 2000	Site Visit/Map					
Orig Construction	1911	Permit			2500 Permit		
Construction Event	Associa	ation		Associated	Name		
Orig Construction	Archite	Architect		Turner, Samuel R.			
Orig Construction	Builder			Burn, James D.			
Orig Construction	Owner	Owner		Burn, Jame	es D.		
Construction Notes:							
One of ten similar dwellings constructed from the same permit (#5861).							

PEOPLE/EVENTS DATA

Racial Segregation Status:

SETTING/SHAPE/SIZE DATA

Surroundings:	Urban	Cross Reference Notes:	
Streetscape:	Intact		
Relate to Othr Bldgs	: Row (1 of 10)		
Relate to Street:	Front Yard w/ Projection		
Massing:	Row Building/Front Porch		
Footprint:	Rectangular		
Number Stories:	2		
Bays Wide:	3		
Height:		Outbuilding Type	Contributing Status
Width:	19		
Depth/Length:	33		
SqFt:			
Volume:			
Lot Width			
Lot Depth/Length:		Outbuilding Notes:	
Lot SqFt:			
Acreage:			
Has Driveway:]		

Architectural Style(s)

Classical Revival

Exterior & Architectural Notes:

October 2010: Constructed in 1911 by James D. Burn, this two-story, three-bay Classical Revival-style single-family rowhouse is one of ten similar dwellings constructed from the same permit (#5861). Set on a solid brick foundation, this brick dwelling is faced with Flemish-bond brick. A molded metal cornice accents the roof. The façade (northwest elevation) is fenestrated with a single-leaf, paneled wood door (surmounted by a single-light transom) and 1/1, double-hung, vinyl-sash windows. A concrete lintel accents each opening. A one-story, one-bay porch is located on the façade. The metal awning roof of the porch is supported by metal filigree posts. Metal balusters finish the porch. Visible fenestration on the rear (southeast) elevation consists of 1/1, double-hung, vinyl-sash windows. Each opening is topped by a two-course, rowlock brick segmental arch.

A one-story enclosed porch is located on the rear (southeast) elevation of the dwelling and is capped by a sloping roof. The wood-frame addition is clad with Hardieplank siding. Fenestration was not visible from the public right-of-way.

A third story, constructed ca. 2000, is located on the roof of the dwelling. Emulating a mansard roof, covered with asphalt shingles, this addition is marked by three gabled dormers on the northwest elevation. Each dormer holds a 1/1, double-hung, vinyl-sash window. The rear elevation of the addition is clad with German vinyl siding and is fenestrated with 1/1, double-hung, vinyl-sash windows.

Site Notes:

October 2010: This two-story, single-family rowhouse is located on the southeast side of Tennessee Avenue, N.E. and is set back approximately fifteen feet from the concrete sidewalk. The raised front yard is marked by mature shrubs, foundation plantings, and small trees and is bounded by a stone retaining wall. A metal milled point fence surrounds the front yard, which is accessed via a concrete walkway. A wood fence surrounds the backyard.

NOTABLE FEATURES DATA

Feature

EXTERIOR MATERIALS DATA

Roof Component	Material	Color	Treatment	Source	
Wall Component	Material	Color	Treatment	Source	
Structure Component	Material	Feature		Source	

Window Location	Aperture Shape	Туре	Lights	Material
Door Location	Aperture Shape	Туре	Pamels	Material
Notable Interior Plar	n(s)		Notable Interior Feature(s)	
Interior Notes:				
PLAN/SURVEY/D	DESIGNATION DATA			
PLAN/SURVEY/D	ESIGNATION DATA		Historic District(s)	
PLAN/SURVEY/D Neighborhood: (Subdivision:			Historic District(s) Designation Event(s)	
PLAN/SURVEY/D Neighborhood: (Subdivision: Ward/ANC: Zoning:				

PHOTOS - DIGITIZED

Caption:

Path:	C:\Users\CHRS\Documen Databases\Capitol Hill Ph St\Database\Pictures\Squ	ase 1D - 1	
File:	303_Tennessee_Avenue_ E.JPG	NE_facad	e_looking_
Date::	Photog:		
Code::		R:	Fr:

Caption:

Undisplayable Image Format

Undisplayable Image Format

Path: File:	C:\Users\CHRS\Documer Databases\Capitol Hill P St\Database\Pictures\Sq 303_Tennessee_Avenue SE.JPG	hase 1D uare 103	· 11 to 15th 2 - Re-Sized\
Date::	Photog:		
Code::		R:	Fr:

Undisplayable Image Format

Path:	n: C:\Users\CHRS\Documents\CHRS Databases\Capitol Hill Phase 1D - 11 to 15th St\Database\Pictures\Square 1032 - Re-Sized\								
File:	303_Tenn W.JPG	essee_Aven	ue_NE_rear_l	ooking_N					
Date::		Photog:							
Code::		_	R:	Fr:					
PHOT	OS - B/W (DR NON-DIC	GITIZED						
Photo C	Code	Roll	Frame(s)	Date	Photogr	apher	Caption		
MISCE		IS NOTES [DATA						
Notes:									
PERM	IT DATA								
Permit	Issue Date		Number Type		Remarks				
06/17/1	911		5861 Build	I					
Permit	Notes:								
BIBLIC	OGRAPHIC	DATA							
Short C	Citation			Туре	Date	Remarks			
Bibliogr	aphic Notes								
Dibilogi									
SIGNI	FICANCE I	ΔΤΔ							
Study L									
Code	Crit	eria					_		

Date	Individual	Action
11/5/2010	Dayton (MSD), Maria	Record Updated
11/5/2010	Dayton (MSD), Maria	Record Created

ID Number: 1032-0023

BASICS DATA

ID Numbe	er: 1032-	0023	Year Built:	1911	Da	ta Source:	Permit
Number	Extended	Street			Quad	d Type of Ad	dress
301		Tennessee /	Avenue		NE	Current	
Name(s)				Type of I	Name		
Rowhous	se, 301 Tenn	essee Avenu	e, N.E.	Commo	n		
TaxCode	1 TaxCode2	2 TaxCode3	Туре	Explain			
1032/002	3		Square/Lot	Current			

STATUS/PURPOSE/USE DATA

Resource Type:	Building		Sta	atus Currer	nt: Extant	
Desig. Status:	Historic		Qu	ality:		
Purpose:	Rowhouse		Co	ndition:	Good	
Function/Use		Start	Source	Stop	Source	Explain
Residential (Sir	ngle-Family)	1911	Permit			Historic/Current

CONSTRUCTION DATA

Construction Event	Start	Source	Stop	Source	Cost Source
Orig Construction	1911	Permit			2500 Permit
Construction Event	Asso	ciation		Associated	Name
Orig Construction	Arch	itect		Turner, Sa	muel R.
Orig Construction	Build	ler		Burn, Jam	es D.
Orig Construction	Own	Owner		Burn, James D.	
Construction Notes:					
One of ten similar dwellin	ngs constructed	I from the sam	ne permit (#	5861).	

PEOPLE/EVENTS DATA

Racial Segregation Status:

SETTING/SHAPE/SIZE DATA

Surroundings:	Urban	Cro	oss Reference N	otes:
Streetscape:	Intact			
	E Row End (1 of 10)	_		
Relate to Street:	Raised Front Yard/Setback			
Massing:	Row Building/Front Porch			
Footprint:	L-Shaped			
Number Stories:	2			
Bays Wide:	3			
Height:		Outbuilding	Туре	Contributing Status
Width:	19			
Depth/Length:	33			
SqFt:				
Volume:				
Lot Width				
Lot Depth/Length:		Outbuilding	Notes:	
Lot SqFt:				
Acreage:				
Has Driveway: [

Architectural Style(s)

Classical Revival

Exterior & Architectural Notes:

October 2010: Constructed in 1911 by James D. Burn, this two-story, three-bay Classical Revival-style single-family rowhouse is one of ten similar dwellings constructed from the same permit (#5861). Set on a solid brick foundation, this brick dwelling is clad with Permastone. A sloping roof caps the building and is accented by a molded metal cornice. An interior-side brick chimney rises from the southwest elevation and has a plain cap. The façade (northwest elevation) is fenestrated with a single-leaf, paneled wood door (surmounted by a single-light transom) and 1/1, double-hung, vinylsash windows. A one-story, one-bay porch is located on the facade and is set on a Permastone-clad pier foundation with Permastone-clad infill. The flat roof of the porch features overhanging eaves and is supported by Permastone-clad posts set upon Permastone-clad pedestals. Metal balusters finish the porch. The southwest (side) elevation has fenestration that is consistent with the facade. A full-height projecting bay is located on the rear (southeast) elevation of the dwelling and is original. Visible fenestration consists of 1/1, double-hung, vinyl-sash windows. A one-story, one-bay enclosed porch is located on the rear elevation of the bay and is set on a brick pier foundation with honeycomb brick infill. The wood-frame enclosed porch is clad with asbestos shingles and is capped by a shed roof. A single-leaf door and singlelight windows fenestrate the enclosed porch.

Site Notes:

October 2010: This two-story, single-family rowhouse is located on the northeast corner of Tennessee Avenue, N.E. and C Street, N.E. and is set back approximately fifteen feet from the concrete sidewalk. The raised, grassy front yard is landscaped with mature shrubs and foundation plantings and is bounded by a stone retaining wall. A metal milled point fence surrounds the yard.

NOTABLE FEATURES DATA

Component	Feat	ure				
EXTERIOR MATE	RIALS DATA					
Roof Component	Material	Color	Treatment	Source		
Wall Component	Material	Color	Treatment	Source		
Structure Component	Material	Feature		Source		
Materials Notes:						
WINDOW/DOOR/II	NTERIOR DATA					
Window Location	Aperture Shape	Туре	Liç	ghts	Material	
Door Location	Aperture Shape	Туре	Pa	mels	Material	
Notable Interior Plan(s)	Notable Interior F	eature(s)			
Interior Notes:						
PLAN/SURVEY/DE	SIGNATION DATA					
Neighborhood: Ca Subdivision:	apitol Hill		Historic District(s)			

2 Ward/ANC: Zoning

Designation Event(s)

Survey(s)

Capitol Hill - Phase 1D

Level(s) of Investigation

Permit Research Reconnaissance Survey

PHOTOS - DIGITIZED

Caption:

		Undisplayable Image Format			
Path:	C:\Users\CHRS\Documents\CHRS Databases\Capitol Hill Phase 1D - 11 to 15th St\Database\Pictures\Square 1032 - Re-Sized\				
File:	301_Tennessee_Avenue_NE_facade_looking_ NE.JPG				
Date::	Photog:				
Code::	R: Fr:				
Caption Path:	C:\Users\CHRS\Documents\CHRS	Undisplayable Image Format			
r atri.	Databases\Capitol Hill Phase 1D - 11 to 15th St\Database\Pictures\Square 1032 - Re-Sized\				
File:	301_Tennessee_Avenue_NE_facade_looking_ SE.JPG				
Date::	Photog:				
Code::	R: Fr:				
Caption	:				

Undisplayable Image Format

Path:	C:\Users\CHRS\Documents\CHRS Databases\Capitol Hill Phase 1D - 11 to 15th St\Database\Pictures\Square 1032 - Re-Sized\					
File:	301_Tennessee_Avenue W.JPG	_NE_rear	_looking_NN			
Date::	Photog:					
Code::		R:	Fr:			
-						

Caption:

Undisplayable Image Format

Path: File:	C:\Users\CHRS\Documents\CHRS Databases\Capitol Hill Phase 1D - 11 to 15th St\Database\Pictures\Square 1032 - Re-Sized\ 301_Tennessee_Avenue_NE_rear_looking_N W.JPG					
Date::	Photog:					
Code::		R:	Fr:			

PHOTOS - B/V	OR NON-	DIGITIZED						
Photo Code	Roll	Frame	e(s)	Date	Photog	rapher	Caption	
MISCELLANE		S DATA						
Notes:								
PERMIT DATA								
Permit Issue Dat	e	Number	Туре		Remarks			
06/17/1911		5861	Build					
Permit Notes:								
BIBLIOGRAPH	IIC DATA							
Short Citation				Туре	Date	Remarks		
Bibliographic Not	es:							
SIGNIFICANC	E DATA							
Study Unit								
Code C	Criteria						_	
DATA PROCE	SOING EVE	INIS DALA	\					

Date	Individual	Action
11/5/2010	Dayton (MSD), Maria	Record Updated
11/5/2010	Dayton (MSD), Maria	Record Created