ID Number: 1051-0804

BASICS DATA

ID Numbe	er: 1051-	0804	Year	Built: 1890	Da [.]	ta Source:	Permit		
Number	Extended	Street			Quad	d Type of Add	dress		
642 642	(1-2)	15th Street 15th Street			NE NE	Current Historic			
1449		G Street			NE	Historic			
Name(s)				Тур	pe of Name	1			
Dwelling	& Store, 642	15th Street,	N.E.	Co	mmon				
TaxCode	1 TaxCode2	TaxCode3	Туре	E>	kplain				
1051/080	4		Square/	Lot Cι	urrent				
STATUS	S/PURPOSE	USE DATA							
Resource	Type: Build	ling			Status Cur	rent: Extant			
Desig. Sta	atus: Histo	oric			Quality:				
Purpose:	Res/	Commercial			Condition:	Good			
Function/	Use		Start	Source	Stop	Ş	Source	Explain	
	ial/Commerc ial (Multi-Far		1890	Permit				Historic Current	
CONSTR	RUCTION D	ΑΤΑ							
Construct	tion Event	St	art	Source	Stop	Source	e	Cost Source	
Orig Con	struction	18	390	Permit				5500 Permit	
Construct	tion Event		Associa	tion		Asso	ciated Na	me	
Orig Con	struction		Builder			Wald	dron, Rob	ert	
Orig Con	struction		Owner			Wald	dron, Rob	ert	
Construct	tion Notes:								

PEOPLE/EVENTS DATA

Racial Segregation Status:

Surroundings:	Urban	Cross Reference Notes:	
Streetscape:	Intact		
Relate to Othr Bldgs:	Attached (1 side)		
Relate to Street:	Face on Setback Line		
Massing:	Block (irregular)		
Footprint:	Rectangular (w/ side bays)		
Number Stories:	2		
Bays Wide:	5		
Height:		Outbuilding Type	Contributing Status
Width:	20		
Depth/Length:	50		
SqFt:			
Volume:			
Lot Width			
Lot Depth/Length:		Outbuilding Notes:	
Lot SqFt:			
Acreage:			
Has Driveway:			

STYLE/EXTERIOR DATA

Architectural Style(s)

Queen Anne

Exterior & Architectural Notes:

October 2010: This building was constructed in 1890 by owner/builder Robert Waldron as a store and single-family residence. It has been rehabilitated and now is used as a condominium building. Based on historic maps, the northeast corner of the building was removed (reportedly damaged by fire) between 1904 and 1928. The corner was rebuilt with the same footprint ca. 1950. The original portion of the building is two stories high and three bays wide, facing G Street. The building sits on a solid brick foundation and is constructed of seven-course, American-bond brick. The sloping roof is obscured by a parapet with a molded metal cornice and brick corbeling. Fenestration consists of single and paired 1/1, double-hung, vinyl-sash windows with concrete lug sills. Window openings have two-course segmental brick arches or jack brick arches. A full-height, three-sided canted bay is located on the façade (north elevation) and has dog-leg brick at the corners. The main entry, a single-leaf door, is capped by a large transom and is edged by sidelights. The two-story rectangular projecting bay is located on the northeast corner. It has a flat roof with metal coping and is fenestrated with 1/1, double-hung, vinyl-sash windows with brick rowlock sills and soldier-brick lintels. The projecting bay is flanked by single-leaf entries on the main block that have a large one-light transom and sidelights.

Site Notes:

October 2010: This dwelling sits on the southwest corner of C Street, N.E. and 13th Street, N.E. on a grassy level lot enclosed with a metal chain-link fence. The building has a setback of approximately 10 feet from the public brick sidewalk. A concrete paved driveway is located to the west of the house.

NOTABLE FEATURES DATA

Component	Feat	ture			
EXTERIOR MATERIA	LS DATA				
Roof Component	Material	Color	Treatment	Source	
Wall Component	Material	Color	Treatment	Source	
Structure Component	Material	Feature		Source	
Materials Notes:					

WINDOW/DOOR/	INTERIOR DATA				
Window Location	Aperture Shape	Туре	Lights	Material	
Door Location	Aperture Shape	Туре	Pamels	Material	
Notable Interior Plan(s)			Notable Interior Feature(s)		
Interior Notes:					
PLAN/SURVEY/D	DESIGNATION DATA				

Neighborhood: Capitol Hill		Historic District(s)	
Subdivision:			
Ward/ANC:			
Zoning:		Designation Event(s)	
Contributing:			
Survey(s)		Level(s) of Investigation	
Capitol Hill - Phase 1D		Permit Research	
		Reconnaissance Survey	

PHOTOS - DIGITIZED

Caption:



 Path:
 C:\Users\CHRS\Documents\CHRS

 Databases\Capitol Hill Phase 1D - 11 to 15th

 St\Database\Pictures\Square 1051 - Re-Sized\

 File:
 642_15th_Street_NE_facade_looking_SE.JPG

Date:: Photog: Code:: R: Fr:

Caption:

 Path:
 C:\Users\CHRS\Documents\CHRS Databases\Capitol Hill Phase 1D - 11 to 15th St\Database\Pictures\Square 1051 - Re-Sized\

 File:
 642_15th_Street_NE_side_looking_W.JPG

 Date::
 Photog:

 Code::
 R:
 Fr:





Path:	C:\Users\CHRS\Documents\CHRS Databases\Capitol Hill Phase 1D - 11 to 15th St\Database\Pictures\Square 1051 - Re-Sized\
File:	642_15th_Street_NE_northeast_corner_lookin g_SW.jpg
Date::	Photog:
Code::	R: Fr:

PHOTOS - B/W C	DR NON-D	IGITIZED)						
Photo Code	Roll	Fram	e(s)	Date	Photograph	ner	Caption		
MISCELLANEOU	JS NOTES	DATA							
Notes:									
PERMIT DATA									
Permit Issue Date		Number	Туре		Remarks				
09/23/1890		0731	Build						
Permit Notes:									-
BIBLIOGRAPHIC	DATA								
Short Citation				Туре	Date	Remarks			
Bibliographic Notes	:								
SIGNIFICANCE I	DATA							 	
Study Unit									

Code Criteria

Date	Individual	Action
11/8/2010	Litowitz (DDL), Dana	Record Updated
11/8/2010	Litowitz (DDL), Dana	Record Created

ID Number: 1051-0150

BASICS DATA

ID Number	: 1051-	-0150	Year	Built: 1893	Da	ta Source:	Permit		
Number	Extended	Street			Qua	d Type of Add	ress		
645		14th Place			NE	Current			
Name(s)				Туре	of Name	9			
Single Dw	elling, 645	14th Place, I	N.E.	Com	mon				
TaxCode1	TaxCode	2 TaxCode3	Туре	Exp	lain				
1051/0150			Square	Lot Cur	rent				
STATUS/	PURPOSI	E/USE DAT/	Δ						
Resource 1			•	S	tatus Cu	rrent: Extant			
Desig. Stat		-		G	Quality:				
Purpose:	Res	idential		C	ondition:	Good			
Function/U	se		Start	Source	Stop	s s	ource	Explain	
Residentia	al (Single-F	amily)	1893	Permit				Historic/Current	
CONSTR		ΟΑΤΑ							
Constructio			start	Source	Stop	Source		Cost Source	
Orig Cons	truction	1	893	Permit				1875 Permit	_
Constructio	on Event		Associa	tion		Asso	ciated Na	ame	
Orig Cons	truction		Builder			Bake	r, Norris	& Lampton	
Orig Cons	truction		Owner			Bake	r, Norris	& Lampton	
Constructio	on Notes:								
One of 8 d	wellings c	onstructed fr	om the sa	ame permit (#	‡2147).				

PEOPLE/EVENTS DATA

Racial Segregation Status:

Surroundings:	Urban	Cross Reference	e Notes:
Streetscape:	Intact		
Relate to Othr Bldgs	S: Attached (1 side)		
Relate to Street:	Face on Line		
Massing:	Row Bldg (Rect. Bay)		
Footprint:	Rectangular		
Number Stories:	2 plus basement		
Bays Wide:	2	<u> </u>	
Height:		Outbuilding Type	Contributing Status
Width:	16		
Depth/Length:	26		
SqFt:			
Volume:			
Lot Width			
Lot Depth/Length:		Outbuilding Notes:	
Lot SqFt:			
Acreage:			
Has Driveway: [

Queen Anne

Romanesque (Richardsonian)

Exterior & Architectural Notes:

October 2010: This two-story, two-bay rowhouse was constructed in 1893 by owner/builder Baker, Norris & Lampton. It is one of eight similar rowhouses constructed from the same permit (# 2147) and exhibits elements of the Richardsonian Romanesque and Queen Anne styles. Set on a solid brick and concrete foundation that is parged on the north side, the brick building is faced with stretcher-bond brick. It is capped by a sloping roof ornamented with a molded metal cornice and checkerboard brick frieze. An interior brick chimney with a plain cap pierces the roof. A two-story bay slightly projects from the plane of the façade (west elevation) and has the same material treatment as the main block with paired window openings. A four-course brick stringcourse is located at the water table. The dwelling is fenestrated with 1/1, double-hung, vinyl-sash windows with rock-faced concrete lintels and sills. The single-leaf entry has a semicircular transom with a semicircular gauged brick arch. The basement level contains paired one-light vinyl sliding windows. Openings on the side elevation have two-course, segmental brick lintels. The rear is fenestrated with 1/1, double-hung, vinyl-sash windows, paired one-light vinyl sliding windows, and a single-leaf door.

Site Notes:

October 2010: This rowhouse sits on the east side of the street on a sloping lot. The building has no setback and is adjacent to the public brick sidewalk. The back yard is enclosed with wood privacy fencing.

NOTABLE FEATURES DATA

Component		Feature				
	RIALS DATA					
Roof Component	Material	Color	Treatment	Source		
Wall Component	Material	Color	Treatment	Source		
Structure Component	Material	Feature		Source		
Materials Notes:						
WINDOW/DOOR/II	NTERIOR DATA					
Window Location	Aperture Shape	Туре	L	ights	Material	
Door Location	Aperture Shape	Туре	Р	amels	Material	
Notable Interior Plan(s)		Notable Interior I	Feature(s)		

Interior Notes:

PLAN/SURVEY/DESIGNATION DATA

Neighborhood:	Capitol Hill	Historic District(s)
Subdivision:		
Ward/ANC:		
Zoning:		Designation Event(s)
Contributing:		

Capitol Hill - Phase 1D

Level(s) of Investigation

Permit Research Reconnaissance Survey

PHOTOS - DIGITIZED

Caption:				14-97 18.00	1 5		
Path: File: Date:: Code::	C:\Users\CHRS\Docu Databases\Capitol Hi St\Database\Pictures 645_14th_Place_NE_ Photog:	II Phase 1E \Square 10	0 - 11 to 15th 51 - Re-Sized\				
Caption:				- The	2° 14		
Path: File: Date:: Code::	C:\Users\CHRS\Docu Databases\Capitol Hi St\Database\Pictures 645_14th_Place_NE_ Photog:	II Phase 1D \Square 10	0 - 11 to 15th 51 - Re-Sized\				
Caption:					Ser to		
Path: File: Date:: Code::	C:\Users\CHRS\Docu Databases\Capitol Hi St\Database\Pictures 645_14th_Place_NE_ Photog:	II Phase 1D \Square 10	0 - 11 to 15th 51 - Re-Sized\				
PHOIC Photo C	OS - B/W OR NON-DI	GITIZED Frame	(s) Da	te Phot	ographer	Caption	
		. 141110			Sabio	Ouption	
MISCE	LLANEOUS NOTES	DATA					
Notes:							
PERMI	T DATA						
Permit Is	ssue Date	Number T		Remarks	5		
04/21/18		2147 E	Build				
Permit N	lotes:						

BIBLIOGRAPHIC DATA

Short Citation	Туре	Date	Remarks	
Bibliographic Notes:				
SIGNIFICANCE DATA				
Study Unit				
Code Criteria				

Date	Individual	Action
11/8/2010	Litowitz (DDL), Dana	Record Updated
11/8/2010	Litowitz (DDL), Dana	Record Created

ID Number: 1051-0151

BASICS DATA

ID Numbe	er:	1051-0	0151	Year	Built: 1	893	Data	a Source:	Permit	t	
Number	Extend	ded	Street			C	Quad	Type of Add	ress		
647			14th Place			١	NE	Current			
Name(s)						Type of Na	ame				
Single Dv	velling	, 647 1	4th Place, N	.E.		Common					
TaxCode1	Tax0	Code2	TaxCode3	Туре		Explain					
1051/0151	1			Square	/Lot	Current					
			USE DATA	L .							
Resource	Type:	Build	ling			Status	Curr	ent: Extant			
Desig. Sta	atus:	Histo	ric			Quality	/:				
Purpose:		Resid	dential			Condit	ion:	Good			
Function/L	Jse			Start	Sou	irce S	Stop	S	ource	Explain	
Residenti	ial (Sin	gle-Fa	amily)	1893	Per	mit				Historic/Current	
CONSTR	RUCTIO	ON D	ΑΤΑ								
Constructi	ion Eve	nt	S	art	Source	Ste	ор	Source		Cost Source	
Orig Con	structio	on	18	893	Permit					1875 Permit	_
Constructi	ion Eve	nt		Associa	ation			Asso	ciated N	ame	
Orig Cons	structio	on		Builder	r			Bake	r, Norris	s & Lampton	
Orig Con	structio	on		Owner				Bake	r, Norris	s & Lampton	
Constructi	ion Not	es:									_
One of 8	dwellin	igs co	nstructed fro	om the s	ame per	mit (#2147).				

PEOPLE/EVENTS DATA

Racial Segregation Status:

Surroundings:	Urban	Cross Reference	Notes:
Streetscape:	Intact		
Relate to Othr Bldg	s: Attached (1 side)		
Relate to Street:	Face on Line		
Massing:	Row Bldg (Rect. Bay)		
Footprint:	Rectangular		
Number Stories:	2 plus basement		
Bays Wide:	2	L	
Height:		Outbuilding Type	Contributing Status
Width:	16		
Depth/Length:	26		
SqFt:			
Volume:			
Lot Width			
Lot Depth/Length:		Outbuilding Notes:	
Lot SqFt:			
Acreage:			
Has Driveway: [

Queen Anne

Romanesque (Richardsonian)

Exterior & Architectural Notes:

October 2010: This two-story, two-bay rowhouse was constructed in 1893 by owner/builder Baker, Norris & Lampton. It is one of eight similar rowhouses constructed from the same permit (# 2147) and exhibits elements of the Richardsonian Romanesque and Queen Anne styles. Set on a solid brick and concrete foundation, the brick building is faced with stretcher-bond brick. It is capped by a sloping roof ornamented with a molded metal cornice and checkerboard brick frieze. An interior brick chimney with a plain cap pierces the roof. A two-story bay slightly projects from the plane of the façade (west elevation) and has the same material treatment as the main block with paired window openings. A four-course brick stringcourse is located at the water table. The dwelling is fenestrated with 1/1, double-hung, vinyl-sash windows and paired 6/6, double-hung, wood-sash windows with rock-faced concrete lintels and sills. The single-leaf entry has a semicircular transom with a semicircular gauged brick arch. The basement level contains narrow one-light vinyl awning windows. Openings on the side elevation have two-course, segmental brick lintels. The rear is fenestrated with 1/1, double-hung, vinyl-sash windows, paired one-light vinyl sliding windows, and a single-leaf door. Fenestration of the rear elevation was not visible.

Site Notes:

October 2010: This rowhouse sits on the east side of the street on a sloping lot. The building has no setback and is adjacent to the public brick sidewalk. The back yard is enclosed with wood privacy fencing.

NOTABLE FEATURES DATA

Component	Feature	2			
EXTERIOR MATER	IALS DATA				
Roof Component	Material	Color	Treatment	Source	
				-	

Wall Component	Material	Color	Ireatment	Source
Structure Component	Material	Feature		Source

Materials Notes:

WINDOW/DOOR/INTERIOR DATA

Window Location	Aperture Shape	Туре	Lights	Material
Door Location	Aperture Shape	Туре	Pamels	Material

Notable Interior Plan(s)

Notable Interior Feature(s)

Interior Notes:

PLAN/SURVEY/DESIGNATION DATA

Neighborhood: Subdivision:	Capitol Hill	Historic District(s)
Ward/ANC:		
Zoning:		Designation Event(s)
Contributing:		

Capitol Hill - Phase 1D

Level(s) of Investigation

Permit Research **Reconnaissance Survey**

PHOTOS - DIGITIZED

Caption: Path: File:	C:\Users\CHRS\Docum Databases\Capitol Hill St\Database\Pictures\S 647_14th_Place_NE_fa	Phase 1D - quare 1051	11 to 15th - Re-Sized\	
Date:: Code::	Photog:	R:	Fr:	
Caption:				

Path:	C:\Users\CHRS\Docume Databases\Capitol Hill F St\Database\Pictures\So	hase 1D -	11 to 15th
File:	647_14th_Place_NE_fac	ade_looki	ng_SE.JPG
Date::	Photog:		
Code::		R:	Fr:

	. notogi		
Code::		R:	F

Са	ption:
ou	puon.

Path:

Code::



	Databases\Capitol Hill Phase 1D - 11 to 15th St\Database\Pictures\Square 1051 - Re-Sized\
File:	647_14th_Place_NE_rear_looking_NW.jpg
Date::	Photog:

R:

Number Type

2147 Build

Fr:

C:\Users\CHRS\Documents\CHRS

PHOTOS -	B/W OR	NON-DIGITIZED	

Photo Code	Roll	Frame(s)	Date	Photographer	Caption	
MISCELLANEC	OUS NOTES	DATA				
Notes:						
						3

PERMIT DATA

Permit Issue Date	

Remarks

04/21/1893

Permit Notes:

BIBLIOGRAPHIC DATA

Short Citation	Туре	Date	Remarks	
Bibliographic Notes:				
SIGNIFICANCE DATA				
Study Unit				
Code Criteria				

Date	Individual	Action
11/8/2010	Litowitz (DDL), Dana	Record Updated
11/8/2010	Litowitz (DDL), Dana	Record Created

ID Number: 1051-0152

BASICS DATA

ID Number:	1051-0	152	Year Built:	1893	Data	Source:	Permit	
Number E	Extended	Street			Quad T	ype of Add	ress	
1429		G Street			NE C	urrent		
Name(s)				Туре о	f Name			
Rowhouse	, 1429 G Str	eet, N.E.		Comm	on			
TaxCode1	TaxCode2	TaxCode3	Туре	Explai	n			
1051/0152			Square/Lot	Curre	nt			
STATUS/F	PURPOSE/	USE DATA						
Resource T	ype: Build	ing		Sta	tus Currei	nt: Extant		
Desig. Statu	us: Histo	ric		Qua	ality:			
Purpose:	Rowh	ouse		Cor	ndition:	Good		
Function/Us	20		Start S	Source	Stop	S	Source	Explai

Function/0se	Start	Source	Stop	Source	
Residential (Single-Family)	1893	Permit			Historic/Current

CONSTRUCTION DATA

Construction Event	Start	Source	Stop	Source	Cost Source	
Orig Construction	1893	Permit			1875 Permit	
Construction Event	Asso	ciation		Associated	Name	
Orig Construction	Build	er		Baker, Nor	ris & Lampton	
Orig Construction	Owne	er		Baker, Nor	ris & Lampton	
Construction Notes:						
One of 8 rowhouses const	tructed from th	e same permi	t (#2147).			

PEOPLE/EVENTS DATA

Racial Segregation Status:

Surroundings:	Urban	Cross Reference Notes	s:	
Streetscape:	Intact			
Relate to Othr Bldgs:	Row End (1 of 6)			
Relate to Street:	Face on Setback Line			
Massing:	Row Building/Canted Bay			
Footprint:	L-Shaped			
Number Stories:	2 plus basement			
Bays Wide:	2			
Height:		Outbuilding Type	Contributing Status	
Width:	16			
Depth/Length:	26			
SqFt:				
Volume:				
Lot Width				
Lot Depth/Length:		Outbuilding Notes:		
Lot SqFt:				
Acreage:				
Has Driveway:]			

Queen Anne

Romanesque (Richardsonian)

Exterior & Architectural Notes:

October 2010: This two-story, two-bay rowhouse was constructed in 1893 by owner/builder Baker, Norris & Lampton. It is one of eight similar rowhouses constructed from the same permit (# 2147) and exhibits elements of the Richardsonian Romanesque and Queen Anne styles. The dwelling is ornamented with multiple molded brick stringcourses and a molded metal stringcourse set above the second-story window openings. Set on a solid brick and concrete foundation, the brick building is faced with stretcher-bond brick. It is capped by a sloping roof ornamented with a molded metal cornice and paneled brick frieze. An interior-side brick chimney with a plain cap pierces the roof. Two-story projecting bays are located on the facade (north elevation) and side (west) elevation and have the same material treatment as the main block. The polygonal bay is located on the northwest corner of the facade and the two-bay-wide rectangular bay is located on the side elevation. The dwelling is fenestrated with 1/1, double-hung, vinyl-sash windows and paired 6/6, double-hung, wood-sash windows with rock-faced concrete lintels and sills. The single-leaf entry has a one-light transom with a rock-faced concrete lintel Second-story openings on the polygonal bay have semicircular transoms and semicircular gauged brick arches. The basement level contains narrow one-light vinyl awning windows. The two-story ell on the rear elevation has the same material treatment as the main block. A two-story enclosed porch is located on the rear (south) elevation of the ell. The wood-frame porch sits on a solid concrete foundation and is clad with weatherboard siding. It has a shed roof edged by a parapet and is fenestrated with 1/1, double-hung, vinyl-sash windows and a singleleaf door.

Site Notes

October 2010: This rowhouse is located on the southwest corner of G Street, N.E. and 14th Place, N.E. It sits on a level lot that is enclosed with a metal fence. The building is set back approximately five feet from the public brick sidewalk. The back yard is enclosed with wood privacy fencing.

NOTABLE FEATUR	RES DATA					
Component	Fea	ture				
EXTERIOR MATER						
Roof Component	Material	Color	Treatment	Source		
Wall Component	Material	Color	Treatment	Source		
Structure Component	Material	Feature		Source		
Materials Notes:						
WINDOW/DOOR/IN	ITERIOR DATA	Туре		phts	Material	
Door Location	Aperture Shape	Туре		mels	Material	
Notable Interior Plan(s	i)		Notable Interior Fo	eature(s)		
Interior Notes:						
PLAN/SURVEY/DE	SIGNATION DATA					
Neighborhood: Ca	pitol Hill		Historic District(s)			

Subdivision:

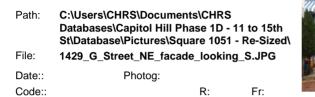
Ward/ANC: Zoning: Contributing:

Survey(s)

Capitol Hill - Phase 1D

PHOTOS - DIGITIZED

Caption:



Caption:

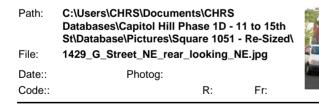
Path:

File: Date::

C:\Users\CHRS\Documer Databases\Capitol Hill Pr St\Database\Pictures\Squ 1429_G_Street_NE_facad	nase 1D - uare 1051	11 to 15th - Re-Sized\	
Photog:	_	_	
	R:	Fr:	A REAL PROPERTY AND A REAL

Caption:

Code::



PHOTOS - B/W OR NON-DIGITIZED

Photo Code	Roll	Frame(s)	Date	Photographer	Caption	
MISCELLANEC	OUS NOTES	DATA				
Notes:						

PERMIT DATA

Permit Issue Date

Number Type

Remarks

Designation Event(s)

Level(s) of Investigation

Permit Research Reconnaissance Survey

04/21/1893		2147	Build					
Permit Notes	:							
BIBLIOGR	APHIC DATA							
Short Citation	1			Туре	Date	Remarks	 	
Bibliographic	Notes:							
SIGNIFICA	NCE DATA							
Study Unit								
Code	Criteria							

Date	Individual	Action
11/8/2010	Litowitz (DDL), Dana	Record Updated
11/8/2010	Litowitz (DDL), Dana	Record Created

ID Number: 1051-0153

BASICS DATA

ID Number: 1051	-0153	Year Bui	lt: 1893	Dat	a Source:	Permit	
Number Extended	Street			Quad	Type of Add	ress	
1431	G Street			NE	Current		
Name(s)			Туре	of Name			
Rowhouse, 1431 G S	Street, N.E.		Comn	non			
TaxCode1 TaxCode	2 TaxCode3	Туре	Expla	ain			
1051/0153		Square/Lo	t Curre	ent			
STATUS/PURPOS Resource Type: Buil			C+/	atus Cur	rent: Extant		
	oric			alus Curi ality:			
0					0		
Purpose: Rov	vhouse		Co	ondition:	Good		
Function/Use		Start	Source	Stop	S	ource	Explain
Residential (Single-F	⁻ amily)	1893	Permit				Historic/Current
CONSTRUCTION I	ΔΤΔ						
Construction Event		art So	ource	Stop	Source		Cost Source
Orig Construction			ermit				1875 Permit
Construction Event		Associatior	ı		Asso	ciated Nar	ne
Orig Construction		Builder			Bake	r, Norris a	& Lampton
Orig Construction		Owner			Bake	r, Norris a	& Lampton

Construction Notes:

One of 8 dwellings constructed from the same permit (#2147).

PEOPLE/EVENTS DATA

Racial Segregation Status:

Surroundings: Streetscape:	Urban Intact	Cross Reference N	otes:	
Relate to Othr Bldgs				
Relate to Street:	Face on Setback Line			
Massing:	Row Bldg (Rect. Bay)			
Footprint:	L-Shaped			
Number Stories:	2 plus basement			
Bays Wide:	2			
Height:		Outbuilding Type	Contributing Status	
Width:	16			
Depth/Length:	26			
SqFt:				
Volume:				
Lot Width				
Lot Depth/Length:		Outbuilding Notes:		
Lot SqFt:				
Acreage:				
Has Driveway:				

Queen Anne

Romanesque (Richardsonian)

Exterior & Architectural Notes:

October 2010: This two-story, two-bay rowhouse was constructed in 1893 by owner/builder Baker, Norris & Lampton. It is one of eight similar rowhouses constructed from the same permit (# 2147) and exhibits elements of the Richardsonian Romanesque and Queen Anne styles. Set on a solid brick and concrete foundation, the brick building is faced with stretcher-bond brick. A two-course brick stringcourse is located at the water table level. The dwelling is capped by a sloping roof ornamented with a paneled brick frieze with brick dentils. A two-story rectangular projecting bay is located on the façade (north elevation) and is ornamented with a front gable edged with a molded metal cornice. The dwelling is fenestrated with 1/1, double-hung, vinyl-sash with rock-faced concrete lintels and sills. The second-story openings on the bay are capped by semicircular transoms and have semicircular gauged brick arches with drip molding. The single-leaf entry is sheltered by a metal awning supported by metal posts. The two-story ell on the rear elevation was not visible from the right-of-way.

Site Notes:

October 2010: This rowhouse sits on the south side of the street on a level lot that is enclosed with a metal fence. The building is set back approximately five feet from the public brick sidewalk. The back yard is enclosed with wood privacy fencing.

NOTABLE FEATURES DATA

Component

Feature

EXTERIOR MATERIALS DATA

Roof Component	Material	Color	Treatment	Source
Wall Component	Material	Color	Treatment	Source
Structure Component	Material	Feature		Source

Materials Notes:

WINDOW/DOOR/INTERIOR DATA

Window Location	Aperture Shape	Туре	Lights	Material	
Door Location	Aperture Shape	Туре	Pamels	Material	

Notable Interior Plan(s)

Notable Interior Feature(s)

Interior Notes:

PLAN/SURVEY/DESIGNATION DATA

Neighborhood:	Capitol Hill	Historic District(s)
Subdivision:		
Ward/ANC:		
Zoning:		Designation Event(s)
Contributing:		

Capitol Hill - Phase 1D

Level(s) of Investigation

Permit Research Reconnaissance Survey

PHOTOS - DIGITIZED

Caption: Path:	C:\Users\CHRS\Documents\CHRS Databases\Capitol Hill Phase 1D - 11 to St\Database\Pictures\Square 1051 - Re-		
File:	1431_G_Street_NE_facade_looking_SE	.JPG	
Date::	Photog:		
Code::	R: F	r:	
Caption:			
Path:	C:\Users\CHRS\Documents\CHRS Databases\Capitol Hill Phase 1D - 11 to St\Database\Pictures\Square 1051 - Re-		
File:	1431_G_Street_NE_facade_looking_SW	/.JPG	
Date:: Code::	Photog: R: F	r:	

PHOTOS - B/W OR NON-DIGITIZED

	Photo Code	Roll	Frame(s)	Date	Photographer	Caption	
--	------------	------	----------	------	--------------	---------	--

MISCELLANEOUS NOTES DATA

Notes:

PERMIT DATA

Permit Issue Date	Number	Туре		Remarks		
04/21/1893	2147	Build				
Permit Notes:						
BIBLIOGRAPHIC DATA						
Short Citation			Туре	Date	Remarks	
Bibliographic Notes:						
SIGNIFICANCE DATA						

Code Criteria

Date	Individual	Action
11/8/2010	Litowitz (DDL), Dana	Record Updated
11/8/2010	Litowitz (DDL), Dana	Record Created

ID Number: 1051-0154

BASICS DATA

ID Number: 105	1-0154	Year Built:	1893 Da	ta Source:	Permit
Number Extended	Street		Qua	d Type of Add	dress
1433	G Street		NE	Current	
Name(s)			Type of Name	9	
Rowhouse, 1433 G	Street, N.E.		Common		
TaxCode1 TaxCod	e2 TaxCode3	Туре	Explain		
1051/0154		Square/Lot	Current		
STATUS/PURPOS	SE/USE DATA				
Resource Type: Bu	uilding		Status Cur	rrent: Extant	
Desig. Status: His	storic		Quality:		
Purpose: Ro	owhouse		Condition:	Good	

Function/Use	Start	Source	Stop	Source	Explain
Residential (Single-Family)	1893	Permit			Historic/Current

CONSTRUCTION DATA

Construction Event	Start	Source	Stop	Source	Cost Source	
Orig Construction	1893	Permit			1875 Permit	
Construction Event	Asso	ciation		Associated	Name	
Orig Construction	Build	er		Baker, Nor	ris & Lampton	
Orig Construction	Owne	er		Baker, Nor	ris & Lampton	
Construction Notes:						
One of 8 rowhouses const	ructed from th	e same permi	t (#2147).			

PEOPLE/EVENTS DATA

Racial Segregation Status:

Surroundings:	Urban	Cross Reference No	otes:
Streetscape:	Intact		
Relate to Othr Bldgs:	Row (1 of 6)		
Relate to Street:	Face on Setback Line		
Massing:	Row Bldg (Rect. Bay)		
Footprint:	L-Shaped		
Number Stories:	2		
Bays Wide:	2		
Height:		Outbuilding Type	Contributing Status
Width:	16		
Depth/Length:	26		
SqFt:			
Volume:			
Lot Width			
Lot Depth/Length:		Outbuilding Notes:	
Lot SqFt:			
Acreage:			
Has Driveway:			

Queen Anne

Romanesque (Richardsonian)

Exterior & Architectural Notes:

October 2010: This two-story, two-bay rowhouse was constructed in 1893 by owner/builder Baker, Norris & Lampton. It is one of eight similar rowhouses constructed from the same permit (# 2147) and exhibits elements of the Richardsonian Romanesque and Queen Anne styles. Set on a solid brick and concrete foundation, the brick building is faced with stretcher-bond brick. A two-course brick stringcourse is located at the water table level. The dwelling is capped by a sloping roof ornamented with a checkerboard brick frieze. A two-story rectangular projecting bay is located on the façade (north elevation) and is ornamented with a front gable edged with a molded metal cornice and brick dentils. The dwelling is fenestrated with 1/1, double-hung, vinyl-sash with rock-faced concrete lintels and sills. The second-story openings on the bay are capped by semicircular transoms and have semicircular gauged brick arch. Basement-level window openings on the façade have gauged brick arches and have been infilled with bricks. The two-story ell on the rear elevation is obscured from view by a two-story enclosed porch. The wood-frame porch is clad with vinyl siding and has a shed roof. It is fenestrated with 6/1 and 6/6, double-hung, wood-sash windows. First-story fenestration was not visible.

Site Notes:

October 2010: This rowhouse sits on the south side of the street on a level lot that is enclosed with a metal fence. The building is set back approximately five feet from the public brick sidewalk. The back yard is enclosed with wood privacy fencing.

NOTABLE FEATURES DATA

Component

Feature

EXTERIOR MATERIALS DATA

Roof Component	Material	Color	Treatment	Source	
Wall Component	Material	Color	Treatment	Source	
Structure Component	Material	Feature		Source	
Materials Notes:					

WINDOW/DOOR/INTERIOR DATA

Window Location	Aperture Shape	Туре	Lights	Material	
Door Location	Aperture Shape	Туре	Pamels	Material	
Notable Interior Pla	an(s)		Notable Interior Feature(s)		
Interior Notes:					
PLAN/SURVEY/	DESIGNATION DATA				
Neighborhood:	Capitol Hill		Historic District(s)		
Subdivision:					
Ward/ANC: Zoning:			Designation Event(s)		
Contributing:					

Tuesday, June 25, 2013

Capitol Hill - Phase 1D

Level(s) of Investigation

Permit Research **Reconnaissance Survey**

PHOTOS - DIGITIZED

Caption	n:

Path:	C:\Users\CHRS\Docume Databases\Capitol Hill P St\Database\Pictures\Sq	hase 1D	- 11 to 15th	
File:	1433_G_Street_NE_facad	de_looki	ng_S.JPG	A DI
Date::	Photog:			
Code::		R:	Fr:	

Caption:



C:\Users\CHRS\Documents\CHRS
Databases\Capitol Hill Phase 1D - 11 to 15th
St\Database\Pictures\Square 1051 - Re-Sized\
1433_G_Street_NE_facade_looking_SW.JPG

Date::	Photog:		
Code::		R:	Fr:

C:\Users\CHRS\Documents\CHRS

Photog:

Databases\Capitol Hill Phase 1D - 11 to 15th

1433_G_Street_NE_rear_looking_NW.JPG

R:

2147 Build

Fr:

Caption:

Path:

File:

Date::

Code::



PHOTOS - B/W OR NON-DIGITIZED

Photo Code Roll Frame(s) Date Photographer Caption
--

MISCELLANEOUS NOTES DATA

Notes:			
PERMIT DATA			
Permit Issue Date	Number Type	Remarks	

04/21/1893

Permit Note	es:				
BIBLIOGE	RAPHIC DATA				
Short Citati	on	Туре	Date	Remarks	
Bibliograph	ic Notes:				
SIGNIFIC	ANCE DATA				
Study Unit					
Code	Criteria				

Date	Individual	Action
11/8/2010	Litowitz (DDL), Dana	Record Updated
11/8/2010	Litowitz (DDL), Dana	Record Created

ID Number: 1051-0155

BASICS DATA

ID Numbe	er: 105	1-0155	Year B	uilt: 1893	Da	ta Source:	Permit		
Number	Extended	Street			Quad	d Type of Add	lress		
1435		G Street			NE	Current			
Name(s)				Туре	of Name				
Rowhous	se, 1435 G	Street, N.E.		Com	mon				
TaxCode1	1 TaxCod	e2 TaxCode	3 Туре	Exp	lain				
1051/015	5		Square/L	ot Cur	rent				
		SE/USE DAT	A						
	Type: Bu	-		-		rent: Extant			
Desig. Sta Purpose:		storic whouse			ality:	Good			
Function/l	Use		Start	Source	Stop	S	Source	Explain	
Residenti	ial (Single	-Family)	1893	Permit				Historic/Current	
		DATA							
Construct	ion Event		Start	Source	Stop	Source	•	Cost Source	

	Otart	Cource	Otop	Obuice	0031 000100	
Orig Construction	1893	Permit			1875 Permit	
Construction Event	Asso	ciation		Associated I	Name	
Orig Construction	Build	er		Baker, Norr	is & Lampton	
Orig Construction	Owne	er		Baker, Norr	is & Lampton	
Construction Notes:						
One of 8 dwellings const	ructed from the	same permit	(#2147).			

PEOPLE/EVENTS DATA

Racial Segregation Status:

Surroundings: Streetscape: Relate to Othr Bldgs:		Cross Reference Not	es:	
Relate to Street:	Face on Setback Line			
Massing:	Row Bldg (Rect. Bay)			
Footprint:	L-Shaped			
Number Stories:	2 plus basement			
Bays Wide:	2			
Height:		Outbuilding Type	Contributing Status	
Width:	16			
Depth/Length:	26			
SqFt:				
Volume:				
Lot Width				
Lot Depth/Length:		Outbuilding Notes:		
Lot SqFt:				
Acreage:				
Has Driveway:]			

Queen Anne

Romanesque (Richardsonian)

Exterior & Architectural Notes:

October 2010: This two-story, two-bay rowhouse was constructed in 1893 by owner/builder Baker, Norris & Lampton. It is one of eight similar rowhouses constructed from the same permit (# 2147) and exhibits elements of the Richardsonian Romanesque and Queen Anne styles. Set on a solid brick and concrete foundation, the brick building is faced with permastone. The dwelling is capped by a sloping roof edged with metal coping. A two-story rectangular projecting bay is located on the façade (north elevation) and is ornamented with a front gable edged by a molded metal cornice. The dwelling is fenestrated with 1/1, double-hung, vinyl-sash with rock-faced concrete lintels and sills. The second-story openings on the bay are capped by semicircular transoms. The single-leaf entry is sheltered by a metal awning. Basement-level openings hold one-light vinyl awning windows with segmental brick arches. The two-story ell on the rear elevation is fenestrated with a 1/1, double-hung, vinyl-sash window with a wood sill and segmental brick arch on the second story. A one-story, full-width porch is located on the rear of the ell. The porch has a corrugated metal roof. No other details were visible.

Site Notes:

October 2010: This rowhouse sits on the south side of the street on a level lot that is enclosed with a metal fence. The building is set back approximately five feet from the public brick sidewalk. The back yard is enclosed with wood privacy fencing.

NOTABLE FEATURES DATA

EXTERIOR MATERIALS DATA

Roof Component	Material	Color	Treatment	Source	
Wall Component	Material	Color	Treatment	Source	
Structure Component	Material	Feature		Source	
Materials Notes:					

WINDOW/DOOR/INTERIOR DATA

Window Location	Aperture Shape	Туре	Lights	Material
Door Location	Aperture Shape	Туре	Pamels	Material

Notable Interior Plan(s)

Notable Interior Feature(s)

Interior Notes:

PLAN/SURVEY/DESIGNATION DATA

Neighborhood: Subdivision:	Capitol Hill	Historic District(s)
Ward/ANC:		
Zoning:		Designation Event(s)
Contributing:		

Capitol Hill - Phase 1D

Level(s) of Investigation

Permit Research Reconnaissance Survey

PHOTOS - DIGITIZED

Caption	1:				EEEE EE		
Path:	Databases	HRS\Docum \Capitol Hill se\Pictures\S	ents\CHRS Phase 1D - 11 quare 1051 -	to 15th Re-Sized\			
File:			ade_looking_				
Date::		Photog:					
Code::			R:	Fr:			
Caption	1:						
Path:	Databases		ents\CHRS Phase 1D - 11 quare 1051 -				
File:			ade_looking_				
Date::		Photog:			Trend and a state of the state		
Code::			R:	Fr:			
Path: File: Date::	Databases St\Databas	e\Pictures\S	Phase 1D - 11 quare 1051 - Ir_looking_NV	Re-Sized\ V.JPG			
Code::			R:	Fr:			
BUOT	0S - B/W 0						
				Det	Dhotographar	Contian	
Photo C	ode	Roll	Frame(s)	Dat	te Photographer	Caption	
MISCE		S NOTES D	ΑΤΑ				
Notes:							
PFRM	IT DATA						
	Issue Date		lumbor Trime		Remarks		
04/21/1		P	Jumber Type 2147 Build		Remarks		
Permit	Notes:						
1							1

BIBLIOGRAPHIC DATA

Short Citation	Туре	Date	Remarks	
Bibliographic Notes:				
SIGNIFICANCE DATA				
SIGNIFICANCE DATA Study Unit				

Date	Individual	Action
11/8/2010	Litowitz (DDL), Dana	Record Created
11/8/2010	Litowitz (DDL), Dana	Record Updated

ID Number: 1051-0156

BASICS DATA

ID Number:	1051-01	56	Year I	Built: 1893	Da	ta Source:	Permit		
Number Exte	nded S	street			Qua	dType of Ad	drass		
1437		Street			NE	Current	ulcoo		
Name(s)				Type	of Name				
Rowhouse, 14	37 G Stre	et, N.E.			mon	·			
TaxCode1 Tax	xCode2	TaxCode3	Туре	Exp	lain				
1051/0156			Square/	Lot Cur	rent				
STATUS/PUR	RPOSE/L	JSE DATA							
Resource Type:			·	S	tatus Cur	rent: Extant	:		
Desig. Status:	Histori	с		Q	uality:				
Purpose:	Rowho	ouse		С	ondition:	Good			
Function/Use			Start	Source	Stop		Source	Explain	
Residential (Si	ingle-Fan	nily)	1893	Permit				Historic/Current	
CONSTRUCT		ТА							
Construction Ev			art	Source	Stop	Sourc	е	Cost Source	
Orig Construct	tion	18	393	Permit				1875 Permit	_
Construction Ev	vent		Associat	ion		Asso	ociated Na	me	
Orig Construct	tion		Builder			Bak	er, Norris	& Lampton	

Baker, Norris & Lampton

Orig Construction Owner

Construction Notes:

One of 8 dwellings constructed from the same permit (#2147).

PEOPLE/EVENTS DATA

Racial Segregation Status:

Surroundings:	Urban		Cross Reference Notes:	
Streetscape:	Intact			
Relate to Othr Bldgs:	Row (1 of 6)			
Relate to Street:	Face on Setback Line			
Massing:	Row Bldg (Rect. Bay)			
Footprint:	L-Shaped			
Number Stories:	2 plus basement			
Bays Wide:	2			
Height:		Outbuild	ding Type	Contributing Status
Width:	16	Shed		Contributing
Depth/Length:	26			
SqFt:				
Volume:				
Lot Width				
Lot Depth/Length:		Outbuild	ding Notes:	
Lot SqFt:		Octobe	r 2010: The one-story, one-	bay shed was constructed
Acreage:			5. The wood-frame structur	•
Has Driveway:			hed roof of asphalt. It is fer vood doors.	nestrated with tripled five-

Queen Anne

Romanesque (Richardsonian)

Exterior & Architectural Notes:

October 2010: This two-story, two-bay rowhouse was constructed in 1893 by owner/builder Baker, Norris & Lampton. It is one of eight similar rowhouses constructed from the same permit (# 2147) and exhibits elements of the Richardsonian Romanesque and Queen Anne styles. Set on a solid brick and concrete foundation, the brick building is faced with stretcher-bond brick. A two-course brick stringcourse is located at the water table level. The dwelling is capped by a sloping roof ornamented with a paneled brick frieze with brick dentils. A two-story rectangular projecting bay is located on the façade (north elevation) and is ornamented with a front gable edged with a molded metal cornice. The dwelling is fenestrated with 1/1, double-hung, vinyl-sash with rock-faced concrete lintels and sills. The second-story openings on the bay are capped by semicircular transoms and have semicircular gauged brick arches with drip molding. The basement level contains one-light vinyl awning windows with jack brick arches and a single-leaf entry that was not visible. The two-story ell on the rear elevation is parged. It has a shed roof and is fenestrated with 1/1, double-hung, vinyl-sash with concrete lug sills and segmental arches.

Site Notes:

October 2010: This rowhouse sits on the south side of the street on a level lot edged by a low concrete retaining wall. The building is set back approximately five feet from the public brick sidewalk. The back yard is enclosed with wood privacy and metal chain-link fencing and contains a shed.

NOTABLE FEATURES DATA

Component

Feature

EXTERIOR MATERIALS DATA

Roof Component	Material	Color	Treatment	Source	
Wall Component	Material	Color	Treatment	Source	
Structure Component	Material	Feature		Source	
Materials Notes:					

WINDOW/DOOR/INTERIOR DATA

Window Location	Aperture Shape	Туре	Lights	Material	
Door Location	Aperture Shape	Туре	Pamels	Material	
Notable Interior PI	an(s)		Notable Interior Feature(s)		
Interior Notes:					
PLAN/SURVEY	DESIGNATION DATA				
Neighborhood:	Capitol Hill		Historic District(s)		
Subdivision:					
Ward/ANC:					
Zoning:			Designation Event(s)		
Contributing:					

Tuesday, June 25, 2013

Capitol Hill - Phase 1D

PHOTOS - DIGITIZED

Caption:

Path: C:\Users\CHRS\Documents\CHRS Databases\Capitol Hill Phase 1D - 11 to 15th St\Database\Pictures\Square 1051 - Re-Sized\ File: 1437_G_Street_NE_facade_looking_SE.JPG Date:: Photog: Code:: R: Fr:

C:\Users\CHRS\Documents\CHRS

Photog:

R:

Caption:

Path:

File:

Date::



Code::

Caption:



Path:	C:\Users\CHRS\Docume Databases\Capitol Hill F St\Database\Pictures\Se	hase 1D -	11 to 15th
File:	1437_G_Street_NE_rear	_looking_	N.JPG
Date::	Photog:		
Code::		R:	Fr:

C:\Users\CHRS\Documents\CHRS

Photog:

Databases\Capitol Hill Phase 1D - 11 to 15th St\Database\Pictures\Square 1051 - Re-Sized\

1437_G_Street_NE_shed_looking_NW.JPG

Caption:

Path:

File:

Date:: Code::



PHOTOS - B/W OR NON-DIGITIZED

Photo Code	Roll

Frame(s)

Fr:

Date

R:

Photographer

Caption

Level(s) of Investigation

Permit Research Reconnaissance Survey

MISCELLANEOUS NOTES DATA

Notoo	
notes	•

PERMIT DATA						-	
Permit Issue Date	Number	Туре		Remarks			
04/21/1893	2147	Build					_
Permit Notes:							٦
BIBLIOGRAPHIC DATA							
Short Citation			Туре	Date	Remarks		_
Bibliographic Notes:							7
SIGNIFICANCE DATA							
Study Unit							
Code Criteria							

Date	Individual	Action
11/8/2010	Litowitz (DDL), Dana	Record Updated
11/8/2010	Litowitz (DDL), Dana	Record Created

ID Number: 1051-0157

BASICS DATA

ID Numbe	r: 10	051-0	157	Year	Built: <i>'</i>	1 893 Da	ata Source:	Permit		
Number	Extende	ed S	Street			Qua	ad Type of Ac	dress		
1439		(G Street			NE	Current			
Name(s)						Type of Nam	е			
Rowhous	e, 1439	G Str	eet, N.E.			Common				
TaxCode1	TaxCo	ode2	TaxCode3	Туре		Explain				
1051/0157	7			Square	/Lot	Current				
STATUS	/PURPO	OSE/	USE DATA							
Resource	Type: E	Buildi	ng			Status Cu	irrent: Extan	t		
Desig. Sta	tus: H	listor	ic			Quality:				
Purpose:	F	Rowh	ouse			Condition	: Good			
Function/L	Jse			Start	So	urce Sto	р	Source	Explain	
Residenti	al (Sing	le-Fai	mily)	1893	Pe	rmit			Historic/Current	
CONSTR	υστιο	N DA	TA							
Constructi	on Even	t	St	art	Source	e Stop	Sourc	ce	Cost Source	
Orig Cons	structio	n	18	393	Permi	t			1875 Permit	
Constructi	on Even	t		Associa	tion		Ass	ociated Na	me	
Orig Cons	structio	n		Builder			Bak	ker, Norris	& Lampton	
Orig Cons	struction	n		Owner			Bak	ker, Norris	& Lampton	

Construction Notes:

One of 8 dwellings constructed from the same permit (#2147).

PEOPLE/EVENTS DATA

Racial Segregation Status:

Surroundings:	Urban	Cross Reference	Notes:	
Streetscape:	Intact			
Relate to Othr Bldgs:	Row (1 of 6)			
Relate to Street:	Face on Setback Line			
Massing:	Row Bldg (Rect. Bay)			
Footprint:	L-Shaped			
Number Stories:	2 plus basement			
Bays Wide:	2			
Height:		Outbuilding Type	Contributing Status	
Width:	16			
Depth/Length:	26			
SqFt:				
Volume:				
Lot Width				
Lot Depth/Length:		Outbuilding Notes:		
Lot SqFt:				
Acreage:				
Has Driveway:				

Queen Anne

Romanesque (Richardsonian)

Exterior & Architectural Notes:

October 2010: This two-story, two-bay rowhouse was constructed in 1893 by owner/builder Baker, Norris & Lampton. It is one of eight similar rowhouses constructed from the same permit (# 2147) and exhibits elements of the Richardsonian Romanesque and Queen Anne styles. Set on a solid brick and concrete foundation, the brick building is faced with stretcher-bond brick. A two-course brick stringcourse is located at the water table level. The dwelling is capped by a sloping roof ornamented with a paneled brick frieze. A two-story rectangular projecting bay is located on the façade (north elevation) and is ornamented with a molded metal cornice. The dwelling is fenestrated with one-light vinyl casements with rock-faced concrete lintels and sills. The second-story openings on the bay are capped by semicircular transoms and have semicircular gauged brick arches with drip molding. The single-leaf entry has a semicircular transom with a semicircular gauged brick arch with drip molding. Window openings in the basement levels have jack brick arches and have been infilled with glass blocks. A single-leaf entry is located in the basement and was not visible from the right-of-way. The two-story ell on the rear elevation is parged. It has a shed roof and is fenestrated with 1/1, double-hung, vinyl-sash windows. No other details were visible.

Site Notes:

October 2010: This rowhouse sits on the south side of the street on a sloping lot edged by a low parged retaining wall with brick coping. The building is set back approximately five feet from the public brick sidewalk. The back yard is enclosed with metal chain-link fencing.

NOTABLE FEATURES DATA

Component

Feature

EXTERIOR MATERIALS DATA

Roof Component	Material	Color	Treatment	Source	
Wall Component	Material	Color	Treatment	Source	
Structure Component	Material	Feature		Source	
Materials Notes:					

WINDOW/DOOR/INTERI	NR	ΠΔΤΔ

Window Location	Aperture Shape	Туре	Lights	Material	
Door Location	Aperture Shape	Туре	Pamels	Material	
Notable Interior Pl	lan(s)		Notable Interior Feature(s)		
Interior Notes:					
PLAN/SURVEY	/DESIGNATION DATA				
Neighborhood:	Capitol Hill		Historic District(s)		
Subdivision:					
Ward/ANC:					
Zoning:			Designation Event(s)		
Contributing:					

Tuesday, June 25, 2013

Capitol Hill - Phase 1D

Level(s) of Investigation

Permit Research **Reconnaissance Survey**

PHOTOS - DIGITIZED

Caption:

Path: File:	C:\Users\CHRS\Docume Databases\Capitol Hill F St\Database\Pictures\So 1439_G_Street_NE_faca	Phase 1D - quare 1051	11 to 15th - Re-Sized\	
Date::	Photog:			
Code::		R:	Fr:	i.

C:\Users\CHRS\Documents\CHRS

Photog:

C:\Users\CHRS\Documents\CHRS

Photog:

Databases\Capitol Hill Phase 1D - 11 to 15th

1439_G_Street_NE_rear_looking_N.JPG

Databases\Capitol Hill Phase 1D - 11 to 15th St\Database\Pictures\Square 1051 - Re-Sized\

1439_G_Street_NE_facade_looking_SW.JPG

R:

R:

2147 Build

Fr:

Fr:

Caption:

Path:

File:

Date::

	In
	A A .
YV	

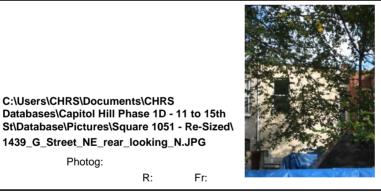
Code:: Caption:

Path:

File:

Date::

Code::



PHOTOS - B/W OR NON-DIGITIZED

	Photo Code	Roll	Frame(s)	Date	Photographer	Caption
--	------------	------	----------	------	--------------	---------

MISCELLANEOUS NOTES DATA

Notes:			
PERMIT DATA			
Permit Issue Date	Number Type	Remarks	

04/21/1893

Permit Note	es:				
BIBLIOGE	RAPHIC DATA				
Short Citati	on	Туре	Date	Remarks	
Bibliograph	ic Notes:				
SIGNIFIC	ANCE DATA				
Study Unit					
Code	Criteria				

Date	Individual	Action
11/8/2010	Litowitz (DDL), Dana	Record Updated
11/8/2010	Litowitz (DDL), Dana	Record Created

ID Number: 1051-0158

BASICS DATA

ID Numbe	er: 1051-	0158	Year Built:	1908 D	ata Source:	Permit		
Number	Extended	Street	Quad Type of Address					
1441		G Street		NE	Current			
Name(s)	Name(s) Type of Name							
Single D	velling, 1441	G Street, N.I		Common				
TaxCode	TaxCode2	2 TaxCode3	Туре	Explain				
1051/015	B		Square/Lot	Current				

STATUS/PURPOSE/USE DATA

Resource Type:	Building		Sta	atus Currer	nt: Extant	
Desig. Status:	Historic		Qu	ality:		
Purpose:	Residential		Co	ndition:	Good	
Function/Use		Start	Source	Stop	Source	Explain
Residential (Sir	ngle-Family)	1908	Permit			Historic/Current

CONSTRUCTION DATA

Construction Event	Start	Source	Stop	Source	Cost Source
Orig Construction	1908	Permit			2500 Permit
Construction Event	Asso	ciation		Associated	Name
Orig Construction	Arch	itect		Rose, Clare	ence T.
Orig Construction	Build	ler		Burn, Jame	es D.
Orig Construction	Owne	er		Burn, Lotti	e L.
Construction Notes:					
One of two dwellings con	structed from t	he same perm	nit (#2127).		

PEOPLE/EVENTS DATA

Racial Segregation Status:

Surroundings:	Urban	C	cross Reference Notes:		
Streetscape:	Intact				
Relate to Othr Bldgs:	Attached				
Relate to Street:	Face on Setback Line				
Massing:	Row Building/Front Porch	1			
Footprint:	L-Shaped				
Number Stories:	2 plus basement				
Bays Wide:	2				
Height:		Outbuildin	пд Туре	Contributing Status	
Width:	15	Carport		Non-Contributing	
Depth/Length:	30				
SqFt:					
Volume:					
Lot Width					
Lot Depth/Length:		Outbuildin	ng Notes:		
Lot SqFt:		October 2	2010: This one-story, one	e-bay carport was constructed	
Acreage:				re is covered by a flat roof	
Has Driveway:]	covered v roll-up do		rated with a paneled metal	

STYLE/EXTERIOR DATA

Architectural Style(s)

Classical Revival

Exterior & Architectural Notes:

October 2010: This two-story, two-bay single dwelling was constructed in 1908 by J.D. Burn for owner Lottie L. Burn. Designed by C.T. Rose, the building is one of two similar residences constructed from the same permit (#2127). The Classical Revival-style brick building sits on a solid concrete foundation and is faced with stretcher-bond brick. The sloping roof is ornamented with a molded metal cornice and brick corbeling. The dwelling is fenestrated with single and paired 6/6, double-hung, vinyl-sash windows with concrete lug sills and rock-faced concrete lintels. The single-leaf entry has a one-light transom and rock-faced concrete lintel. It is sheltered by a one-story, one-bay porch set on a solid brick foundation. The porch has a flat roof supported by narrow brick posts on brick piers. The roof is finished with a boxed wood cornice and the porch is edged with a metal balustrade. A single-leaf entry is located in the basement level of the façade (north elevation). The two-story, two-bay ell on the rear elevation is constructed of five-course, American-bond brick and has a sloping roof. The ell and the rear elevation of the main block are fenestrated with 1/1, double-hung, vinyl-sash windows. A single-leaf opening with a one-light transom is located on the rear of the ell. All openings have concrete lug sills and two-course segmental brick arches.

Site Notes:

October 2010: This rowhouse sits on the south side of the street on a sloping lot edged by a low brick retaining wall with a metal fence. The building is set back approximately five feet from the public brick sidewalk. The back yard is enclosed with metal chain-link fencing. A carport is located south of the house and covers the concrete driveway.

NOTABLE FEATURES DATA

Component

Feature

EXTERIOR MATERIALS DATA

Roof Component	Material	Color	Treatment	Source	
Wall Component	Material	Color	Treatment	Source	
Structure Component	Material	Feature		Source	
Materials Notes:					

WINDOW/DOOR/INTERIOR DATA

Window Location	Aperture Shape	Туре	Lights	Material	
Door Location	Aperture Shape	Туре	Pamels	Material	
Notable Interior P	lan(s)		Notable Interior Feature(s)		
Interior Notes:					
PLAN/SURVEY	/DESIGNATION DATA				
Neighborhood:	Capitol Hill		Historic District(s)		
Subdivision:					
Ward/ANC:					
Zoning:			Designation Event(s)		
Contributing:					

Tuesday, June 25, 2013

Capitol Hill - Phase 1D

Level(s) of Investigation

Permit Research **Reconnaissance Survey**

PHOTOS - DIGITIZED

Caption:

Caption:

Path:	C:\Users\CHRS\Documents\CHRS					
	Databases\Capitol Hill Phase 1D - 11 to 15th					
File:	St\Database\Pictures\Square 1051 - Re-Sized\ 1441 G Street NE facade looking SE.JPG					
	-					
Date::	Photog:					
Code::	R: Fr:					





Path: C:\Users\CHRS\Documents\CHRS Databases\Capitol Hill Phase 1D - 11 to 15th St\Database\Pictures\Square 1051 - Re-Sized\ File: 1441_G_Street_NE_facade_looking_SW.JPG

Date::	Photog:		
Code::		R:	Fr:

Caption:

D - 11



Path:	C:\Users\CHRS\Docume Databases\Capitol Hill F St\Database\Pictures\So	hase 1D -	11 to 15th	
File:	1441_G_Street_NE_rear	_looking_	N.JPG	
Date::	Photog:			
Code::		R:	Fr:	

C:\Users\CHRS\Documents\CHRS

Photog:

Databases\Capitol Hill Phase 1D - 11 to 15th

1441_G_Street_NE_carport_looking_N.jpg


Caption:

Path:

File:

Date::

Code::



PHOTOS - B/W OR NON-DIGITIZED

Frame(s)

Fr:

Date

R:

- -

Photographer

Caption

MISCELLANEOUS NOTES DATA

NInto	c ·
INDIE	э.

PERMIT DATA						 	
Permit Issue Date	Number	Туре		Remarks			
01/15/1908	2127	Build					
Permit Notes:							_
							_
BIBLIOGRAPHIC DATA						 	
Short Citation			Туре	Date	Remarks		_
Bibliographic Notes:						 	٦
SIGNIFICANCE DATA						 	
Study Unit							
Code Criteria							

Date	Individual	Action
11/8/2010	Litowitz (DDL), Dana	Record Updated
11/8/2010	Litowitz (DDL), Dana	Record Created

ID Number: 1051-0159

BASICS DATA

ID Numbe	r: 1051-	0159	Year Built:	1908	Da	ta Source:	Permit
Number	Extended	Street			Qua	d Type of Ad	dress
1443		G Street			NE	Current	
Name(s)				Type of	Name)	
Single Dw	elling, 1443	G Street, N.I		Commo	on		
TaxCode1	TaxCode2	2 TaxCode3	Туре	Explair	۱		
1051/0159	1		Square/Lot	Currer	nt		

STATUS/PURPOSE/USE DATA

Resource Type:	Building		Sta	atus Currer	nt: Extant	
Desig. Status:	Historic		Qu	ality:		
Purpose:	Rowhouse		Co	ndition:	Good	
Function/Use		Start	Source	Stop	Source	Explain
Residential (Sir	ngle-Family)	1908	Permit			Historic/Current

CONSTRUCTION DATA

Construction Event	Start	Source	Stop	Source	Cost Source
Orig Construction	1908	Permit			2500 Permit
Construction Event	Asso	ciation		Associated	Name
Orig Construction	Arch	itect		Rose, Clar	ence T.
Orig Construction	Build	ler		Burn, Jam	es D.
Orig Construction	Owne	er		Burn, Lotti	e L.
Construction Notes:					
One of two dwellings con	structed from t	he same perm	nit (#2127).		

PEOPLE/EVENTS DATA

Racial Segregation Status:

SETTING/SHAPE/SIZE DATA

Surroundings: Urban	Cross Reference Notes:	
Streetscape: Intact		
Relate to Othr Bldgs: Attached (1 side)		
Relate to Street: Face on Setback Line		
Massing: Row Building/Front Porch		
Footprint: L-Shaped		
Number Stories: 2		
Bays Wide: 2		
Height:	Outbuilding Type	Contributing Status
Width: 15		
Depth/Length: 30		
SqFt:		
Volume:		
Lot Width		
Lot Depth/Length:	Outbuilding Notes:	
Lot SqFt:		
Acreage:		
Has Driveway:		

Tuesday, June 25, 2013

Classical Revival

Exterior & Architectural Notes:

October 2010: This two-story, two-bay single dwelling was constructed in 1908 by J.D. Burn for owner Lottie L. Burn. Designed by C.T. Rose, the building is one of two similar residences constructed from the same permit (#2127). The Classical Revival-style brick building sits on a solid concrete foundation and is faced with stretcher-bond brick. The east (side) elevation is parged. The sloping roof is ornamented with a molded metal cornice and brick corbeling. The dwelling is fenestrated with single and paired 1/1, double-hung, vinyl-sash windows with concrete lug sills and rock-faced concrete lintels. The single-leaf entry has a one-light transom and rock-faced concrete lintel. It is sheltered by a onestory, two-bay porch set on a solid brick foundation. The porch is covered by a metal awning supported by metal filigree posts. The porch is edged with a metal balustrade. A single-leaf entry is located in the basement level of the façade (north elevation). The two-story, two-bay ell on the rear elevation is constructed of five-course, American-bond brick and has a sloping roof. The ell is fenestrated with 1/1, double-hung, vinyl-sash windows with brick rowlock sills. A single-leaf opening with a one-light transom is located on the rear of the ell. All openings have two-course segmental brick arches.

Site Notes:

October 2010: This rowhouse sits on the south side of the street on a sloping lot edged by a low brick retaining wall with a metal fence. The building is set back approximately five feet from the public brick sidewalk. The back yard is enclosed with metal chain-link fencing.

NOTABLE FEATURES DATA

-		
Com	ponent	

Feature

EXTERIOR MATERIALS DATA

Roof Component	Material	Color	Treatment	Source	
Wall Component	Material	Color	Treatment	Source	
Structure Component	Material	Feature		Source	

Materials Notes:

WINDOW/DOOR/INTERIOR DATA

Window Location	Aperture Shape	Туре	Lights	Material	
Door Location	Aperture Shape	Туре	Pamels	Material	

Notable Interior Plan(s)

Notable Interior Feature(s)

Interior Notes:

PLAN/SURVEY/DESIGNATION DATA

Neighborhood: Subdivision:	Capitol Hill	Historic District(s)
Ward/ANC:		
Zoning:		Designation Event(s)
Contributing:		

Capitol Hill - Phase 1D

Level(s) of Investigation

Permit Research Reconnaissance Survey

PHOTOS - DIGITIZED

Caption:

Path:	C:\Users\CHRS\Documents\CHRS	
	Databases\Capitol Hill Phase 1D - 11 to 15th	
	St\Database\Pictures\Square 1051 - Re-Sized\	
File:	1443_G_Street_NE_facade_looking_SE.JPG	
Date::	Photog:	

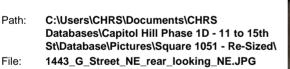
Code::	R:	Fr:

Caption:



Path:	C:\Users\CHRS\Documents\ Databases\Capitol Hill Phase St\Database\Pictures\Square	e 1D - 11	
File:	1443_G_Street_NE_facade_l	ooking_	SW.JPG
Date::	Photog:		
Code::	F	R:	Fr:

Caption:



Date::	Photog:		
Code::		R:	Fr:

Caption:





|--|

MISCELLANEOUS NOTES DATA

Notes:						_	
PERMIT DATA							
Permit Issue Date	Number Type		Remarks				
01/15/1908	2127 Build						
Permit Notes:							
BIBLIOGRAPHIC DATA							
Short Citation		Туре	Date	Remarks			
Bibliographic Notes:							
SIGNIFICANCE DATA							
Study Unit							
Code Criteria					-		

Date	Individual	Action
11/8/2010	Litowitz (DDL), Dana	Record Updated
11/8/2010	Litowitz (DDL), Dana	Record Created

ID Number: 1051-0816

BASICS DATA

ID Number:	1051-0810	6 Yea	ar Built: 1891	Da	ta Source:	Permit	
Number Exte	ended Stre	eet		Qua	d Type of Add	dress	
605	14t	h Place		NE	Current		
Name(s)			Тур	e of Name	•		
Single Dwellin	ig, 605 14th	Place, N.E.	Con	nmon			
TaxCode1 Ta	xCode2 T	axCode3 Type	Exp	olain			
1051/0816		Squar	e/Lot Cu	rrent			
STATUS/PUF	RPOSE/US	E DATA					
Resource Type	Building		Ş	Status Cur	rent: Extant		
Desig. Status:	Historic		(Quality:			
Purpose:	Resident	ial	(Condition:	Good		
Function/Use		Start	Source	Stop	5	Source	Explain
Residential (Si	ingle-Famil	y) 1891	Permit				Historic/Current
CONSTRUCT		A					
Construction E	vent	Start	Source	Stop	Source	9	Cost Source
Orig Construc	tion	1891	Permit				1500 Permit
Construction Ev	vent	Assoc	iation		Asso	ciated Na	me
Orig Construc	tion	Builde	er		Berg	er, Fred	
Orig Construc	tion	Owne	r		Berg	er, Fred	
Construction N	otes:						
One of 12 dwe	llings cons	tructed from the	e same permit	(#0521).			

PEOPLE/EVENTS DATA

Racial Segregation Status:

Surroundings:	Urban	Cross Referen	ce Notes:
Streetscape:	Intact		
Relate to Othr Bldgs	E Attached (1 side)		
Relate to Street:	Face on Line		
Massing:	Row Building/Flat Front		
Footprint:	Rectangular		
Number Stories:	2		
Bays Wide:	3	L	
Height:		Outbuilding Type	Contributing Status
Width:	16		
Depth/Length:	46		
SqFt:			
Volume:			
Lot Width			
Lot Depth/Length:		Outbuilding Notes:	
Lot SqFt:			
Acreage:			
Has Driveway:			

Queen Anne Italianate

Exterior & Architectural Notes:

October 2010: This two-story, three-bay rowhouse was constructed in 1891 by owner/builder Fred Berger. The building is one of twelve similar rowhouses constructed from the same permit (#0521) and shows the influence of the Queen Anne and Italianate styles. Set on a solid brick foundation, the brick building has been refaced with stretcher-bond brick. The building has a sloping roof, pierced by an interior brick chimney that is parged, and is ornamented with a boxed metal cornice and brick corbeling. Fenestration consists of 1/1, double-hung, metal-sash windows with brick rowlock sills and soldier-brick lintels. Openings on the first story are elongated. The single-leaf entry has a one-light transom and soldier-brick lintel. The north (side) and rear (east) elevations are parged and are fenestrated with 1/1, double-hung, vinyl-sash windows, paired one-light vinyl sliders, and sliding glass doors. Window openings have segmental arches.

Site Notes:

October 2010: This rowhouse sits on the east side of the street on a level lot set adjacent to the public brick sidewalk. The back yard is enclosed with wood privacy fencing.

NOTABLE FEATURES DATA

_	

EXTERIOR MATERIALS DATA

Roof Component	Material	Color	Treatment	Source		
Wall Component	Material	Color	Treatment	Source		
Structure Component	Material	Feature		Source		
Materials Notes:						
WINDOW/DOOR/IN	ITERIOR DATA					
Window Location	Aperture Shape	Туре		Lights	Material	
Door Location	Aperture Shape	Туре		Pamels	Material	
Notable Interior Plan(s	5)		Notable Interio	r Feature(s)		

Interior Notes:

PLAN/SURVEY/DESIGNATION DATA

esignation Event(s)
evel(s) of Investigation
ermit Research

PHOTOS - DIGITIZED

Caption:

				NUUUI
	STA BUT	a pile		
		麗		
	T L			
				Real Property lies
			333	
			방물문	-
	A.	建建	唐君寺	
		亲加加加加	素幸	
	201			
	議論		五百年	
靈		<u> </u>	王帝	
		Contraction of the local distribution of the	States of the local division of the local di	State of Lot

Path: File:	C:\Users\CHRS\Documents\CHRS Databases\Capitol Hill Phase 1D - 11 St\Database\Pictures\Square 1051 - R 605_14th_Place_NE_facade_looking_	e-Sized
Date::	Photog:	
Code::	R:	Fr:

Caption:



Path:	C:\Users\CHRS\Documents\CHRS Databases\Capitol Hill Phase 1D - 11 to 15th St\Database\Pictures\Square 1051 - Re-Sized\						
File:	605_14th_Place_NE_fac	ade_look	ing_SE.JPG				
Date::	Photog:						
Code::		R:	Fr:				

Caption:

Code::



Path:	C:\Users\CHRS\Documents\CHRS Databases\Capitol Hill Phase 1D - 11 to 15th St\Database\Pictures\Square 1051 - Re-Sized\
File:	605_14th_Place_NE_rear_and_side_looking_S W.JPG
Date::	Photog:

R:

Fr:

PHOTOS	- B/W OR	NON-DIG	

Photo Code	Roll	Frame(s)	Date	Photographer	Caption		

MISCELLANEOUS NOTES DATA

Notes:				_
]
PERMIT DATA				
Permit Issue Date	Number	Туре	Remarks	
09/07/1891	0521	Build		
Permit Notes:				

BIBLIOGRAPHIC DATA

Short Citati	ion	Туре	Date	Remarks	
Bibliograph	ic Notes:				
SIGNIFIC	ANCE DATA				
Study Unit					
Code	Criteria				

Date	Individual	Action
11/8/2010	Litowitz (DDL), Dana	Record Updated
11/8/2010	Litowitz (DDL), Dana	Record Created

ID Number: 1051-0815

BASICS DATA

ID Number:	1051-0815	Year	Built: 1891	Dat	ta Source: P	Permit	
Number Exter	ided Street			Quad	dType of Addres	SS	
603	14th Plac	e		NE	Current		
Name(s)			Туре	of Name	!		
Single Dwelling	I, 603 14th Place	e, N.E.	Com	mon			
TaxCode1 Tax	Code2 TaxCod	е3 Туре	Expl	lain			
1051/0815		Square/	Lot Cur	rent			
	POSE/USE DA	TA					
Resource Type:	•		S	tatus Cur	rent: Extant		
Desig. Status:	Historic		Q	uality:			
Purpose:	Residential		С	ondition:	Good		
Function/Use		Start	Source	Stop	Sou	irce	Explain
Residential (Sir	ngle-Family)	1891	Permit				Historic/Current
CONSTRUCT	ON DATA						
Construction Ev		Start	Source	Stop	Source		Cost Source
Orig Construct	on	1891	Permit				1500 Permit
Construction Ev	ent	Associa	tion		Associa	ted Name	e
Orig Construct	on	Builder			Berger,	Fred	
Orig Construct	on	Owner			Berger,	Fred	
Construction No	tes:						

One of 12 dwellings constructed from the same permit (#0521).

PEOPLE/EVENTS DATA

Racial Segregation Status:

Surroundings:	Urban	Cross R	eference Notes:		
Streetscape:	Intact]
Relate to Othr Bldgs	E Attached (1 side)				
Relate to Street:	Face on Line				
Massing:	Row Building/Flat Front				
Footprint:	Rectangular				
Number Stories:	2				
Bays Wide:	3				1
Height:		Outbuilding Type	e	Contributing Status	
Width:	16				
Depth/Length:	46				
SqFt:					
Volume:					
Lot Width					
Lot Depth/Length:		Outbuilding Note	es:		
Lot SqFt:					
Acreage:					
Has Driveway:					

Queen Anne Italianate

Exterior & Architectural Notes:

October 2010: This two-story, three-bay rowhouse was constructed in 1891 by owner/builder Fred Berger. The building is one of twelve similar rowhouses constructed from the same permit (#0521) and shows the influence of the Queen Anne and Italianate styles. Set on a solid brick foundation, the brick building is faced with stretcher-bond brick. The building has a sloping roof, pierced by an interior brick chimney that is parged, and is ornamented with a molded metal cornice and brick corbeling. Fenestration consists of 1/1, double-hung, vinyl-sash windows with concrete lug sills and segmental brick arches with shallow drip molding. Two-course brick stringcourses serve as continuous sills on the first and second stories, and the water table is ornamented with a three-course string. The single-leaf entry has a one-light transom and a segmental brick arch with drip molding. The south (side) and east (rear) elevations are parged. Fenestration consists of 1/1, double-hung, vinyl-sash windows, all with segmental arches.

Site Notes:

October 2010: This rowhouse sits on the east side of the street on a level lot set adjacent to the public brick sidewalk. The back yard is enclosed with wood privacy fencing.

NOTABLE FEATURES DATA

Component

Feature

EXTERIOR MATERIALS DATA

Roof Component	Material	Color	Treatment	Source		
Wall Component	Motorial	Color	Treatment	Course		
Wall Component	Material	Color	Treatment	Source		
Structure Component	Material	Feature		Source		
Materials Notes:						
WINDOW/DOOR/IN	NTERIOR DATA					
Window Location	Aperture Shape	Туре	Liç	ghts	Material	
Door Location	Aperture Shape	Туре	Pa	amels	Material	
Notable Interior Plan(5)		Notable Interior F	eature(s)		
Interior Notes:						
PLAN/SURVEY/DE	SIGNATION DATA					
Neighborhood: Ca	apitol Hill		Historic District(s)			
Subdivision: Ward/ANC:						
Zoning: Contributing:			Designation Even	t(s)		
Survey(s)			Level(s) of Invest	gation		

PHOTOS - DIGITIZED

Caption:

Caption:



Path: C:\Users\CHRS\Documents\CHRS Databases\Capitol Hill Phase 1D - 11 to St\Database\Pictures\Square 1051 - Re-					
File:	603_14th_Place_NE_fac	ade_look	ing_E.jpg		
Date::	Photog:				
Code::		R:	Fr:		



Path:	C:\Users\CHRS\Documents\CHRS					
	Databases\Capitol Hill Phase 1D - 11 to 15th St\Database\Pictures\Square 1051 - Re-Sized\					
File:	603_14th_Place_NE_facade_looking_NE.JPG					
Date::	Photog:					
Codor	D: Er:					

Date::	Photog:		
Code::		R:	Fr:

Caption:



Path: C:\Users\CHRS\Documents\CHRS Databases\Capitol Hill Phase 1D - 11 to 15th St\Database\Pictures\Square 1051 - Re-Sized\ File: 603_14th_Place_NE_rear_looking_SW.jpg Date:: Photog: Code:: R: Fr:

PHOTOS - B/W OR NON-DIGITIZED

Photo Code	Roll	Frame(s)	Date	Photographer	Caption

MISCELLANEOUS NOTES DATA

Notes:			
PERMIT DATA			
Permit Issue Date	Number Type	Remarks	
09/07/1891	0521 Build		
Permit Notes:			

BIBLIOGRAPHIC DATA

Short Citati	on	Туре	Date	Remarks	
Bibliograph	ic Notes:				
SIGNIFIC	ANCE DATA				
SIGNIFIC. Study Unit					

Date	Individual	Action
11/8/2010	Litowitz (DDL), Dana	Record Updated
11/8/2010	Litowitz (DDL), Dana	Record Created

ID Number: 1051-0143

BASICS DATA

ID Numbe	er: 1051-	0143	Year Built:	1891 D	ata Source:	Permit
Number	Extended	Street		Qu	ad Type of Ad	dress
1426		F Street		NE	Current	
Name(s)				Type of Nan	ne	
Rowhous	se, 1426 F St	reet, N.E.		Common		
TaxCode1	TaxCode2	2 TaxCode3	Туре	Explain		
1051/0143	3		Square/Lot	Current		
STATUS	/PURPOSE	E/USE DATA	L.			
Resource	Type: Build	ding		Status C	urrent: Extant	:
Desig. Sta	atus: Histo	oric		Quality:		

Desig. Status:	Historic		Qu	ality:		
Purpose:	Rowhouse		Co	ndition:	Good	
Function/Use		Start	Source	Stop	Source	Explain
Residential (Sin	gle-Family)	1891	Permit			Historic/Current

CONSTRUCTION DATA

Construction Event	Start	Source	Stop	Source	Cost Source
Orig Construction	1891	Permit			1500 Permit
Construction Event	Asso	ciation		Associated	Name
Orig Construction	Build	ler		Berger, Fre	ed
Orig Construction	Own	er		Berger, Fre	ed
Construction Notes:					
One of 12 dwellings cons	structed from th	e same permi	t (#0521).		

PEOPLE/EVENTS DATA

Racial Segregation Status:

Surroundings: Streetscape: Relate to Othr Bldgs Relate to Street: Massing:	Urban Intact [∵] Row End (1 of 10) Face on Setback Line Row Bldg (Rect. Bay)	Cross Reference N	lotes:
Footprint:	L-Shaped		
Number Stories:	2		
Bays Wide:	2		
Height:		Outbuilding Type	Contributing Status
Width:	16		
Depth/Length: SqFt: Volume: Lot Width	46		
Lot Depth/Length:		Outbuilding Notes:	
Lot SqFt: Acreage:			
Has Driveway:			

Queen Anne Italianate

Exterior & Architectural Notes:

October 2010: This two-story, two -bay rowhouse was constructed in 1891 by owner/builder Fred Berger. The building is one of twelve similar rowhouses constructed from the same permit (#0521) and shows the influence of the Queen Anne and Italianate styles. The dwelling consists of a rectangular main block with a two-story ell on the rear (north) elevation and a two-story, one-bay projecting rectangular bay on the facade (south elevation). Set on a solid brick foundation, the building is constructed of seven-course, American-bond brick and is faced with stretcher-bond brick on the facade. The building has a sloping roof that is pierced by a metal flue and two interior brick chimneys; one with a corbeled cap and one with a plain cap. The roof is ornamented with a molded metal cornice and brick corbeling and the secondary elevations have a molded metal cornice with dentils. Fenestration consists of 1/1, double-hung, vinyl-sash windows with concrete lug sills and segmental brick arches with pearls and drip molding. Two-course brick stringcourses serve as continuous sills on the first and second stories, and the water table is ornamented with a three-course string. The singleleaf entry has a one-light transom and a segmental brick arch with pearls and drip molding. Basement-level windows have been infilled. The two-story ell has the same material treatment as the main block. An interior brick chimney with a plain cap pierces the sloping roof. Window openings on the west side and rear elevation of the main block and ell have concrete lug sills and two-course segmental brick arches. A one-story, one-bay addition is located on the rear of the ell. Noted on the 1904 Sanborn Insurance map, this addition is constructed of five-course, American-bond brick and has a shed roof. The structure is partially parged and is fenestrated with a single-leaf door with a one-light transom and 1/1, double-hung, vinyl-sash windows with segmental brick arches.

Site Notes:

October 2010: This rowhouse sits on the north side of the street on a level lot covered with gravel. The building is set back approximately ten feet from the public concrete sidewalk. The back yard is enclosed with wood privacy fencing.

RES DATA					
Fea	ture				
RIALS DATA					
Material	Color	Treatment	Source		
Material	Color	Treatment	Source		
Material	Feature		Source		
NTERIOR DATA					
Aperture Shape	Type	Lic	ihts	Material	
Aponaro onapo	1900		jino	Matorial	
Aporturo Shopo	Turpo	Do	mala	Motorial	
Apenule Shape	Туре	Fa		Material	
s)		Notable Interior Fo	eature(s)		
ESIGNATION DATA					
apitol Hill		Historic District(s)			
	Fear RIALS DATA Material Material Material Material Material Aperture Shape Aperture Shape S) SIGNATION DATA	Feature RIALS DATA Material Color Material Color Material Feature Material Feature Material Feature Material Color Material Color Material Feature Material Type Aperture Shape Type Signation DATA Signation DATA	Feature RIALS DATA Material Color Treatment Material Color Treatment Material Color Treatment Material Feature Image: Color Image: Color Image: Color Ntellow Type Pa Image: Color Image: Color Image: Color Signation Image: Color Image: Color Image: Color Image: Color Image: Color Signation Image: Color Image: Color <th< td=""><td>Feature RIALS DATA Material Color Treatment Source Material Color Treatment Source Material Feature Source Material Feature Source Material Feature Source Material Feature Source NTERIOR DATA Pamels Source Aperture Shape Type Pamels s) Notable Interior Feature(s) Source SIGNATION DATA Source Source</td><td>Feature RIALS DATA Material Color Treatment Source Material Color Treatment Source Material Feature Source </td></th<>	Feature RIALS DATA Material Color Treatment Source Material Color Treatment Source Material Feature Source Material Feature Source Material Feature Source Material Feature Source NTERIOR DATA Pamels Source Aperture Shape Type Pamels s) Notable Interior Feature(s) Source SIGNATION DATA Source Source	Feature RIALS DATA Material Color Treatment Source Material Color Treatment Source Material Feature Source

Subdivision:

Ward/ANC: Zoning: Contributing:

Survey(s)

Capitol Hill - Phase 1D

Designation Event(s)

Level(s) of Investigation


Permit Research **Reconnaissance Survey**

PHOTOS - DIGITIZED

Caption:

Path:

File: Date::



Code:: Caption:

Path:	C:\Users\CHRS\Documents\CHRS Databases\Capitol Hill Phase 1D - 11 to 15th St\Database\Pictures\Square 1051 - Re-Sized\				
File:	1426_F_Street_NE_facade_looking_NW.JPG				
Date::	Photog:				
Code::	R: Fr:				

C:\Users\CHRS\Documents\CHRS

Photog:

R:

Fr:

Caption:



Caption:

Path:	C:\Users\CHRS\Docume Databases\Capitol Hill F St\Database\Pictures\So	hase 1D -	11 to 15th
File:	1426_F_Street_NE_side	_looking_	NE.JPG
Date::	Photog:		
Code::		R:	Fr:





PHOTOS - B/W	OR NON-I	DIGITIZED)					
Photo Code	Roll	Fram	ne(s)	Date	Photogra	apher	Caption	
MISCELLANEC		S DATA						
Notes:								
PERMIT DATA								
Permit Issue Date	;	Number	Туре		Remarks			
09/07/1891		0521	Build					
Permit Notes:								
BIBLIOGRAPH	IC DATA							
Short Citation				Туре	Date	Remarks		
Bibliographic Note	es:							
SIGNIFICANCE	DATA							
Study Unit								
Code C	riteria						_	

Date	Individual	Action	
11/8/2010	Litowitz (DDL), Dana	Record Updated	
11/8/2010	Litowitz (DDL), Dana	Record Created	

ID Number: 1051-0142

BASICS DATA

ID Number	r: 1051	-0142	Year Built:	1891	Data Source	e: Permi
Number	Extended	Street		C	uad Type of	Address
1428		F Street		N	E Curren	t
Name(s)				Type of Na	ime	
Rowhouse	e, 1428 F S	treet, N.E.		Common		
TaxCode1	TaxCode	2 TaxCode3	Туре	Explain		
1051/0142	2		Square/Lot	Current		
STATUS/	/PURPOSI	E/USE DATA	L			
Resource [·]	Type: Buil	ding		Status	Current: Ext	ant
Desig. Sta	tus: Hist	oric		Quality		
Durnaga	Davi			Consul:4		I

Residential (Single-F	⁻ amily)	1891	Permit			Historic/Current
Function/Use		Start	Source	Stop	Source	Explain
Pulpose. Rov	nouse		Con	altion:	Good	

CONSTRUCTION DATA

Construction Event	Start	Source	Stop	Source	Cost Source	
Orig Construction	1891	Permit			1500 Permit	
Construction Event	Asso	ciation		Associated	Name	
Orig Construction	Build	ler		Berger, Fre	ed	
Orig Construction	Owne	er		Berger, Fre	ed	
Construction Notes:						
One of 12 dwellings cons	tructed from th	e same permi	t (#0521).			-

PEOPLE/EVENTS DATA

Racial Segregation Status:

Surroundings:	Urban	Cross Reference N	lotes:
Streetscape:	Intact		
Relate to Othr Bldgs	s: Row (1 of 10)		
Relate to Street:	Face on Setback Line		
Massing:	Row Bldg (Rect. Bay)		
Footprint:	L-Shaped		
Number Stories:	2		
Bays Wide:	2		
Height:		Outbuilding Type	Contributing Status
Width:	16		
Depth/Length:	46		
SqFt:			
Volume:			
Lot Width			
Lot Depth/Length:		Outbuilding Notes:	
Lot SqFt:			
Acreage:			
Has Driveway: [

Queen Anne Italianate

Exterior & Architectural Notes:

October 2010: This two-story, two -bay rowhouse was constructed in 1891 by owner/builder Fred Berger. The building is one of twelve similar rowhouses constructed from the same permit (#0521) and shows the influence of the Queen Anne and Italianate styles. The dwelling consists of a rectangular main block with a two-story ell on the rear (north) elevation and a two-story, one-bay projecting rectangular bay on the façade (south elevation). Set on a solid brick foundation, the building is constructed of seven-course, American-bond brick and is faced with stretcher-bond brick on the façade. The building has a sloping roof ornamented with a molded metal cornice and brick corbeling. Fenestration consists of 1/1, double-hung, wood-sash windows with concrete lug sills and segmental brick arches with pearls and drip molding. Two-course brick stringcourses serve as continuous sills on the first and second stories, and the water table is ornamented with a three-course string. The single-leaf entry has a one-light transom and a segmental brick arch with pearls and drip molding. Basement-level openings contain one-light wood awning windows with concrete lug sills. The two-story ell on the rear elevation has the same material treatment as the main block. An interior brick chimney with a plain cap pierces the sloping roof of the ell. Openings on the ell have concrete lug sills and two-course segmental brick arches. A two-story wood deck is located on the rear of the ell. The deck is edged with a square-post wood balustrade.

Site Notes:

October 2010: This rowhouse sits on the north side of the street on a grassy sloping lot enclosed with a metal fence. The building is set back approximately ten feet from the public concrete sidewalk. The back yard is enclosed with wood privacy fencing.

NOTABLE FEATURES DATA

Component

Feature

EXTERIOR MATERIALS DATA

Roof Component	Material	Color	Treatment	Source	
Wall Component	Material	Color	Treatment	Source	
Structure Component	Material	Feature		Source	
Materials Notes:					

THE DOLLARD					
Window Location	Aperture Shape	Туре	Lights	Material	
Door Location	Aperture Shape	Туре	Pamels	Material	
Notable Interior PI	an(s)		Notable Interior Feature(s)		
Interior Notes:					
PLAN/SURVEY	DESIGNATION DATA				
Neighborhood:	Capitol Hill		Historic District(s)		
Subdivision: Ward/ANC:					
Zoning:			Designation Event(s)		

Tuesday, June 25, 2013

Survey(s)

Capitol Hill - Phase 1D

Level(s) of Investigation

Permit Research **Reconnaissance Survey**

PHOTOS - DIGITIZED

Caption:

Path:	C:\Users\CHRS\Documents\CHRS Databases\Capitol Hill Phase 1D - 11 to 15th
	St\Database\Pictures\Square 1051 - Re-Sized\
File:	1428_F_Street_NE_facade_looking_N.JPG
Date::	Photog:

Code:: R: Fr:

Caption:



Path:	C:\Users\CHRS\Docume Databases\Capitol Hill F St\Database\Pictures\Sc	hase 1D -	11 to 15th
File:	1428_F_Street_NE_faca	de_lookin	g_NE.jpg
Date::	Photog:		
Code::		R:	Fr:

C:\Users\CHRS\Documents\CHRS

Photog:

Databases\Capitol Hill Phase 1D - 11 to 15th

R:

Fr:

1428_F_Street_NE_rear_looking_SE.jpg

Caption:

Path:

File: Date::

Code::



PHOTOS - B/W OR NON-DIGITIZED									
Photo Code	Roll Fran	ne(s)	Date	Photographer	Caption				
	NOTES DATA								
Notes:						7			
PERMIT DATA									
		_							
Permit Issue Date 09/07/1891	Number	Type Build		Remarks					

Permit Note	es:				
BIBLIOGE	RAPHIC DATA				
Short Citati	on	Туре	Date	Remarks	
Bibliograph	ic Notes:				
SIGNIFIC	ANCE DATA				
Study Unit					
Code	Criteria				

Date	Individual	Action
11/8/2010	Litowitz (DDL), Dana	Record Updated
11/8/2010	Litowitz (DDL), Dana	Record Created

ID Number: 1051-0141

BASICS DATA

ID Number	: 1051-	0141	Year Built:	1891	Data Source:	Permit
Number	Extended	Street		Q	uad Type of Ac	dress
1430		F Street		Ν	E Current	
Name(s)				Type of Na	me	
Rowhouse	e, 1430 F St	reet, N.E.		Common		
TaxCode1	TaxCode2	2 TaxCode3	Туре	Explain		
1051/0141			Square/Lot	Current		
STATUS/	PURPOSE	USE DATA				
Resource -	Type: Build	ding		Status	Current: Extan	t
Desig. Stat	tus: Histo	oric		Quality		

Residential (Si	ngle-Family)	1891	Permit			Historic/Current	
Function/Use		Start	Source	Stop	Source	Explain	_
Purpose:	Rowhouse		Co	ndition:	Good		
Desig. Status:	Historic		Qu	iality:			

CONSTRUCTION DATA

Construction Event	Start	Source	Stop	Source	Cost Source
Orig Construction	1891	Permit			1500 Permit
Construction Event	Asso	ciation		Associated	Name
Orig Construction	Build	ler		Berger, Fre	ed
Orig Construction	uction Owner			Berger, Fre	ed
Construction Notes:					
One of 12 dwellings cons	structed from th	e same permi	t (#0521).		

PEOPLE/EVENTS DATA

Racial Segregation Status:

Surroundings:	Urban	Cross Reference No	otes:	
Streetscape:	Intact			
Relate to Othr Bldgs:	Row (1 of 10)			
Relate to Street:	Face on Setback Line			
Massing:	Row Bldg (Rect. Bay)			
Footprint:	L-Shaped			
Number Stories:	2 plus basement			
Bays Wide:	2	L		
Height:		Outbuilding Type	Contributing Status	
Width:	16			
Depth/Length:	46			
SqFt:				
Volume:				
Lot Width				
Lot Depth/Length:		Outbuilding Notes:		
Lot SqFt:				
Acreage:				
Has Driveway:				

Queen Anne Italianate

italianate

Exterior & Architectural Notes:

October 2010: This two-story, two -bay rowhouse was constructed in 1891 by owner/builder Fred Berger. The building is one of twelve similar rowhouses constructed from the same permit (#0521) and shows the influence of the Queen Anne and Italianate styles. The dwelling consists of a rectangular main block with a two-story ell on the rear (north) elevation and a two-story, one-bay projecting rectangular bay on the façade (south elevation). Set on a solid brick foundation, the building is constructed of seven-course, American-bond brick and is faced with stretcher-bond brick on the façade. The building has a sloping roof ornamented with a molded metal cornice and brick corbeling. Fenestration consists of 1/1, double-hung, vinyl-sash windows with concrete lug sills and segmental brick arches with pearls and drip molding. Two-course brick stringcourses serve as continuous sills on the first and second stories, and the water table is ornamented with a three-course string. The single-leaf entry has a one-light transom and a segmental brick arch with pearls and drip molding. Basement-level openings contain three-light wood windows with concrete lug sills. The two-story ell on the rear elevation is parged. An interior brick chimney with a plain cap pierces the sloping roof of the ell. Openings on the ell have header-brick sills and segmental arches.

Site Notes:

October 2010: This rowhouse sits on the north side of the street on a grassy sloping lot enclosed with a metal fence. The building is set back approximately ten feet from the public concrete sidewalk. The back yard is enclosed with wood privacy fencing.

NOTABLE FEATURES DATA

Component

Feature

EXTERIOR MATERIALS DATA

Roof Component	Material	Color	Treatment	Source	
Wall Component	Material	Color	Treatment	Source	
Structure Component	Material	Feature		Source	
Materials Notes:					

WINDOW/DO		ΔΤΔΠ
	RIUR	υάιά

Window Location	Aperture Shape	Туре	Lights	Material	
Door Location	Aperture Shape	Туре	Pamels	Material	
Notable Interior Pl	an(s)		Notable Interior Feature(s)		
Interior Notes:					
PLAN/SURVEY	/DESIGNATION DATA				
Neighborhood:	Capitol Hill		Historic District(s)		
Subdivision: Ward/ANC:					
Zoning: Contributing:			Designation Event(s)		

Tuesday, June 25, 2013

Capitol Hill - Phase 1D

Level(s) of Investigation

Permit Research **Reconnaissance Survey**

PHOTOS - DIGITIZED

Caption:

Path:	C:\Users\CHRS\Docume Databases\Capitol Hill P St\Database\Pictures\So	hase 1D -	11 to 15th	
File:	1430_F_Street_NE_faca	de_lookin	g_NE.JPG	
Date::	Photog:			-
Code::		R:	Fr:	to-m

Caption:



Path: C:\Users\CHRS\Documents\CHRS Databases\Capitol Hill Phase 1D - 11 to 15th St\Database\Pictures\Square 1051 - Re-Sized\ File: 1430_F_Street_NE_facade_looking_NW.JPG

Date::	Photog:		
Code::		R:	Fr:

C:\Users\CHRS\Documents\CHRS

Photog:

Databases\Capitol Hill Phase 1D - 11 to 15th

1430_G_Street_NE_rear_looking_SW.JPG

R:

Caption:

Path:

File:

Date::

Code::



PHOTOS - B/W OR NON-DIGITIZED

Photo Code	Roll	Frame(s)	Date	Photographer	Caption	

MISCELLANEOUS NOTES DATA

Notes:			
PERMIT DATA			
Permit Issue Date	Number Type	Remarks	

09/07/1891

0521 Build

Fr:

Permit Note	es:				
BIBLIOGE	RAPHIC DATA				
Short Citati	on	Туре	Date	Remarks	
Bibliograph	ic Notes:				
SIGNIFIC	ANCE DATA				
Study Unit					
Code	Criteria				

Date	Individual	Action
11/8/2010	Litowitz (DDL), Dana	Record Updated
11/8/2010	Litowitz (DDL), Dana	Record Created

ID Number: 1051-0140

BASICS DATA

ID Number:	1051-0	0140	Year Built:	1891	Da	ta Source:	Permi
Number Exte	ended	Street	Quad Type of Address				
1432		F Street			NE	Current	
Name(s)				Type of I	Name	9	
Rowhouse, 14	32 F Str	eet, N.E.		Commo	n		
TaxCode1 Ta	axCode2	TaxCode3	Туре	Explain			
1051/0140			Square/Lot	Current	:		
STATUS/PU	PDOSE						
31A103/F01	VE OSE	OSL DATA					

Resource Type: Desig. Status:	source Type: Building sig. Status: Historic			Status Current: Extant Quality:			
Purpose:	Rowhouse		Co	ndition:	Good		
Function/Use		Start	Source	Stop	Source	Explain	
Residential (Sin	gle-Family)	1891	Permit			Historic/Current	

CONSTRUCTION DATA

Construction Event	Start	Source	Stop	Source	Cost Source
Orig Construction	1891	Permit			1500 Permit
Construction Event	Asso	ciation		Associated	Name
Orig Construction	Build	er		Berger, Fre	ed
Orig Construction	Owne	er		Berger, Fre	ed
Construction Notes:					
One of twelve dwellings c	onstructed from	m the same pe	ermit (#0521).	

PEOPLE/EVENTS DATA

Racial Segregation Status:

Surroundings:	Urban	Cross Reference No	otes:
Streetscape:	Intact		
Relate to Othr Bldgs:	Row (1 of 10)		
Relate to Street:	Face on Setback Line		
Massing:	Row Bldg (Rect. Bay)		
Footprint:	L-Shaped		
Number Stories:	2 plus basement		
Bays Wide:	2	L	
Height:		Outbuilding Type	Contributing Status
Width:	16		
Depth/Length:	46		
SqFt:			
Volume:			
Lot Width			
Lot Depth/Length:		Outbuilding Notes:	
Lot SqFt:			
Acreage:			
Has Driveway:]		

Queen Anne Italianate

Exterior & Architectural Notes:

October 2010: This two-story, two -bay rowhouse was constructed in 1891 by owner/builder Fred Berger. The building is one of twelve similar rowhouses constructed from the same permit (#0521) and shows the influence of the Queen Anne and Italianate styles. The dwelling consists of a rectangular main block with a two-story ell on the rear (north) elevation and a two-story, one-bay projecting rectangular bay on the façade (south elevation). Set on a solid brick foundation, the building is constructed of seven-course, American-bond brick and is faced with stretcher-bond brick on the façade. The building has a sloping roof ornamented with a molded metal cornice and brick corbeling. Fenestration consists of 1/1, double-hung, vinyl-sash windows with concrete lug sills and segmental brick arches with pearls and drip molding. Twocourse brick stringcourses serve as continuous sills on the first and second stories, and the water table is ornamented with a three-course string. The single-leaf entry has a one-light transom and a segmental brick arch with pearls and drip molding. Basement-level openings contain paired one-light vinyl sliding windows with concrete lug sills. The two-story ell on the rear elevation has the same material treatment as the main block. An interior brick chimney with a plain cap pierces the sloping roof. Openings on the ell have concrete lug sills and two-course segmental brick arches. A two-story wood deck is located on the rear of the ell. The deck is edged with a square-post wood balustrade.

Site Notes:

October 2010: This rowhouse sits on the north side of the street on a grassy sloping lot enclosed with a metal fence. The building is set back approximately ten feet from the public concrete sidewalk. The back yard is enclosed with wood privacy fencing.

NOTABLE FEATURES DATA

Component

Feature

EXTERIOR MATERIALS DATA

Roof Component	Material	Color	Treatment	Source	
Wall Component	Material	Color	Treatment	Source	
Structure Component	Material	Feature		Source	
Materials Notes:					

WINDOW/DOOR/INTERIOR DATA

Window Location	Aperture Shape	Туре	Lights	Material	
Door Location	Aperture Shape	Туре	Pamels	Material	
Notable Interior P	lan(s)		Notable Interior Feature(s)		
Interior Notes:					
PLAN/SURVEY	/DESIGNATION DATA				
Neighborhood: Subdivision:	Capitol Hill		Historic District(s)		
Ward/ANC: Zoning:			Designation Event(s)		

Tuesday, June 25, 2013

Survey(s)

Capitol Hill - Phase 1D

Level(s) of Investigation

Permit Research Reconnaissance Survey

PHOTOS - DIGITIZED

Captior	n:					
Path:	C:\Users\CHRS\Doct Databases\Capitol H St\Database\Pictures	ill Phase 1D - 1 s\Square 1051 -	Re-Sized	HIB		
File:	1432_F_Street_NE_f	_	_NE.Jpg	The second second		
Date:: Code::	Photog:	R:	Fr:			
Captior	n:					
Path:	C:\Users\CHRS\Doc Databases\Capitol H	ill Phase 1D - 1				
File:	St\Database\Pictures 1432_F_Street_NE_f					
Date::	Photog:					
Code::		R:	Fr:			
Path: File:	C:\Users\CHRS\Doct Databases\Capitol H St\Database\Picture: 1432_F_Street_NE_r	ill Phase 1D - 1 s\Square 1051 -	Re-Sized			
Date::	Photog:	cal_looking_o]pg			
Code::		R:	Fr:			
PHOT	OS - B/W OR NON-D	Frame(s)	Date	Photographer	Caption	
		Fiame(5)	Dale	Filologiaphei	Caption	
MISCE	ELLANEOUS NOTES	DATA				
Notes:						_
PERM	IIT DATA					
Permit	Issue Date	Number Type		Remarks		
09/07/1		0521 Build				

Permit Note	es:				
BIBLIOGE	RAPHIC DATA				
Short Citati	on	Туре	Date	Remarks	
Bibliograph	ic Notes:				
SIGNIFIC	ANCE DATA				
Study Unit					
Code	Criteria				

Date	Individual	Action
11/8/2010	Litowitz (DDL), Dana	Record Updated
11/8/2010	Litowitz (DDL), Dana	Record Created

ID Number: 1051-0139

BASICS DATA

ID Numbe	er: 1051 -	0139	Year Built:	1891 D	ata Source:	Permit
Number	Extended	Street		Qua	ad Type of Ad	dress
1434		F Street		NE	Current	
Name(s)				Type of Nam	е	
Rowhous	se, 1434 F St	reet, N.E.		Common		
TaxCode1	1 TaxCode2	2 TaxCode3	Туре	Explain		
1051/0139	9		Square/Lot	Current		
STATUS	/PURPOSE	E/USE DATA				
Resource	Type: Build	ding		Status Cu	urrent: Extant	
Desig. Sta	atus: Histe	oric		Quality:		

Desig. Status:	Historic		Qu	ality:		
Purpose:	Rowhouse		Co	ndition:	Good	
Function/Use		Start	Source	Stop	Source	Explain
Residential (Sin	gle-Family)	1891	Permit			Historic/Current

CONSTRUCTION DATA

Construction Event	Start	Source	Stop	Source	Cost Source
Orig Construction	1891	Permit			1500 Permit
Construction Event	Asso	ciation		Associated	Name
Orig Construction	Build	ler		Berger, Fre	ed
Orig Construction Owner			Berger, Fre	ed	
Construction Notes:					
One of 12 dwellings cons	structed from th	e same permi	t (#0521).		

PEOPLE/EVENTS DATA

Racial Segregation Status:

Surroundings:	Urban	Cross Reference N	otes:	
Streetscape:	Intact			7
Relate to Othr Bldgs:	Row (1 of 10)			
Relate to Street:	Face on Setback Line			
Massing:	Row Bldg (Rect. Bay)			
Footprint:	L-Shaped			
Number Stories:	2 plus basement			
Bays Wide:	2	<u></u>		_
Height:		Outbuilding Type	Contributing Status	
Width:	16			_
Depth/Length:	46			
SqFt:				
Volume:				
Lot Width				
Lot Depth/Length:		Outbuilding Notes:		
Lot SqFt:				
Acreage:				
Has Driveway:]			

Queen Anne Italianate

Exterior & Architectural Notes:

October 2010: This two-story, two -bay rowhouse was constructed in 1891 by owner/builder Fred Berger. The building is one of twelve similar rowhouses constructed from the same permit (#0521) and shows the influence of the Queen Anne and Italianate styles. The dwelling consists of a rectangular main block with a two-story ell on the rear (north) elevation and a two-story, one-bay projecting rectangular bay on the façade (south elevation). Set on a solid brick foundation, the building is constructed of seven-course, American-bond brick and is faced with stretcher-bond brick on the façade. The building has a sloping roof ornamented with a molded metal cornice and brick corbeling. Fenestration consists of 1/1, double-hung, vinyl-sash windows with concrete lug sills and segmental brick arches with pearls and drip molding. Two-course brick stringcourses serve as continuous sills on the first and second stories, and the water table is ornamented with a three-course string. The single-leaf entry has a one-light transom and a segmental brick arch with pearls and drip molding. Basement-level openings contain one-light vinyl windows with concrete lug sills. The two-story ell on the rear elevation is parged. An interior brick chimney that has been parged pierces the sloping roof of the ell. Openings on the ell have segmental arches.

Site Notes:

October 2010: This rowhouse sits on the north side of the street on a grassy sloping lot enclosed with a metal fence. The building is set back approximately ten feet from the public concrete sidewalk. The back yard is enclosed with wood privacy fencing.

NOTABLE FEATURES DATA

Component

Feature

EXTERIOR MATERIALS DATA

Roof Component	Material	Color	Treatment	Source	
Wall Component	Material	Color	Treatment	Source	
Structure Component	Material	Feature		Source	
Materials Notes:					

WINDOW	/DOOR/I	NTERIOR	

Window Location	Aperture Shape	Туре	Lights	Material	
Door Location	Aperture Shape	Туре	Pamels	Material	
Notable Interior P	lan(s)		Notable Interior Feature(s)		
Interior Notes:					
PLAN/SURVEY	/DESIGNATION DATA				
Neighborhood: Subdivision: Ward/ANC:	Capitol Hill		Historic District(s)		
Zoning: Contributing:			Designation Event(s)		

Tuesday, June 25, 2013

Capitol Hill - Phase 1D

Level(s) of Investigation

Permit Research Reconnaissance Survey

PHOTOS - DIGITIZED

Caption:

Path: File:	Databases\ St\Databas	e\Pictures\S	ents\CHRS Phase 1D - 1' quare 1051 - ade_looking_	Re-Sized\				
Date::		Photog:	_ 0-	-				
Code::		5	R:	Fr:				
Captior	1:							
Path: File:	Databases\ St\Databas	e\Pictures\S	ents\CHRS Phase 1D - 1 quare 1051 - ade_looking_	Re-Sized\				
Date::		Photog:						
Code::			R:	Fr:				
-	<u> OS - B/W OI</u>							
Photo (Code	Roll	Frame(s)	Date	Photograp	oher	Caption	
MISCE		S NOTES D	ΑΤΑ					
Notes:								_
PERM	IT DATA							
Permit	Issue Date	Ν	lumber Type		Remarks			
09/07/1	891		0521 Build	l				
Permit	Notes:							
BIBLIC	OGRAPHIC	DATA						
Short C	itation			Туре	Date	Remarks		
Bibliogr	aphic Notes:							
SIGNI		ATA						

Code Criteria

Date	Individual	Action
11/8/2010	Litowitz (DDL), Dana	Record Updated
11/8/2010	Litowitz (DDL), Dana	Record Created

ID Number: 1051-0138

BASICS DATA

ID Number	r: 1051-	0138	Year Built:	1891	Data Source:	Permit
Number	Extended	Street		Q	uad Type of Ad	dress
1436		F Street		NI	E Current	
Name(s)				Type of Na	ne	
Rowhous	e, 1436 F St	reet, N.E.		Common		
TaxCode1	TaxCode2	2 TaxCode3	Туре	Explain		
1051/0138	3		Square/Lot	Current		
STATUS	/PURPOSE	E/USE DATA				
Resource	Type: Build	dina		Status (urrent: Extant	t

Residential (Sir	ngle-Family)	1891	Permit			Historic/Current
Function/Use		Start	Source	Stop	Source	Explain
Purpose:	Rowhouse		Co	ndition:	Good	
Desig. Status:	Historic		Qu	ality:		
Resource Type:	Building		Sta	atus Curre	nt: Extant	

CONSTRUCTION DATA

Construction Event	Start	Source	Stop	Source	Cost Source		
Orig Construction	1891	Permit			1500 Permit		
Construction Event	Asso	ciation		Associated	Name		
Orig Construction	Build	er		Berger, Fre	ed		
Orig Construction Owner			Berger, Fre	ed			
Construction Notes:							
One of 12 dwellings constructed from the same permit (#0521).							

PEOPLE/EVENTS DATA

Racial Segregation Status:

Surroundings:	Urban	Cross Reference N	otes:
Streetscape:	Intact		
Relate to Othr Bldgs	: Row (1 of 10)		
Relate to Street:	Face on Setback Line		
Massing:	Row Bldg (Rect. Bay)		
Footprint:	L-Shaped		
Number Stories:	2		
Bays Wide:	2	L	
Height:		Outbuilding Type	Contributing Status
Width:	16		
Depth/Length:	46		
SqFt:			
Volume:			
Lot Width			
Lot Depth/Length:		Outbuilding Notes:	
Lot SqFt:			
Acreage:			
Has Driveway:]		

Architectural Style(s)

Queen Anne Italianate

Exterior & Architectural Notes:

October 2010: This two-story, two -bay rowhouse was constructed in 1891 by owner/builder Fred Berger. The building is one of twelve similar rowhouses constructed from the same permit (#0521) and shows the influence of the Queen Anne and Italianate styles. The dwelling consists of a rectangular main block with a two-story ell on the rear (north) elevation and a two-story, one-bay projecting rectangular bay on the façade (south elevation). Set on a solid brick foundation, the building is constructed of seven-course, American-bond brick and is faced with stretcher-bond brick on the façade. The building has a sloping roof ornamented with a molded metal cornice and brick corbeling. Fenestration consists of 1/1, double-hung, vinyl-sash windows with concrete lug sills and segmental brick arches with pearls and drip molding. Two-course brick stringcourses serve as continuous sills on the first and second stories, and the water table is ornamented with a three-course string. The single-leaf entry has a one-light transom and a segmental brick arch with pearls and drip molding. Basement-level openings were not visible. The two-story ell on the rear elevation was largely obscured from view. Only a portion of the canted corner with dog-leg brick was visible. A portion of the ell is parged. Openings on the ell have segmental arches.

Circa 2000, a one-story pop-up addition was constructed on the roof of the main block. The wood-frame structure is clad with vinyl siding and has a shed roof. No other details were visible from the right-of-way.

Site Notes:

October 2010: This rowhouse sits on the north side of the street on a grassy sloping lot enclosed with a metal fence. The building is set back approximately ten feet from the public concrete sidewalk. The back yard is enclosed with wood privacy fencing.

NOTABLE FEATURES DATA

Compone	nt
---------	----

Feature

EXTERIOR MATERIALS DATA

Roof Component	Material	Color	Treatment	Source	
Wall Component	Material	Color	Treatment	Source	
Structure Component	Material	Feature		Source	
Materials Notes:					

WINDOW	I/DOOR/	INTERIOR	ΔΤΔ

Window Location	Aperture Shape	Туре	Lights	Material			
Door Location	Aperture Shape	Туре	Pamels	Material			
Notable Interior Plan(s)			Notable Interior Feature(s)				
Interior Notes:							
PLAN/SURVEY/DESIGNATION DATA							

Neighborhood:	Capitol Hill
Subdivision:	
Ward/ANC:	

Historic District(s)

Zoning:

Contributing:

Survey(s)

Capitol Hill - Phase 1D

Designation Event(s)

Level(s) of Investigation

Permit Research Reconnaissance Survey

PHOTOS - DIGITIZED

Caption:

Path:	C:\Users\CHRS\Documents\CHRS Databases\Capitol Hill Phase 1D - 11 to 15th St\Database\Pictures\Square 1051 - Re-Sized\						
File:	1436_F_Street_NE_facad	le_lookiı	ng_N.jpg				
Date::	Photog:						
Code::		R:	Fr:				

Caption:

Path: File:	Databases St\Databas	Capitol Hill	nents\CHRS Phase 1D - 11 f Square 1051 - R cade_looking_N	e-Sized\			
Date::		Photog:					
Code::			R:	Fr:			
Caption: Path:	C:\Users\C Databases\ St\Databas	Capitol Hill	nents\CHRS Phase 1D - 11 t Square 1051 - R	e-Sized\ 📉			
File:	1436_F_Sti		ar_looking_S.jp	g 🚽			
Date:: Code::		Photog:	R:	Fr:			
PHOTO Photo C	DS - B/W O	R NON-DIC	GITIZED Frame(s)	Date	Photographer	Caption	
MISCE	LLANEOU	S NOTES [АТА				
PERMI	T DATA]
Permit I	ssue Date	I	Number Type		Remarks		
09/07/18	391		0521 Build				

Permit Notes:				
BIBLIOGRAPHIC DATA				
Short Citation	Туре	Date	Remarks	
Bibliographic Notes:				
SIGNIFICANCE DATA				
Study Unit				
Code Criteria				

Date	Individual	Action
11/8/2010	Litowitz (DDL), Dana	Record Updated
11/8/2010	Litowitz (DDL), Dana	Record Created

ID Number: 1051-0137

BASICS DATA

ID Number	: 1051	-0137	Year Built:	1891	Da	ta Source:	Permit
Number	Extended	Street			Qua	d Type of Ad	dress
1438		F Street			NE	Current	
600		Tennessee /	Avenue		NE	Alternate	
Name(s)				Туре с	of Name)	
Dwelling 8	Store, 14	38 F Street, N	.E.	Comm	non		
TaxCode1	TaxCode	2 TaxCode3	Туре	Expla	in		
1051/0137			Square/Lot	Curre	ent		

STATUS/PURPOSE/USE DATA

Resource Type:	Building		Sta	atus Curren	t: Extant	
Desig. Status:	Historic		Qu	ality:		
Purpose:	Res/Commercial		Co	ndition:	Good	
Function/Use		Start	Source	Stop	Source	Explain
Residential/Con	nmercial	1891	Permit			Historic
Residential (Sin	gle-Family)					Current

CONSTRUCTION DATA

Construction Event	Start	Source	Stop	Source	Cost Source
Orig Construction	1891	Permit			1500 Permit
Construction Event	Asso	ciation		Associated	Name
Orig Construction	Build	er		Berger, Fre	d
Orig Construction	Owne	er		Berger, Fre	ed
Construction Notes:					
One of 12 dwellings cons	tructed from th	e same permi	t (#0521).		

PEOPLE/EVENTS DATA

Racial Segregation Status:

Surroundings:	Urban	Cro	ss Reference Notes	5:	
Streetscape:	Intact				
Relate to Othr Bldgs:	Row (1 of 10)				
Relate to Street:	Face on Setback Line				
Massing:	Row Building/Oriel				
Footprint:	Trapezoidal				
Number Stories:	2.5				
Bays Wide:	2				
Height:		Outbuilding	Туре	Contributing Status	
Width:	16				
Depth/Length:	46				
SqFt:					
Volume:					
Lot Width					
Lot Depth/Length:		Outbuilding	Notes:		
Lot SqFt:					
Acreage:					
Has Driveway:]				

STYLE/EXTERIOR DATA

Architectural Style(s)

Queen Anne

Italianate

Exterior & Architectural Notes:

October 2010: This two-story building was constructed in 1891 by owner/builder Fred Berger. The building is one of twelve similar rowhouses constructed from the same permit (#0521) and shows the influence of the Queen Anne and Italianate styles. Originally constructed as a store and residence, this corner building is now used as a single dwelling. Set on a solid brick foundation, the brick building is faced with ten-course. American-bond brick with dog-leg brick corners. The building has a full slate-shingled false mansard roof that creates a full third story on the building. The roof is ornamented with a molded metal cornice and brick dentils and is pierced by front-gabled wall dormers. The wood dormers each hold a 1/1. double-hung, vinvl-sash window. The main block is fenestrated with 1/1. double-hung, vinvlsash windows with concrete lug sills and segmental brick arches with pearls and drip molding. Double-leaf entries are located on both sides of the corner building. The entry on the south elevation has a multiple-light fanlight edged with drip molding. The double-leaf entry on the southeast elevation originally provided access to the store and held a doubleleaf door. It now contains a single-leaf entry and has been partially infilled with plywood. The entry is flanked by onelight/one-panel sidelights (boarded) and is capped by a large semicircular transom with a three-course segmental brick arches. A commercial storefront window spans the corner of the building on the first story. Slightly projecting from the main block, the large fixed windows are sheltered by a half-hipped corrugated metal roof. Oriels are located on the upper story of the building. The oriels have molded metal cornices and paneled spandrels above and below the 1/1, doublehung, vinyl-sash windows. The rear elevation was largely obscured from view. Visible were 1/1, double-hung, vinyl-sash windows with segmental brick arches.

Site Notes:

October 2010: This building is located northwest of the intersection of F Street, N.E. and Tennessee Avenue, N.E. The building sits on a grassy level lot enclosed with a metal fence. The building is set back approximately ten feet from the public concrete sidewalk.

NOTABLE FEATURES DATA

Component Feature

EXTERIOR MATERIALS DATA

Roof Component	Material	Color	Treatment	Source	
Wall Component	Material	Color	Treatment	Source	
Structure Component	Material	Feature		Source	

Window Location	Aperture Shape	Туре	Lights	Material
Door Location	Aperture Shape	Туре	Pamels	Material
Notable Interior Plar	n(s)		Notable Interior Feature(s)	
Interior Notes:				
	ESIGNATION DATA			
PLAN/SURVEY/D Neighborhood: (ESIGNATION DATA		Historic District(s)	
PLAN/SURVEY/D			Historic District(s) Designation Event(s)	
PLAN/SURVEY/D Neighborhood: (Subdivision: Ward/ANC: Zoning:				

PHOTOS - DIGITIZED

Caption:

Path:	C:\Users\CHRS\Documer Databases\Capitol Hill PI St\Database\Pictures\Squ	nase 1D - 1	
File:	600_Tennessee_Avenue_ W.JPG	_NE_facad	e_looking_
Date::	Photog:		
Code::		R:	Fr:

Caption:

Undisplayable Image Format

Undisplayable Image Format

Path: File:	C:\Users\CHRS\Documen Databases\Capitol Hill Ph St\Database\Pictures\Squ 600_Tennessee_Avenue_I W_2.JPG	ase 1D - 11 are 1051 -	Re-Sized\
Date::	Photog:		
Code::		R:	Fr:

Path:	C:\Users\CHRS\Documen Databases\Capitol Hill Ph St\Database\Pictures\Squ	ase 1D -	11 to 15th			
File:	600_Tennessee_Avenue_ JPG	NE_rear	_looking_SE.			
Date::	Photog:					
Code::		R:	Fr:			

PHOTOS - B/W OR NON-DIGITIZED

Photo Code	Roll	Frame(s)	Date	Photographer	Caption

MISCELLANEOUS NOTES DATA

Notes:		

PERMIT DATA

Permit Issue [Date	Number	Type		Remarks		
09/07/1891			Build				
Permit Notes:							
BIBLIOGRA	PHIC DATA						
Short Citation				Туре	Date	Remarks	
Bibliographic	Notes:						
SIGNIFICAN	ICE DATA						
Study Unit							
Code	Criteria						

Date	Individual	Action
11/8/2010	Litowitz (DDL), Dana	Record Updated
11/8/2010	Litowitz (DDL), Dana	Record Created

ID Number: 1051-0136

BASICS DATA

ID Numbe	er: 1051-	-0136	Year Built:	1891	Dat	ta Source:	Permit	
Number	Extended	Street			Quad	dType of Ad	dress	
602		Tennessee /	Avenue		NE	Current		
Name(s)				Type of	f Name			
Rowhous	e, 602 Tenn	essee Avenu	e, N.E.	Comm	on			
TaxCode1	TaxCode2	2 TaxCode3	Туре	Explai	n			
1051/013	6		Square/Lot	Curre	nt			

STATUS/PURPOSE/USE DATA

Resource Type:	Building		Sta	atus Currer	nt: Extant	
Desig. Status:	Historic		Qu	ality:		
Purpose:	Rowhouse		Co	ndition:	Good	
Function/Use		Start	Source	Stop	Source	Explain
Residential (Sin	gle-Family)	1891	Permit			Historic/Current

CONSTRUCTION DATA

Construction Event	Start	Source	Stop	Source	Cost Source	
Orig Construction	1891	Permit			1500 Permit	
Construction Event	Asso	ciation		Associated	Name	
Orig Construction	Build	er		Berger, Fre	ed	
Orig Construction	Owne	Owner Berger, Fred		d		
Construction Notes:						
One of 12 dwellings const	ructed from th	e same permit	: (#0521).			

PEOPLE/EVENTS DATA

Racial Segregation Status:

Surroundings:	Urban	Cross Reference I	Notes:
Streetscape:	Intact		
Relate to Othr Bldgs	s: Row (1 of 10)		
Relate to Street:	Face on Setback Line		
Massing:	Row Bldg (Rect. Bay)		
Footprint:	L-Shaped		
Number Stories:	2		
Bays Wide:	2	<u> </u>	
Height:		Outbuilding Type	Contributing Status
Width:	16		
Depth/Length:	46		
SqFt:			
Volume:			
Lot Width			
Lot Depth/Length:		Outbuilding Notes:	
Lot SqFt:			
Acreage:			
Has Driveway:			

Architectural Style(s)

Queen Anne Italianate

Exterior & Architectural Notes:

October 2010: This two-story, two -bay rowhouse was constructed in 1891 by owner/builder Fred Berger. The building is one of twelve similar rowhouses constructed from the same permit (#0521) and shows the influence of the Queen Anne and Italianate styles. The dwelling consists of a rectangular main block with a two-story ell on the rear (northwest) elevation and a two-story, one-bay projecting rectangular bay on the façade (southeast elevation). Set on a solid brick foundation, the building is constructed of seven-course, American-bond brick and is faced with stretcher-bond brick on the façade. The building has a sloping roof ornamented with a molded metal cornice and brick corbeling. Fenestration consists of 1/1, double-hung, vinyl-sash windows with concrete lug sills and segmental brick arches with pearls and drip molding. Two-course brick stringcourses serve as continuous sills on the first and second stories, and the water table is ornamented with a three-course string. The single-leaf entry has a one-light transom and a segmental brick arch with pearls and drip molding. The two-story ell on the rear elevation is constructed of seven-course, American-bond brick. An interior brick chimney that has been parged pierces the sloping roof of the ell. Openings on the ell have segmental arches. The first story was not visible from the right-of-way.

Site Notes:

October 2010: This rowhouse sits on the west side of the street on a grassy sloping lot enclosed with a metal fence. The building is set back approximately ten feet from the public concrete sidewalk. The back yard is enclosed with wood privacy fencing.

NOTABLE FEATURES DATA

Component

Feature

EXTERIOR MATERIALS DATA

Roof Component	Material	Color	Treatment	Source	
Wall Component	Material	Color	Treatment	Source	
Structure Component	Material	Feature		Source	
Materials Notes:					

WINDOW/DOOR/INTERIOR DATA

Window Location	Aperture Shape	Туре	Lights	Material	
Door Location	Aperture Shape	Туре	Pamels	Material	
Notable Interior P	lan(s)		Notable Interior Feature(s)		
Interior Notes:					
PLAN/SURVEY	/DESIGNATION DATA				
Neighborhood: Subdivision: Ward/ANC:	Capitol Hill		Historic District(s)		
Zoning: Contributing:			Designation Event(s)		

Tuesday, June 25, 2013

Capitol Hill - Phase 1D

Level(s) of Investigation

Permit Research Reconnaissance Survey

PHOTOS - DIGITIZED

Caption:

Path:	Databas	s\CHRS\Docun es\Capitol Hill base\Pictures\\$	Phase 1D - 1				
File:		inessee_Aven					
Date::		Photog:					
Code::		g.	R:	Fr:			
Caption	:						
Path:	Databas	s\CHRS\Docun es\Capitol Hill base\Pictures\\$	Phase 1D - 1				
File:	602_Ten NW.JPG	inessee_Aveni	ue_NE_facad	e_looking_			
Date::		Photog:					
Code::			R:	Fr:			
Caption	:						
Path:	Databas	s\CHRS\Docun es\Capitol Hill base\Pictures\\$	Phase 1D - 1				
File:		inessee_Aven	-				
Date::		Photog:					
Code::			R:	Fr:			
РНОТС	DS - B/W	OR NON-DIC	GITIZED				
Photo C	ode	Roll	Frame(s)	Date	Photographer	Caption	
MISCE		OUS NOTES [ΔΤΔ				
MIGCE							
Notes:							

PERMIT DATA

Permit Issue Date	Number Type	Remarks
09/07/1891	0521 Build	

Permit Notes:					
BIBLIOGRAPHIC	: DATA				
Short Citation		Туре	Date	Remarks	
Bibliographic Notes	:				
SIGNIFICANCE I	ΟΑΤΑ				
Study Unit					
Code Crit	eria				

Date	Individual	Action
11/8/2010	Litowitz (DDL), Dana	Record Updated
11/8/2010	Litowitz (DDL), Dana	Record Created

ID Number: 1051-0135

BASICS DATA

ID Numbe	r: 1051-	0135	Year Built:	1891	Data Source:	Permit
Number	Extended	Street			Quad Type of Ad	dress
604		Tennessee A	Avenue		NE Current	
Name(s)				Туре с	f Name	
Rowhous	e, 604 Tenn	essee Avenue	ə, N.E.	Comm	ion	
TaxCode1	TaxCode2	2 TaxCode3	Туре	Expla	in	
1051/0135			Square/Lot	Curre	nt	

STATUS/PURPOSE/USE DATA

Resource Type:	Building		Sta	atus Currer	nt: Extant	
Desig. Status:	Historic		Qu	ality:		
Purpose:	Rowhouse		Co	ndition:	Poor	
Function/Use		Start	Source	Stop	Source	Explain
Residential (Sin	gle-Family)	1891	Permit			Historic/Current

CONSTRUCTION DATA

Construction Event	Start	Source	Stop	Source	Cost Source	
Orig Construction	1891	Permit			1500 Permit	
Construction Event	Asso	ciation		Associated	Name	
Orig Construction	Build	er		Berger, Fre	ed	
Orig Construction	Owne	er		Berger, Fre	ed	
Construction Notes:						
One of 12 dwellings cons	tructed from th	e same permit	t (#0521).			

PEOPLE/EVENTS DATA

Racial Segregation Status:

Surroundings:	Urban	Cross Reference No	otes:
Streetscape:	Intact		
Relate to Othr Bldgs:	Row (1 of 10)		
Relate to Street:	Face on Setback Line		
Massing:	Row Bldg (Rect. Bay)		
Footprint:	Rectangular		
Number Stories:	2 plus basement		
Bays Wide:	2		
Height:		Outbuilding Type	Contributing Status
Width:	16		
Depth/Length:	46		
SqFt:			
Volume:			
Lot Width			
Lot Depth/Length:		Outbuilding Notes:	
Lot SqFt:			
Acreage:			
Has Driveway:]		

Architectural Style(s)

Queen Anne Italianate

Exterior & Architectural Notes:

October 2010: This two-story, two-bay rowhouse was constructed in 1891 by owner/builder Fred Berger. The building is one of twelve similar rowhouses constructed from the same permit (#0521) and shows the influence of the Queen Anne and Italianate styles. The dwelling consists of a rectangular main block with a two-story ell on the rear (northwest) elevation and a two-story, one-bay projecting rectangular bay on the façade (southeast elevation). Set on a solid brick foundation, the building is constructed of seven-course, American-bond brick and is faced with stretcher-bond brick on the façade. The building has a sloping roof ornamented with a molded metal cornice and brick corbeling. Fenestration consists of 1/1, double-hung, wood-sash windows with concrete lug sills and segmental brick arches with pearls and drip molding. Two-course brick stringcourses serve as continuous sills on the first and second stories, and the water table is ornamented with a three-course string. The single-leaf entry has a one-light transom and a segmental brick arch with pearls and drip molding. Basement-level openings hold one-light wood windows. The two-story ell on the rear elevation is fenestrated with 4/4 and 6/6, double-hung, wood-sash windows with segmental brick arches and single-leaf entries. The first story was not visible from the right-of-way. A wood deck with a square-post balustrade is located off the second story.

Site Notes:

October 2010: This rowhouse sits on the west side of the street on a grassy sloping lot enclosed with a metal fence. The building is set back approximately ten feet from the public concrete sidewalk. The back yard is enclosed with wood privacy fencing.

NOTABLE FEATURES DATA

Component

Feature

EXTERIOR MATERIALS DATA

Roof Component	Material	Color	Treatment	Source	
Wall Component	Material	Color	Treatment	Source	
Structure Component	Material	Feature		Source	
Materials Notes:					

	NINTERIOR DATA				
Window Location	Aperture Shape	Туре	Lights	Material	
Door Location	Aperture Shape	Туре	Pamels	Material	
Notable Interior Pl	an(s)		Notable Interior Feature(s)		
Interior Notes:					
PLAN/SURVEY	/DESIGNATION DATA				
Neighborhood: Subdivision: Ward/ANC:	Capitol Hill		Historic District(s)		
Zoning:			Designation Event(s)		

Tuesday, June 25, 2013

Contributing:

Survey(s)

Capitol Hill - Phase 1D

Level(s) of Investigation

Permit Research Reconnaissance Survey

PHOTOS - DIGITIZED

Caption:

Path:	Databases		nents\CHRS Phase 1D - 1 [°] Square 1051 -			
File:			ue_NE_facade			
Date::		Photog:				
Code::			R:	Fr:		
Caption	:					
					Undispla	yable Image Format
Path:	Databases		nents\CHRS Phase 1D - 1 Square 1051 -			
File:	604_Tenne W.JPG	essee_Avenu	ue_NE_facade	e_looking_		
Date::		Photog:	5	_		
Code::			R:	Fr:		
Path:	Databases		nents\CHRS Phase 1D - 1 Square 1051 -		Undispla	ayable Image Format
File:			ue_NE_rear_le			
Date::		Photog:				
Code::			R:	Fr:		
РНОТС	OS - B/W O	R NON-DIG	GITIZED			
Photo C	ode	Roll	Frame(s)	Date	Photographer	Caption
MISCE		S NOTES D	DATA			
Notes:						
PERMI	IT DATA					
Permit I	ssue Date	1	Number Type		Remarks	

09/07/1891		0521	Build					
Permit Notes:								
BIBLIOGRA	PHIC DATA							
Short Citation				Туре	Date	Remarks		
Bibliographic	Notes:							
SIGNIFICAN	NCE DATA							
Study Unit								
Code	Criteria						-	

Date	Individual	Action
11/8/2010	Litowitz (DDL), Dana	Record Updated
11/8/2010	Litowitz (DDL), Dana	Record Created

ID Number: 1051-0134

BASICS DATA

ID Numbe	er: 1051-	0134	Year Built:	1891	Da	ta Source:	Permit	
Number	Extended	Street			Quad	d Type of Ad	dress	
606		Tennessee A	Avenue		NE	Current		
Name(s)				Type of	Name	•		
Rowhous	se, 606 Tenn	essee Avenu	e, N.E.	Commo	on			
TaxCode	TaxCode2	2 TaxCode3	Туре	Explair	۱			
1051/013	4		Square/Lot	Currer	nt			

STATUS/PURPOSE/USE DATA

Resource Type: Building Desig. Status: Historic				atus Currer ality:	nt: Extant	
Purpose:	Rowhouse			ndition:	Good	
Function/Use		Start	Source	Stop	Source	Explain
Residential (Sin	gle-Family)	1891	Permit			Historic/Current

CONSTRUCTION DATA

Construction Event	Start	Source	Stop	Source	Cost Source	
Orig Construction	1891	Permit			1500 Permit	
Construction Event	Asso	ciation		Associated	Name	
Orig Construction	Builder		Berger, Fred			
Orig Construction	Owner			Berger, Fred		
Construction Notes:						
One of 12 dwellings const	ructed from th	e same permit	: (#0521).			

PEOPLE/EVENTS DATA

Racial Segregation Status:

Surroundings:	Urban	Cross Reference N	otes:
Streetscape:	Intact		
Relate to Othr Bldgs:	Row (1 of 10)		
Relate to Street:	Face on Setback Line		
Massing:	Row Bldg (Rect. Bay)		
Footprint:	L-Shaped		
Number Stories:	2 plus basement		
Bays Wide:	2	L	
Height:		Outbuilding Type	Contributing Status
Width:	16		
Depth/Length:	46		
SqFt:			
Volume:			
Lot Width			
Lot Depth/Length:		Outbuilding Notes:	
Lot SqFt:			
Acreage:			
Has Driveway:]		

Architectural Style(s)

Queen Anne Italianate

Exterior & Architectural Notes:

October 2010: This two-story, two-bay rowhouse was constructed in 1891 by owner/builder Fred Berger. The building is one of twelve similar rowhouses constructed from the same permit (#0521) and shows the influence of the Queen Anne and Italianate styles. The dwelling consists of a rectangular main block with a two-story ell on the rear (northwest) elevation and a two-story, one-bay projecting rectangular bay on the facade (southeast elevation). Set on a solid brick foundation, the building is constructed of seven-course, American-bond brick and is faced with stretcher-bond brick on the facade. The building has a sloping roof ornamented with a molded metal cornice and brick corbeling. Fenestration consists of 1/1, double-hung, vinyl-sash windows with concrete lug sills and segmental brick arches with pearls and drip molding. Two-course brick stringcourses serve as continuous sills on the first and second stories, and the water table is ornamented with a three-course string. The single-leaf entry has a one-light transom and a segmental brick arch with pearls and drip molding. Basement-level openings hold one-light vinyl awning windows. The two-story ell on the rear elevation is fenestrated with 1/1, double-hung, vinyl-sash windows with segmental brick arches and metal-clad sills. Several window openings have been infilled. A one-story, one-bay addition is located on the rear of the ell. The woodframe structure is clad with vinyl siding and has a shed roof covered with metal sheeting. It is fenestrated with 1/1, double-hung, vinyl-sash windows.

Site Notes:

I

1

> Ward/ANC: Zoning

October 2010: This rowhouse sits on the west side of the street on a grassy sloping lot enclosed with a metal fence. The building is set back approximately ten feet from the public concrete sidewalk. The back yard is enclosed with wood privacy fencing.

NOTABLE FEATURES DATA

Component	Feat	ure				
EXTERIOR MATER	RIALS DATA					
Roof Component	Material	Color	Treatment	Source		
Wall Component	Material	Color	Treatment	Source		
Structure Component	Material	Feature		Source		
Materials Notes:						
WINDOW/DOOR/IN	ITERIOR DATA					
Window Location	Aperture Shape	Туре	L	ights	Material	
Door Location	Aperture Shape	Туре	F	Pamels	Material	
Notable Interior Plan(s	5)		Notable Interior	Feature(s)		
Interior Notes:						
PLAN/SURVEY/DE	SIGNATION DATA					
Neighborhood: Ca Subdivision:	apitol Hill		Historic District(s)		

Decignation Event(c)

Tuesday, June 25, 2013

∠oning. Contributing:

Survey(s)

Capitol Hill - Phase 1D

บะราฐเาลแบบ ะงะแแรง

Level(s) of Investigation

Permit Research Reconnaissance Survey

PHOTOS - DIGITIZED

Caption:

Path:	C:\Users\CHRS\Documents\CHRS Databases\Capitol Hill Phase 1D - 11 to 15th						
	St/Database/Pictures/Square 1051 - Re-Sized/						
File:	606_Tennessee_Avenue_NE_facade_looking_ N.jpg						
Date::	Photog:						
Code::	R: Fr:						
Path:	C:\Users\CHRS\Documents\CHRS						
1 au1.	Databases\Capitol Hill Phase 1D - 11 to 15th St\Database\Pictures\Square 1051 - Re-Sized\						
File:	606_Tennessee_Avenue_NE_facade_looking_						

	W.JPG			
Date::		Photog:		
Code::	:		R:	Fr:

Caption:

Path:	C:\Users\CHRS\Documents\CHRS Databases\Capitol Hill Phase 1D - 11 to 15th St\Database\Pictures\Square 1051 - Re-Sized\					
File:	606_Tennessee_Avenu jpg	e_NE_rea	r_looking_SE.			
Date::	Photog:					
Code::		R:	Fr:			

PHOTOS - B/W OR NON-DIGITIZED	N-DIGITIZED
-------------------------------	-------------

Photo Code	Roll	Frame(s)	Date	Photographer	Caption

MISCELLANEOUS NOTES DATA

Notes:

PERMIT DATA

09/07/1891	051					
	034	21 Build				
Permit Notes:						
BIBLIOGRAPH						
Short Citation			Туре	Date	Remarks	_
Bibliographic Not	es:					
SIGNIFICANCE	E DATA					
Study Unit						
Code C	riteria					

Date	Individual	Action
11/8/2010	Litowitz (DDL), Dana	Record Updated
11/8/2010	Litowitz (DDL), Dana	Record Created

ID Number: 1051-0130

BASICS DATA

ID Numbe	r: 1051-	0130	Year Built:	1891	Data S	Source:	Permit	
Number	Extended	Street			Quad Ty	vpe of Add	ress	
608		Tennessee /	Avenue		NE Cu	urrent		
Name(s)				Type of N	Name			
Single Dv	velling, 608	Tennessee A	venue, N.E.	Commor	า			
TaxCode1	TaxCode2	2 TaxCode3	Туре	Explain				
1051/0130)		Square/Lot	Current				

STATUS/PURPOSE/USE DATA

Resource Type:	Building Status Current: Extant					
Desig. Status:	Historic Quality:					
Purpose:	Residential					
Function/Use		Start	Source	Stop	Source	Explain
Residential (Sir	ngle-Family)	1891	Permit			Historic/Current

CONSTRUCTION DATA

Construction Event	Start	Source	Stop	Source	Cost Source	
Orig Construction	1891	Permit			1500 Permit	
Construction Event	Asso	ciation		Associated	Name	
Burger, Fred	Build	ler		Burger, Fre	ed	
Orig Construction	Arch	itect		Friebus, Th	eodore G.	
Orig Construction	Owne	er		Pabst, Will	iam	
Construction Notes:						
One of 10 dwellings cons	structed from th	e same permi	t (#1224).			

PEOPLE/EVENTS DATA

Racial Segregation Status:

SETTING/SHAPE/SIZE DATA

Surroundings:	Urban	Cross Reference	e Notes:
Streetscape:	Intact		
Relate to Othr Bldgs:	Attached		
Relate to Street:	Face on Setback Line		
Massing:	Row Bldg (Rect. Bay)		
Footprint:	L-Shaped		
Number Stories:	2 plus basement		
Bays Wide:	2		
Height:		Outbuilding Type	Contributing Status
Width:	16		
Depth/Length:	34		
SqFt:			
Volume:			
Lot Width			
Lot Depth/Length:		Outbuilding Notes:	
Lot SqFt:			
Acreage:			
Has Driveway:			

Tuesday, June 25, 2013

STYLE/EXTERIOR DATA

Architectural Style(s)

Queen Anne Italianate

Exterior & Architectural Notes:

October 2010: This two-story, two-bay rowhouse was constructed in 1891 by Fred Berger for owner William Pabst. The building is one of ten similar rowhouses designed by Theodore G. Friebus and constructed from the same permit (#1224). The dwelling shows the influence of the Queen Anne and Italianate styles and consists of a rectangular main block with a two-story ell on the rear (northwest) elevation and a two-story, one-bay projecting rectangular bay on the façade (southeast elevation). Set on a solid brick foundation, the building is constructed of seven-course, American-bond brick and is faced with stretcher-bond brick on the façade. The building has a sloping roof ornamented with a molded metal cornice and brick corbeling. Fenestration consists of 6/6, double-hung, wood-sash windows with concrete lug sills and segmental brick arches with pearls and drip molding. Two-course brick stringcourses serve as continuous sills on the first and second stories, and the water table is ornamented with a three-course string. The single-leaf entry has a one-light transom and a segmental brick arche with pearls and drip molding. Basement-level openings hold one-light vinyl awning windows with concrete lug sills. The two-story ell on the rear elevation is parged and is fenestrated with 1/1, double-hung, wood-sash windows with header-brick sills and segmental arches. First-story fenestration was not visible from the right-of-way.

Site Notes:

October 2010: This rowhouse sits on the west side of the street on a grassy sloping lot enclosed with a metal fence. The building is set back approximately ten feet from the public concrete sidewalk. The back yard is enclosed with wood privacy fencing and contains a gravel parking area.

NOTABLE FEATURES DATA

Component	Featu	ıre				
EXTERIOR MATE	RIALS DATA					
Roof Component	Material	Color	Treatment	Source		
Wall Component	Material	Color	Treatment	Source		
Structure Component	Material	Feature		Source		
Materials Notes:						
WINDOW/DOOR/II	NTERIOR DATA					
Window Location	Aperture Shape	Туре	Lig	hts	Material	
Door Location	Aperture Shape	Туре	Ра	mels	Material	
Notable Interior Plan(s)		Notable Interior Fe	eature(s)		
Interior Notes:						
PLAN/SURVEY/DE	SIGNATION DATA					
Neighborhood: Ca Subdivision: Ward/ANC:	apitol Hill		Historic District(s)			
Zanina.			Designation Front	·/~)		

Tuesday, June 25, 2013

∠oning: Contributing:

Survey(s)

Capitol Hill - Phase 1D

Designation Event(s)

Level(s) of Investigation

Permit Research Reconnaissance Survey

PHOTOS - DIGITIZED

Caption:

Path:	C:\Users\CHRS\Documents\CHRS Databases\Capitol Hill Phase 1D - 11 to 15th St\Database\Pictures\Square 1051 - Re-Sized\				
File:	608_Te NW.JF	ennessee_Avenu G	e_NE_faca	ade_looking_	
Date::		Photog:			
Code::			R:	Fr:	
Caption:					

Path:	C:\Users\CHRS\Documents\CHRS Databases\Capitol Hill Phase 1D - 11 to 15th St\Database\Pictures\Square 1051 - Re-Sized\
File:	608_Tennessee_Avenue_NE_facade_looking_ W.JPG
Date::	Photog:
Code::	R: Fr:

Caption:

Path:	C:\Users\CHRS\Document Databases\Capitol Hill Pha St\Database\Pictures\Squa	ase 1D -	11 to 15th		
File:	608_Tennessee_Avenue_I JPG	NE_rear_	looking_SE.		
Date::	Photog:				
Code::		R:	Fr:		

DHOTOS -	B/W OR NON-DIGITIZED	
PHU103-		

	Photo Code	Roll	Frame(s)	Date	Photographer	Caption
--	------------	------	----------	------	--------------	---------

MISCELLANEOUS NOTES DATA

Notes:

PERMIT DATA

Permit Issue Date	Number	Туре		Remarks				
12/08/1891	1224	Build						
Permit Notes:]	
BIBLIOGRAPHIC D	ATA							
Short Citation			Туре	Date	Remarks			
Bibliographic Notes:								
SIGNIFICANCE DAT	ГА							
Study Unit								
Code Criteria	I					_		

Date	Individual	Action
11/8/2010	Litowitz (DDL), Dana	Record Updated
11/8/2010	Litowitz (DDL), Dana	Record Created

ID Number: 1051-0129

BASICS DATA

ID Number	n 1051-	0129	Year Built:	1891	Da	ta Source:	Permit
Number	Extended	Street			Qua	d Type of Ad	dress
610		Tennessee /	Avenue		NE	Current	
Name(s)				Type of	Name)	
Single Dw	elling, 610	Tennessee A	venue, N.E.	Comm	on		
TaxCode1	TaxCode2	TaxCode3	Туре	Explair	า		
1051/0129			Square/Lot	Curre	nt		

STATUS/PURPOSE/USE DATA

Resource Type: Building Desig. Status: Historic				Status Current: Extant Quality:			
Purpose:	Residential						
r alpeee.	Residential				Good		
Function/Use		Start	Source	Stop	Source	Explain	
Residential (Sin	gle-Family)	1891	Permit			Historic	
Residential (Mu	lti-Family)					Current	

CONSTRUCTION DATA

Construction Event	Start	Source	Stop	Source	Cost Source
Orig Construction	1891	Permit			1500 Permit
Construction Event	Asso	ciation	Associated Name		
Orig Construction	Architect			Burger, Fred	
Orig Construction	Builder			Friebus, Theodore G.	
Orig Construction	Owne	er		Pabst, William	
Construction Notes:					
One of 10 dwellings const	ructed from th	e same permi	t (#1224) .		

PEOPLE/EVENTS DATA

Racial Segregation Status:

Surroundings:	Urban	Cross Refere	nce Notes:
Streetscape:	Intact		
Relate to Othr Bldgs:	Attached		
Relate to Street:	Face on Setback Line		
Massing:	Row Bldg (Rect. Bay)		
Footprint:	Rectangular		
Number Stories:	2 plus basement		
Bays Wide:	2		
Height:		Outbuilding Type	Contributing Status
Width:	16		
Depth/Length:	34		
SqFt:			
Volume:			
Lot Width			
Lot Depth/Length:		Outbuilding Notes:	
Lot SqFt:			
Acreage:			
Has Driveway:]		

STYLE/EXTERIOR DATA

Architectural Style(s)

Queen Anne

Italianate

Exterior & Architectural Notes:

October 2010: This two-story, two-bay rowhouse was constructed in 1891 by Fred Berger for owner William Pabst. The building is one of ten similar rowhouses designed by Theodore G. Friebus and constructed from the same permit (#1224). The dwelling shows the influence of the Queen Anne and Italianate styles and consists of a rectangular main block with a two-story ell on the rear (northwest) elevation and a two-story, one-bay projecting rectangular bay on the façade (southeast elevation). Originally designed as a single-family dwelling, the building is now used as a multiple dwelling with a basement-level apartment. Set on a solid brick foundation, the building is constructed of seven-course, American-bond brick and is faced with stretcher-bond brick on the façade. The building has a sloping roof ornamented with a molded metal cornice and brick corbeling. Fenestration consists of 1/1, double-hung, wood-sash windows with concrete lug sills and segmental brick arches with pearls and drip molding. Two-course brick stringcourses serve as continuous sills on the first and second stories, and the water table is ornamented with a three-course string. The single-leaf entry has a one-light transom and a segmental brick arch with pearls and drip molding. The basement-level opening holds a double-leaf French door. The two-story ell on the rear elevation has been refaced with stretcher-bond brick. It is fenestrated with 1/1, double-hung, vinyl-sash windows and single-leaf doors, all with soldier-brick lintels. A one-story, one-bay addition is located on the rear of the ell and was added post-1960. The concrete-block addition is faced with stretcher word deck.

Site Notes:

October 2010: This rowhouse sits on the west side of the street on a grassy sloping lot. The building is set back approximately ten feet from the public concrete sidewalk. The back yard is enclosed with wood privacy fencing.

NOTABLE FEATURES DATA

Component	Fea	ture			
EXTERIOR MATERIA	LS DATA				
Roof Component	Material	Color	Treatment	Source	
Wall Component	Material	Color	Treatment	Source	
Structure Component	Material	Feature		Source	
Materials Notes:					

WINDOW/DOOR	/INTERIOR DATA				
Window Location	Aperture Shape	Туре	Lights	Material	
Door Location	Aperture Shape	Туре	Pamels	Material	
Notable Interior Pla	an(s)		Notable Interior Feature(s)		
Interior Notes:					
PLAN/SURVEY/	DESIGNATION DATA				
•	Capitol Hill		Historic District(s)		
Subdivision: Ward/ANC: Zoning:			Designation Event(s)		
Contributing:					
Survey(s)			Level(s) of Investigation		
Capitol Hill - Phas	e 1D		Permit Research		
			Reconnaissance Survey		

PHOTOS - DIGITIZED

Caption:

Path:	C:\Users\CHRS\Document Databases\Capitol Hill Pha St\Database\Pictures\Squa	ase 1D -	11 to 15th
File:	610_Tennessee_Avenue_N.jpg	NE_faca	de_looking_
Date::	Photog:		
Code::		R:	Fr:

Caption:

Path:	C:\Users\CHRS\Document Databases\Capitol Hill Pha St\Database\Pictures\Squa	ase 1D - 1	
File:	610_Tennessee_Avenue_I NW.JPG	NE_facade	e_looking_
Date::	Photog:		
Code::		R:	Fr:

Path:	C:\Users\CH Databases\(St\Database	Capitol Hill	Phase 1 Square 1	ID - 11 te 051 - Re	e-Sized\					
File:	610_Tennes jpg	see_Aven	ue_NE_r	ear_loo	king_SE.					
Date::		Photog:								
Code::			R:		Fr:					
РНОТС	DS - B/W OF		GITIZED)					 	
Photo C	ode	Roll	Fram	e(s)	Date	Photo	grapher	Caption		
MISCE	LLANEOUS	NOTES I	DATA							
Notes:										
PERMI	T DATA								 	
	ssue Date		Number	Туре		Remarks				
12/08/18	391		1224	Build						
Permit N	Notes:]	
BIBLIC	GRAPHIC I	ΔΑΤΑ								
Short C	tation				Туре	Date	Remarks			
Bibliogra	aphic Notes:]	
SIGNIF		TA								
Study U	nit									
Code	Criter	a								

Date	Individual	Action
11/8/2010	Litowitz (DDL), Dana	Record Updated
11/8/2010	Litowitz (DDL), Dana	Record Created

ID Number: 1051-0163

BASICS DATA

ID Numbe	r: 1051-	0163	Year Built:	1890 Da	ata Source:	Permit
Number	Extended	Street		Qua	d Type of Add	dress
612		Tennessee A	Avenue	NE	Current	
Name(s)				Type of Name	Э	
Single Dw	elling, 612	Tennessee A	venue, N.E.	Common		
TaxCode1	TaxCode2	2 TaxCode3	Туре	Explain		
1051/0163	5		Square/Lot	Current		

STATUS/PURPOSE/USE DATA

Resource Type:	Building		Sta	atus Currer	nt: Extant		
Desig. Status:	Historic		Qu	ality:			
Purpose:	Residential		Co	ndition:	Good		
Function/Use		Start	Source	Stop	Source	Explain	
Residential (Sin	gle-Family)	1890	Permit			Historic/Current	-

CONSTRUCTION DATA

Construction Event	Start	Source	Stop	Source	Cost Source		
Orig Construction	1890	Permit			2500 Permit		
Construction Event	Asso	ciation Associated Name		Associated Name			
Orig Construction	Builder		Waldron, Robert		obert		
Orig Construction	Owner			Waldron, R	obert		
Construction Notes:							
One of five dwellings cons	structed form t	he same perm	it (#0463).				

PEOPLE/EVENTS DATA

Racial Segregation Status:

Surroundings:	Urban	Cross Reference N	lotes:
Streetscape:	Intact		
Relate to Othr Bldgs:	Attached		
Relate to Street:	Face on Setback Line		
Massing:	Row Bldg (Rect. Bay)		
Footprint:	L-Shaped		
Number Stories:	2 plus basement		
Bays Wide:	2	L	
Height:		Outbuilding Type	Contributing Status
Width:	16		
Depth/Length:	30		
SqFt:			
Volume:			
Lot Width			
Lot Depth/Length:		Outbuilding Notes:	
Lot SqFt:			
Acreage:			
Has Driveway:]		

Architectural Style(s)

Queen Anne

Romanesque (Richardsonian)

Exterior & Architectural Notes:

October 2010: This two-story, two-bay rowhouse was constructed in 1890 by owner/builder Robert Waldron. The building is one of five similar rowhouses constructed from the same permit (#0463). The dwelling shows the influence of the Queen Anne and Italianate styles and consists of a rectangular main block with a two-story ell on the rear (northwest) elevation and a two-story, one-bay projecting rectangular bay on the façade (southeast elevation). Set on a solid brick foundation, the building is constructed of seven-course, American-bond brick and is faced with stretcher-bond brick on the façade. The building has a sloping roof ornamented with a molded metal cornice and brick corbeling. Fenestration consists of 1/1, double-hung, vinyl-sash windows with concrete lug sills and segmental brick arches with pearls and drip molding. Two-course brick stringcourses serve as continuous sills on the first and segmental brick arch with pearls and drip molding. Basement-level openings hold one-light vinyl awning windows with concrete lug sills and segmental brick archet with pearls and lintels. The two-story ell on the rear elevation is parged and is fenestrated with 1/1, double-hung, vinyl-sash windows with segmental arches and a single-leaf entry.

Site Notes:

October 2010: This rowhouse sits on the west side of the street on a grassy sloping lot enclosed with a metal fence. The building is set back approximately ten feet from the public concrete sidewalk. The back yard is enclosed with wood privacy fencing.

NOTABLE FEATURES DATA

Component

Feature

EXTERIOR MATERIALS DATA

Roof Component	Material	Color	Treatment	Source	
Wall Component	Material	Color	Treatment	Source	
Structure Component	Material	Feature		Source	
Materials Notes:					

WINDOW/DOOR/INTERIOR DATA

Window Location	Aperture Shape	Туре	Lights	Material	
Door Location	Aperture Shape	Туре	Pamels	Material	
Notable Interior PI	an(s)		Notable Interior Feature(s)		
Interior Notes:					
PLAN/SURVEY	/DESIGNATION DATA				
Neighborhood:	Capitol Hill		Historic District(s)		
Subdivision:					
Ward/ANC:					
Zoning:			Designation Event(s)		
Contributing:					

Tuesday, June 25, 2013

Capitol Hill - Phase 1D

Level(s) of Investigation

Permit Research Reconnaissance Survey

PHOTOS - DIGITIZED

Caption:

Path:	Databas		nents\CHRS Phase 1D - 11 Square 1051 - F				
File:		nessee_Aven	ue_NE_facade				
Date::		Photog:					
Code::		-	R:	Fr:			
Caption	:						
Path:	Databas	<pre>S\CHRS\Docum es\Capitol Hill base\Pictures\S</pre>	nents\CHRS Phase 1D - 11 Square 1051 - F	to 15th Re-Sized\			
File:			ue_NE_facade_				
Date::		Photog:					
Code::			R:	Fr:			
Caption	:						
Path:	Databas		nents\CHRS Phase 1D - 11 Square 1051 - F				
File:	612_Ten JPG	nessee_Aven	ue_NE_rear_lo	oking_SE.			
Date::		Photog:					
Code::			R:	Fr:			
рното	DS - B/W	OR NON-DIC	GITIZED				
Photo C	ode	Roll	Frame(s)	Date	Photographer	Caption	
					,	·	
MISCE	LLANEO	US NOTES [DATA				
Notes:							

PERMIT DATA

Permit Issue Date	Number Type	Remarks
08/26/1890	0463 Build	

Permit Notes:					
BIBLIOGRAPHIC	: DATA				
Short Citation		Туре	Date	Remarks	
Bibliographic Notes	:				
SIGNIFICANCE I	ΟΑΤΑ				
Study Unit					
Code Crit	eria				

Date	Individual	Action
11/8/2010	Litowitz (DDL), Dana	Record Updated
11/8/2010	Litowitz (DDL), Dana	Record Created

ID Number: 1051-0162

BASICS DATA

ID Numbe	er: 1051	0162	Year Built:	1891	Da	ta Source:	Permit
Number	Extended	Street			Qua	d Type of Ad	dress
614	-614.5	Tennessee /	Avenue		NE	Current	
614		Tennessee /	Avenue		NE	Historic	
Name(s)				Туре о	f Name	e	
Rowhous	se, 614 Tenn	essee Avenu	e, N.E.	Comm	on		
TaxCode1	TaxCode2	2 TaxCode3	Туре	Explai	n		
1051/016	2		Square/Lot	Curre	nt		

STATUS/PURPOSE/USE DATA

Resource Type:	Building		Sta	tus Curre	nt: Extant	
Desig. Status:	Historic		Qu	ality:		
Purpose:	Rowhouse		Co	ndition:	Good	
Function/Use		Start	Source	Stop	Source	Explain
Commercial		ca. 1928	Sanborn M	Λ		Historic
Religious		ca. 1904	Sanborn M	Л		Historic
Residential (Sir	ngle-Family)	1891	Permit			Original
Residential (Mu	ılti-Family)					Current

CONSTRUCTION DATA

Construction Event	Start	Source	Stop	Source	Cost Source
Orig Construction	1891	Permit			1600 Permit
Construction Event	Asso	ciation		Associated	Name
Orig Construction	Archi	tect		Friebus, Th	neodore G.
Orig Construction	Build	er		Burger, Fre	ed
Orig Construction	Owne	er		Pabst, Will	iam
Construction Notes:					

One of 10 dwellings constructed from the same permit (#1224).

PEOPLE/EVENTS DATA

Racial Segregation Status:

Surroundings:	Urban	Cros	s Reference Notes:		
Streetscape:	Intact				٦
Relate to Othr Bldgs:	Row (1 of 8)				
Relate to Street:	Face on Setback Line				
Massing:	Row Bldg (Rect. Bay)				
Footprint:	Triangular (irregular)				
Number Stories:	2.5				
Bays Wide:	3				
Height:		Outbuilding T	уре	Contributing Status	
Width:	16				_
Depth/Length:	34				
SqFt:					
Volume:					
Lot Width					
Lot Depth/Length:		Outbuilding N	lotes:		
Lot SqFt:					7
Acreage:					
Has Driveway:					

STYLE/EXTERIOR DATA

Architectural Style(s)

Queen Anne

Italianate

Exterior & Architectural Notes:

October 2010: This two-and-a-half-story, three-bay dwelling was constructed in 1891 by Fred Berger for owner William Pabst. The building is one of ten similar buildings designed by Theodore G. Friebus and constructed from the same permit (#1224). The dwelling shows the influence of the Queen Anne and Italianate styles and consists of a polygonal main block with a two-story projecting rectangular bay on the facade (southeast elevation). According to Sanborn Insurance maps, in 1904, the building was used as a mission. In 1928 and 1960, the building's use is documented as a store. The building is now used as a multiple dwelling. Set on a solid brick foundation, the brick building is parged on the facade. The building has a slate-shingled false mansard roof that obscures the sloping roof of the main block. The false mansard is pierced by pedimented metal wall dormers and is ornamented with a molded metal cornice with brick dentils. The dormers hold single and tripled 1/1, double-hung, vinyl-sash windows. Two interior brick chimneys with plain caps pierce the sloping roof of the building. Window openings on the main block and bay consist of 1/1, doublehung, vinyl sash. Openings on the main block have concrete lug sills and segmental brick arches with pearls and drip molding. A two-course brick stringcourse serves as a continuous sill on the second story. Two entries are located on the main block. The southernmost entry originally held a double-leaf door, but now holds a single-leaf door edged by a twolight sidelight. Both entries have semicircular blind transoms with semicircular gauged brick arches with drip molding. The first story of the projecting bay is parged and the second story has a paneled spandrel above and below the window openings.

Site Notes:

October 2010: This rowhouse sits on the west side of the street on a grassy sloping lot enclosed with a metal fence. The building is set back approximately ten feet from the public concrete sidewalk. The back yard is enclosed with wood privacy fencing.

NOTABLE FEATURES DATA

Component

Feature

EXTERIOR MATERIALS DATA

Roof Component	Material	Color	Treatment	Source	
Wall Component	Material	Color	Treatment	Source	
Structure Component	Material	Feature		Source	

Window Location	Aperture Shape	Туре	Lights	Material	
Door Location	Aperture Shape	Туре	Pamels	Material	
Notable Interior Plar	n(s)		Notable Interior Feature(s)		
Interior Notes:					
PLAN/SURVEY/D	ESIGNATION DATA				
	ESIGNATION DATA		Historic District(s)		
Neighborhood: G			Historic District(s)		
Neighborhood: (Subdivision: Ward/ANC: Zoning:			Historic District(s) Designation Event(s)		
Neighborhood: (Subdivision: Ward/ANC: Zoning:					
Neighborhood: (Subdivision: Ward/ANC: Zoning: Contributing:	Capitol Hill		Designation Event(s)		

PHOTOS - DIGITIZED

Caption:

Path:	C:\Users\CHRS\Documer Databases\Capitol Hill Pl St\Database\Pictures\Sq	nase 1D -	11 to 15th
File:	614_Tennessee_Avenue_ N.jpg	_NE_faca	de_looking_
Date:: Code::	Photog:	R:	Fr:

Caption:

Path:	C:\Users\CHRS\Documents\CHRS Databases\Capitol Hill Phase 1D - 11 to 15th St\Database\Pictures\Square 1051 - Re-Sized\					
File:	e: 614_Tennessee_Avenue_NE_facade_lo NW.JPG		ade_looking_			
Date::	Photog:					
Code::		R:	Fr:			

Path: File:	C:\Users\Cl Databases\ St\Database 614_Tennes	Capitol Hill e\Pictures\	Phase 11 Square 10	D - 11 to 151 - Re	-Sized\						
D /	JPG										
Date:: Code::		Photog:	R:	F	Fr:						
PHOTO	DS - B/W OF										
Photo C		Roll	Frame	(s)	Date	Photo	grapher		Caption		
MISCE		NOTES [ΟΑΤΑ								
Notes:]	
PERM	IT DATA										
Permit I	ssue Date		Number 1	Гуре		Remarks					
12/08/1	891		1224 B	Build							
Permit I	Notes:										
BIBLIC	OGRAPHIC	DATA									
Short C	itation				Туре	Date	Re	marks			_
Bibliogr	aphic Notes:									 	
SIGNI		ATA									
Study U	Init										
Code	Criter	ia									

Date	Individual	Action
11/8/2010	Litowitz (DDL), Dana	Record Updated
11/8/2010	Litowitz (DDL), Dana	Record Created

ID Number: 1051-0161

BASICS DATA

ID Number	r: 1051	-0161	Year Built:	1891	Da	ata Source:	Permit
Number	Extended	Street			Qua	d Type of Ad	dress
600		15th Street			NE	Current	
Name(s)				Type of	Name	9	
Rowhouse	e, 600 15th	Street, N.E.		Commo	n		
TaxCode1	TaxCode	2 TaxCode3	Туре	Explain			
1051/0161			Square/Lot	Curren	t		
STATUS		E/USE DATA					
314103/	FUNFUS	E/USE DATA	L				

Resource Type:	Building		Sta	tus Curre	nt: Extant	
Desig. Status:	Historic		Qu	ality:		
Purpose:	Rowhouse		Co	ndition:	Good	
Function/Use		Start	Source	Stop	Source	Explain
Residential (Sin	ngle-Family)	1891	Permit			Historic/Current

CONSTRUCTION DATA

Construction Event	Start	Source	Stop	Source	Cost Source	
Orig Construction	1891	Permit			1600 Permit	
Construction Event	Asso	ciation		Associated	Name	
Orig Construction	Archi	itect		Friebus, Th	neodore G.	
Orig Construction	Build	ler		Burger, Fred		
Orig Construction	Owne	er		Pabst, Will	iam	
Construction Notes:						
One of 10 dwellings const	ructed from th	e same permit	: (#1224).			

PEOPLE/EVENTS DATA

Racial Segregation Status:

SETTING/SHAPE/SIZE DATA

Surroundings: Urban	Cross Reference N	Notes:
Streetscape: Intact		
Relate to Othr Bldgs: Row (1 of 8)		
Relate to Street: Face on Setba	ick Line	
Massing: Row Bldg (Cir	cular Bay)	
Footprint: L-Shaped		
Number Stories: 2 plus ba	sement	
Bays Wide: 2		
Height:	Outbuilding Type	Contributing Status
Width: 16		
Depth/Length: 34		
SqFt:		
Volume:		
Lot Width		
Lot Depth/Length:	Outbuilding Notes:	
Lot SqFt:		
Acreage:		
Has Driveway:		

Architectural Style(s)

Queen Anne Italianate

Exterior & Architectural Notes:

October 2010: This two-story, two-bay rowhouse was constructed in 1891 by Fred Berger for owner William Pabst. The building is one of ten similar rowhouses designed by Theodore G. Friebus and constructed from the same permit (#1224). The dwelling shows the influence of the Queen Anne and Italianate styles and consists of a rectangular main block with a two-story ell on the rear (northwest) elevation and a two-story circular tower with an asphalt-shingled conical roof on the façade (southeast elevation). Set on a solid brick foundation, the brick building is faced with stretcher-bond brick on the façade. The building has a sloping roof ornamented with a molded metal cornice, sawtooth brick molding, and a checkerboard brick frieze. Window openings hold 1/1, double-hung, wood sash with concrete lug sills. The opening above the entry on the main block has a segmental brick arch with pearls and drip molding. The windows on the bay have rock-faced concrete lintels. Two-course brick stringcourses serve as continuous sills on the first and second stories, and the water table is ornamented with a three-course string. The single-leaf entry has a one-light transom and a segmental brick arch with pearls and drip molding. The basement-level openings hold two-light wood windows. The two-story ell on the rear elevation is fenestrated with 1/1, double-hung, vinyl-sash windows and a single-leaf door on the first story. Windows have concrete lug sills and all openings have segmentally arched brick lintels. An interior parged brick chimney with a plain cap pierces the sloping roof of the ell.

Site Notes:

October 2010: This rowhouse sits on the west side of the street on a grassy sloping lot enclosed with a metal fence. The building is set back approximately ten feet from the public concrete sidewalk. The back yard is enclosed with wood privacy fencing.

NOTABLE FEATURES DATA

Subdivision:

Feature

EXTERIOR MATERIALS DATA

Roof Component	Material	Color	Treatment	Source	
Wall Component	Material	Color	Treatment	Source	
Structure Component	Material	Feature		Source	
Materials Notes:					

WINDOW/DOOR/INTERIOR DATA

Window Location	Aperture Shape	Туре	Lights	Material	
Door Location	Aperture Shape	Туре	Pamels	Material	
Notable Interior Pla	an(s)		Notable Interior Feature(s)		
Interior Notes:					
PLAN/SURVEY/	DESIGNATION DATA				
Neighborhood:	Capitol Hill		Historic District(s)		

Ward/ANC [.]	
Tuesday, June 25, 2013	

Zoning: Contributing:

Survey(s)

Capitol Hill - Phase 1D

Designation Event(s)

Level(s) of Investigation

Permit Research Reconnaissance Survey

PHOTOS - DIGITIZED

					lle d'auto		F
Path:	Databases St\Databas	CHRS\Docum \Capitol Hill I se\Pictures\S	Phase 1D - 1 quare 1051 ·	- Re-Sized\	Undispla	yable Image	Format
File:	600_15th_	Street_NE_fa	cade_lookir	ng_SW.JPG			
Date::		Photog:	5	_			
Code::			R:	Fr:			
Captior	1:						
Path: File:	Databases St\Databas	CHRS\Docum \Capitol Hill I se\Pictures\S Street_NE_re	Phase 1D - 1 quare 1051 ·				
Date::		Photog:		<u></u>			
Code::		Thotog.	R:	Fr:			
Path: File:	Databases St\Databas	CHRS\Docum \Capitol Hill I se\Pictures\S Street_NE_fa	Phase 1D - 1 quare 1051 ·	- Re-Sized\			
Date::	26.350	Photog:					
Code::		Fhotog.	R:	Fr:			
-		R NON-DIG					
Photo (Jode	Roll	Frame(s)	Date	Photographer	Caption	
MISC	ELLANEOU	S NOTES D	ΑΤΑ				
Notes:							
PERM							
Permit	Issue Date	N	lumber Type	9	Remarks		
	Duc Duco						

12/08/1891		1224 Build				
Permit Notes	:					
BIBLIOGR	APHIC DATA					
Short Citatior	1		Туре	Date	Remarks	
Bibliographic	Notes:					
SIGNIFICA	NCE DATA					
Study Unit						
Code	Criteria					

Date	Individual	Action
11/16/2010	User (GU), Guest	Record Updated
11/8/2010	Litowitz (DDL), Dana	Record Updated
11/8/2010	Litowitz (DDL), Dana	Record Created

ID Number: 1051-0126

BASICS DATA

ID Number	r: 1051 -	0126	Year Built:	1891	Dat	ta Source:	Permi
Number	Extended	Street			Quad	d Type of Ad	dress
602		15th Street			NE	Current	
Name(s)				Type of	Name	•	
Rowhous	e, 602 15th	Street, N.E.		Commo	on		
TaxCode1	TaxCode2	2 TaxCode3	Туре	Explair	1		
1051/0126			Square/Lot	Curren	t		

STATUS/PURPOSE/USE DATA

Resource Type: Desig. Status:	Building Historic			atus Currer ality:	nt: Extant	
Purpose:	Rowhouse			ndition:	Good	
Function/Use		Start	Source	Stop	Source	Explain
Residential (Sin	ngle-Family)	1891	Permit			Historic/Current

CONSTRUCTION DATA

Construction Event	Start	Source	Stop	Source	Cost Source	
Orig Construction	1891	Permit			1600 Permit	
construction Event	Asso	ciation		Associated	Name	
rig Construction	Archi	tect		Friebus, Th	neodore G.	
rig Construction	Build	er		Burger, Fre	ed	
rig Construction	Owne	er		Pabst, Will	iam	
onstruction Notes:						
ne of 10 dwellings const	ructed from th	e same permit	t (#1224).			

PEOPLE/EVENTS DATA

Racial Segregation Status:

SETTING/SHAPE/SIZE DATA

Surroundings: Streetscape:	Urban Intact	Cross Referenc	e Notes:
Relate to Othr Bldgs			
Relate to Street:	Face on Setback Line		
Massing:	Row Bldg (Rect. Bay)		
Footprint:	L-Shaped		
Number Stories:	2 plus basement		
Bays Wide:	2	<u> </u>	
Height:		Outbuilding Type	Contributing Status
Width:	16		
Depth/Length:	34		
SqFt:			
Volume:			
Lot Width			
Lot Depth/Length:		Outbuilding Notes:	
Lot SqFt:			
Acreage:			
Has Driveway:	7		
, _	_	L	

Architectural Style(s)

Queen Anne Italianate

Exterior & Architectural Notes:

October 2010: This two-story, two-bay rowhouse was constructed in 1891 by Fred Berger for owner William Pabst. The building is one of ten similar rowhouses designed by Theodore G. Friebus and constructed from the same permit (#1224). The dwelling shows the influence of the Queen Anne and Italianate styles and consists of a rectangular main block with a two-story ell on the rear (west) elevation and a two-story projecting rectangular bay on the façade (east elevation). Set on a solid brick foundation, the brick building is faced with stretcher-bond brick on the façade. The building has a sloping roof ornamented with a molded metal cornice and brick corbeling. Fenestration consists of 6/6, double-hung, vinyl-sash windows with concrete lug sills and segmental brick arches with pearls and drip molding. Two-course brick stringcourses serve as continuous sills on the first and second stories, and the water table is ornamented with a three-course string. The single-leaf entry has a one-light transom and a segmental brick archet ug sills. The two-story ell on the rear elevation is parged and is fenestrated with a single-leaf door. An interior brick chimney that appears to be parged pierces the roof of the ell. A two-story proch is located on the rear of the ell. The first story is open and the second story is enclosed with concrete blocks and is parged. The porch is fenestrated with 1/1, double-hung, vinyl-sash windows and is supported by parged concrete-block posts.

Site Notes:

October 2010: This rowhouse sits on the west side of the street on a grassy sloping lot enclosed with a metal fence. The building is set back approximately ten feet from the public concrete sidewalk. The back yard is enclosed with wood privacy fencing.

NOTABLE FEATURES DATA

Comp	onent
------	-------

Feature

EXTERIOR MATERIALS DATA

Roof Component	Material	Color	Treatment	Source	
Wall Component	Material	Color	Treatment	Source	
Structure Component	Material	Feature		Source	
Materials Notes:					

WINDOW/DOOR/INTERIOR DATA

Window Location	Aperture Shape	Туре	Lights	Material	
Door Location	Aperture Shape	Туре	Pamels	Material	
Notable Interior Pla	n(s)		Notable Interior Feature(s)		
Interior Notes:					
PLAN/SURVEY/	DESIGNATION DATA				
Neighborhood:	Capitol Hill		Historic District(s)		

Subdivision: Ward/ANC: Tuesday, June 25, 2013 Zoning: Contributing:

Survey(s)

Capitol Hill - Phase 1D

Designation Event(s)

Level(s) of Investigation

Permit Research Reconnaissance Survey

PHOTOS - DIGITIZED

				Undispla	ayable Image Format
Path:	C:\Users\CHRS\Doo Databases\Capitol St\Database\Picture	Hill Phase 1D -	11 to 15th		
File:	602_15th_Street_N	-			
Date::	Photog				
Code::		R:	Fr:		
Caption	:				
Path:	C:\Users\CHRS\Doo Databases\Capitol	Hill Phase 1D -			
File:	602_15th_Street_N	E_facade_looki	ng_SW.JPG		
Date::	Photog				
Code::		R:	Fr:		
				Undical	wabla Imaga Format
Caption	C:\Users\CHRS\Dod Databases\Capitol	Hill Phase 1D -		Undispla	ayable Image Format
Caption Path:	C:\Users\CHRS\Doo Databases\Capitol St\Database\Picture	Hill Phase 1D - ⁻ es\Square 1051	- Re-Sized\	Undispla	ayable Image Format
Caption Path: File:	C:\Users\CHRS\Dod Databases\Capitol St\Database\Picture 602_15th_Street_N	Hill Phase 1D - es\Square 1051 E_rear_looking	- Re-Sized\	Undispla	ayable Image Format
Caption Path: File: Date::	C:\Users\CHRS\Doo Databases\Capitol St\Database\Picture	Hill Phase 1D es\Square 1051 E_rear_looking_ ::	- Re-Sized\ _E.JPG	Undispla	ayable Image Format
Caption Path: File: Date::	C:\Users\CHRS\Dod Databases\Capitol St\Database\Picture 602_15th_Street_N	Hill Phase 1D - es\Square 1051 E_rear_looking	- Re-Sized\	Undispla	ayable Image Format
Caption Path: File: Date:: Code::	C:\Users\CHRS\Dod Databases\Capitol St\Database\Picture 602_15th_Street_N	Hill Phase 1D - es\Square 1051 E_rear_looking : R:	- Re-Sized\ _E.JPG	Undispla	ayable Image Format
Caption Path: File: Date:: Code::	C:\Users\CHRS\Doo Databases\Capitol I St\Database\Picture 602_15th_Street_NI Photog	Hill Phase 1D - es\Square 1051 E_rear_looking : R:	- Re-Sized\ _E.JPG	Undispla	ayable Image Format
Caption Path: File: Date:: Code::	C:\Users\CHRS\Doo Databases\Capitol I St\Database\Picture 602_15th_Street_NI Photog	Hill Phase 1D es\Square 1051 E_rear_looking : R: DIGITIZED	- Re-Sized\ _E.JPG Fr:		
Caption Path: File: Date:: Code:: PHOT(Photo C	C:\Users\CHRS\Doo Databases\Capitol I St\Database\Picture 602_15th_Street_NI Photog	Hill Phase 1D - es\Square 1051 E_rear_looking : R: DIGITIZED Frame(s)	- Re-Sized\ _E.JPG Fr:		
Caption Path: File: Date:: Code:: PHOT(Photo C MISCE	C:\Users\CHRS\Dod Databases\Capitol St\Database\Picture 602_15th_Street_NI Photog OS - B/W OR NON- Code Roll	Hill Phase 1D - es\Square 1051 E_rear_looking : R: DIGITIZED Frame(s)	- Re-Sized\ _E.JPG Fr:		
Caption Path: File: Date:: Code:: PHOT(Photo C	C:\Users\CHRS\Dod Databases\Capitol St\Database\Picture 602_15th_Street_NI Photog OS - B/W OR NON- Code Roll	Hill Phase 1D - es\Square 1051 E_rear_looking : R: DIGITIZED Frame(s)	- Re-Sized\ _E.JPG Fr:		
Caption Path: File: Date:: Code:: PHOT(Photo C MISCE	C:\Users\CHRS\Dod Databases\Capitol St\Database\Picture 602_15th_Street_NI Photog OS - B/W OR NON- Code Roll	Hill Phase 1D - es\Square 1051 E_rear_looking : R: DIGITIZED Frame(s)	- Re-Sized\ _E.JPG Fr:		
Caption Path: File: Date:: Code:: Photo C Photo C MISCE Notes:	C:\Users\CHRS\Dod Databases\Capitol St\Database\Picture 602_15th_Street_NI Photog OS - B/W OR NON- Code Roll	Hill Phase 1D - es\Square 1051 E_rear_looking : R: DIGITIZED Frame(s)	- Re-Sized\ _E.JPG Fr:		
Caption Path: File: Date:: Code:: Photo C MISCE Notes: PERMI	C:\Users\CHRS\Dod Databases\Capitol St\Database\Picture 602_15th_Street_Ni Photog OS - B/W OR NON- Code Roll	Hill Phase 1D - es\Square 1051 E_rear_looking : R: DIGITIZED Frame(s)	- Re-Sized\ _E.JPG Fr: Date		

Permit Notes:				
BIBLIOGRAPHIC DATA				
Short Citation	Туре	Date	Remarks	
Bibliographic Notes:				
SIGNIFICANCE DATA				
Study Unit				
Code Criteria				

Date	Individual	Action
11/8/2010	Litowitz (DDL), Dana	Record Updated
11/8/2010	Litowitz (DDL), Dana	Record Created

ID Number: 1051-0125

BASICS DATA

ID Number:	1051-0	0125	Year Built:	1891	Data Source:	Permi
Number	Extended	Street			Quad Type of Ad	dress
604		15th Street			NE Current	
Name(s)				Туре	of Name	
Rowhouse	, 604 15th S	Street, N.E.		Comr	non	
TaxCode1	TaxCode2	TaxCode3	Туре	Expla	ain	
1051/0125			Square/Lot	Curr	ent	

STATUS/PURPOSE/USE DATA

Resource Type:	•				nt: Extant	
Desig. Status: Purpose:	Historic Rowhouse			ality: ndition:	Good	
Function/Use		Start	Source	Stop	Source	Explain
Residential (Sin	ngle-Family)	1891	Permit			Historic/Current

CONSTRUCTION DATA

Construction Event	Start	Source	Stop	Source	Cost Source	
Orig Construction	1891	Permit			1600 Permit	
Construction Event	Asso	ciation		Associated	Name	
Orig Construction	Arch	itect		Friebus, Th	eodore G.	
Orig Construction	Build	ler		Burger, Fre	d	
Orig Construction	Owne	er		Pabst, Will	am	
Construction Notes:						
One of 10 dwellings const	tructed from th	e same permit	t (#1224).			

PEOPLE/EVENTS DATA

Racial Segregation Status:

SETTING/SHAPE/SIZE DATA

Surroundings:	Urban	Cross Reference N	otes:
Streetscape:	Intact		
Relate to Othr Bldgs	[:] Row (1 of 8)		
Relate to Street:	Face on Setback Line		
Massing:	Row Bldg (Rect. Bay)		
Footprint:	L-Shaped		
Number Stories:	2 plus basement		
Bays Wide:	2		
Height:		Outbuilding Type	Contributing Status
Width:	16		
Depth/Length:	34		
SqFt:			
Volume:			
Lot Width			
Lot Depth/Length:		Outbuilding Notes:	
Lot SqFt:			
Acreage:			
Has Driveway:	7		
	_		

Architectural Style(s)

Queen Anne

Italianate

Exterior & Architectural Notes:

October 2010: This two-story, two-bay rowhouse was constructed in 1891 by Fred Berger for owner William Pabst. The building is one of ten similar rowhouses designed by Theodore G. Friebus and constructed from the same permit (#1224). The dwelling shows the influence of the Queen Anne and Italianate styles and consists of a rectangular main block with a two-story ell on the rear (west) elevation and a two-story projecting rectangular bay on the façade (east elevation). Set on a solid brick foundation, the brick building is faced with stretcher-bond brick on the façade. The building has a sloping roof ornamented with a molded metal cornice and brick corbeling. Fenestration consists of 1/1, double-hung, vinyl-sash windows with concrete lug sills and segmental brick arches with pearls and drip molding. Two-course brick stringcourses serve as continuous sills on the first and second stories, and the water table is ornamented with a three-course string. The single-leaf entry has a blind transom and a segmental brick arch with pearls and drip molding. Basement-level openings hold one-light wood windows with concrete lug sills. The two-story ell on the rear elevation is parged on the upper story. It is fenestrated with 1/1, double-hung, vinyl-sash windows with concrete lug sills and segmental arches. Fenestration of the first story was not visible from the alley.

Site Notes:

October 2010: This rowhouse sits on the west side of the street on a sloping lot enclosed with a metal fence. The building is set back approximately ten feet from the public concrete sidewalk. The back yard is enclosed with wood privacy fencing and is accessed by a paneled vinyl roll-up door.

NOTABLE FEATURES DATA

Component	Feature
oomponon	i catalo

EXTERIOR MATERIALS DATA

Roof Component	Material	Color	Treatment	Source	
Wall Component	Material	Color	Treatment	Source	
		F .		0	
Structure Component	Material	Feature		Source	
Materials Notes:					

WINDOW/DOOR/INTERIOR DATA

Window Location	Aperture Shape	Туре	Lights	Material	
Door Location	Aperture Shape	Туре	Pamels	Material	
Notable Interior Pl	lan(s)		Notable Interior Feature(s)		
Interior Notes:					
PLAN/SURVEY	DESIGNATION DATA				
Neighborhood:	Capitol Hill		Historic District(s)		
Subdivision: Ward/ANC:					
Zoning:			Designation Event(s)		

Contributing:

Survey(s)

Capitol Hill - Phase 1D

Level(s) of Investigation

Permit Research **Reconnaissance Survey**

PHOTOS - DIGITIZED

Caption:

Undisplayable Image Format

Path:	C:\Users\CHRS\Documents\CHRS
	Databases\Capitol Hill Phase 1D - 11 to 15th
	St\Database\Pictures\Square 1051 - Re-Sized\
File:	604_15th_Street_NE_facade_looking_NW.JPG
Date::	Photog:

Fr:

Code:: R:

Caption:

Undisplayable Image Format

Path:	C:\Users\CHRS\Docum Databases\Capitol Hill St\Database\Pictures\S	Phase 1D -	11 to 15th
File:	604_15th_Street_NE_fa	cade_looki	ing_SW.JPG
Date::	Photog:		
Code::		R:	Fr:

Path:	C:\Users\CH Databases\0 St\Database	Capitol Hill F	Phase '	D - 11 t				
File:	604_15th_S	treet_NE_re	ar_loo	king_NE	.jpg			
Date::		Photog:						
Code::			R:		Fr:			
РНОТО	OS - B/W OR	NON-DIG	ITIZED					
Photo C	Code	Roll	Fram	e(s)	Date	Photographer	Caption	
MISCE		NOTES D	ΑΤΑ					
Notes:								
PERM	IT DATA							
Permit I	ssue Date	N	umber	Туре		Remarks		
12/08/1	891		1224	Build				

Permit Note	es:				
BIBLIOGE	RAPHIC DATA				
Short Citati	on	Туре	Date	Remarks	
Bibliograph	ic Notes:				
SIGNIFIC	ANCE DATA]
Study Unit					
Code	Criteria				

Date	Individual	Action
11/8/2010	Litowitz (DDL), Dana	Record Updated
11/8/2010	Litowitz (DDL), Dana	Record Created

ID Number: 1051-0124

BASICS DATA

ID Number	° 1051-	0124	Year Built:	1891	Data Source:	Permit
Number	Extended	Street			Quad Type of Ad	dress
606		15th Street			NE Current	
Name(s)				Туре о	f Name	
Rowhouse, 606 15th Street, N.E.				Comm	on	
TaxCode1	TaxCode2	2 TaxCode3	Туре	Explai	n	
1051/0124			Square/Lot	Curre	nt	

STATUS/PURPOSE/USE DATA

Resource Type:	•				nt: Extant	
Desig. Status: Purpose:	Historic Rowhouse			ality: ndition:	Good	
Function/Use		Start	Source	Stop	Source	Explain
Residential (Sin	ngle-Family)	1891	Permit			Historic/Current

CONSTRUCTION DATA

Construction Event	Start	Source	Stop	Source	Cost Source	
Orig Construction	1891	Permit			1600 Permit	
Construction Event	Asso	ciation		Associated	Name	
Orig Construction	Archi	itect		Friebus, Th	neodore G.	
Orig Construction	Build	ler		Burger, Fre	ed	
Orig Construction	Owne	er		Pabst, Will	iam	
Construction Notes:						
One of 10 dwellings const	ructed from th	e same permit	: (#1224).			

PEOPLE/EVENTS DATA

Racial Segregation Status:

SETTING/SHAPE/SIZE DATA

Surroundings: Streetscape:	Urban Intact	Cross Reference N	lotes:
Relate to Street:	Face on Setback Line		
Massing:	Row Bldg (Rect. Bay)		
Footprint:	L-Shaped		
Number Stories:	2 plus basement		
Bays Wide:	2		
Height:		Outbuilding Type	Contributing Status
Width:	16		
Depth/Length:	34		
SqFt:			
Volume:			
Lot Width			
Lot Depth/Length:		Outbuilding Notes:	
Lot SqFt:			
Acreage:			
Has Driveway:			

Architectural Style(s)

Queen Anne

Italianate

Exterior & Architectural Notes:

October 2010: This two-story, two-bay rowhouse was constructed in 1891 by Fred Berger for owner William Pabst. The building is one of ten similar rowhouses designed by Theodore G. Friebus and constructed from the same permit (#1224). The dwelling shows the influence of the Queen Anne and Italianate styles and consists of a rectangular main block with a two-story ell on the rear (west) elevation and a two-story projecting rectangular bay on the façade (east elevation). Set on a solid brick foundation, the brick building is faced with stretcher-bond brick on the façade. The building has a sloping roof ornamented with a molded metal cornice and brick corbeling. Fenestration consists of 1/1, double-hung, vinyl-sash windows with concrete lug sills and segmental brick arches with pearls and drip molding. Two-course brick stringcourses serve as continuous sills on the first and second stories, and the water table is ornamented with a three-course string. The single-leaf entry has a one-light transom and a segmental brick arch with pearls and drip molding. Basement-level openings hold paired one-light vinyl sliding windows with concrete lug sills. The two-story ell on the rear elevation is fenestrated with 1/1, double-hung, vinyl-sash windows with concrete lug sills and a single-leaf entry with a one-light transom. All openings on the ell have two-course segmental brick arches.

Site Notes:

October 2010: This rowhouse sits on the west side of the street on a sloping lot enclosed with a metal fence. The building is set back approximately ten feet from the public concrete sidewalk. The back yard contains a grassy parking area and a wood deck.

NOTABLE FEATURES DATA

Component

Feature

EXTERIOR MATERIALS DATA

Roof Component	Material	Color	Treatment	Source
Wall Component	Material	Color	Treatment	Source
Structure Component	Material	Feature		Source
Materials Notes:				

WINDOW/DOOR/INTERIOR DATA

Window Location	Aperture Shape	Туре	Lights	Material	
Door Location	Aperture Shape	Туре	Pamels	Material	
Notable Interior Pl	lan(s)		Notable Interior Feature(s)		
Interior Notes:					
PLAN/SURVEY	/DESIGNATION DATA				
Neighborhood:	Capitol Hill		Historic District(s)		
Subdivision: Ward/ANC:					
Zoning:			Designation Event(s)		

Contributing:

Survey(s)

Capitol Hill - Phase 1D

Level(s) of Investigation

Permit Research Reconnaissance Survey

PHOTOS - DIGITIZED

Caption:

Path:	C:\Users\CHRS\Documents\CHRS
	Databases\Capitol Hill Phase 1D - 11 to 15th
	St\Database\Pictures\Square 1051 - Re-Sized\
File:	606_15th_Street_NE_facade_looking_NW.jpg
Date::	Photog:

Code:: R: Fr:

Caption:

Path:	C:\Users\CHRS\Docume Databases\Capitol Hill P St\Database\Pictures\Sq	hase 1D -	11 to 15th
File:	606_15th_Street_NE_facade_looking_SW.JPG		
Date::	Photog:		
Code::		R:	Fr:

Path: File:	Databases St\Databas	CHRS\Docum \Capitol Hill se\Pictures\S Street_NE_r	Phase Square	1D - 11 1051 - R	e-Sized\			
Date::		Photog:						
Code::			R:		Fr:			
РНОТС)S - B/W O	R NON-DIG	SITIZE)				
Photo C	ode	Roll	Fram	ie(s)	Date	Photographer	Caption	
MISCE	LLANEOU	S NOTES E	ΟΑΤΑ					
Notes:								
PERMI	T DATA							
Permit Is	ssue Date	r	Number	Туре		Remarks		
12/08/18	391		1224	Build				

Permit Note	es:				
BIBLIOGE	RAPHIC DATA				
Short Citati	on	Туре	Date	Remarks	
Bibliograph	ic Notes:				
SIGNIFIC	ANCE DATA]
Study Unit					
Code	Criteria				

Date	Individual	Action
11/8/2010	Litowitz (DDL), Dana	Record Updated
11/8/2010	Litowitz (DDL), Dana	Record Created

ID Number: 1051-0123

BASICS DATA

Number Extended Street Quad Type of Address 608 15th Street NE Current Name(s) Type of Name Rowhouse, 608 15th Street, N.E. Common TaxCode1 TaxCode2 TaxCode3 Type 1051/0123 Square/Lot Current
Name(s) Type of Name Rowhouse, 608 15th Street, N.E. Common TaxCode1 TaxCode2 TaxCode3 Type
Rowhouse, 608 15th Street, N.E. Common TaxCode1 TaxCode2 TaxCode3 Type Explain
TaxCode1 TaxCode2 TaxCode3 Type Explain
1051/0123 Square/Lot Current
STATUS/PURPOSE/USE DATA

Resource Type:	Building		Sta	tus Currer	nt: Extant	
Desig. Status:	Historic		Qu	ality:		
Purpose:	Rowhouse		Co	ndition:	Good	
Function/Use		Start	Source	Stop	Source	Explain
Residential (Sin	gle-Family)	1891	Permit			Historic/Current

CONSTRUCTION DATA

Construction Event	Start	Source	Stop	Source	Cost Source
Orig Construction	1891	Permit			1600 Permit
Construction Event	Asso	ciation		Associated	Name
Orig Construction	Archi	itect		Friebus, Th	neodore G.
Orig Construction	Build	ler		Burger, Fre	ed
Orig Construction	Owne	er		Pabst, Will	iam
Construction Notes:					
One of 10 dwellings const	ructed from th	e same permit	t (#1224).		

PEOPLE/EVENTS DATA

Racial Segregation Status:

SETTING/SHAPE/SIZE DATA

Surroundings:	Urban	Cross Reference I	Notes:
Streetscape:	Intact		
Relate to Othr Bldgs:			
Relate to Street:	Face on Setback Line		
Massing:	Row Bldg (Rect. Bay)		
Footprint:	L-Shaped		
Number Stories:	2 plus basement		
Bays Wide:	2		
Height:		Outbuilding Type	Contributing Status
Width:	16		
Depth/Length:	34		
SqFt:			
Volume:			
Lot Width			
Lot Depth/Length:		Outbuilding Notes:	
Lot SqFt:			
Acreage:			
Has Driveway:]		
, _	-		

Architectural Style(s)

Queen Anne

Italianate

Exterior & Architectural Notes:

October 2010: This two-story, two-bay rowhouse was constructed in 1891 by Fred Berger for owner William Pabst. The building is one of ten similar rowhouses designed by Theodore G. Friebus and constructed from the same permit (#1224). The dwelling shows the influence of the Queen Anne and Italianate styles and consists of a rectangular main block with a two-story ell on the rear (west) elevation and a two-story projecting rectangular bay on the façade (east elevation). Set on a solid brick foundation, the brick building is faced with stretcher-bond brick on the façade. The building has a sloping roof ornamented with a molded metal cornice and brick corbeling. Fenestration consists of 1/1, double-hung, vinyl-sash windows with concrete lug sills and segmental brick arches with pearls and drip molding. Two-course brick stringcourses serve as continuous sills on the first and second stories, and the water table is ornamented with a three-course string. The single-leaf entry has a one-light transom and a segmental brick arch with pearls and drip molding. Basement-level openings hold two-light wood windows with concrete lug sills and lintels. The two-story ell on the rear elevation is fenestrated with 2/2, double-hung, wood-sash (horizontal-sash) windows with brick rowlock sills. First-story fenestration was not visible from the alley.

Site Notes:

October 2010: This rowhouse sits on the west side of the street on a sloping lot enclosed with a metal fence. The building is set back approximately ten feet from the public concrete sidewalk. The back yard is enclosed with wood privacy fencing.

NOTABLE FEATURES DATA

Component

Feature

EXTERIOR MATERIALS DATA

Roof Component	Material	Color	Treatment	Source	
Wall Component	Material	Color	Treatment	Source	
Structure Component	Material	Feature		Source	
Materials Notes:					

WINDOW/DOOR/INTERIOR DATA

Window Location	Aperture Shape	Туре	Lights	Material	
Door Location	Aperture Shape	Туре	Pamels	Material	
	· ·				
Notable Interior Pl	lan(s)		Notable Interior Feature(s)		
Interior Notes:					
PLAN/SURVEY	/DESIGNATION DATA				
Neighborhood:	Capitol Hill		Historic District(s)		
Subdivision:					
Ward/ANC:			Designation Event(a)		
Zoning:			Designation Event(s)		

Contributing:

Survey(s)

Capitol Hill - Phase 1D

Level(s) of Investigation

Permit Research Reconnaissance Survey

PHOTOS - DIGITIZED

Caption:

Undisplayable	Image	Format
---------------	-------	--------

Path:	C:\Users\CHRS\Documents\CHRS
	Databases\Capitol Hill Phase 1D - 11 to 15th
	St\Database\Pictures\Square 1051 - Re-Sized\
File:	608_15th_Street_NE_facade_looking_SW.JPG
Date::	Photog:

Code:: R: Fr:

Caption:

Path:	C:\Users\CHRS\Documen Databases\Capitol Hill Ph St\Database\Pictures\Squ	ase 1D -	11 to 15th
File:	608_15th_Street_NE_faca	de_look	ting_W.JPG
Date::	Photog:		
Code::		R:	Fr:

Path: File:	C:\Users\CI Databases\ St\Database 608_15th_S	Capitol Hill e\Pictures\S	Phase fiquare 1	ID - 11 te 051 - Re	e-Sized\			
Date::		Photog:						
Code::			R:	I	=r:			
РНОТО	S - B/W OF	R NON-DIG	ITIZED					
Photo Co	ode	Roll	Fram	e(s)	Date	Photographer	Caption	
MISCEL	LANEOUS	NOTES D	ΑΤΑ					
Notes:								
PERMI	Γ DATA							
Permit Is	sue Date	Ν	Number	Туре		Remarks		
12/08/18	91		1224	Build				-

Permit Note	es:				
BIBLIOGE	RAPHIC DATA				
Short Citati	on	Туре	Date	Remarks	
Bibliograph	ic Notes:				
SIGNIFIC	ANCE DATA				
Study Unit					
Code	Criteria				

Date	Individual	Action
11/8/2010	Litowitz (DDL), Dana	Record Updated
11/8/2010	Litowitz (DDL), Dana	Record Created

ID Number: 1051-0122

BASICS DATA

ID Numbe	er: 10	51-0	122	Year Built:	1891	Da	ta Source:	Perm	
Number	Extended	d S	Street		Quad Type of Address				
610			15th Street			NE	Current		
Name(s)					Туре о	f Name	e		
Rowhous	e, 610 15	th S	treet, N.E.		Comm	on			
TaxCode1	TaxCo	de2	TaxCode3	Туре	Explai	in			
1051/0122	2			Square/Lot	Curre	nt			
STATUS	/PURPO	SE/	USE DATA						

Resource Type: Desig. Status:	Building Historic			atus Currer	nt: Extant	
Purpose:	Rowhouse			ality: ndition:	Good	
Function/Use		Start	Source	Stop	Source	Explain
Residential (Sin	gle-Family)	1891	Permit			Historic/Current

CONSTRUCTION DATA

Construction Event	Start	Source	Stop	Source	Cost Source
Orig Construction	1891	Permit			1600 Permit
Construction Event	Asso	ciation		Associated	Name
Orig Construction	Archi	itect		Friebus, Th	neodore G.
Orig Construction	Build	ler		Burger, Fre	ed
Orig Construction	Owne	er		Pabst, Will	iam
Construction Notes:					
One of 10 dwellings const	ructed from th	e same permit	t (#1224).		

PEOPLE/EVENTS DATA

Racial Segregation Status:

SETTING/SHAPE/SIZE DATA

Surroundings: Streetscape:	Urban Intact	Cross Reference	Notes:
Relate to Othr Bldgs			
Relate to Street:	Face on Setback Line		
Massing:	Row Bldg (Rect. Bay)		
Footprint:	L-Shaped		
Number Stories:	2 plus basement		
Bays Wide:	2	<u>.</u>	
Height:		Outbuilding Type	Contributing Status
Width:	16		
Depth/Length:	34		
SqFt:			
Volume:			
Lot Width			
Lot Depth/Length:		Outbuilding Notes:	
Lot SqFt:			
Acreage:			
Has Driveway:			

Architectural Style(s)

Queen Anne

Italianate

Exterior & Architectural Notes:

October 2010: This two-story, two-bay rowhouse was constructed in 1891 by Fred Berger for owner William Pabst. The building is one of ten similar rowhouses designed by Theodore G. Friebus and constructed from the same permit (#1224). The dwelling shows the influence of the Queen Anne and Italianate styles and consists of a rectangular main block with a two-story ell on the rear (west) elevation and a two-story projecting rectangular bay on the façade (east elevation). Set on a solid brick foundation, the brick building is faced with stretcher-bond brick on the façade. The building has a sloping roof ornamented with a molded metal cornice and brick corbeling. Fenestration consists of 1/1, double-hung, wood-sash windows with concrete lug sills and segmental brick arches with pearls and drip molding. Two-course brick stringcourses serve as continuous sills on the first and second stories, and the water table is ornamented with a three-course string. The single-leaf entry has a one-light transom and a segmental brick arch with pearls and drip molding. Basement-level openings hold two-light wood windows with concrete lug sills and segmental brick rowlock sills and two-story ell on the rear elevation is fenestrated with 2/2, double-hung, wood-sash windows with brick rowlock sills and two-course segmental brick arches.

Site Notes:

October 2010: This rowhouse sits on the west side of the street on a sloping lot enclosed with a metal fence. The building is set back approximately ten feet from the public concrete sidewalk. The back yard is enclosed with wood privacy fencing.

NOTABLE FEATURES DATA

Component

Feature

EXTERIOR MATERIALS DATA

Roof Component	Material	Color	Treatment	Source	
Wall Component	Material	Color	Treatment	Source	
Structure Component	Material	Feature		Source	
Materials Notes:					

WINDOW/DOOR/INTERIOR DATA

Window Location	Aperture Shape	Туре	Lights	Material	
Door Location	Aperture Shape	Туре	Pamels	Material	
Notable Interior P	lan(s)		Notable Interior Feature(s)		
Interior Notes:					
PLAN/SURVEY	/DESIGNATION DATA				
Neighborhood:	Capitol Hill		Historic District(s)		
Subdivision:					
Ward/ANC:					
Zoning:			Designation Event(s)		

Contributing:

Survey(s)

Capitol Hill - Phase 1D

Level(s) of Investigation

Permit Research Reconnaissance Survey

PHOTOS - DIGITIZED

Caption:

Path:	C:\Users\CHRS\Docume Databases\Capitol Hill P St\Database\Pictures\Sc	hase 1D	11 to 15th
File:	610_15th_Street_NE_fac	cade_look	ing_NW.jpg
Date::	Photog:		
Code::		R:	Fr:

Caption:

Path:	C:\Users\CHRS\Documents Databases\Capitol Hill Pha St\Database\Pictures\Squa	se 1D - 1	
File:	610_15th_Street_NE_facad	e_lookin	g_SW.JPG
Date::	Photog:		
Code::		R:	Fr:

	Databases\C St\Database\	RS\Documents\C apitol Hill Phase Pictures\Square reet_NE_rear_loc	1D - 11 to 15 1051 - Re-Siz	zed\			
Date::		Photog:	<u>9_</u> •				
Code::		R	: Fr:				
PHOTO		NON-DIGITIZE	п				
Photo Co			ne(s)	Date	Photographer	Caption	
MISCEL	LANEOUS	NOTES DATA					
Notes:							
PERMIT	DATA						
Permit Iss	sue Date	Number	Туре		Remarks		
12/08/189	91	1224	Build				

Permit Note	es:				
BIBLIOGE	RAPHIC DATA				
Short Citati	on	Туре	Date	Remarks	
Bibliograph	ic Notes:				
SIGNIFIC	ANCE DATA]
Study Unit					
Code	Criteria				

Date	Individual	Action
11/8/2010	Litowitz (DDL), Dana	Record Updated
11/8/2010	Litowitz (DDL), Dana	Record Created

ID Number: 1051-0121

BASICS DATA

ID Number:	1051-	0121	Year Built:	1891	Data Source:	Permit
Number I	Extended	Street		Q	uad Type of A	ddress
612		15th Street		N	E Current	
Name(s)				Type of Na	me	
Rowhouse, 612 15th Street, N.E.			Common			
TaxCode1	TaxCode2	2 TaxCode3	Туре	Explain		
1051/0121			Square/Lot	Current		
STATUS/I	PURPOSE	E/USE DATA				
Resource T	ype: Build	ding		Status	Current: Extar	nt
Desig. State	us: Histe	oric		Quality:		
Purpose:	Row	house		Conditio	on: Good	l

,					
Function/Use	Start	Source	Stop	Source	Explain
Residential (Single-Family)	1891	Permit			Historic/Current

CONSTRUCTION DATA

Construction Event	Start	Source	Stop	Source	Cost Source	
Orig Construction	1891	Permit			1600 Permit	
onstruction Event	Association		Associated	Name		
Orig Construction	Architect			Friebus, Theodore G.		
Orig Construction	Builder			Burger, Fred		
Drig Construction	Owner		Pabst, William			
Construction Notes:						
One of 10 dwellings constructed from the same permit (#1224).						

PEOPLE/EVENTS DATA

Racial Segregation Status:

SETTING/SHAPE/SIZE DATA

Surroundings:	Urban		Cross Reference N	Notes:
Streetscape: Relate to Othr Bldgs:	Intact			
Relate to Street:	Face on Setback Line			
Massing:	Row Bldg (Rect. Bay)			
Footprint:	L-Shaped			
Number Stories:	2			
Bays Wide:	2			
Height:		Outbuild	ling Type	Contributing Status
Width:	16			
Depth/Length:	34			
SqFt:				
Volume:				
Lot Width				
Lot Depth/Length:		Outbuild	ling Notes:	
Lot SqFt:				
Acreage:				
Has Driveway:]			

Architectural Style(s)

Queen Anne

Italianate

Exterior & Architectural Notes:

October 2010: This two-story, two-bay rowhouse was constructed in 1891 by Fred Berger for owner William Pabst. The building is one of ten similar rowhouses designed by Theodore G. Friebus and constructed from the same permit (#1224). The dwelling shows the influence of the Queen Anne and Italianate styles and consists of a rectangular main block with a two-story ell on the rear (west) elevation and a two-story projecting rectangular bay on the façade (east elevation). Set on a solid brick foundation, the brick building is faced with stretcher-bond brick on the façade. The building has a sloping roof ornamented with a molded metal cornice and brick corbeling. Fenestration consists of 4/4 and 6/6 (vertical-sash), double-hung, vinyl-sash windows with concrete lug sills and segmental brick arches with pearls and drip molding. Two-course brick stringcourses serve as continuous sills on the first and segmental brick arches with earch with pearls and drip molding. The two-story ell on the rear elevation is parged and is fenestrated with 6/6, double-hung, vinyl-sash windows wills and segmental arches. First-story fenestration was not visible from the alley.

Site Notes:

October 2010: This rowhouse sits on the west side of the street on a sloping lot enclosed with a metal fence. The building is set back approximately ten feet from the public concrete sidewalk. The back yard is enclosed with wood privacy fencing.

NOTABLE FEATURES DATA

Component

Feature

EXTERIOR MATERIALS DATA

Roof Component	Material	Color	Treatment	Source	
Wall Component	Material	Color	Treatment	Source	
Structure Component	Material	Feature		Source	
Materials Notes:					

WINDOW/DOOR/INTERIOR DATA

Window Location	Aperture Shape	Туре	Lights	Material	
Door Location	Aperture Shape	Туре	Pamels	Material	
Notable Interior Pla	an(s)		Notable Interior Feature(s)		
Interior Notes:					
PLAN/SURVEY	DESIGNATION DATA				
Neighborhood:	Capitol Hill		Historic District(s)		
Subdivision: Ward/ANC:					
Zoning:			Designation Event(s)		

Contributing:

Survey(s)

Capitol Hill - Phase 1D

Level(s) of Investigation

Permit Research **Reconnaissance Survey**

PHOTOS - DIGITIZED

Caption:

Path:	C:\Users\CHRS\Documents\CHRS Databases\Capitol Hill Phase 1D - 11 to 15th St\Database\Pictures\Square 1051 - Re-Sized\
File:	612_15th_Street_NE_facade_looking_NW.JPG
Date::	Photog:
Code::	R: Fr:

Code:: R:

Caption:

Path:	C:\Users\CHRS\Documents Databases\Capitol Hill Pha St\Database\Pictures\Squa	se 1D - 7 re 1051	- Re-Sized\			
File:	612_15th_Street_NE_facad PG	le_lookii	ng_NW_2.J			
Date::	Photog:					
Code::		R:	Fr:			

Caption:

Path:	C:\Users\CHRS\Docume Databases\Capitol Hill P St\Database\Pictures\Sq	hase 1D -	11 to 15th
File:	612_15th_Street_NE_fac		
Date::	Photog:		
Code::		R:	Fr:

Caption:

Path:	C:\Users\CHRS\Docume Databases\Capitol Hill P St\Database\Pictures\Sq	hase 1D	- 11 to 15th			
File:	612_15th_Street_NE_rear_looking_E.jpg					
Date::	Photog:					
Code::		R:	Fr:			

PHOTOS - B/W OR NON-DIGITIZED

Photo Code	Roll	Frame(s)	Date	Photogra	pher	Caption	
MISCELLANEO		S DATA					
Notes:							
PERMIT DATA							
Permit Issue Date		Number Type		Remarks			
12/08/1891		1224 Build					_
Permit Notes:							1
BIBLIOGRAPHI	C DATA						
Short Citation			Туре	Date	Remarks		 -
Bibliographic Notes	s:						_
SIGNIFICANCE	DATA						
Study Unit							
Code Cri	iteria					_	

DATA PROCESSING	EVENTS DATA
-----------------	--------------------

Date	Individual	Action
11/8/2010	Litowitz (DDL), Dana	Record Updated
11/8/2010	Litowitz (DDL), Dana	Record Created

ID Number: 1051-0120

BASICS DATA

ID Number	: 1051-	0120	Year Built:	1890	Data Source:	Permit			
Number	Extended	Street		Quad Type of Address					
614		15th Street			NE Current				
Name(s)				Туре о	Type of Name				
Rowhouse, 614 15th Street, N.E.				Comm	ion				
TaxCode1	TaxCode2	2 TaxCode3	Туре	Explai	'n				
1051/0120			Square/Lot	Curre	nt				

STATUS/PURPOSE/USE DATA

Resource Type: Desig. Status:	Building Historic			atus Currer ality:	nt: Extant	
Purpose:	Rowhouse			ndition:	Good	
Function/Use		Start	Source	Stop	Source	Explain
Residential (Sin	ngle-Family)	1890	Permit			Historic/Current

CONSTRUCTION DATA

Construction Event	Start	Source	Stop	Source	Cost Source
Orig Construction	1890	Permit			2500 Permit
Construction Event	Asso	ciation		Associated	Name
Orig Construction	Build	er		Waldron, R	lobert
Orig Construction	Owne	er		Waldron, R	lobert
Construction Notes:					
One of five dwellings con	structed from t	he same perm	nit (#0463).		

PEOPLE/EVENTS DATA

Racial Segregation Status:

SETTING/SHAPE/SIZE DATA

Surroundings:	Urban	Cross Reference N	Notes:
Streetscape:	Intact		
Relate to Othr Bldgs:	Row (1 of 4)		
Relate to Street:	Face on Setback Line		
Massing:	Row Bldg (Rect. Bay)		
Footprint:	L-Shaped		
Number Stories:	2		
Bays Wide:	2	<u>.</u>	
Height:		Outbuilding Type	Contributing Status
Width:	16		
Depth/Length:	30		
SqFt:			
Volume:			
Lot Width			
Lot Depth/Length:		Outbuilding Notes:	
Lot SqFt:			
Acreage:			
Has Driveway:			

Architectural Style(s)

Queen Anne Italianate

Exterior & Architectural Notes:

October 2010: This two-story, two-bay rowhouse was constructed in 1890 by owner/builder Robert Waldron. The building is one of five similar rowhouses constructed from the same permit (#0463). The dwelling shows the influence of the Queen Anne and Italianate styles and consists of a rectangular main block with a two-story ell on the rear (west) elevation and a two-story projecting rectangular bay on the façade (east elevation). Set on a solid brick foundation, the brick building is faced with stretcher-bond brick on the façade. The building has a sloping roof ornamented with a molded metal cornice and brick corbeling. Fenestration consists of 6/6, double-hung, wood-sash windows with concrete lug sills and segmental brick arches with drip molding. A two-course brick stringcourse serves as a continuous sill on the second story, and the water table is ornamented with a three-course string. The single-leaf entry has a blind transom and a segmental brick arch with drip molding. The two-story ell on the rear elevation is fenestrated with 6/6, double-hung, wood-sash windows with brick rowlock sills and a single-leaf door with a blind transom. All openings have segmental brick arches.

Site Notes:

October 2010: This rowhouse sits on the west side of the street on a sloping lot enclosed with a metal fence. The building is set back approximately ten feet from the public concrete sidewalk. The back yard is enclosed with wood privacy fencing.

NOTABLE FEATURES DATA

EXTERIOR MATERIALS DATA

Roof Component	Material	Color	Treatment	Source
Wall Component	Material	Color	Treatment	Source
	Matorial		nouthon	
Structure Component	Material	Feature		Source
Materials Notes:				
WINDOW/DOOR/INTE	RIOR DATA			

Window Location	Aperture Shape	Туре	Lights	Material	
Door Location	Aperture Shape	Туре	Pamels	Material	

Notable Interior Plan(s)

Notable Interior Feature(s)

Interior Notes:

PLAN/SURVEY/DESIGNATION DATA

Neighborhood: Subdivision:	Capitol Hill	Historic District(s)
Ward/ANC:		
Zoning:		Designation Event(s)
Contributing:		

Survey(s)			Level(s) of Investigation	ו	
Capitol	Hill - Phase 1D			Permit Research		
				Reconnaissance Surv	/ey	
РНОТС	DS - DIGITIZED					
Caption						
Caption						
				Undisplay	able Image Format	
Path:	C:\Users\CHRS\Doc					
	Databases\Capitol H St\Database\Picture					
File:	614_15th_Street_NE					
Date::	Photog:					
Code::	-	R:	Fr:			
Caption						
e ap liern						
Path:	C:\Users\CHRS\Doc					
	Databases\Capitol H St\Database\Picture					
File:	614_15th_Street_NE					
Date::	Photog:					
Code::	-	R:	Fr:			
Caption						
Path:	C:\Users\CHRS\Doc					
	Databases\Capitol H St\Database\Picture	lill Phase 1D - 1' s\Square 1051 -	to 15th Re-Sized\			
File:	614_15th_Street_NE					
Date::	Photog:					
Code::	-	R:	Fr:			
рното	DS - B/W OR NON-D	IGITIZED				
Photo C	ode Roll	Frame(s)	Date	Photographer	Caption	
1 11010 0		Traine(3)	Date	Thotographer	Capilon	
MISCE	LLANEOUS NOTES	DATA				
Notes:						
PERMI	T DATA					
	ssue Date	Number Type		Remarks		
08/26/18	390	0463 Build				
Permit N	lotes:					

BIBLIOGRAPHIC DATA

Short Citation	Туре	Date	Remarks	
Bibliographic Notes:				
SIGNIFICANCE DATA				
Study Unit				
Code Criteria				

Date	Individual	Action
11/8/2010	Litowitz (DDL), Dana	Record Updated
11/8/2010	Litowitz (DDL), Dana	Record Created

ID Number: 1051-0119

BASICS DATA

ID Number:	: 1051-0	0119	Year Built:	1890	Data	Source:	Permit	
Number	Extended	Street		Quad Type of Address				
616		15th Street			NE (Current		
Name(s)			Type of Name					
Rowhouse, 616 15th Street, N.E.			Comm	non				
TaxCode1	TaxCode2	TaxCode3	Туре	Explai	Explain			
1051/0119			Square/Lot	Curre	ent			

STATUS/PURPOSE/USE DATA

Resource Type:	Building		Sta			
Desig. Status:	Historic		Qu	ality:		
Purpose:	Rowhouse		Co	ndition:	Good	
Function/Use		Start	Source	Stop	Source	Explain
Residential (Single-Family) 1890		Permit			Historic/Current	

CONSTRUCTION DATA

Construction Event	Start	Source	Stop	Source	Cost Source	
Orig Construction	1890	Permit			2500 Permit	
Construction Event	Asso	ciation		Associated	Name	
Orig Construction	Build	er		Waldron, R	lobert	
Orig Construction Owner			Waldron, R	lobert		
Construction Notes:						
One of five dwellings constructed from the same permit (#0463).						

PEOPLE/EVENTS DATA

Racial Segregation Status:

SETTING/SHAPE/SIZE DATA

Surroundings:	Urban	Cross Reference N	otes:
Streetscape:	Intact		
Relate to Othr Bldgs:	Row (1 of 4)		
Relate to Street:	Face on Setback Line		
Massing:	Row Bldg (Rect. Bay)		
Footprint:	L-Shaped		
Number Stories:	2		
Bays Wide:	2		
Height:		Outbuilding Type	Contributing Status
Width:	16		
Depth/Length:	30		
SqFt:			
Volume:			
Lot Width			
Lot Depth/Length:		Outbuilding Notes:	
Lot SqFt:			
Acreage:			
Has Driveway:			

Architectural Style(s)

Queen Anne Italianate

Exterior & Architectural Notes:

October 2010: This two-story, two-bay rowhouse was constructed in 1890 by owner/builder Robert Waldron. The building is one of five similar rowhouses constructed from the same permit (#0463). The dwelling shows the influence of the Queen Anne and Italianate styles and consists of a rectangular main block with a two-story ell on the rear (west) elevation and a two-story projecting rectangular bay on the façade (east elevation). Set on a solid brick foundation, the brick building is faced with stretcher-bond brick on the façade. The building has a sloping roof ornamented with a molded metal cornice and brick corbeling. Fenestration consists of 1/1, double-hung, wood-sash windows with concrete lug sills and segmental brick arches with drip molding. A two-course brick stringcourse serves as a continuous sill on the second story, and the water table is ornamented with a three-course string. The single-leaf entry has a one-light transom and a segmental brick arch with drip molding. The two-story ell on the rear elevation is parged and scored to simulate stone. It is fenestrated with 2/2, double-hung, wood-sash windows with brick rowlock sills and segmental arches. First-story fenestration was not visible from the alley.

Site Notes:

October 2010: This rowhouse sits on the west side of the street on a sloping lot enclosed with a metal fence. The building is set back approximately ten feet from the public concrete sidewalk. The back yard is enclosed with wood privacy fencing and is accessed by a vinyl roll-up door.

NOTABLE FEATURES DATA

EXTERIOR MATERIALS DATA

Wall Component Material Color Treatment Source
Structure Component Material Feature Source
Materials Notes:
WINDOW/DOOR/INTERIOR DATA
Window Location Aperture Shape Type Lights Materia
Door Location Aperture Shape Type Pamels Materia

Notable Interior Plan(s)

Notable Interior Feature(s)

Interior Notes:

PLAN/SURVEY/DESIGNATION DATA

Neighborhood: Subdivision:	Capitol Hill	Historic District(s)
Ward/ANC:		
Zoning:		Designation Event(s)
Contributing:		

Survey(s)

Capitol Hill - Phase 1D

Level(s) of Investigation

Permit Research Reconnaissance Survey

PHOTOS - DIGITIZED

Path:	Database	s\Capitol Hil	ments\CHRS II Phase 1D - 1 Square 1051					
File:	616_15th_Street_NE_facade_looking_NW.JPG							
Date::		Photog:						
Code::			R:	Fr:				
Caption	:							
Path: File:	Database St\Databa	s\Capitol Hil se\Pictures\ _Street_NE_	ments\CHRS II Phase 1D - 1 Square 1051 facade_lookir	- Re-Sized\				
Date:: Code::		Photog:	р.	Fr:				
Caption			R:	ГІ.				
Path: File: Date::	Database St\Databa	s\Capitol Hil Ise\Pictures\	ments\CHRS II Phase 1D - 1 Square 1051 yard_looking	- Re-Sized\	Undispl	ayable Image	e Format	
Code::		Filolog.	R:	Fr:				
Photo C	ode	DR NON-DI Roll	Frame(s)	Date	Photographer	Caption		
MISCE	LLANEOU	JS NOTES	DATA					
Notes:								
PERMI	T DATA							
Permit I	ssue Date		Number Type	9	Remarks			
08/26/18	890		0463 Buil	d				
Permit N	Notes:							

BIBLIOGRAPHIC DATA

Short Citation	Туре	Date	Remarks	
Bibliographic Notes:				
SIGNIFICANCE DATA				
Study Unit				
Code Criteria				

Date	Individual	Action
11/8/2010	Litowitz (DDL), Dana	Record Updated
11/8/2010	Litowitz (DDL), Dana	Record Created

ID Number: 1051-0118

BASICS DATA

ID Number: 1051-0118 Year Built: 1890 Data Source: Permit	
Number Extended Street Quad Type of Address	
618 15th Street NE Current	
Name(s) Type of Name	
Rowhouse, 618 15th Street, N.E. Common	
TaxCode1 TaxCode2 TaxCode3 Type Explain	
1051/0118 Square/Lot Current	

STATUS/PURPOSE/USE DATA

Resource Type:	Building		Sta	atus Currei	nt: Extant	
Desig. Status:	Historic		Qu	ality:		
Purpose:	Rowhouse		Co	ndition:	Good	
Function/Use		Start	Source	Stop	Source	Explain
Residential (Sin	ngle-Family)	1890	Permit			Historic/Current

CONSTRUCTION DATA

Construction Event	Start	Source	Stop	Source	Cost Source
Orig Construction	1890	Permit			2500 Permit
Construction Event	Asso	ciation		Associated	Name
Orig Construction	Build	er		Waldron, R	lobert
Orig Construction	Owne	er		Waldron, R	lobert
Construction Notes:					
One of five dwellings con	structed from t	he same perm	nit (#0463).		

PEOPLE/EVENTS DATA

Racial Segregation Status:

Surroundings:	Urban		Cross Reference Notes:	
Streetscape:	Intact			
Relate to Othr Bldgs:	Row (1 of 4)			
Relate to Street:	Face on Setback Line			
Massing:	Row Bldg (Rect. Bay)			
Footprint:	L-Shaped			
Number Stories:	2			
Bays Wide:	2			
Height:		Outbuild	ling Type	Contributing Status
Width:	16	Shed		Contributing
Depth/Length:	30			
SqFt:				
Volume:				
Lot Width				
Lot Depth/Length:		Outbuild	ding Notes:	
Lot SqFt:		Octobe	r 2010: The one-story, or	ne-bay shed was constructed
Acreage:				h corrugated metal. It has a
Has Driveway:			of of asphalt with expose replacement single-leaf p	ed rafter ends. It is fenestrated baneled metal door.

Queen Anne Italianate

Exterior & Architectural Notes:

October 2010: This two-story, two-bay rowhouse was constructed in 1890 by owner/builder Robert Waldron. The building is one of five similar rowhouses constructed from the same permit (#0463). The dwelling shows the influence of the Queen Anne and Italianate styles and consists of a rectangular main block with a two-story ell on the rear (west) elevation and a two-story projecting rectangular bay on the façade (east elevation). Set on a solid brick foundation, the brick building is clad with asbestos siding on the façade. The building has a sloping roof ornamented with a molded metal cornice and brick corbeling. Fenestration consists of 6/6, double-hung, wood-sash windows with concrete lug sills and inoperable louvered shutters. The single-leaf entry has a Colonial Revival-style surround composed of fluted pilasters and a broken pediment with an urn. The two-story ell on the rear elevation is covered with permastone. It was largely not visible from the alley.

Site Notes:

October 2010: This rowhouse sits on the west side of the street on a sloping lot enclosed with a metal fence. The building is set back approximately ten feet from the public concrete sidewalk. The back yard is enclosed with wood privacy fencing and contains a shed.

NOTABLE FEATURES DATA

ent Feature	

EXTERIOR MATERIALS DATA

Roof Component	Material	Color	Treatment	Source		
Wall Component	Material	Color	Treatment	Source		
Structure Component	Material	Feature		Source		
Materials Notes:						
WINDOW/DOOR/II	ITERIOR DATA					
Window Location	Aperture Shape	Туре	Liç	ghts	Material	
Door Location	Aperture Shape	Туре	Pa	amels	Material	
Notable Interior Plan(5)		Notable Interior F	eature(s)		
Interior Notes:						
PLAN/SURVEY/DE	SIGNATION DATA					
Neighborhood: Ca Subdivision: Ward/ANC:	apitol Hill		Historic District(s)			
Zoning: Contributing:			Designation Even	t(s)		
Survey(s)			Level(s) of Invest	gation		

PHOTOS - DIGITIZED

Caption:

 Path:
 C:\Users\CHRS\Documents\CHRS Databases\Capitol Hill Phase 1D - 11 to 15th St\Database\Pictures\Square 1051 - Re-Sized\

 File:
 618_15th_Street_NE_facade_looking_NW.jpg

 Date::
 Photog:

 Code::
 R:
 Fr:

Caption:

Path:	C:\Users\CHRS\Docu Databases\Capitol H St\Database\Pictures	ill Phase 1D	- 11 to 15th
File:	618_15th_Street_NE	_facade_look	king_W.JPG
Date::	Photog:		
Code::		R:	Fr:

Caption:

Undisplayable Image Format

Path: File:	Databases\0 St\Database	C:\Users\CHRS\Documents\CHRS Databases\Capitol Hill Phase 1D - 11 to 15th St\Database\Pictures\Square 1051 - Re-Sized\ 618_15th_Street_NE_garage_looking_NE.JPG									
Date::		Photog:									
Code::			R:	Fr:							
Caption											
Path: File:	Databases\Capitol Hill Phase 1D - 11 to 15th St\Database\Pictures\Square 1051 - Re-Sized\										
Date::		Photog:									
Code::			R:	Fr:							
РНОТС	os - B/W or	NON-DIGITI	ZED								
Photo C	ode	Roll F	rame(s)	Date		Photographer		Caption			
MISCE	LLANEOUS	NOTES DAT	A								

NOLES.

PERMIT DATA

Permit Issue Date	Number	Туре		Remarks		
08/26/1890		Build				
Permit Notes:						
BIBLIOGRAPHIC DATA						
Short Citation			Туре	Date	Remarks	_
Bibliographic Notes:						
SIGNIFICANCE DATA						
Study Unit						
Code Criteria						

Date	Individual	Action
11/8/2010	Litowitz (DDL), Dana	Record Updated
11/8/2010	Litowitz (DDL), Dana	Record Created

ID Number: 1051-0117

BASICS DATA

ID Number	": 1051	-0117	Year Built:	1890	Da	ta Source:	Permit
Number	Extended	Street			Qua	d Type of Ad	dress
620		15th Street			NE	Current	
Name(s)				Туре с	of Name	•	
Rowhous	e, 620 15th	Street, N.E.		Comm	non		
TaxCode1	TaxCode	2 TaxCode3	Туре	Expla	in		
1051/0117			Square/Lot	Curre	ent		

STATUS/PURPOSE/USE DATA

Resource Type:	Building		Sta	tus Currer	nt: Extant	
Desig. Status:	Historic		Qu	ality:		
Purpose:	Rowhouse		Co	ndition:	Good	
Function/Use		Start	Source	Stop	Source	Explain
Residential (Sin	gle-Family)	1890	Permit			Historic/Current

CONSTRUCTION DATA

Construction Event	Start	Source	Stop	Source	Cost Source
Orig Construction	1890	Permit			2500 Permit
Construction Event	Asso	ciation		Associated	Name
Orig Construction	Build	er		Waldron, R	lobert
Orig Construction	Owne	er		Waldron, R	lobert
Construction Notes:					
One of five dwellings con	structed from t	he same perm	nit (#0463).		

PEOPLE/EVENTS DATA

Racial Segregation Status:

Surroundings:	Urban	Cross Reference No	otes:
Streetscape:	Intact		
Relate to Othr Bldgs:	Row (1 of 4)		
Relate to Street:	Face on Setback Line		
Massing:	Row Bldg (Rect. Bay)		
Footprint:	L-Shaped		
Number Stories:	2		
Bays Wide:	2	L	
Height:		Outbuilding Type	Contributing Status
Width:	16		
Depth/Length:	30		
SqFt:			
Volume:			
Lot Width			
Lot Depth/Length:		Outbuilding Notes:	
Lot SqFt:			
Acreage:			
Has Driveway:]		

Queen Anne Italianate

Exterior & Architectural Notes:

October 2010: This two-story, two-bay rowhouse was constructed in 1890 by owner/builder Robert Waldron. The building is one of five similar rowhouses constructed from the same permit (#0463). The dwelling shows the influence of the Queen Anne and Italianate styles and consists of a rectangular main block with a two-story ell on the rear (west) elevation and a two-story projecting rectangular bay on the façade (east elevation). Set on a solid brick foundation, the brick building is faced with stretcher-bond brick on the façade. The building has a sloping roof ornamented with a molded metal cornice and brick corbeling. Fenestration consists of 1/1, double-hung, vinyl-sash windows with concrete lug sills and segmental brick arches with drip molding. A two-course brick stringcourse serves as a continuous sill on the second story, and the water table is ornamented with a three-course string. The single-leaf entry has a blind transom and a segmental brick arch with drip molding. The two-story ell on the rear elevation is parged and is fenestrated with 1/1, double-hung, vinyl-sash windows with brick rowlock sills and segmental arches. First-story fenestration was not visible from the alley.

Site Notes:

October 2010: This rowhouse sits on the west side of the street on a sloping lot enclosed with a metal fence. The building is set back approximately ten feet from the public concrete sidewalk. The back yard is enclosed with wood privacy fencing.

NOTABLE FEATURES DATA

EXTERIOR MATERIALS DATA

Roof Component	Material	Color	Treatment	Source
Wall Component	Material	Color	Treatment	Source
Structure Component	Material	Feature		Source
Materials Notes:				
WINDOW/DOOR/INTE	RIOR DATA			

Window Location	Aperture Shape	Туре	Lights	Material	
Door Location	Aperture Shape	Type	Pamels	Material	
	1	71 *			

Notable Interior Plan(s)

Notable Interior Feature(s)

Interior Notes:

PLAN/SURVEY/DESIGNATION DATA

Neighborhood: Subdivision:	Capitol Hill	Historic District(s)
Ward/ANC:		
Zoning:		Designation Event(s)
Contributing:		

Survey(s)

Capitol Hill - Phase 1D

Level(s) of Investigation

Permit Research Reconnaissance Survey

PHOTOS - DIGITIZED

Caption:

Path:	C:\Users\CHRS\Doo Databases\Capitol St\Database\Picture	Hill Phase 1D - 11			
File:	620_15th_Street_N	-			
Date:: Code::	Photog	j: R:	Fr:		
Caption	:				
				Undisplay	able Image Format
Path:	C:\Users\CHRS\Doo Databases\Capitol St\Database\Picture	Hill Phase 1D - 11 es\Square 1051 - I	Re-Sized\		
File:	620_15th_Street_N	-	_SW.JPG		
Date:: Code::	Photog	j: R:	Fr:		
Caption	:				
Path: File: Date::	C:\Users\CHRS\Doo Databases\Capitol St\Database\Picturo 620_15th_Street_N Photog	Hill Phase 1D - 11 es\Square 1051 - I E_facade_looking	Re-Sized\		
Code::	Fliotog	,. R:	Fr:		
Caption	:				
Path: File:	C:\Users\CHRS\Dod Databases\Capitol St\Database\Picture 620_15th_Street_N	Hill Phase 1D - 11 es\Square 1051 - I	Re-Sized\		
Date:: Code::	Photog	j: R:	Fr:		
рното	DS - B/W OR NON-	DIGITIZED			
Photo C		Frame(s)	Date	Photographer	Caption
		. /		5 .	•

MISCELLANEOUS NOTES DATA

Notes:							
PERMIT DATA							
Permit Issue Date	Number	Туре		Remarks			
08/26/1890		Build					
Permit Notes:							
BIBLIOGRAPHIC DATA							
Short Citation			Туре	Date	Remarks		
Bibliographic Notes:							
SIGNIFICANCE DATA							
Study Unit							
Code Criteria						_	

Date	Individual	Action
11/8/2010	Litowitz (DDL), Dana	Record Updated
11/8/2010	Litowitz (DDL), Dana	Record Created

ID Number: 1051-0116

BASICS DATA

ID Number:	1051-0	116	Year Built	1891	Dat	a Source:	Permit	
Number Exten	nded	Street			Quad	Type of Add	ess	
622		15th Street			NE	Current		
Name(s)				Type of	f Name			
Rowhouse, 622	15th S	street, N.E.		Comm	on			
TaxCode1 Tax	Code2	TaxCode3	Туре	Explai	n			
1051/0116			Square/Lot	Curre	nt			
STATUS/PUR	POSE/	USE DATA						
Resource Type:	Build	ing		Stat	tus Cur	rent: Extant		
Desig. Status:	Histo	ric		Qua	ality:			
Purpose:	Rowh	ouse		Cor	dition:	Good		
Function/Use			Start	Source	Stop	S	ource	Explain
Residential (Sir	ngle-Fa	mily)	1891	Permit				Historic/Current
CONSTRUCTI		ATA						

Construction Event	Start	Source	Stop	Source	Cost Source
Orig Construction	1891	Permit			2500 Permit
Construction Event	Asso	ciation		Associated	Name
Drig Construction Builder		Waldron, Robert			
Orig Construction Owner		Waldron, Robert			
Construction Notes:					
One of 10 rowhouses con	structed from t	he same perm	nit (#1811).		

PEOPLE/EVENTS DATA

Racial Segregation Status:

Surroundings:	Urban	Cross Reference N	lotes:
Streetscape:	Intact		
Relate to Othr Bldgs	E Row (1 of 10)		
Relate to Street:	Face on Setback Line		
Massing:	Row Bldg (Rect. Bay)		
Footprint:	L-Shaped		
Number Stories:	2		
Bays Wide:	2		
Height:		Outbuilding Type	Contributing Status
Width:	16		
Depth/Length:	30		
SqFt:			
Volume:			
Lot Width			
Lot Depth/Length:		Outbuilding Notes:	
Lot SqFt:			
Acreage:			
Has Driveway:			

Queen Anne Italianate

Exterior & Architectural Notes:

October 2010: This two-story, two-bay rowhouse was constructed in 1891 by owner/builder Robert Waldron. The building is one of ten similar rowhouses constructed from the same permit (#1811). The dwelling shows the influence of the Queen Anne and Italianate styles and consists of a rectangular main block with a two-story ell on the rear (west) elevation and a two-story projecting rectangular bay on the façade (east elevation). Set on a solid brick foundation, the brick building is faced with stretcher-bond brick on the façade. The building has a sloping roof ornamented with a molded metal cornice and brick corbeling. Fenestration consists of 1/1 and 6/6, double-hung, vinyl-sash windows with concrete lug sills and segmental brick arches with drip molding. A two-course brick stringcourse serves as a continuous sill on the second story, and the water table is ornamented with a three-course string. The single-leaf entry has a one-light transom and a segmental brick arch with drip molding. The two-story ell on the rear elevation was obscured from view by the privacy fence.

Site Notes:

October 2010: This rowhouse sits on the west side of the street on a sloping lot enclosed with a metal fence. The building is set back approximately ten feet from the public concrete sidewalk. The back yard is enclosed with wood privacy fencing.

NOTABLE FEATURES DATA

Component

Feature

EXTERIOR MATERIALS DATA

Roof Component	Material	Color	Treatment	Source
Wall Component	Material	Color	Treatment	Source
Structure Component	Material	Feature		Source

Materials Notes:

WINDOW/DOOR/INTERIOR DATA

Window Location	Aperture Shape	Туре	Lights	Material	
Door Location	Aperture Shape	Туре	Pamels	Material	

Notable Interior Plan(s)

Notable Interior Feature(s)

Interior Notes:

PLAN/SURVEY/DESIGNATION DATA

Neighborhood:	Capitol Hill	Historic District(s)
Subdivision:		
Ward/ANC:		
Zoning:		Designation Event(s)
Contributing:		

Survey	(s)			Level(s) of Investigation					
Capito	l Hill - Phase 1D			Permit Research Reconnaissance Survey					
РНОТ	OS - DIGITIZED								
Captior	1:								
				Un	displaya	able Imag	je Format		
Path:	Databases\Capit	Documents\CHRS ol Hill Phase 1D - 11 t ures\Square 1051 - R				-			
File:	622_15th_Street	_NE_facade_looking_	_SW.JPG						
Date::	Pho	-							
Code::		R:	Fr:						
Captior	1:								
				Un	disnlava	able Imag	e Format		
Path:	Databases\Capit St\Database\Pict	Documents\CHRS ol Hill Phase 1D - 11 t ures\Square 1051 - R	e-Sized\		aispiaye		je i ormat		
File:		_NE_facade_looking_	_vv.jpg						
Date:: Code::	Pho	R:	Fr:						
DUOT	OS - B/W OR NO								
Photo (Date	Photogra	oher	Caption			
MISCE	ELLANEOUS NO	TES DATA							
Notes:									
PERM	IT DATA								
Permit	Issue Date	Number Type		Remarks					
03/25/1		1811 Build							
Permit	Notes:								
BIBLI	OGRAPHIC DAT	A							
Short C	Citation		Туре	Date	Remarks				
Bibliog	aphic Notes:								
	apino 140165.								
L									
SIGNI	FICANCE DATA								

Code Criteria

Date	Individual	Action
11/8/2010	Litowitz (DDL), Dana	Record Updated
11/8/2010	Litowitz (DDL), Dana	Record Created

ID Number: 1051-0115

BASICS DATA

ID Number:	1051-0	115	Year Built	: 1891	Da	ta Source:	Permit		
Number Exten	ded	Street			Qua	d Type of Add	lress		
624		15th Street			NE	Current			
Name(s)				Туре	of Name)			
Rowhouse, 624	15th S	treet, N.E.		Comr	non				
TaxCode1 Tax	Code2	TaxCode3	Туре	Expla	ain				
1051/0115			Square/Lot	Curr	ent				
STATUS/PUR Resource Type:				St	atus Cur	rent: Extant			
Desig. Status:	Histor	-			uality:				
Purpose:	Rowh	ouse		Co	ondition:	Good			
Function/Use			Start	Source	Stop	5	Source	Explain	
Residential (Sir	ngle-Fa	mily)	1891	Permit				Historic	
CONSTRUCTI		ATA							

Construction Event	Start	Source	Stop	Source	Cost Source	
Orig Construction	1891	Permit			2500 Permit	
Construction Event	Asso	ciation		Associated	Name	
Orig Construction	Build	ler		Waldron, R	obert	
Orig Construction	ig Construction Owner			Waldron, R	obert	
Construction Notes:						
One of 10 rowhouses con	structed from t	the same perm	nit (#1811).			

PEOPLE/EVENTS DATA

Racial Segregation Status:

Surroundings:	Urban		Cross Reference Notes:	
Streetscape:	Intact			
Relate to Othr Bldgs:	Row (1 of 10)			
Relate to Street:	Face on Setback Line			
Massing:	Row Bldg (Rect. Bay)			
Footprint:	L-Shaped			
Number Stories:	2			
Bays Wide:	2			
Height:		Outbuild	ling Type	Contributing Status
Width:	16	Garage		Contributing
Depth/Length:	30			
SqFt:				
Volume:				
Lot Width				
Lot Depth/Length:		Outbuild	ling Notes:	
Lot SqFt:		October	2010: This one-story, one	e-bay garage was constructed
Acreage:				is clad with corrugated metal
Has Driveway:			apped by a shed roof of n I metal roll-up door.	netal. It is fenestrated with a

Queen Anne Italianate

Exterior & Architectural Notes:

October 2010: This two-story, two-bay rowhouse was constructed in 1891 by owner/builder Robert Waldron. The building is one of ten similar rowhouses constructed from the same permit (#1811). The dwelling shows the influence of the Queen Anne and Italianate styles and consists of a rectangular main block with a two-story ell on the rear (west) elevation and a two-story projecting rectangular bay on the façade (east elevation). Set on a solid brick foundation, the brick building is faced with stretcher-bond brick on the façade. The building has a sloping roof ornamented with a molded metal cornice and brick corbeling. Fenestration consists of 1/1, double-hung, vinyl-sash windows with concrete lug sills and segmental brick arches with drip molding. A paneled brick spandrel is located below the first-story windows on the bay. A two-course brick stringcourse serves as a continuous sill on the second story, and the water table is ornamented with a four-course string. The single-leaf entry has a one-light transom and a segmental brick arch with drip molding. The two-story ell on the rear elevation has a sloping roof that is pierced by an interior brick chimney with a parged cap. The ell is obscured from view by a two-story enclosed porch. The brick porch is faced with stretcher-bond brick on the first story and is clad with aluminum siding on the second story. The side elevations of the porch are parged. First-story fenestration was not visible. The window openings on the second story contain tripled 1/1, double-hung, vinyl sash.

Site Notes:

October 2010: This rowhouse sits on the west side of the street on a sloping lot enclosed with a metal fence. The building is set back approximately ten feet from the public concrete sidewalk. The back yard is enclosed with wood privacy fencing and contains a garage.

NOTABLE FEATURES DATA

Component	Featu	ire				
EXTERIOR MATE	ERIALS DATA					
Roof Component	Material	Color	Treatment	Source		
Wall Component	Material	Color	Treatment	Source		
Structure Componer	nt Material	Feature		Source		
Materials Notes:						
WINDOW/DOOR/	INTERIOR DATA					
Window Location	Aperture Shape	Туре	Li	ghts	Material	
Door Location	Aperture Shape	Туре	Pa	amels	Material	
Notable Interior Plar	n(s)		Notable Interior F	eature(s)		
Interior Notes:						
PLAN/SURVEY/D	ESIGNATION DATA					
Neighborhood: (Subdivision: Ward/ANC:	Capitol Hill		Historic District(s)		
Zonina:			Decignation Ever	nt(c)		

Tuesday, June 25, 2013

∠oning. Contributing:

Survey(s)

Capitol Hill - Phase 1D

Level(s) of Investigation

Permit Research Reconnaissance Survey

PHOTOS - DIGITIZED

Caption:

		Undisplayable Image Format
Path:	C:\Users\CHRS\Documents\CHRS Databases\Capitol Hill Phase 1D - 11 to 15th St\Database\Pictures\Square 1051 - Re-Sized\	
File:	624_15th_Street_NE_facade_looking_NW.JPC	1
Date:: Code::	Photog: R: Fr:	
Caption		
Path: File:	C:\Users\CHRS\Documents\CHRS Databases\Capitol Hill Phase 1D - 11 to 15th St\Database\Pictures\Square 1051 - Re-Sized\ 624_15th_Street_NE_facade_looking_SW.JPG	
Date::	Photog:	
Code::	R: Fr:	
Caption Path: File:	C:\Users\CHRS\Documents\CHRS Databases\Capitol Hill Phase 1D - 11 to 15th St\Database\Pictures\Square 1051 - Re-Sized\ 624_15th_Street_NE_garage_looking_NE.JPG	
Date:: Code::	Photog: R: Fr:	
Caption		Undisplayable Image Format
Path:	C:\Users\CHRS\Documents\CHRS Databases\Capitol Hill Phase 1D - 11 to 15th St\Database\Pictures\Square 1051 - Re-Sized\	
File:	624_15th_Street_NE_garage_looking_SE.JPG	
Date::	Photog:	
Code::	R: Fr:	

Undisplayable Image Format

Path:	 C:\Users\CHRS\Documents\CHRS Databases\Capitol Hill Phase 1D - 11 to 15th St\Database\Pictures\Square 1051 - Re-Sized\ 								
File:			ear_looking_						
Date::		Photog:							
Code::			R:	Fr:					
PHOT	OS - B/W C	R NON-DI	GITIZED						
Photo (Code	Roll	Frame(s)	Date	Photogra	pher	Caption		
MISCE	ELLANEOU	S NOTES I	ΔΑΤΑ						
Notes:									
PERM	IT DATA								
Permit	Issue Date		Number Type		Remarks				
03/25/1	891		1811 Build						
Permit	Notes:								
BIBLIC	OGRAPHIC	DATA							
Short C	Citation			Туре	Date	Remarks			
Bibliogr	aphic Notes:								_
SIGNI		ΑΤΑ							
Study L	Jnit								
Code	Crite	eria					_		

Date	Individual	Action
11/8/2010	Litowitz (DDL), Dana	Record Updated
11/8/2010	Litowitz (DDL), Dana	Record Created

ID Number: 1051-0114

BASICS DATA

ID Number:	1051-	0114	Year Built	1891	Dat	a Source:	Permit	
Number I	Extended	Street			Quad	Type of Add	ress	
626		15th Street			NE	Current		
Name(s)				Туре с	of Name			
Rowhouse	, 626 15th	Street, N.E.		Comm	non			
TaxCode1	TaxCode2	2 TaxCode3	Туре	Expla	iin			
1051/0114			Square/Lot	Curre	ent			
STATUS/	PURPOSE	/USE DATA						
Resource T	ype: Build	ding		Sta	atus Cur	rent: Extant		
Desig. State	us: Histe	oric		Qu	ality:			
Purpose:	Row	house		Co	ndition:	Good		
Function/Us	se		Start	Source	Stop	S	Source	Explain
Residentia	l (Single-F	amily)	1891	Permit				Historic/Current

CONSTRUCTION DATA

Construction Event	Start	Source	Stop	Source	Cost Source
Orig Construction	1891	Permit			2500 Permit
Construction Event	Asso	ciation		Associated	Name
Orig Construction	Build	ler		Waldron, R	lobert
Orig Construction	Own	er		Waldron, R	lobert
Construction Notes:					
One of 10 rowhouses cor	nstructed from t	the same perm	nit (#1811).		

PEOPLE/EVENTS DATA

Racial Segregation Status:

Surroundings:	Urban	Cross Reference No	otes:
Streetscape:	Intact		
Relate to Othr Bldgs:	Row (1 of 10)		
Relate to Street:	Face on Setback Line		
Massing:	Row Bldg (Rect. Bay)		
Footprint:	L-Shaped		
Number Stories:	2		
Bays Wide:	2		
Height:		Outbuilding Type	Contributing Status
Width:	16		
Depth/Length:	30		
SqFt:			
Volume:			
Lot Width			
Lot Depth/Length:		Outbuilding Notes:	
Lot SqFt:			
Acreage:			
Has Driveway:			

Queen Anne Italianate

Exterior & Architectural Notes:

October 2010: This two-story, two-bay rowhouse was constructed in 1891 by owner/builder Robert Waldron. The building is one of ten similar rowhouses constructed from the same permit (#1811). The dwelling shows the influence of the Queen Anne and Italianate styles and consists of a rectangular main block with a two-story ell on the rear (west) elevation and a two-story projecting rectangular bay on the façade (east elevation). Set on a solid brick foundation, the brick building is faced with stretcher-bond brick on the façade. The building has a sloping roof ornamented with a molded metal cornice and brick corbeling. An interior brick chimney with a plain cap pierces the roof. Fenestration consists of 4/4, and 6/6, double-hung, vinyl-sash (vertical sash) windows with concrete lug sills and segmental brick arches with drip molding. A two-course brick stringcourse serves as a continuous sill on the second story, and the water table is ornamented with a four-course string. The single-leaf entry has a one-light transom and a segmental brick arch with drip molding. The rear elevation of the main block and the two-story ell are fenestrated with 6/6, double-hung, vinyl-sash windows with concrete lug sills and two-course segmental brick arches. The first story was not visible from the alley.

Site Notes:

October 2010: This rowhouse sits on the west side of the street on a sloping lot enclosed with a metal fence. The building is set back approximately ten feet from the public concrete sidewalk. The back yard is enclosed with wood privacy fencing.

NOTABLE FEATURES DATA

Component

Feature

EXTERIOR MATERIALS DATA

Roof Component	Material	Color	Treatment	Source	
Wall Component	Material	Color	Treatment	Source	
Structure Component	Material	Feature		Source	
Materials Notes:					

WINDOW	DOOR/	INTERIOR	DATA

Window Location	Aperture Shape	Туре	Lights	Material	
Door Location	Aperture Shape	Туре	Pamels	Material	
Notable Interior P	lan(s)		Notable Interior Feature(s)		
Interior Notes:					
PLAN/SURVEY	/DESIGNATION DATA				
Neighborhood: Subdivision: Ward/ANC:	Capitol Hill		Historic District(s)		
Zoning: Contributing:			Designation Event(s)		

Tuesday, June 25, 2013

Survey(s)		Level(s) of Investigation			
Capitol	Hill - Phase 1D	Permit Research			
		Reconnaissance Survey			
PHOT	OS - DIGITIZED				
Caption	r.				
		Undisplayable Image Format			
Path: File:	C:\Users\CHRS\Documents\CHRS Databases\Capitol Hill Phase 1D - 11 to 15th St\Database\Pictures\Square 1051 - Re-Sized\ 626_15th_Street_NE_facade_looking_NW.JPG				
Date::	Photog:				
Code::	R: Fr:				
Caption					
		Undisplayable Image Format			
Path: File:	C:\Users\CHRS\Documents\CHRS Databases\Capitol Hill Phase 1D - 11 to 15th St\Database\Pictures\Square 1051 - Re-Sized\ 626_15th_Street_NE_facade_looking_W.jpg				
Date::	Photog:				
Code::	R: Fr:				
Caption					
		Undisplayable Image Format			
Path:	C:\Users\CHRS\Documents\CHRS Databases\Capitol Hill Phase 1D - 11 to 15th St\Database\Pictures\Square 1051 - Re-Sized\				
File:	626_15th_Street_NE_rear_looking_E.jpg				
Date:: Code::	Photog: R: Fr:				
PHOT	OS - B/W OR NON-DIGITIZED				
Photo C		Photographer Caption			
MISCE	ELLANEOUS NOTES DATA				
Notes:					
<u> </u>					
PERM	ΙΤ ΟΑΤΑ				
	Issue Date Number Type	Remarks			
03/25/1	891 1811 Build				

Permit Note	es:				
BIBLIOGE	RAPHIC DATA				
Short Citati	on	Туре	Date	Remarks	
Bibliograph	ic Notes:				
SIGNIFIC	ANCE DATA				
Study Unit					
Code	Criteria				

Date	Individual	Action
11/8/2010	Litowitz (DDL), Dana	Record Updated
11/8/2010	Litowitz (DDL), Dana	Record Created

ID Number: 1051-0113

BASICS DATA

ID Numbe	er: 1051	-0113	Year Built:	1891	Da	ta Source:	Permit
Number	Extended	Street		C	ua	d Type of Add	dress
628		15th Street		N	Е	Current	
Name(s)				Type of Na	me	e	
Rowhous	se, 628 15th	Street, N.E.		Common			
TaxCode	1 TaxCode2	2 TaxCode3	Туре	Explain			
1051/011	3		Square/Lot	Current			

STATUS/PURPOSE/USE DATA

Resource Type: Building				Status Current: Extant					
Desig. Status: Historic			Qu	Quality:					
Purpose:	Rowhouse			ndition:					
Function/Use		Start	Source	Stop	Source	Explain			
Religious (Chur	ch)	ca. 1960	Sanborn M			Historic			
Residential (Sin	gle-Family)	1891	Permit			Historic/Current			

CONSTRUCTION DATA

Construction Event	Start	Source	Stop	Source	Cost Source		
Orig Construction	1891	Permit			2500 Permit		
Construction Event	Asso	Association			Name		
Orig Construction	Build	ler	Waldron, Robert				
Orig Construction	Owne	er		Waldron, R	obert		
Construction Notes:							
One of 10 rowhouses constructed from the same permit (#1811).							

PEOPLE/EVENTS DATA

Racial Segregation Status:

SETTING/SHAPE/SIZE DATA

0	ban	(Cross Reference No	otes:
	act			
Relate to Othr Bldgs: Ro	ow (1 of 10)			
Relate to Street: Fac	ce on Setback Line			
Massing: Ro	w Building/Front Porch			
Footprint: L-S	Shaped			
Number Stories:	2			
Bays Wide:	2	L		
Height:		Outbuildi	ing Type	Contributing Status
Width:	16			
Depth/Length:	30			
SqFt:				
Volume:				
Lot Width				
Lot Depth/Length:		Outbuildi	ing Notes:	
Lot SqFt:				
Acreage:				
Has Driveway:				

Tuesday, June 25, 2013

STYLE/EXTERIOR DATA

Architectural Style(s)

Queen Anne Italianate

Exterior & Architectural Notes:

October 2010: This two-story, two-bay rowhouse was constructed in 1891 by owner/builder Robert Waldron. The building is one of ten similar rowhouses constructed from the same permit (#1811). When originally constructed, the dwelling showed the influence of the Queen Anne and Italianate styles and consisted of a rectangular main block with a two-story ell on the rear (west) elevation and a two-story projecting rectangular bay on the façade (east elevation). Sanborn Insurance maps indicate that by 1960, the building was being used as a church and the projecting bay had been removed. The façade was then refaced and the fenestration was altered. The building, now used as a single dwelling, sits on a solid brick foundation. The building has a sloping roof ornamented with a molded metal cornice. An interior parged brick chimney with a plain cap pierces the roof. A one-story, partially enclosed porch spans the façade. The southernmost bay is enclosed and is faced with a stone veneer. It holds a 1/1, double-hung, vinyl-sash window. The asphalt-shingled, half-hipped roof of the porch shelters the single-leaf entry that is flanked by sidelights. The northeast corner of the roof is supported by a turned wood post. The second story is fenestrated with three 1/1, double-hung, vinyl-sash windows with segmental brick arches and concrete lug sills. A two-course brick stringcourse serves as a continuous sill. The rear elevation of the main block and the ell have been clad with vinyl German siding. Fenestration consists of 6/6, double-hung, vinyl-sash windows and a single-leaf door on the first story of the ell.

Site Notes:

October 2010: This rowhouse sits on the west side of the street on a sloping lot enclosed with a brick retaining wall and square-post vinyl balustrade with brick posts. The building is set back approximately ten feet from the public concrete sidewalk. The back yard is enclosed with a tall metal fence.

NOTABLE FEATURES DATA

Component	Feature	9			
EXTERIOR MATERIA	LS DATA				
Roof Component	Material	Color	Treatment	Source	
Wall Component	Material	Color	Treatment	Source	
Structure Component	Material	Feature		Source	
Materials Notes:					

WINDOW/DOOR/INTERIOR DATA

Window Location	Aperture Shape	Туре	Lights	Material	
Door Location	Aperture Shape	Туре	Pamels	Material	
Notable Interior Pla	an(s)		Notable Interior Feature(s)		
Interior Notes:					
PLAN/SURVEY/	DESIGNATION DATA				
Neighborhood:	Capitol Hill		Historic District(s)		

Tuesday, June 25, 2013

Subdivision:

Zoning: Contributing:

Survey(s)

Capitol Hill - Phase 1D

Designation Event(s)

Level(s) of Investigation

Permit Research Reconnaissance Survey

PHOTOS - DIGITIZED

C:\Users\CHRS\Documents\CHRS

Photog:

Databases\Capitol Hill Phase 1D - 11 to 15th St\Database\Pictures\Square 1051 - Re-Sized\ 628_15th_Street_NE_facade_looking_NW.JPG

R:

Fr:

Caption:

Path:

File: Date::

Code::

Undisplayable Image Format

Captior	1:					
Path:	Databases\	Capitol Hill	nents\CHRS I Phase 1D - 1		Undispla	ayable Image Format
File:			Square 1051 - acade_lookin			
Date::	020_1311_0	Photog:	acade_lookiii	9_011.01 0		
Code::		0	R:	Fr:		
Captior	1:					
					Undispla	ayable Image Format
Path:	Databases\ St\Database	Capitol Hill Pictures\	nents\CHRS I Phase 1D - 1 Square 1051 -	Re-Sized\		
File: Date::	628_15th_S	treet_NE_g Photog:	garage_lookir	Ig_E.JPG		
Code::		Thotog.	R:	Fr:		
РНОТ	OS - B/W OF	R NON-DI	GITIZED			
Photo (Code	Roll	Frame(s)	Date	Photographer	Caption
MISCE	ELLANEOUS		DATA			
Notes:						
PERM	IT DATA					
Permit	Issue Date		Number Type		Remarks	
03/25/1	891		1811 Build	ł		
Tuesd	ay, June 25,	2013				ID_Number: 1051-0113 Page

Permit Notes:				
BIBLIOGRAPHIC DATA				
Short Citation	Туре	Date	Remarks	
Bibliographic Notes:				
SIGNIFICANCE DATA				
Study Unit				
Code Criteria				

Date	Individual	Action
11/8/2010	Litowitz (DDL), Dana	Record Updated
11/8/2010	Litowitz (DDL), Dana	Record Created

ID Number: 1051-0809

BASICS DATA

ID Number	r: 105	1-0809	Year Built:	1891	Dat	a Source:	Perm	it
Number	Extended	Street	Quad Type of Address					
630		15th Street			NE	Current		
Name(s)				Type of	Name			
Rowhouse	e, 630 15t	h Street, N.E.		Commo	on			
TaxCode1	TaxCod	e2 TaxCode3	Туре	Explain	ı			
1051/0809	1		Square/Lot	Curren	t			

STATUS/PURPOSE/USE DATA

Resource Type: Desig. Status:	Resource Type:BuildingStatus Current:ExtantDesig. Status:HistoricQuality:					
Purpose:	Rowhouse		Co	Condition: Good		
Function/Use		Start	Source	Stop	Source	Explain
Residential (Si	ngle-Family)	1891	Permit			Historic/Current

CONSTRUCTION DATA

Construction Event	Start	Source	Stop	Source	Cost Source	
Orig Construction	1891	Permit			2500 Permit	
Construction Event	Asso	ciation		Associated	Name	
Orig Construction	Build	ler		Waldron, R	lobert	
Orig Construction	Owne	Owner		Waldron, Robert		
Construction Notes:						
One of 10 rowhouses constructed from the same permit (#1811).						

PEOPLE/EVENTS DATA

Racial Segregation Status:

Surroundings:	Urban	Cross Reference N	Notes:
Streetscape:	Intact		
Relate to Othr Bldgs:	Row (1 of 10)		
Relate to Street:	Face on Setback Line		
Massing:	Row Bldg (Rect. Bay)		
Footprint:	L-Shaped		
Number Stories:	2		
Bays Wide:	2	L	
Height:		Outbuilding Type	Contributing Status
Width:	16		
Depth/Length:	30		
SqFt:			
Volume:			
Lot Width			
Lot Depth/Length:		Outbuilding Notes:	
Lot SqFt:			
Acreage:			
Has Driveway:]		

Queen Anne Italianate

Exterior & Architectural Notes:

October 2010: This two-story, two-bay rowhouse was constructed in 1891 by owner/builder Robert Waldron. The building is one of ten similar rowhouses constructed from the same permit (#1811). The dwelling shows the influence of the Queen Anne and Italianate styles and consists of a rectangular main block with a two-story ell on the rear (west) elevation and a two-story projecting rectangular bay on the façade (east elevation). Set on a solid brick foundation, the brick building is faced with stretcher-bond brick on the façade. The building has a sloping roof ornamented with a molded metal cornice and brick corbeling. Fenestration consists of 1/1, double-hung, vinyl-sash windows with concrete lug sills and segmental brick arches with drip molding. A two-course brick stringcourse serves as a continuous sill on the second story, and the water table is ornamented with a four-course string. The single-leaf entry has a blind transom and a segmental brick arch with drip molding. The rear elevation of the main block is parged and the ell is clad with vinyl German siding. Both are fenestrated with 1/1, double-hung, vinyl-sash windows. The first story was not visible from the alley.

Site Notes:

October 2010: This rowhouse sits on the west side of the street on a sloping lot enclosed with a metal fence. The building is set back approximately ten feet from the public concrete sidewalk. The back yard is enclosed with wood privacy fencing.

NOTABLE FEATURES DATA

EXTERIOR MATERIALS DATA

Roof Component	Material	Color	Treatment	Source	
Wall Component	Material	Color	Treatment	Source	
Structure Component	Material	Feature		Source	
Materials Notes:					
WINDOW/DOOR/IN	TERIOR DATA				
Minday Leasting	Ameritaria Chemin	T	1.5		Matarial

WINDOW LOCATION	Aperture Shape	туре	Ligins	Material	
		_			
Door Location	Aperture Shape	Туре	Pamels	Material	
-					

Notable Interior Plan(s)

Notable Interior Feature(s)

Interior Notes:

PLAN/SURVEY/DESIGNATION DATA

Neighborhood: Subdivision:	Capitol Hill	Historic District(s)
Ward/ANC:		
Zoning:		Designation Event(s)
Contributing:		

Survey((s)				Level(s) of Investiga	tion
Capitol	Hill - Phase 1	D			Permit Research	
					Reconnaissance S	urvey
PHOTO	OS - DIGITIZI	ED				
Caption	1:					
					Undispla	ayable Image Format
Path:	C:\Users\CH					
	Databases\C St\Database					
File:	630_15th_St	reet_NE_fa	icade_lookin	g_NW.jpg		
Date::		Photog:	_	_		
Code::			R:	Fr:		
Caption	1:					
					Undispla	ayable Image Format
Path:	C:\Users\CH					
	Databases\C St\Database					
File:	630_15th_St	reet_NE_fa	icade_lookin	g_SW.JPG		
Date::		Photog:	_			
Code::			R:	Fr:		
Caption	1:					
					Undispla	ayable Image Format
Path:	C:\Users\CH			1 to 15th		
	Databases\C St\Database					
File:	630_15th_St	reet_NE_re	ar_looking_	E.jpg		
Date::		Photog:	-	_		
Code::			R:	Fr:		
DUOT						
	OS - B/W OR					
Photo C	Code	Roll	Frame(s)	Date	Photographer	Caption
MICOL			A.T.A			
INIISCE		NOTESD				
Notes:						
PERM	IT DATA					
Permit I	Issue Date	Ν	lumber Type		Remarks	
03/25/1	891		1811 Build	t		
Permit I	Notes:					

BIBLIOGRAPHIC DATA

Short Citation	Туре	Date	Remarks	
Bibliographic Notes:				
SIGNIFICANCE DATA				
Study Unit				
Code Criteria				

Date	Individual	Action
11/8/2010	Litowitz (DDL), Dana	Record Updated
11/8/2010	Litowitz (DDL), Dana	Record Created

ID Number: 1051-0160

BASICS DATA

ID Number:	1051-01	60	Year Built:	1891	Data	a Source:	Permit
Number Exten	nded S	street			Quad	Type of Add	dress
632	1	5th Street			NE	Current	
Name(s)				Type of	Name		
Rowhouse, 632	15th St	reet, N.E.		Commo	on		
TaxCode1 Tax	Code2	TaxCode3	Туре	Explair	า		
1051/0160			Square/Lot	Currer	nt		
STATUS/PUR	POSE/l	JSE DATA					
Resource Type:	Buildir	ng		Stat	us Curr	ent: Extant	
Desig. Status:	Histori	с		Qua	lity:		
Purpose:	Rowho	ouse		Con	dition:	Good	

Function/Use	Start	Source	Stop	Source	Explain
Residential (Single-Family)	1891	Permit			Historic/Current

CONSTRUCTION DATA

Construction Event	Start	Source	Stop	Source	Cost Source
Orig Construction	1891	Permit			2500 Permit
Construction Event	Asso	ciation		Associated	Name
Orig Construction	Build	er		Waldron, R	obert
Orig Construction	Owne	er		Waldron, R	obert
Construction Notes:					
One of 10 rowhouses cons	structed from t	he same perm	nit (#1811).		

PEOPLE/EVENTS DATA

Racial Segregation Status:

Surroundings:	Urban	Cross Reference N	otes:	
Streetscape:	Intact			
Relate to Othr Bldgs:	Row (1 of 10)			
Relate to Street:	Face on Setback Line			
Massing:	Row Bldg (Rect. Bay)			
Footprint:	L-Shaped			
Number Stories:	2 plus basement			
Bays Wide:	2	L		
Height:		Outbuilding Type	Contributing Status	
Width:	16			
Depth/Length:	30			
SqFt:				
Volume:				
Lot Width				
Lot Depth/Length:		Outbuilding Notes:		
Lot SqFt:				
Acreage:				
Has Driveway:]			

Queen Anne Italianate

Exterior & Architectural Notes:

October 2010: This two-story, two-bay rowhouse was constructed in 1891 by owner/builder Robert Waldron. The building is one of ten similar rowhouses constructed from the same permit (#1811). The dwelling shows the influence of the Queen Anne and Italianate styles and consists of a rectangular main block with a two-story ell on the rear (west) elevation and a two-story projecting rectangular bay on the façade (east elevation). Set on a solid brick foundation, the brick building is faced with stretcher-bond brick on the façade. The building has a sloping roof ornamented with a molded metal cornice and brick corbeling. Fenestration consists of 1/1, double-hung, vinyl-sash windows with concrete lug sills and segmental brick arches with drip molding. A checkerboard brick spandrel is located below the first-story openings on the bay. A two-course brick stringcourse serves as a continuous sill on the second story, and the water table is ornamented with a four-course string. The single-leaf entry has a one-light transom and a segmental brick arch with drip molding. The rear elevation ell is parged. The rear of the main block and the ell are fenestrated with 1/1, double-hung, vinyl-sash windows with concrete lug sills and segmental arches. The first story was not visible from the alley.

Site Notes:

October 2010: This rowhouse sits on the west side of the street on a sloping lot enclosed with a metal fence. The building is set back approximately ten feet from the public concrete sidewalk. The back yard is enclosed with wood privacy fencing.

NOTABLE FEATURES DATA

EXTERIOR MATERIALS DATA

Roof Component	Material	Color	Treatment	Source		
Wall Component	Material	Color	Treatment	Source		
Structure Component	t Material	Feature		Source		
Materials Notes:						
WINDOW/DOOR/II	NTERIOR DATA					
Window Location	Aperture Shape	Туре	Li	ghts	Material	
Door Location	Aperture Shape	Туре	P	amels	Material	
Notable Interior Plan(s)			Notable Interior F	Feature(s)		
Interior Notes:						

PLAN/SURVEY/DESIGNATION DATA

Neighborhood: Subdivision:	Capitol Hill	Historic District(s)
Ward/ANC:		
Zoning:		Designation Event(s)
Contributing:		

Survey	(s)				Level(s) of Investigation			
Capito	l Hill - Phase 1D				Permit Research Reconnaissance Survey			
РНОТ	OS - DIGITIZED							
Captior	n:							
Path:	C:\Users\CHRS Databases\Cap	itol Hill	Phase 1D - 11		Undispla	ayable Image Format		
File	St\Database\Pic							
File:	632_15th_Stree		icade_looking	_NW.JPG				
Date:: Code::	Ph	otog:	R:	Fr:				
Captior	ו:							
					Undispla	ayable Image Format		
Path:	C:\Users\CHRS Databases\Cap St\Database\Pic	itol Hill	Phase 1D - 11					
File:	632_15th_Stree	et_NE_fa	cade_looking	_SW.JPG				
Date:: Code::		otog:	R:	Fr:				
Captior			Ν.	11.				
Path: File:	C:\Users\CHRS Databases\Cap St\Database\Pic 632_15th_Stree	itol Hill ctures\S	Phase 1D - 11 quare 1051 - 1	Re-Sized\	Undispla	ayable Image Format		
Date::		otog:	- 0-					
Code::		eteg.	R:	Fr:				
РНОТ	OS - B/W OR NO	ON-DIG	ITIZED					
Photo (Code R	oll	Frame(s)	Date	Photographer	Caption		
MISCE	ELLANEOUS NO	DTES D	ΑΤΑ					
Notes:								
PERM	IIT DATA							
Permit	Issue Date	٢	lumber Type		Remarks			
03/25/1	1891		1811 Build					
Permit	Notes:							

BIBLIOGRAPHIC DATA

Short Citation	Туре	Date	Remarks	
Bibliographic Notes:				
SIGNIFICANCE DATA				
Study Unit				
Code Criteria				

Date	Individual	Action
11/8/2010	Litowitz (DDL), Dana	Record Updated
11/8/2010	Litowitz (DDL), Dana	Record Created

ID Number: 1051-0808

BASICS DATA

ID Number:	1051-0	808	Year Built:	1891	Da	ta Source:	Permit
Number Exte	ended	Street			Qua	d Type of Ac	dress
634		15th Street			NE	Current	
Name(s)				Type of I	lame	;	
Rowhouse, 63	84 15th S	treet, N.E.		Commo	n		
TaxCode1 Ta	axCode2	TaxCode3	Туре	Explain			
1051/0808			Square/Lot	Current			
STATUS/PUP	RPUSE/	USE DATA					

Resource Type: Building Status Current: Extant Desig. Status: Historic Quality: Purpose: Rowhouse Condition: Good Function/Use Start Source Stop Source Explain Residential (Single-Family) 1891 Permit **Historic/Current**

CONSTRUCTION DATA

Construction Event	Start	Source	Stop	Source	Cost Source
Orig Construction	1891	Permit			2500 Permit
Construction Event	Asso	ciation		Associated	Name
Orig Construction	Build	er		Waldron, F	lobert
Orig Construction	Owne	er		Waldron, R	lobert
Construction Notes:					
One of 10 rowhouses con	structed from t	he same perm	nit (#1811).		

PEOPLE/EVENTS DATA

Racial Segregation Status:

Surroundings:	Urban	Cross Reference No	otes:
Streetscape:	Intact		
Relate to Othr Bldgs:	Row (1 of 10)		
Relate to Street:	Face on Setback Line		
Massing:	Row Bldg (Rect. Bay)		
Footprint:	L-Shaped		
Number Stories:	2 plus basement		
Bays Wide:	2	L	
Height:		Outbuilding Type	Contributing Status
Width:	16		
Depth/Length:	30		
SqFt:			
Volume:			
Lot Width			
Lot Depth/Length:		Outbuilding Notes:	
Lot SqFt:			
Acreage:			
Has Driveway:]		

Queen Anne Italianate

Exterior & Architectural Notes:

October 2010: This two-story, two-bay rowhouse was constructed in 1891 by owner/builder Robert Waldron. The building is one of ten similar rowhouses constructed from the same permit (#1811). The dwelling shows the influence of the Queen Anne and Italianate styles and consists of a rectangular main block with a two-story ell on the rear (west) elevation and a two-story projecting rectangular bay on the façade (east elevation). Set on a solid brick foundation, the brick building is faced with stretcher-bond brick on the façade. The building has a sloping roof ornamented with a molded metal cornice and brick corbeling. Fenestration consists of 1/1, double-hung, wood-sash windows and one-light vinyl casements with concrete lug sills and segmental brick arches with drip molding. A two-course brick stringcourse serves as a continuous sill on the second story, and the water table is ornamented with a four-course string. The single-leaf entry has a one-light transom and a segmental brick arch with drip molding. The basement-level opening contains paired one-light metal sliding windows. The two-story ell on the rear elevation is constructed of seven-course, Americanbond brick. It is capped by a sloping roof pierced by an interior parged brick chimney with a plain cap. Window openings on the ell have been infilled with brick. They now hold paired one-light vinyl sliding windows with a brick rowlock sill. The first story was not visible from the alley.

Site Notes:

October 2010: This rowhouse sits on the west side of the street on a sloping lot enclosed with a metal fence. The building is set back approximately ten feet from the public concrete sidewalk. The back yard is enclosed with wood privacy fencing.

NOTABLE FEATURES DATA

Component

Feature

EXTERIOR MATERIALS DATA

Roof Component	Material	Color	Treatment	Source	
Wall Component	Material	Color	Treatment	Source	
Structure Component	Material	Feature		Source	
Materials Notes:					

11112011/200					
Window Location	Aperture Shape	Туре	Lights	Material	
Door Location	Aperture Shape	Туре	Pamels	Material	
Notable Interior Plan(s)			Notable Interior Feature(s)		
Interior Notes:					
PLAN/SURVEY	/DESIGNATION DATA				
Neighborhood:	Capitol Hill		Historic District(s)		
Subdivision: Ward/ANC:					
Zoning:			Designation Event(s)		

Tuesday, June 25, 2013

Survey(s)				Level(s) of Investigation		
Capitol Hill - Phase 1D				Permit Research		
				Reconnaissance Su	irvey	
РНОТ	OS - DIGITIZED					
Caption	:					
				Undispla	yable Image Format	
Path:	: C:\Users\CHRS\Documents\CHRS Databases\Capitol Hill Phase 1D - 11 to 15th		o 15th			
	St\Database\Picture	es\Square 1051 - Re	-Sized\			
File:	634_15th_Street_N	-	w.jpg			
Date:: Code::	Photog		Fr:			
Caption						
Caption						
				Undispla	yable Image Format	
Path:				Undispic	lyable image i ormat	
r alli.	Databases\Capitol Hill Phase 1D - 11 to 15th					
File:	St\Database\Picture 634_15th_Street_N					
Date::	Photog	-				
Code::			Fr:			
Caption	:					
				Undispla	yable Image Format	
Path: C:\Users\CHRS\Documents\CHRS				P		
	Databases\Capitol Hill Phase 1D - 11 to 15th St\Database\Pictures\Square 1051 - Re-Sized\					
File:	634_15th_Street_N					
Date::	Photog	_				
Code::		R: F	Fr:			
РНОТ	OS - B/W OR NON-I	DIGITIZED				
Photo C	Code Roll	Frame(s)	Date	Photographer	Caption	
	·····					
MISCELLANEOUS NOTES DATA						
Notes:						
DEDI						
PERM	IT DATA					
· · · · · · · · · · · · · · · · · · ·				Remarks		
03/25/1	891	1811 Build				

Contributing:

Permit Note	es:				
BIBLIOGE	RAPHIC DATA				
Short Citati	on	Туре	Date	Remarks	
Bibliograph	ic Notes:				
SIGNIFIC	ANCE DATA				
Study Unit					
Code	Criteria				

Date	Individual	Action
11/8/2010	Litowitz (DDL), Dana	Record Updated
11/8/2010	Litowitz (DDL), Dana	Record Created

ID Number: 1051-0807

BASICS DATA

ID Number:	1051-0807	Yea	ar Built: 1891	Dat	ta Source:	Permit	
Number Exte	nded Street			Quad	d Type of Add	ress	
636	15th S	treet		NE	Current		
Name(s)			Туре	e of Name	•		
Rowhouse, 63	6 15th Street,	N.E.	Com	nmon			
TaxCode1 Ta	xCode2 TaxC	ode3 Type	Exp	lain			
1051/0807		Squa	re/Lot Cur	rent			
STATUS/PUF	POSE/USE I	DATA					
Resource Type			S	Status Cur	rent: Extant		
Desig. Status:	Historic		C	Quality:			
Purpose:	Rowhouse		C	Condition:	Good		
Function/Use		Start	Source	Stop	S	ource	Explain
Residential (M	ultifamily/Misc	:) 1891	Permit				Historic/Current
CONSTRUCT	ION DATA						
Construction Ev	vent	Start	Source	Stop	Source		Cost Source
Orig Construc	tion	1891	Permit				2500 Permit
Construction Ev	vent	Assoc	iation		Assoc	ciated Na	me
Orig Construc	tion	Build	er		Wald	ron, Rob	ert
Orig Construc	tion	Owne	r		Wald	ron, Rob	ert
Construction No	otes:						

One of 10 rowhouses constructed from the same permit (#1811).

PEOPLE/EVENTS DATA

Racial Segregation Status:

SETTING/SHAPE/SIZE DATA

Surroundings: Streetscape:	Urban Intact	Cross Refere	ence Notes:	
Relate to Othr Bldgs:	Row (1 of 10)			
Relate to Street:	Face on Setback Line			
Massing:	Row Bldg (Rect. Bay)			
Footprint:	L-Shaped			
Number Stories:	2 plus basement			
Bays Wide:	2			
Height:		Outbuilding Type	Contributing Status	
Width:	16			
Depth/Length:	30			
SqFt:				
Volume:				
Lot Width				
Lot Depth/Length:		Outbuilding Notes:		
Lot SqFt:				
Acreage:				
Has Driveway:]			

Architectural Style(s)

Queen Anne Italianate

Exterior & Architectural Notes:

October 2010: This two-story, two-bay rowhouse was constructed in 1891 by owner/builder Robert Waldron. The building is one of ten similar rowhouses constructed from the same permit (#1811). The dwelling shows the influence of the Queen Anne and Italianate styles and consists of a rectangular main block with a two-story ell on the rear (west) elevation and a two-story projecting rectangular bay on the façade (east elevation). Set on a solid brick foundation, the brick building is faced with stretcher-bond brick on the façade. The building has a sloping roof ornamented with a molded metal cornice and brick corbeling. Fenestration consists of 1/1, double-hung, vinyl-sash windows with concrete lug sills and segmental brick arches with drip molding. A pressed brick spandrel is located below the first-story openings on the bay. A two-course brick stringcourse serves as a continuous sill on the second story, and the water table is ornamented with a four-course string. The single-leaf entry has a one-light transom and a segmental brick arch with drip molding. The basement-level opening contains one-light vinyl awning windows. The two-story ell on the rear elevation is constructed of seven-course, American-bond brick. It is capped by a sloping roof pierced by an interior brick chimney with a plain cap. Window hold 1/1, double-hung, vinyl sash with segmental brick arches. The first story was not visible from the alley.

Site Notes:

October 2010: This rowhouse sits on the west side of the street on a sloping lot edged by a low brick retaining wall and enclosed with a metal fence. The building is set back approximately ten feet from the public concrete sidewalk. The back yard is enclosed with wood privacy fencing.

NOTABLE FEATURES DATA

Component

Feature

EXTERIOR MATERIALS DATA

Roof Component	Material	Color	Treatment	Source	
Wall Component	Material	Color	Treatment	Source	
Structure Component	Material	Feature		Source	
Materials Notes					

Window Location	Aperture Shape	Туре	Lights	Material	
Door Location	Aperture Shape	Туре	Pamels	Material	
Notable Interior Pl	lan(s)		Notable Interior Feature(s)		
Interior Notes:					
PLAN/SURVEY	/DESIGNATION DATA				
Neighborhood:	Capitol Hill		Historic District(s)		
Subdivision:					
Ward/ANC:					
Zoning:			Designation Event(s)		

Survey	(s)			Level(s) of Investigation
Capito	I Hill - Phase 1D			Permit Research
				Reconnaissance Survey
PHOT	OS - DIGITIZED			
Captior	1:			
				Understandelig bie eine Fernand
Path:	C:\Users\CHRS\Docume	nts\CHRS		Undisplayable Image Format
r an.	Databases\Capitol Hill P St\Database\Pictures\Sq	hase 1D -	11 to 15th	
File:	636_15th_Street_NE_fac			
Date:: Code::	Photog:	R:	Fr:	
Code).	Ν.		
Caption				
				Undisplayable Image Format
Path:	C:\Users\CHRS\Docume Databases\Capitol Hill P			
	St\Database\Pictures\Sq	uare 1051	- Re-Sized\	
File: Date::	636_15th_Street_NE_fac	ade_look	ing_SW.JPG	
Code::	Photog:	R:	Fr:	
Captior	1:			
				Undisplayable Image Format
Path:	C:\Users\CHRS\Docume Databases\Capitol Hill P	hase 1D -	11 to 15th	
File:	St\Database\Pictures\Sq 636_15th_Street_NE_fac			
Date::	Photog:			
Code::		R:	Fr:	
Captior	1:			
				Undicolovable Image Formet
Path:	C:\Users\CHRS\Docume	nte\CUDC		Undisplayable Image Format
Pain.	Databases\Capitol Hill P	hase 1D -	11 to 15th	
File:	St\Database\Pictures\Sq 636_15th_Street_NE_rea			
Date::	Photog:	-		
Code::		R:	Fr:	
рнот	OS - B/W OR NON-DIGI			
Photo (Frame(s)	Date	Photographer Caption

Contributing:

MISCELLANEOUS NOTES DATA

Notes:							
PERMIT DATA							
Permit Issue Date	Number	Туре		Remarks			
03/25/1891	1811	Build					
Permit Notes:							
BIBLIOGRAPHIC DATA							
Short Citation			Туре	Date	Remarks		
Bibliographic Notes:							
SIGNIFICANCE DATA							
Study Unit							
Code Criteria						-	

Date	Individual	Action
11/8/2010	Litowitz (DDL), Dana	Record Updated
11/8/2010	Litowitz (DDL), Dana	Record Created

ID Number: 1051-0806

BASICS DATA

ID Number	: 1051-	0806	Year Built:	1891	Da	ta Source:	Permit	t
Number	Extended	Street		ddress				
638		15th Street			NE	Current		
Name(s)				Type of	Name)		
Rowhouse	e, 638 15th	Street, N.E.		Commo	n			
TaxCode1	TaxCode2	2 TaxCode3	Туре	Explain				
1051/0806			Square/Lot	Curren	t			

STATUS/PURPOSE/USE DATA

Resource Type: Desig. Status:	Building Historic			atus Currer ality:	nt: Extant				
Purpose:	Rowhouse	e Co			Condition: Good				
Function/Use		Start	Source	Stop	Source	Explain			
Residential (Single-Family) 1891		1891	Permit			Historic/Current			

CONSTRUCTION DATA

Construction Event	Start	Source	Stop	Source	Cost Source	
Orig Construction	1891	Permit			2500 Permit	
Construction Event	Association			Associated Name		
Orig Construction	Builder		Waldron, Robert		Robert	
Orig Construction	Owner			Waldron, R	lobert	
Construction Notes:						
One of 10 rowhouses con	structed from t	he same perm	nit (#1811).			

PEOPLE/EVENTS DATA

Racial Segregation Status:

SETTING/SHAPE/SIZE DATA

Surroundings:	Urban	Cross Reference No	otes:
Streetscape:	Intact		
Relate to Othr Bldgs:	Row (1 of 10)		
Relate to Street:	Face on Setback Line		
Massing:	Row Bldg (Rect. Bay)		
Footprint:	L-Shaped		
Number Stories:	2 plus basement		
Bays Wide:	2		
Height:		Outbuilding Type	Contributing Status
Width:	16		
Depth/Length:	30		
SqFt:			
Volume:			
Lot Width			
Lot Depth/Length:		Outbuilding Notes:	
Lot SqFt:			
Acreage:			
Has Driveway:]		

Architectural Style(s)

Queen Anne Italianate

Exterior & Architectural Notes:

October 2010: This two-story, two-bay rowhouse was constructed in 1891 by owner/builder Robert Waldron. The building is one of ten similar rowhouses constructed from the same permit (#1811). The dwelling shows the influence of the Queen Anne and Italianate styles and consists of a rectangular main block with a two-story ell on the rear (west) elevation and a two-story projecting rectangular bay on the façade (east elevation). Set on a solid brick foundation, the brick building is faced with stretcher-bond brick on the façade. The building has a sloping roof ornamented with a molded metal cornice and brick corbeling. Fenestration consists of 1/1, double-hung, wood-sash windows with concrete lug sills and segmental brick arches with drip molding. A two-course brick stringcourse serves as a continuous sill on the second story, and the water table is ornamented with a four-course string. The single-leaf entry has a one-light transom and a segmental brick arch with drip molding. The basement-level opening contains one-light wood windows. The two-story ell on the rear elevation was covered by a tarp at the time of the survey. Fenestration was not visible from the alley.

Site Notes:

October 2010: This rowhouse sits on the west side of the street on a sloping lot enclosed with a metal fence. The building is set back approximately ten feet from the public concrete sidewalk. The back yard is enclosed with wood fencing.

NOTABLE FEATURES DATA

Component	Feature

EXTERIOR MATERIALS DATA

Roof Component	Material	Color	Treatment	Source
Well Component	Material	Color	Treatment	Source
Wall Component	waterial	000	riedullelli	Source
Structure Component	Material	Feature		Source
Materials Notes:				

WINDOW/DOOR/INTERIOR DATA

Window Location	Aperture Shape	Туре	Lights	Material	
Door Location	Aperture Shape	Туре	Pamels	Material	

Notable Interior Plan(s)

Notable Interior Feature(s)

Interior Notes:

PLAN/SURVEY/DESIGNATION DATA

Neighborhood: Subdivision:	Capitol Hill	Historic District(s)
Ward/ANC:		
Zoning:		Designation Event(s)
Contributing:		

Survey	(s)				Level(s) of Investiga	tion
Capitol	Hill - Phase 1	D			Permit Research	
					Reconnaissance S	urvey
		_				
PHOT	OS - DIGITIZE	:D				
Caption	1:					
					Undispla	ayable Image Format
Path:	C:\Users\CHI					
	Databases\Ca St\Database\					
File:	638_15th_Str	eet_NE_fa	cade_lookin	g_NW.jpg		
Date::	l	Photog:	-	_		
Code::			R:	Fr:		
Caption	1:					
					Undispla	ayable Image Format
Path:	C:\Users\CHI					
	Databases\Ca St\Database\					
File:	638_15th_Str		-			
Date::	l	Photog:				
Code::			R:	Fr:		
Caption	1:					
					Undispla	ayable Image Format
Path:	C:\Users\CHI					
	Databases\Ca St\Database\					
File:	638_15th_Str		-			
Date::	l	Photog:				
Code::			R:	Fr:		
PHOT	OS - B/W OR	NON-DIG	ITIZED			
Photo C	Code	Roll	Frame(s)	Date	Photographer	Caption
MISCE		NOTES D	ΑΤΑ			
Notes:						
PERM	IT DATA					
Permit	Issue Date	N	lumber Type		Remarks	
03/25/1			1811 Build			
Permit	Notes:					
	110103.					

BIBLIOGRAPHIC DATA

Short Citation	Туре	Date	Remarks	
Bibliographic Notes:				
SIGNIFICANCE DATA				
SIGNIFICANCE DATA Study Unit				

Date	Individual	Action
11/8/2010	Litowitz (DDL), Dana	Record Updated
11/8/2010	Litowitz (DDL), Dana	Record Created

ID Number: 1051-0805

BASICS DATA

ID Numbe	er: 1051-	0805	Year Built:	1891	Da	ata Source:	Permit
Number	Extended	Street			Qua	d Type of Ad	dress
640		15th Street			NE	Current	
Name(s)				Туре с	of Nam	е	
Rowhous	se, 640 15th	Street, N.E.		Comm	non		
TaxCode	1 TaxCode2	2 TaxCode3	Туре	Expla	in		
1051/080	5		Square/Lot	Curre	ent		

STATUS/PURPOSE/USE DATA

Resource Type:	•			Status Current: Extant				
Desig. Status:	Historic Rowhouse			Quality:				
Purpose:				Condition: Good				
Function/Use		Start	Source	Stop	Source	Explain		
Store		ca. 1904	Sanborn I	N		Historic		
Residential (Sin	gle-Family)	1891	Permit			Historic/Current		

CONSTRUCTION DATA

Construction Event	Start	Source	Stop	Source	Cost Source		
Orig Construction	1891	Permit			2500 Permit		
Construction Event	Association			Associated Name			
Orig Construction	Builder		Waldron, Robert		obert		
Orig Construction	Owner			Waldron, F	obert		
Construction Notes:							
One of 10 rowhouses constructed from the same permit (#1811).							

PEOPLE/EVENTS DATA

Racial Segregation Status:

SETTING/SHAPE/SIZE DATA

0	ban	(Cross Reference No	otes:
	act			
Relate to Othr Bldgs: Ro	ow (1 of 10)			
Relate to Street: Fac	ce on Setback Line			
Massing: Ro	w Building/Front Porch			
Footprint: L-S	Shaped			
Number Stories:	2			
Bays Wide:	2	L		
Height:		Outbuildi	ing Type	Contributing Status
Width:	16			
Depth/Length:	30			
SqFt:				
Volume:				
Lot Width				
Lot Depth/Length:		Outbuildi	ing Notes:	
Lot SqFt:				
Acreage:				
Has Driveway:				

Architectural Style(s)

Classical Revival

Exterior & Architectural Notes:

October 2010: This two-story, two-bay rowhouse was constructed in 1891 by owner/builder Robert Waldron. The building is one of ten similar rowhouses constructed from the same permit (#1811). The façade (east elevation) of the dwelling was altered post-1960 by removing the two-story projecting rectangular bay, refacing the façade, altering the fenestration pattern, and adding a one-story, two-bay porch. Because of these alterations, the building reads as a restrained interpretation of the Classical Revival style. Originally built as a single-family dwelling, the 1904 and 1960 Sanborn Insurance maps indicate the building was once used as a store. The building is currently used as a single dwelling. The building consists of a rectangular main block with a two-story ell on the rear (west) elevation. Set on a solid brick foundation, the brick building is faced with six-course, American-bond brick on the façade. The building has a sloping roof ornamented with a molded metal cornice. A molded concrete rosette is centrally located on the frieze. The one-story porch on the first story is partially enclosed. The southernmost bay is faced with brick and holds a multiple-light fixed vinyl window. The single-leaf entry to the north is edged by one-light/one-panel sidelights and is sheltered by the flared half-hipped roof of asphalt shingles. Second-story openings hold 6/6, and 8/8, double-hung, vinyl-sash windows with a continuous concrete sill and soldier-brick lintel. The two-story ell on the rear elevation is constructed of seven-course, American-bond brick. It is fenestrated with 6/6, double-hung, vinyl-sash windows with a two-course segmental brick arch. The first story was not visible from the alley.

Site Notes:

October 2010: This rowhouse sits on the west side of the street on a sloping lot enclosed by a metal fence with brick posts. The building is set back approximately ten feet from the public concrete sidewalk. The back yard is enclosed with wood fencing.

NOTABLE FEATURES DATA

Component	
-----------	--

Feature

EXTERIOR MATERIALS DATA

Roof Component	Material	Color	Treatment	Source	
Wall Component	Material	Color	Treatment	Source	
Structure Component	Material	Feature		Source	
Materials Notes:					

WINDOW/DOOR/INTERIOR DATA

Window Location	Aperture Shape	Туре	Lights	Material	
Door Location	Aperture Shape	Туре	Pamels	Material	
Notable Interior Plar	n(s)		Notable Interior Feature(s)		
Interior Notes:					
PLAN/SURVEY/D	ESIGNATION DATA				

Neighborhood:	Capitol Hill
Subdivision:	
Ward/ANC:	

Historic District(s)

Zoning:	
Contributing:	

Survey(s)

Capitol Hill - Phase 1D

Designation Event(s)

Level(s) of Investigation

Permit Research Reconnaissance Survey

PHOTOS - DIGITIZED

C:\Users\CHRS\Documents\CHRS

Photog:

Databases\Capitol Hill Phase 1D - 11 to 15th St\Database\Pictures\Square 1051 - Re-Sized\ 640_15th_Street_NE_facade_looking_NW.JPG

R:

Fr:

Caption:

Path:

File: Date::

Code::

Caption:

Undisplayable Image Format

						Undispla	ayable Image Format
Path:	C:\Users\CHI Databases\C St\Database\	apitol Hill	Phase 1D	- 11 to			
File:	640_15th_Str	eet_NE_fa	acade_loc	king_S	W.JPG		
Date:: Code::	l	Photog:	R:	Fr	:		
Caption	:						
						Undispla	ayable Image Format
Path: File:	C:\Users\CHI Databases\Ca St\Database\ 640_15th_Str	apitol Hill Pictures\S	Phase 1D quare 10	- 11 to 51 - Re-	Sized\		
Date:: Code::		Photog:	R:	Fr	:		
PHOTO	OS - B/W OR	NON-DIG	ITIZED				
Photo C	Code	Roll	Frame(s)	Date	Photographer	Caption
MISCE		NOTES D	ATA				
Notes:							
PERM	IT DATA						
Permit I	Issue Date	Ν	lumber T	уре		Remarks	
03/25/1	891		1811 B	uild			

Permit Notes:				
BIBLIOGRAPHIC DATA				
Short Citation	Туре	Date	Remarks	
Bibliographic Notes:				
SIGNIFICANCE DATA				
Study Unit				
Code Criteria				

Date	Individual	Action
11/8/2010	Litowitz (DDL), Dana	Record Updated
11/8/2010	Litowitz (DDL), Dana	Record Created

ID Number: 1051-0182

BASICS DATA

ID Numbe	er: 1051-	0182	Year Built:	1911	Dat	ta Source:	Permit
Number	Extended	Street			Quad	dType of Ad	dress
609		14th Place			NE	Current	
Name(s)				Type of	Name		
Rowhouse, 609 14th Place, N.E.				Commo	on		
TaxCode1	TaxCode2	2 TaxCode3	Туре	Explair	า		
1051/0182	2		Square/Lot	Currer	nt		

STATUS/PURPOSE/USE DATA

Function/Use Residential (Sin	ale Femilul	Start 1911	Source Permit	Stop	Source	Explain Historic/Current			
Purpose:	Rowhouse		Co	ndition:	Good				
Desig. Status:	Historic		Qu	ality:					
Resource Type:	ource Type: Building			Status Current: Extant					

CONSTRUCTION DATA

Construction Event	Start	Source	Stop	Source	Cost Source	
Orig Construction	1911	Permit			1500 Permit	
Construction Event	Association		Associated	Name		
Orig Construction	Architect			MacNeil & MacNeil		
Orig Construction	Builder			Rust, David N., Jr.		
Orig Construction	Owner			Rust, David N., Jr.		
Construction Notes:						
One of five rowhouses cor	nstructed from	the same per	mit (#1555);	only four are ext	tant.	

PEOPLE/EVENTS DATA

Racial Segregation Status:

SETTING/SHAPE/SIZE DATA

Surroundings: Streetscape:	Urban Intact	Cross Referen	ce Notes:
•	S: Row End (1 of 4)		
Relate to Street:	Face on Line		
Massing:	Row Building/Front Porch		
Footprint:	L-Shaped		
Number Stories:	2		
Bays Wide:	2	L	
Height:		Outbuilding Type	Contributing Status
Width: Depth/Length: SqFt: Volume: Lot Width Lot Depth/Length:	13	Outbuilding Notes:	
Lot SqFt: Acreage: Has Driveway: [

STYLE/EXTERIOR DATA

Architectural Style(s)

Classical Revival

Craftsman

Exterior & Architectural Notes:

October 2010: This two-story, two-bay rowhouse was constructed in 1911 by owner/builder David N. Rust, Jr. Designed by MacNeil & MacNeil, this building was one of five similar rowhouses constructed from the same permit. One of these rowhouses has been demolished, leaving four of the original five. This brick dwelling blends the Craftsman and Classical Revival styles. It sits on a solid foundation and is faced with Flemish-bond brick. The south (side) elevation is clad with aluminum siding. The sloping roof is obscured by an asphalt-shingled pent with wide overhanging eaves and exposed rafter ends. An interior brick chimney with a plain cap pierces the roof. Fenestration consists of single and tripled 1/1, double-hung, vinyl-sash windows with concrete lug sills and lintels. A two-course rowlock brick stringcourse extends above the lintel on the second story. The single-leaf entry, which also has a concrete lintel, is sheltered by a one-story, one-bay porch. The porch sits on a solid brick foundation and has an asphalt-shingled roof supported by metal filigree posts. The porch is finished with a stone-veneered deck, stone steps, and a metal balustrade. The two-story ell on the rear of the ell. The wood-frame porch is clad with aluminum siding on the south elevation and vinyl siding on secondary elevations. Visible fenestration includes 1/1, double-hung, vinyl-sash windows. A one-story, one-bay addition was constructed on the rear of the porch ca. 1990. The wood-frame addition is clad with vinyl siding and has an asphalt-shingled shed roof with overhanging eaves and a boxed cornice. No other details were visible from the alley.

Site Notes:

October 2010: This rowhouse sits on the east side of the street on a level lot. The building has no front yard and is adjacent to the public brick sidewalk. The back yard is enclosed with wood fencing.

NOTABLE FEATURES DATA

Feature

EXTERIOR MATERIALS DATA

Roof Component	Material	Color	Treatment	Source
Wall Component	Material	Color	Treatment	Source
Structure Component	Material	Feature		Source
Materials Notes:				

WINDOW/DOOR/INTERIOR DATA

Window Location	Aperture Shape	Туре	Lights	Material	
Door Location	Aperture Shape	Туре	Pamels	Material	
Notable Interior Pla	n(s)		Notable Interior Feature(s)		
Interior Notes:					
PLAN/SURVEY/	DESIGNATION DATA				
Neighborhood:	Capitol Hill		Historic District(s)		

Subdivision:

Zoning: Contributing:

Survey(s)

Capitol Hill - Phase 1D

Designation Event(s)

Level(s) of Investigation

Permit Research Reconnaissance Survey

PHOTOS - DIGITIZED

C:\Users\CHRS\Documents\CHRS

Photog:

Databases\Capitol Hill Phase 1D - 11 to 15th St\Database\Pictures\Square 1051 - Re-Sized\ 609_14th_Place_NE_facade_looking_NE.JPG

R:

Fr:

Caption:

Path:

File: Date::

Code:: Caption:

Undisplayable Image Format

				Undispla	ayable Image Format
Path: File:	St\Database\Pictu	ocuments\CHRS Hill Phase 1D - 11 res\Square 1051 - R IE_facade_looking_	e-Sized\	Undisple	inage i offiat
Date::	Photo	-			
Code::		R:	Fr:		
Caption:					
				Undispla	ayable Image Format
Path:		ocuments\CHRS Hill Phase 1D - 11 res\Square 1051 - R			
File:	609_14th_Place_N	E_rear_looking_N	V.jpg		
Date:: Code::	Photo	g: R:	Fr:		
рното	S - B/W OR NON	-DIGITIZED			
Photo Co	ode Roll	Frame(s)	Date	Photographer	Caption
MISCEI	LLANEOUS NOTE	ES DATA			
Notes:					
PERMI	T DATA				
Permit Is	sue Date	Number Type		Remarks	
09/23/19	11	1555 Build			
Tuesda	y, June 25, 2013				ID_Number: 1051-0182 Page 3

Permit Notes:					
BIBLIOGRA	PHIC DATA				
Short Citation		Туре	Date	Remarks	
Bibliographic	Notes:				
SIGNIFICAN					
Study Unit					
Code	Criteria				

Date	Individual	Action
11/8/2010	Litowitz (DDL), Dana	Record Updated
11/8/2010	Litowitz (DDL), Dana	Record Created

ID Number: 1051-0183

BASICS DATA

ID Numbe	r: 1051-	0183	Year Built:	1911 Da	ita Source:	Permit
Number	Extended	Street		Qua	d Type of Add	dress
611		14th Place		NE	Current	
Name(s)				Type of Name	e	
Rowhous	e, 611 14th	Place, N.E.		Common		
TaxCode1	TaxCode2	TaxCode3	Туре	Explain		
1051/0183	}		Square/Lot	Current		

STATUS/PURPOSE/USE DATA

Resource Type:	Building		Sta	atus Currer	nt: Extant	
Desig. Status:	Historic		Qu	ality:		
Purpose:	Rowhouse		Co	ndition:	Good	
Function/Use		Start	Source	Stop	Source	Explain
Residential (Sin	gle-Family)	1911	Permit			Historic/Current

CONSTRUCTION DATA

Construction Event	Start	Source	Stop	Source	Cost Source		
Orig Construction	1911	Permit			1500 Permit		
Construction Event	Asso	ciation	Associated Name				
Orig Construction	Architect		Rust, David N., Jr.				
Orig Construction	Builder			Rust, David N., Jr.			
Orig Construction	Owner MacNeil 8			MacNeil &	MacNeil		
Construction Notes:							
One of five rowhouses constructed from the same permit (#1555); only four are extant.							

PEOPLE/EVENTS DATA

Racial Segregation Status:

SETTING/SHAPE/SIZE DATA

Surroundings:	Urban	Cross Reference N	lotes:
Streetscape:	Intact		
Relate to Othr Bldg			
Relate to Street:	Face on Setback Line		
Massing:	Row Building/Flat Front		
Footprint:	L-Shaped		
Number Stories:	2		
Bays Wide:	2		
Height:		Outbuilding Type	Contributing Status
Width:	13		
Depth/Length:			
SqFt:			
Volume:			
Lot Width			
Lot Depth/Length:		Outbuilding Notes:	
Lot SqFt:			
Acreage:			
Has Driveway:			

STYLE/EXTERIOR DATA

Architectural Style(s)

Classical Revival

Craftsman

Exterior & Architectural Notes:

October 2010: This two-story, two-bay rowhouse was constructed in 1911 by owner/builder David N. Rust, Jr. Designed by MacNeil & MacNeil, this building was one of five similar rowhouses constructed from the same permit. One of these rowhouses has been demolished, leaving four of the original five. This brick dwelling blends the Craftsman and Classical Revival styles. It sits on a solid foundation and is faced with Flemish-bond brick. The sloping roof is obscured by an asphalt-shingled pent with wide overhanging eaves and exposed rafter ends. Fenestration consists of 3/1, double-hung, vinyl-sash windows with concrete lug sills and lintels. A two-course rowlock brick stringcourse extends above the lintel on the second story. The single-leaf entry, which also has a concrete lintel, is accessed by a brick stoop. The two-story ell on the rear elevation is constructed of irregularly coursed brick. It is fenestrated with 1/1, double-hung, vinyl-sash windows with metal-clad sills. The single-leaf entry and the openings on the rear of the main block have segmental brick arches.

Site Notes:

October 2010: This rowhouse sits on the east side of the street on a level lot edged by a metal fence. The building has a setback of approximately five feet from the public brick sidewalk. The back yard is enclosed with wood fencing.

NOTABLE FEATURES DATA

Feature

EXTERIOR MATERIALS DATA

Roof Component Material Color Treatment Source	
Wall Component Material Color Treatment Source	
Structure Component Material Feature Source	

Materials Notes:

WINDOW/DOOR/INTERIOR DATA

Window Location	Aperture Shape	Туре	Lights	Material	
Door Location	Aperture Shape	Туре	Pamels	Material	
		.,,,,,,,,,,,,,,,,,,,,,,,,,,,,,,,,,,,,,,			

Notable Interior Plan(s)

Notable Interior Feature(s)

Interior Notes:

PLAN/SURVEY/DESIGNATION DATA

Neighborhood:	Capitol Hill	Historic District(s)
Subdivision:		
Ward/ANC:		
Zoning:		Designation Event(s)
Contributing:		

Survey	(s)				Level(s) of Investiga	tion	
Capito	l Hill - Phase 1D				Permit Research Reconnaissance St	ırvey	
PHOT	OS - DIGITIZED						
Captior	ו:						
Path:	C:\Users\CHRS' Databases\Capi			to 15th	Undispla	ayable Image Format	
	St\Database\Pic						
File:	611_14th_Place	_NE_fa	cade_looking	_NE.JPG			
Date::	Pho	otog:	R:	Fr:			
Code::	_		K.				
Captior	1:						
					Undispla	ayable Image Format	
Path:	C:\Users\CHRS\ Databases\Capi	tol Hill	Phase 1D - 11				
File:	St\Database\Pic 611_14th_Place						
Date::		 otog:	_ 0	_			
Code::		5	R:	Fr:			
Captior	ו:						
					Undispla	ayable Image Format	
Path:	C:\Users\CHRS\ Databases\Capi St\Database\Pic	tol Hill	Phase 1D - 11	to 15th Re-Sized\			
File:	611_14th_Place		•				
Date::	Pho	otog:					
Code::			R:	Fr:			
DUOT							
PHOIO Photo (OS - B/W OR NO		Frame(s)	Date	Photographer	Caption	
		,,,,,,,,,,,,,,,,,,,,,,,,,,,,,,,,,,,,,,,	Fiame(S)	Date	Photographer	Caption	
MISCE	ELLANEOUS NO	TES D	ΑΤΑ				
Notes:							
PERM							
	Issue Date	N	lumber Type		Remarks		
09/23/1			1555 Build				
Permit	Notes:						

BIBLIOGRAPHIC DATA

Short Citation	Туре	Date	Remarks	
Bibliographic Notes:				
SIGNIFICANCE DATA				
Study Unit				
Code Criteria				

Date	Individual	Action
11/8/2010	Litowitz (DDL), Dana	Record Updated
11/8/2010	Litowitz (DDL), Dana	Record Created

ID Number: 1051-0184

BASICS DATA

ID Numbe	er: 1051-	0184	Year Built:	1911 Da	ta Source:	Permit	
Number	Extended	Street		Qua	d Type of Add	Iress	
613		14th Place		NE	Current		
Name(s)				Type of Name	e		
Rowhous	e, 613 14th	Place, N.E.		Common			
TaxCode1	TaxCode2	TaxCode3	Туре	Explain			
1051/0184	1		Square/Lot	Current			

STATUS/PURPOSE/USE DATA

Function/Use Residential (Sin	ale Femilul	Start 1911	Source Permit	Stop	Source	Explain Historic/Current
Purpose:	Rowhouse		Co	ndition:	Good	
Desig. Status:	Historic		Qu	ality:		
Resource Type:	Building		Sta	atus Currer	nt: Extant	

CONSTRUCTION DATA

Construction Event	Start	Source	Stop	Source	Cost Source			
Orig Construction	1911	Permit			1500 Permit			
Construction Event	Asso	ciation		Associated	Name			
Orig Construction	Arch	itect		MacNeil &	MacNeil			
Orig Construction	Build	Builder		Rust, David N., Jr.				
Orig Construction	Owner			Rust, David N., Jr.				
Construction Notes:								
One of five rowhouses cor	One of five rowhouses constructed from the same permit (#1555); only four are extant.							

PEOPLE/EVENTS DATA

Racial Segregation Status:

SETTING/SHAPE/SIZE DATA

Surroundings:	Urban	Cross Reference No	otes:
Streetscape:	Intact		
Relate to Othr Bldgs:	Row (1 of 4)		
Relate to Street:	Face on Setback Line		
Massing:	Row Building/Flat Front		
Footprint:	L-Shaped		
Number Stories:	2		
Bays Wide:	2		
Height:		Outbuilding Type	Contributing Status
Width:	13		
Depth/Length:			
SqFt:			
Volume:			
Lot Width			
Lot Depth/Length:		Outbuilding Notes:	
Lot SqFt:			
Acreage:			
Has Driveway:]		

STYLE/EXTERIOR DATA

Architectural Style(s)

Classical Revival

Craftsman

Exterior & Architectural Notes:

October 2010: This two-story, two-bay rowhouse was constructed in 1911 by owner/builder David N. Rust, Jr. Designed by MacNeil & MacNeil, this building was one of five similar rowhouses constructed from the same permit. One of these rowhouses has been demolished, leaving four of the original five. This brick dwelling blends the Craftsman and Classical Revival styles. It sits on a solid foundation and is faced with Flemish-bond brick. The sloping roof is obscured by an asphalt-shingled pent with wide overhanging eaves and exposed rafter ends. Fenestration consists of a single 1/1, double-hung, vinyl-sash window on the first story and a large single fixed light flanked by 1/1 windows on the upper story. Window openings have concrete lug sills and lintels. A two-course rowlock brick stringcourse extends above the lintel on the second story. The single-leaf entry, which also has a concrete lintel, is accessed by a brick stoop. The two-story ell on the rear elevation is fenestrated with a single-leaf door on the first story with a one-light transom and segmental brick arch. Fenestration of the second story is obscured by a wood deck edged with a wood privacy fence.

Site Notes:

October 2010: This rowhouse sits on the east side of the street on a level lot edged by a low brick wall. The building has a setback of approximately five feet from the public brick sidewalk. The back yard is enclosed with wood fencing.

NOTABLE FEATURES DATA

Feature

EXTERIOR MATERIALS DATA

Roof Component	Material	Color	Treatment	Source
Wall Component	Material	Color	Treatment	Source
Structure Component	Material	Feature		Source

Materials Notes:

WINDOW/DOOR/INTERIOR DATA

Window Location	Aperture Shape	Туре	Lights	Material	
Door Location	Aperture Shape	Туре	Pamels	Material	

Notable Interior Plan(s)

Notable Interior Feature(s)

Interior Notes:

PLAN/SURVEY/DESIGNATION DATA

Neighborhood:	Capitol Hill	Historic District(s)
Subdivision:		
Ward/ANC:		
Zoning:		Designation Event(s)
Contributing:		

Survey	(s)				Level(s) of Investigation			
Capitol Hill - Phase 1D					Permit Research Reconnaissance Survey			
PHOT	OS - DIGITIZED							
Captior	1:							
					Undispla	ayable Image Format		
Path:	C:\Users\CHRS Databases\Cap St\Database\Pic	itol Hill F ctures\Sc	Phase 1D - 11 quare 1051 - R	e-Sized\	·	, ,		
File:	613_14th_Place		ade_looking_	NE.JPG				
Date:: Code::	Ph	otog:	R:	Fr:				
Captior	ו:							
					Undispla	ayable Image Format		
Path:	C:\Users\CHRS Databases\Cap	itol Hill F	hase 1D - 11					
File:	St\Database\Pie 613_14th_Place							
Date::		otog:	<u>.</u>					
Code::		9	R:	Fr:				
Captior	1:							
					Undisnl	ayable Image Format		
Path:	C:\Users\CHRS Databases\Cap St\Database\Pic 613_14th_Place	itol Hill F ctures\Sc	Phase 1D - 11 quare 1051 - R	e-Sized\	Unaispi	ayable mage i offiat		
File:			ar_looking_w.	Jpg				
Date:: Code::	Ph	otog:	R:	Fr:				
рнот	os - B/W or N	ON-DIGI	TIZED					
Photo (oll	Frame(s)	Date	Photographer	Caption		
			. /			·		
MISCE	ELLANEOUS NO	DTES DA	ATA					
Notes:								
PERM	IT DATA							
Permit	Issue Date	N	umber Type		Remarks			
09/23/1	911		1555 Build					
Permit	Notes:							

BIBLIOGRAPHIC DATA

Short Citation	Туре	Date	Remarks	
Bibliographic Notes:				
SIGNIFICANCE DATA				
Study Unit				
Code Criteria				

Date	Individual	Action
11/8/2010	Litowitz (DDL), Dana	Record Updated
11/8/2010	Litowitz (DDL), Dana	Record Created

ID Number: 1051-0185

BASICS DATA

ID Numbe	er: 1051-	0185	Year Built:	1911	Dat	ta Source:	Permit	
Number	Extended	Street		(Quad	d Type of Add	Iress	
615		14th Place		I	NE	Current		
Name(s)				Type of N	ame	1		
Rowhous	e, 615 14th	Place, N.E.		Common				
TaxCode1	TaxCode2	2 TaxCode3	Туре	Explain				
1051/018	5		Square/Lot	Current				

STATUS/PURPOSE/USE DATA

Resource Type:	Building		Sta	atus Currer	nt: Extant	
Desig. Status:	Historic		Qu	ality:		
Purpose:	Rowhouse		Co	ndition:	Good	
Function/Use		Start	Source	Stop	Source	Explain
Residential (Sir	ngle-Family)	1911	Permit			Historic/Current

CONSTRUCTION DATA

Construction Event	Start	Source	Stop	Source	Cost Source	
Orig Construction	1911	Permit			1500 Permit	
Construction Event	Asso	ciation		Associated	Name	
Orig Construction	Archi	itect		MacNeil &	MacNeil	
Orig Construction	Build	ler		Rust, David N., Jr.		
Drig Construction	Owne	er		Rust, David N., Jr.		
onstruction Notes:						
One of five rowhouses co	nstructed from	the same per	mit (#1555);	only four are ext	tant.	

PEOPLE/EVENTS DATA

Racial Segregation Status:

SETTING/SHAPE/SIZE DATA

Surroundings:	Urban	Cross Reference N	lotes:
Streetscape:	Intact		
Relate to Othr Bldgs:	Row (1 of 4)		
Relate to Street:	Face on Setback Line		
Massing:	Row Building/Flat Front		
Footprint:	L-Shaped		
Number Stories:	2		
Bays Wide:	2		
Height:		Outbuilding Type	Contributing Status
Width:	13	Shed	Non-Contributing
Depth/Length:			
SqFt:			
Volume:			
Lot Width			
Lot Depth/Length:		Outbuilding Notes:	
Lot SqFt:		October 2010: This one-st	tory, one-bay shed was constructed
Acreage:		ca. 1975. The prefabricate metal and has a low-pitch	d metal shed is clad with corrugated ed corrugated metal roof.
Has Driveway:]	Fenestration was not visi	

STYLE/EXTERIOR DATA

Architectural Style(s)

Classical Revival

Craftsman

Exterior & Architectural Notes:

October 2010: This two-story, two-bay rowhouse was constructed in 1911 by owner/builder David N. Rust, Jr. Designed by MacNeil & MacNeil, this building was one of five similar rowhouses constructed from the same permit. One of these rowhouses has been demolished, leaving four of the original five. This brick dwelling blends the Craftsman and Classical Revival styles. It sits on a solid foundation and is faced with Flemish-bond brick. The sloping roof is obscured by an asphalt-shingled pent with wide overhanging eaves and exposed rafter ends. Fenestration consists of 1/1, double-hung, vinyl-sash windows with concrete lug sills and lintels. A two-course rowlock brick stringcourse extends above the lintel on the second story. The single-leaf entry, which also has a concrete lintel, is accessed by a brick stoop. Metal awnings shelter the openings on the façade. The two-story ell on the rear elevation has been enlarged by the construction of a two-story addition on the south side. The brick-faced addition has a shed roof and is fenestrated by a single-leaf door with a segmental brick arch. The single-leaf door on the first story of the ell has a segmental brick arch. Fenestration of the second story is obscured by a wood deck edged with a wood privacy fence.

Site Notes:

October 2010: This rowhouse sits on the east side of the street on a level lot edged by a low brick wall. The building has a setback of approximately five feet from the public brick sidewalk. The back yard is enclosed with wood fencing and contains a prefabricated shed.

NOTABLE FEATURES DATA

Component

Feature

EXTERIOR MATERIALS DATA

Roof Component	Material	Color	Treatment	Source	
Wall Component	Material	Color	Treatment	Source	
Structure Component	Material	Feature		Source	
Materials Notes:					

WINDOW/DOO	R/INTERIOR DATA				
Window Location	Aperture Shape	Туре	Lights	Material	
Door Location	Aperture Shape	Туре	Pamels	Material	
Notable Interior Plan(s)			Notable Interior Feature(s)		
Interior Notes:					
PLAN/SURVEY	/DESIGNATION DATA				
Neighborhood:	Capitol Hill		Historic District(s)		
Subdivision: Ward/ANC:					
Zoning:			Designation Event(s)		

Tuesday, June 25, 2013

Contributing:

Survey((S)			Level(s) of Investigation				
Capitol	l Hill - Phase 1D			Permit Research Reconnaissance Survey				
РНОТ	OS - DIGITIZED							
Caption	1:							
				Undisplayable Image Format				
Path:	C:\Users\CHRS\Docum Databases\Capitol Hill St\Database\Pictures\S	Phase 1D - 11						
File:	615_14th_Place_NE_fa	cade_looking	_NE.JPG					
Date::	Photog:							
Code::		R:	Fr:					
Caption	1:							
				Undisplayable Image Format				
Path:	C:\Users\CHRS\Docum	ents\CHRS		•·····••••••••••••••••••••••••••••••••				
	Databases\Capitol Hill	Phase 1D - 11						
File:	St\Database\Pictures\S 615_14th_Place_NE_fa	-						
Date::		caue_iookiiig_	_32.3FG					
Code::	Photog:	R:	Fr:					
Caption	1:							
				Undisplayable Image Format				
Path:	C:\Users\CHRS\Docum							
	Databases\Capitol Hill St\Database\Pictures\S							
File:	615_14th_Place_NE_re	-						
Date::	Photog:							
Code::		R:	Fr:					
Caption	1:							
				Un den la sable in ens Fernad				
				Undisplayable Image Format				
Path:	C:\Users\CHRS\Docum Databases\Capitol Hill		to 15th					
	St\Database\Pictures\S							
File:	615_14th_Place_NE_sl	-						
Date::	Photog:							
Code::		R:	Fr:					
PHOT	OS - B/W OR NON-DIG	ITIZED						
Photo C	Code Roll	Frame(s)	Date	Photographer Caption				

MISCELLANEOUS NOTES DATA

Notes:							
PERMIT DATA							
Permit Issue Date	Number	Туре		Remarks			
09/23/1911	1555	Build					
Permit Notes:							
BIBLIOGRAPHIC DATA							
Short Citation			Туре	Date	Remarks		
Bibliographic Notes:							
SIGNIFICANCE DATA							
Study Unit							
Code Criteria						-	

Date	Individual	Action
11/8/2010	Litowitz (DDL), Dana	Record Updated
11/8/2010	Litowitz (DDL), Dana	Record Created

ID Number: 1051-0197

BASICS DATA

ID Numbe	er: 1051-	0197	Year Built:	1940	Data	a Source:	Permit	
Number	Extended	Street			Quad	Type of Add	lress	
619		14th Place			NE	Current		
Name(s)				Type of	Name			
Multiple I	N.E.	Commo	on					
TaxCode1	TaxCode2	2 TaxCode3	Туре	Explair	า			
1051/0197	7		Square/Lot	Currer	nt			

STATUS/PURPOSE/USE DATA

Resource Type:	Building		Sta	atus Currer	nt: Extant	
Desig. Status:	Historic		Qu	ality:		
Purpose:	Residential		Co	ndition:	Good	
Function/Use		Start	Source	Stop	Source	Explain
Residential (Mu	ulti-Family)	1940	Permit			Historic/Current

CONSTRUCTION DATA

Construction Event	Start	Source	Stop	Source	Cost Source	
Orig Construction	1940	Permit			6000 Permit	
Construction Event	Asso	ciation		Associated	Name	
Orig Construction	Drig Construction Architect			Santmyers, George T.		
Orig Construction	Build	ler		H & J Construction Company		
Orig Construction	Owner			H & J Construction Company		
Construction Notes:						
One of five buildings con	structed from t	he same perm	it (#234960)			

PEOPLE/EVENTS DATA

Racial Segregation Status:

SETTING/SHAPE/SIZE DATA

Surroundings:	Urban	Cross Reference N	lotes:
Streetscape:	Intact		
Relate to Othr Bldgs:	Attached		
Relate to Street:	Face on Setback Line		
Massing:	Row Building/Flat Front		
Footprint:	T-Shaped		
Number Stories:	2		
Bays Wide:	3	<u> </u>	
Height:		Outbuilding Type	Contributing Status
Width:			
Depth/Length:			
SqFt:			
Volume:			
Lot Width			
Lot Depth/Length:		Outbuilding Notes:	
Lot SqFt:			
Acreage:			
Has Driveway:]		

Architectural Style(s)

Modern

Exterior & Architectural Notes:

October 2010: This two-story, three-bay apartment building was constructed in 1940 by owner/builder H&J Construction Company. Designed by George T. Santmyers, the building is one of five similar apartment buildings constructed from the same permit (#234960). Evoking the Modern Movement, this four-unit building sits on a solid concrete-block foundation and is constructed of concrete blocks faced with six-course, American-bond brick. It has a flat roof edged with metal coping and a large exterior brick chimney with a plain cap is located on the rear (east) elevation. Ornamentation is limited to pressed brick panels on the frieze and multiple single-course stringcourses on the outer edges of the façade. Fenestration consists of paired 1/1, double-hung, vinyl-sash windows, a one-light vinyl casement window, and a single-leaf door. Window openings have rowlock brick sills and the entry is framed by brick pilasters and capped by a stacked brick panel. The rear elevation is fenestrated with paired 1/1, double-hung, vinyl-sash windows, windle-sash windows with brick rowlock sills and single-leaf doors edged by one-light vinyl casements with brick rowlock sills. A two-story concrete deck is located on the rear and is supported by brick posts. It is edged by a metal railing and has concrete steps.

Site Notes:

October 2010: This apartment building sits on the east side of the street on a level lot edged by a metal fence. The building has a setback of approximately five feet from the public brick sidewalk. The back yard is enclosed by a metal chain-link fence and has a gravel parking area.

NOTABLE FEATURES DATA

Feature

EXTERIOR MATERIALS DATA

Roof Component	Material	Color	Treatment	Source	
Wall Component	Material	Color	Treatment	Source	
Structure Component	Material	Feature		Source	

Materials Notes:

WINDOW/DOOR/INTERIOR DATA

Window Location	Aperture Shape	Туре	Lights	Material	
Door Location	Aperture Shape	Туре	Pamels	Material	

Notable Interior Plan(s)

Notable Interior Feature(s)

Interior Notes:

PLAN/SURVEY/DESIGNATION DATA

Neighborhood: Subdivision:	Capitol Hill	Historic District(s)
Ward/ANC:		
Zoning:		Designation Event(s)
Contributing:		

Survey(s)					Level(s) of Investigation			
Capito	I Hill - Phase 1[)			Permit Research Reconnaissance Survey			
РНОТ	OS - DIGITIZE	D						
Captior	n:							
Path:	C:\Users\CHF			4- 45th	Undispla	ayable Image Format		
			Phase 1D - 11 quare 1051 - I					
File:	619_14th_Pla	ce_NE_fa	cade_looking	_NE.JPG				
Date:: Code::	I	Photog:	R:	Fr:				
Captior	ר. זי							
ouption								
					Undispla	ayable Image Format		
Path:		apitol Hill	ents\CHRS Phase 1D - 11 quare 1051 - I					
File:			cade_looking					
Date::		Photog:	- •					
Code::		Ũ	R:	Fr:				
Captior	ו:							
					Undiand	wohle Image Formet		
Path: File:	C:\Users\CHRS\Documents\CHRS Databases\Capitol Hill Phase 1D - 11 to 15th St\Database\Pictures\Square 1051 - Re-Sized\ 619_14th_Place_NE_rear_looking_W.jpg				Undispla	ayable Image Format		
Date::		Photog:	_ •-					
Code::		-	R:	Fr:				
DUCT								
PHOI Photo (OS - B/W OR	Roll		Date	Dhotographer	Contian		
	Joue	KUII	Frame(s)	Dale	Photographer	Caption		
MISCE	ELLANEOUS I		ΑΤΑ					
Notes:								
PERM	IT DATA							
Permit	Issue Date	Ν	lumber Type		Remarks			
07/27/1	940	:	234960 Build					
Permit	Notes:							

BIBLIOGRAPHIC DATA

Short Citation	Туре	Date	Remarks	
Bibliographic Notes:				
SIGNIFICANCE DATA				
Study Unit				
Code Criteria				

Date	Individual	Action
11/8/2010	Litowitz (DDL), Dana	Record Updated
11/8/2010	Litowitz (DDL), Dana	Record Created

ID Number: 1051-0198

BASICS DATA

ID Numbe	er: 1051-	0198	Year Built:	1940 Da	ta Source:	Permit	
Number	Extended	Street		Qua	d Type of Add	Iress	
623		14th Place		NE	Current		
Name(s)				Type of Name)		
Multiple [Owelling, 62	3 14th Place,	N.E.	Common			
TaxCode1	TaxCode2	2 TaxCode3	Туре	Explain			
1051/0198	3		Square/Lot	Current			

STATUS/PURPOSE/USE DATA

Resource Type:	Building		Sta	atus Currer	nt: Extant	
Desig. Status:	Historic		Qu	ality:		
Purpose:	Residential		Co	ndition:	Good	
Function/Use		Start	Source	Stop	Source	Explain
Residential (Mu	ılti-Family)	1940	Permit			Historic/Current

CONSTRUCTION DATA

Construction Event	Start	Source	Stop	Source	Cost Source
Orig Construction	1940	Permit			6000 Permit
Construction Event	Asso	ciation		Associated	Name
Orig Construction	Arch	itect		Santmyers	, George T.
Orig Construction	Build	ler		H & J Cons	struction Company
Orig Construction	Owne	er		H & J Cons	struction Company
Construction Notes:					
One of five buildings con	structed from t	he same perm	it (#234960)		

PEOPLE/EVENTS DATA

Racial Segregation Status:

SETTING/SHAPE/SIZE DATA

Surroundings:	Urban	Cross Reference N	lotes:
Streetscape:	Intact		
Relate to Othr Bldgs	Attached		
Relate to Street:	Face on Setback Line		
Massing:	Row Building/Flat Front		
Footprint:	T-Shaped		
Number Stories:	2		
Bays Wide:	3	<u> </u>	
Height:		Outbuilding Type	Contributing Status
Width:			
Depth/Length:			
SqFt:			
Volume:			
Lot Width			
Lot Depth/Length:		Outbuilding Notes:	
Lot SqFt:			
Acreage:			
Has Driveway:			

Architectural Style(s)

Modern

Exterior & Architectural Notes:

October 2010: This two-story, three-bay apartment building was constructed in 1940 by owner/builder H&J Construction Company. Designed by George T. Santmyers, the building is one of five similar apartment buildings constructed from the same permit (#234960). Evoking the Modern Movement, this four-unit building sits on a solid concrete-block foundation and is constructed of concrete blocks faced with six-course, American-bond brick. It has a flat roof edged with metal coping and a two exterior brick chimneys with plain caps are located on the rear (east) elevation. Ornamentation is limited to pressed brick panels on the frieze and multiple single-course stringcourses on the outer edges of the façade. Fenestration consists of paired 1/1 and 6/6, double-hung, wood-sash windows, a six-light wood casement window, and a single-leaf door. Window openings have rowlock brick sills and the entry is framed by brick plasters and capped by a stacked brick panel. The rear elevation is fenestrated with 1/1 and 6/6, double-hung, wood-sash windows with brick rowlock sills. A two-story concrete deck is located on the rear and is supported by brick posts. It is edged by a metal railing and has concrete steps.

Site Notes:

October 2010: This apartment building sits on the east side of the street on a level lot. The building has a setback of approximately five feet from the public brick sidewalk. The back yard is enclosed by a metal chain-link fence and has a gravel parking area.

NOTABLE FEATURES DATA

<u> </u>		
Com	ponent	

Feature

EXTERIOR MATERIALS DATA

Roof Component	Material	Color	Treatment	Source	
Wall Component	Material	Color	Treatment	Source	
Structure Component	Material	Feature		Source	

Materials Notes:

WINDOW/DOOR/INTERIOR DATA

Window Location	Aperture Shape	Туре	Lights	Material	
Door Location	Aperture Shape	Туре	Pamels	Material	

Notable Interior Plan(s)

Notable Interior Feature(s)

Interior Notes:

PLAN/SURVEY/DESIGNATION DATA

Neighborhood: Subdivision:	Capitol Hill	Historic District(s)
Ward/ANC:		
Zoning:		Designation Event(s)
Contributing:		

Survey	(s)			Level(s) of Investigation	
Capito	l Hill - Phase 1D			Permit Research Reconnaissance Survey	
РНОТ	OS - DIGITIZED				
Captior	n:				
Path:	C:\Users\CHRS\I			Undisplayable Image Forma	at
- 1.	Databases\Capit St\Database\Pict	ures\Square 10	51 - Re-Sized		
File: Date::	623_14th_Place_ Pho		oking_NE.JPG		
Code::	THO	R:	Fr:		
Captior	ו:				
				Undisplayable Image Forma	at
Path:	C:\Users\CHRS\I Databases\Capit St\Database\Pict	ol Hill Phase 1	D - 11 to 15th		
File:	623_14th_Place_				
Date::	Pho	•	_		
Code::		R:	Fr:		
Captior	n:				
				Undicalayable Image Form	^
Path: File:	C:\Users\CHRS\I Databases\Capit St\Database\Pict 623_14th_Place_	ol Hill Phase 10 ures\Square 10	0 - 11 to 15th 51 - Re-Sized\	Undisplayable Image Forma	at
Date::	Pho		ig_011.01 0		
Code::		R:	Fr:		
РНОТ	OS - B/W OR NO	N-DIGITIZED			
Photo (Code Ro	I Frame	(s) Da	ate Photographer Caption	
MISCE	ELLANEOUS NO	τες πατα			
Notes:					
PERM	IIT DATA				
Permit	Issue Date	Number 7		Remarks	
07/27/1	1940	234960 E	Build		
Permit	Notes:				

Short Citation	Туре	Date	Remarks	
Bibliographic Notes:				
SIGNIFICANCE DATA				
Study Unit				
Code Criteria				

Date	Individual	Action
11/8/2010	Litowitz (DDL), Dana	Record Updated
11/8/2010	Litowitz (DDL), Dana	Record Created

ID Number: 1051-0091

BASICS DATA

ID Numbe	er: 1	051-0	091	Year Bu	uilt: 1898	Da	ta Source:	Permit	
Number	Extend	led	Street			Qua	d Type of Add	dress	
627			14th Place			NE	Current		
Name(s)					Туре	of Name	•		
Single Dv	welling,	627 1	4th Place, N	.E.	Com	mon			
TaxCode1	1 TaxC	ode2	TaxCode3	Туре	Exp	lain			
1051/009	1			Square/L	ot Cur	rent			
-			USE DATA						
Resource			•				rent: Extant		
Desig. Sta Purpose:		Histo Resid	ential			uality: ondition:	Good		
Function/	Use			Start	Source	Stop	:	Source	Explain
Desident	ial (Sing	gle-Fa	mily)	1898	Permit				Historic/Current
Resident									
	RUCTIC	DN DA	ATA						

	e tai t	000.00	e.op	000100	0001.000.00	
Orig Construction	1898	Permit			1500 Permit	
Construction Event	Asso	ciation		Associated	Name	
Drig Construction	Archi	tect		Points, Jol	hn W.	
Orig Construction	Builder			Points, John W.		
Orig Construction	Owne	ner Reddington, Patrick		on, Patrick		
Construction Notes:						

PEOPLE/EVENTS DATA

Racial Segregation Status:

SETTING/SHAPE/SIZE DATA

Surroundings: Streetscape:	Urban	Cross Refer	rence Notes:
	Intact		
-	Attached		
Relate to Street:	Face on Setback Line		
Massing:	Row Bldg (Rect. Bay)		
Footprint:	L-Shaped		
Number Stories:	2 plus basement		
Bays Wide:	2		
Height:		Outbuilding Type	Contributing Status
Width:	15		
Depth/Length:	28		
SqFt:			
Volume:			
Lot Width			
Lot Depth/Length:		Outbuilding Notes:	
Lot SqFt:			
Acreage:			
Has Driveway:			

STYLE/EXTERIOR DATA

Architectural Style(s)

Queen Anne Italianate

Exterior & Architectural Notes:

October 2010: This two-story, two-bay single dwelling was constructed in 1898 by architect/builder John W. Points for owner Patrick Reddington (permit #0714). The dwelling shows the influence of the Queen Anne and Italianate styles and consists of a rectangular main block with a two-story projecting rectangular bay on the façade (west elevation) and a two-story ell on the rear (east) elevation. Set on a solid brick foundation, the brick building is faced with stretcher-bond brick on the façade. The building has a sloping roof ornamented with a molded metal cornice, brick dentils, and brick corbeling. Fenestration consists of 1/1, double-hung, vinyl-sash windows with concrete lug sills and segmental brick arches adorned with brick dentils. Two-course brick stringcourses serve as continuous sills on the first and second stories, and the water table is ornamented with a three-course string. The single-leaf entry has a one-light transom and a segmental brick arch with brick dentils. The basement-level openings hold one-light vinyl awning windows with segmental arches. The two-story ell on the rear elevation is parged and is fenestrated with 1/1, double-hung, vinyl-sash windows and a single-leaf door with a one-light transom. All openings have segmental arches.

Site Notes:

October 2010: This single dwelling sits on the east side of the street on a level lot. The building has a setback of approximately five feet from the public brick sidewalk. A gravel parking area is located in the back yard.

NOTABLE FEATURES DATA

Component	Fe	ature			
EXTERIOR MATER					
Roof Component	Material	Color	Treatment	Source	
Wall Component	Material	Color	Treatment	Source	
Structure Component	Material	Feature		Source	
Materials Notes:					
WINDOW/DOOR/IN	ITERIOR DATA				
Window Location	Aperture Shape	Туре		Lights	Material

Door Location	Aperture Shape	Туре	Pamels	Material

Notable Interior Plan(s)

Notable Interior Feature(s)

Interior Notes:

PLAN/SURVEY/DESIGNATION DATA

Neighborhood: Subdivision:	Capitol Hill	Historic District(s)
Ward/ANC:		
Zoning:		Designation Event(s)
Contributing:		

Survey	(s)	Level(s) of Investigation				
Capitol Hill - Phase 1D					Permit Research Reconnaissance S	urvey
PHOT	OS - DIGITI	ZED				
Captior	n:					
Path:			nents\CHRS Phase 1D - 11 1	to 15th	Undispla	ayable Image Format
			Square 1051 - R			
File:	627_14th_F	Place_NE_f	acade_looking_	NE.JPG		
Date:: Code::		Photog:	R:	Fr:		
			κ.	F1.		
Captior	1:					
					Undispla	ayable Image Format
Path:	Databases	Capitol Hill	nents\CHRS Phase 1D - 11 Square 1051 - R			
File:			acade_looking_			
Date::	•=•_•	Photog:				
Code::		Thotog.	R:	Fr:		
Captior	า:					
Path:	Databases	Capitol Hil	nents\CHRS Phase 1D - 11	to 15th	Undispla	ayable Image Format
File:			Square 1051 - R ear_looking_W.			
Date::	027_1401_1			JP9		
Code::		Photog:	R:	Fr:		
РНОТ	OS - B/W O	r Non-Di	GITIZED			
Photo (Code	Roll	Frame(s)	Date	Photographer	Caption
					•	
MISCE	ELLANEOUS	S NOTES I	DATA			
Notes:						
PERM	IIT DATA					
Permit 10/29/1	Issue Date		Number Type 0714 Build		Remarks	
Permit	110165.					

Short Citation	Туре	Date	Remarks	
Bibliographic Notes:				
SIGNIFICANCE DATA				
Study Unit				
Code Criteria				

Date	Individual	Action
11/8/2010	Litowitz (DDL), Dana	Record Updated
11/8/2010	Litowitz (DDL), Dana	Record Created

ID Number: 1051-0092

BASICS DATA

ID Numbe	er:	1051-	0092	Year	Built: 1898	Dat	a Source:	Permit	
Number	Exten	ded	Street			Quad	Type of Ad	dress	
629			14th Place			NE	Current		
Name(s)					Туре	of Name			
Single Dv	welling	, 629 ⁻	14th Place, N	N.E.	Com	mon			
TaxCode1	1 Tax	Code2	TaxCode3	Туре	Exp	lain			
1051/0092	2			Square	/Lot Cur	rent			
STATUS	S/PURF	POSE	USE DAT	4					
Resource	Type:	Build	ling		S	tatus Curi	ent: Extant		
Desig. Sta	atus:	Histo	oric		G	Quality:			
Purpose:		Resi	dential		C	ondition:	Good		
Function/l	Use			Start	Source	Stop	:	Source	Explain
Residenti	ial (Sin	gle-Fa	amily)	1898	Permit				Historic/Current
CONSTR	RUCTI	ON D	ΑΤΑ						
Construct	ion Eve	ent	S	start	Source	Stop	Source	9	Cost Source
Orig Con	structi	on	1	898	Permit				1500 Permit

Construction Event	Association	Associated Name	
Orig Construction	Architect	Gladden, C.H.	-
Orig Construction	Builder	Points, John W.	
Orig Construction	Owner	Reddington, Patrick	

PEOPLE/EVENTS DATA

Racial Segregation Status:

SETTING/SHAPE/SIZE DATA

Surroundings:	Urban	Cross Reference N	lotes:	
Streetscape:	Intact			
Relate to Othr Bldgs:	Attached			
Relate to Street:	Face on Setback Line			
Massing:	Row Bldg (Rect. Bay)			
Footprint:	L-Shaped			
Number Stories:	2 plus basement			
Bays Wide:	2	·		
Height:		Outbuilding Type	Contributing Status	
Width:	15			
Depth/Length:	28			
SqFt:				
Volume:				
Lot Width				
Lot Depth/Length:		Outbuilding Notes:		
Lot SqFt:				
Acreage:				
Has Driveway:				

STYLE/EXTERIOR DATA

Exterior & Architectural Notes:

Architectural Style(s)

Queen Anne Italianate

October 2010: This two-story, two-bay single dwelling was constructed in 1898 by John W. Points for owner Patrick Reddington (permit #0714). Designed by C.H. Gladden, the dwelling shows the influence of the Queen Anne and Italianate styles and consists of a rectangular main block with a two-story projecting rectangular bay on the façade (west elevation) and a two-story ell on the rear (east) elevation. Set on a solid brick foundation, the brick building is faced with stretcher-bond brick on the façade. The building has a sloping roof ornamented with a molded metal cornice, brick dentils, and brick corbeling. Fenestration consists of 1/1, double-hung, vinyl-sash windows with rock-faced concrete lug sills and segmental brick arches adorned with brick dentils. Two-course brick stringcourses serve as continuous sills on the first and second stories, and the water table is ornamented with a three-course string. The single-leaf entry has a one-light transom and a segmental brick arch with brick dentils. The basement-level openings hold one-light vinyl awning windows with segmental arches. The two-story ell on the rear elevation is parged and is fenestrated with 1/1, double-hung, vinyl-sash windows with segmental arches and a single-leaf door with a one-light transom.

Site Notes:

October 2010: This single dwelling sits on the east side of the street on a level lot. The building has a setback of approximately five feet from the public brick sidewalk. The back yard is enclosed with a wooden privacy fence.

NOTABLE FEATURES DATA

Component	Fe	ature				
EXTERIOR MATE	RIALS DATA					
Roof Component	Material	Color	Treatment	Source		
Wall Component	Material	Color	Treatment	Source		
Structure Componen	t Material	Feature		Source		
Materials Notes:						
WINDOW/DOOR/I	NTERIOR DATA					
Window Location	Aperture Shape	Туре		Lights	Material	
Door Location	Aperture Shape	Туре		Pamels	Material	

Interior Notes:

Notable Interior Plan(s)

PLAN/SURVEY/DESIGNATION DATA

Neighborhood: Subdivision:	Capitol Hill	Historic District(s)
Ward/ANC:		
Zoning:		Designation Event(s)
Contributing:		

Notable Interior Feature(s)

Survey(s)					Level(s) of Investiga	Level(s) of Investigation			
Capitol	Hill - Phase 1	D			Permit Research				
					Reconnaissance S	urvey			
PHOT	OS - DIGITIZ	ED							
Caption	1:								
•									
					Undiant	wahla Imaga Farmat			
					Undispla	ayable Image Format			
Path:	C:\Users\CH		ents\CHRS Phase 1D - 1	1 to 15th					
	St\Database	\Pictures\S	quare 1051 -	Re-Sized\					
File:	629_14th_Pl		cade_looking	J_E.JPG					
Date::		Photog:	р.	F =-					
Code::			R:	Fr:					
Caption	1:								
					Undispla	ayable Image Format			
Path:	C:\Users\CH	RS\Docum	ents\CHRS		· · · ·				
			Phase 1D - 1 quare 1051 -						
File:			cade_looking						
Date::		Photog:	_ •	_					
Code::		Ū	R:	Fr:					
Caption	1.								
•									
					Undient	avablo Imago Format			
					Unuispia	ayable Image Format			
Path:	C:\Users\CH Databases\C		ents\CHRS Phase 1D - 1	1 to 15th					
	St\Database	\Pictures\S	quare 1051 -	Re-Sized\					
File:	629_14th_PI		ar_looking_V	V.JPG					
Date::		Photog:	р.	F					
Code::			R:	Fr:					
PHOTO	OS - B/W OR	NON-DIG							
Photo C	Code	Roll	Frame(s)	Date	Photographer	Caption			
MISCE	LLANEOUS	NOTES D	ΑΤΑ						
Notes:									
PERM	IT DATA								
					Dementer				
Permit I 06/01/1	Issue Date	Ν	lumber Type 1686 Build		Remarks				
00/01/1	030		IVOV DUIIC	I					
Permit I	Notes:								

Short Citation	Туре	Date	Remarks	
Bibliographic Notes:				
SIGNIFICANCE DATA				
Study Unit				
Code Criteria				

Date	Individual	Action
11/8/2010	Litowitz (DDL), Dana	Record Updated
11/8/2010	Litowitz (DDL), Dana	Record Created

ID Number: 1051-0093

BASICS DATA

ID Numbe	er: 1051	-0093	Year I	Built: 1897	Da	ta Source:	Permit	
Number	Extended	Street			Quad	d Type of Ad	ldress	
631		14th Place			NE	Current		
Name(s)				Туре	e of Name			
Single Dv	welling, 631	14th Place, N	I.E.	Con	nmon			
TaxCode1	1 TaxCode	2 TaxCode3	Туре	Exp	olain			
1051/009	3		Square/	Lot Cu	rrent			
OTATUO								
STATUS	PURPUS	E/USE DATA	4					
Resource	Type: Buil	lding		5	Status Cur	rent: Extant	t	
Desig. Sta	atus: Hist	toric		C	Quality:			
Purpose:	Res	idential		C	Condition:	Good		
Function/	Use		Start	Source	Stop		Source	Explain
Resident	ial (Single-F	⁻ amily)	1897	Permit				Historic/Current
CONSTR		DATA						
Construct	ion Event	S	tart	Source	Stop	Sourc	e	Cost Source
Orig Con	struction	1	897	Permit				1500 Permit
Construct	ion Event		Associat	tion		Ass	ociated Na	me
Orig Con	struction		Archited	xt 🗌		Gla	dden, C.H.	

Gladden, C.H.

Reddington, Patrick

Orig Construction Construction Notes:

Orig Construction

PEOPLE/EVENTS DATA

Racial Segregation Status:

SETTING/SHAPE/SIZE DATA

Builder

Owner

Surroundings: Streetscape:	Urban Intact	Cross Reference N	lotes:
Relate to Othr Bldgs	S: Attached		
Relate to Street:	Face on Setback Line		
Massing:	Row Bldg (Rect. Bay)		
Footprint:	L-Shaped		
Number Stories:	2 plus basement		
Bays Wide:	2		
Height:		Outbuilding Type	Contributing Status
Width:	15		
Depth/Length: SqFt: Volume:	28		
Lot Width			
Lot Depth/Length:		Outbuilding Notes:	
Lot SqFt: Acreage:			
Has Driveway:			

STYLE/EXTERIOR DATA

Architectural Style(s)

Queen Anne

Italianate

Exterior & Architectural Notes:

October 2010: This two-story, two-bay single dwelling was constructed in 1897 by builder/architect C.H. Gladden (permit #1436). The dwelling shows the influence of the Queen Anne and Italianate styles and consists of a rectangular main block with a two-story projecting rectangular bay on the façade (west elevation) and a two-story ell on the rear (east) elevation. Set on a solid brick foundation, the brick building is faced with stretcher-bond brick on the façade. The building has a sloping roof ornamented with a boxed metal cornice, brick dentils, and brick corbeling. Fenestration consists of 1/1, double-hung, vinyl-sash windows with rock-faced concrete lug sills and segmental brick arches adorned with brick dentils. Two-course brick stringcourses serve as continuous sills on the first and second stories, and the water table is ornamented with a three-course string. The single-leaf entry has a one-light transom and a segmental brick arches. The two-story ell on the rear elevation is constructed of five-course, American-bond brick. The rear elevation is clad with vinyl siding and is fenestrated with single and paired 1/1, double-hung, vinyl-sash windows and single- and double-leaf doors. A two-story wood deck is located on the rear and is edged with a square-post balustrade.

Site Notes:

October 2010: This single dwelling sits on the east side of the street on a level lot. The building has a setback of approximately five feet from the public brick sidewalk. The back yard is enclosed with a wooden privacy fence.

NOTABLE FEATURES DATA

Component

Feature

EXTERIOR MATERIALS DATA

Roof Component	Material	Color	Treatment	Source	
Wall Component	Material	Color	Treatment	Source	
Structure Component	Material	Feature		Source	
Mata Cala Nista a					

Materials Notes:

WINDOW/DOOR/INTERIOR DATA

Window Location	Aperture Shape	Туре	Lights	Material	
Door Location	Aperture Shape	Туре	Pamels	Material	
Notable Interior Plan(s)			Notable Interior Feature(s)		
Interior Notes:					
PLAN/SURVEY	/DESIGNATION DATA				
Neighborhood:	Capitol Hill		Historic District(s)		
Subdivision:					
Ward/ANC:					
Zoning:			Designation Event(s)		
Contributina:					

Survey(s)				Level(s) of Investigation			
Capitol	Hill - Phase 1D			Permit Research			
				Reconnaissance Survey			
рното	DS - DIGITIZED						
Caption							
				Undisplayable Image Format			
Path:	C:\Users\CHRS\Do	cuments\CHRS					
	Databases\Capitol St\Database\Pictur						
File:	631_14th_Place_N						
Date::	Photog	-					
Code::		R:	Fr:				
Caption	:						
				ling the relation has been a frame of			
				Undisplayable Image Format			
Path:	C:\Users\CHRS\Do Databases\Capitol		1 to 15th				
File:	St\Database\Pictur 631_14th_Place_N						
Date::	Photog		g_oc.jpg				
Code::		R:	Fr:				
Caption	:						
				Undisplayable Image Format			
Path:	C:\Users\CHRS\Do						
	Databases\Capitol St\Database\Pictur						
File:	631_14th_Place_N	_	SW.jpg				
Date:: Code::	Photog	g: R:	Fr:				
рното	DS - B/W OR NON-	DIGITIZED					
Photo C	ode Roll	Frame(s)	Date	Photographer Caption			
MISCE	LLANEOUS NOTE	S DATA					
Notes:							
PERMI	T DATA						
Permit I 05/29/18	ssue Date	Number Type 1436 Build		Remarks			

Permit Notes:				
BIBLIOGRAPHIC DAT	A			
Short Citation	Туре	Date	Remarks	
Bibliographic Notes:				
SIGNIFICANCE DATA				
Study Unit				
Code Criteria				

Date	Individual	Action
11/10/2010	Litowitz (DDL), Dana	Record Updated
11/8/2010	Litowitz (DDL), Dana	Record Updated
11/8/2010	Litowitz (DDL), Dana	Record Created

ID Number: 1051-0094

BASICS DATA

ID Number:	1051-00)94	Year	Built: 18	894 Da	ta Source:	Permit	
Number Ext	tended S	Street			Qua	d Type of Ad	dress	
633	1	4th Place			NE	Current		
Name(s)					Type of Name	e		
Rowhouse, 6	33 14th Pl	ace, N.E.			Common			
TaxCode1 T	axCode2	TaxCode3	Туре		Explain			
1051/0094			Square	/Lot	Current			
STATUS/PU	IRPOSE/I							
Resource Typ					Status Cu	rrent: Extant	1	
Desig. Status:	Histori	ic			Quality:			
Purpose:	Rowho	ouse			Condition:	Good		
Function/Use			Start	Sou	rce Stop)	Source	Explain
Residential (Single-Far	nily)	1894	Perr	nit			Historic/Current
CONSTRUC	TION DA	ТА						
Construction I	Event	S	art	Source	Stop	Sourc	е	Cost Source
Orig Constru	ction	18	394	Permit				1500 Permit
Construction I	Event		Associa	ation		Asso	ociated Na	me
Orig Constru	ction		Builder	r		Wal	dron, Rob	ert
Orig Constru	ction		Owner			Tho	mpson, G	eorge T.
Construction I	Notes:							

One of six rowhouses constructed from the same permit (#1827).

PEOPLE/EVENTS DATA

Racial Segregation Status:

Surroundings:	Urban	Cross Reference	ce Notes:
Streetscape:	Intact		
Relate to Othr Bldgs	🗄 Row (1 of 6)		
Relate to Street:	Face on Line		
Massing:	Row Bldg (Circular Bay)		
Footprint:	L-Shaped		
Number Stories:	2		
Bays Wide:	2	L	
Height:		Outbuilding Type	Contributing Status
Width:	15		
Depth/Length:	28		
SqFt:			
Volume:			
Lot Width			
Lot Depth/Length:		Outbuilding Notes:	
Lot SqFt:			
Acreage:			
Has Driveway:			

Queen Anne Italianate

Exterior & Architectural Notes:

October 2010: This two-story, two-bay rowhouse was constructed in 1894 by Robert Waldron for George T. Thompson and is one of six similar buildings constructed from the same permit (#1827). The dwelling shows the influence of the Queen Anne and Italianate styles and consists of a rectangular main block with a two-story ell on the rear (east) elevation. Set on a solid brick and concrete foundation, the brick building is faced with seven-course American-bond brick on the façade (west elevation). The building has a sloping roof ornamented with a molded metal cornice, brick dentils, and brick corbeling. Fenestration consists of a large one-light fixed vinyl window on the first story and 1/1, double-hung, vinyl-sash windows with header-brick sills and segmental brick arches with drip molding. The single-leaf entry has a one-light transom with a segmental brick arch with drip molding. A concrete stoop with a wood deck spans the width of the façade. Openings on the rear elevation have segmental brick arches and concrete lug sills. The two-story ell on the rear elevation has a sloping roof pierced by an interior brick chimney with a plain cap. The ell is fenestrated with 1/1, double-hung, vinyl-sash windows with segmental arches.

Site Notes:

October 2010: This single dwelling sits on the east side of the street on a level lot. The building has a setback of approximately five feet from the public brick sidewalk. The back yard is enclosed with a wooden privacy fence.

NOTABLE FEATURES DATA

Component	Fe	ature				
	RIALS DATA					
Roof Component	Material	Color	Treatment	Source		
Wall Component	Material	Color	Treatment	Source		
Structure Component	Material	Feature		Source		
Materials Notes:						
WINDOW/DOOR/IN	ITERIOR DATA					
Window Location	Aperture Shape	Туре		Lights	Material	
Door Location	Aperture Shape	Туре		Pamels	Material	

Notable Interior Plan(s)

Notable Interior Feature(s)

Interior Notes:

PLAN/SURVEY/DESIGNATION DATA

Neighborhood:	Capitol Hill	Historic District(s)
Subdivision:		
Ward/ANC:		
Zoning:		Designation Event(s)
Contributing:		

Survey((s)				Level(s) of Investigation	
Capitol	Hill - Phase 1	D			Permit Research	
					Reconnaissance Survey	
PHOT	OS - DIGITIZ	ED				
Caption	1:					
•						
					Undianla vable Ima	ao Format
				_	Undisplayable Ima	ge Format
Path:	C:\Users\CH Databases\C					
	St\Database	\Pictures\S	quare 10	51 - Re-Sized\		
File:	633_14th_PI		cade_loo	king_E.JPG		
Date::		Photog:	р.	Γ.		
Code::			R:	Fr:		
Caption	1:					
					Undisplayable Ima	ge Format
Path:	C:\Users\CH	IRS\Docum	ents\CHF	s		-
) - 11 to 15th 51 - Re-Sized\		
File:			-	king_SE.JPG		
Date::		Photog:		u _		
Code::		Ū	R:	Fr:		
Caption	1.					
•						
					Undisplayable Ima	ao Eormat
				-	Undisplayable Ima	ge Format
Path:	C:\Users\CH Databases\C					
	St\Database	\Pictures\S	quare 10	51 - Re-Sized\		
File:	633_14th_PI		ar_lookir	lg_W.JPG		
Date::		Photog:	D.	F		
Code::			R:	Fr:		
PHOTO	OS - B/W OR	NON-DIG				
Photo C	Code	Roll	Frame(s) Da	e Photographer Caption	
MISCE	LLANEOUS	NOTES D	ΑΤΑ			
Notes:						
PERM	IT DATA					
					De se eri e	
Permit I 06/11/1	Issue Date	Ν	lumber T 1827 B		Remarks	
00/11/1	034		1021 B			
Permit I	Notes:					

Short Citation	Туре	Date	Remarks	
Bibliographic Notes:				
SIGNIFICANCE DATA				
Study Unit				
Code Criteria				

Date	Individual	Action
11/8/2010	Litowitz (DDL), Dana	Record Updated
11/8/2010	Litowitz (DDL), Dana	Record Created

ID Number: 1051-0095

BASICS DATA

ID Number:	1051-	0095	Year	Built: 1894	Da	ta Source:	Permit	
Number E	xtended	Street			Qua	d Type of Add	ress	
635		14th Place			NE	Current		
Name(s)				Туре	of Name	9		
Rowhouse,	635 14th	Place, N.E.		Com	mon			
TaxCode1	TaxCode2	2 TaxCode3	Туре	Exp	lain			
1051/0095			Square	/Lot Cur	rent			
STATUS/P	URPOSE	E/USE DATA						
Resource Ty				S	tatus Cur	rent: Extant		
Desig. Statu	s: Histo	oric		Q	uality:			
Purpose:	Row	house		С	ondition:	Good		
Function/Us	e		Start	Source	Stop	S	Source	Explain
Residential	(Single-Fa	amily)	1894	Permit				Historic/Current
CONSTRU		ATA						
Construction	n Event	S	tart	Source	Stop	Source	•	Cost Source
Orig Constr	ruction	18	394	Permit				1500 Permit
Construction	n Event		Associa	ation		Asso	ciated Na	me
Orig Constr	uction		Builder	r		Wald	ron, Rob	ert
Orig Constr	uction		Owner			Thon	npson, G	eorge T.
Construction	Notes:							

One of six rowhouses constructed from the same permit (#1827).

PEOPLE/EVENTS DATA

Racial Segregation Status:

Surroundings:	Urban		Cross Reference	Notes:
Streetscape:	Intact			
Relate to Othr Bldgs	: Row (1 of 6)			
Relate to Street:	Face on Line			
Massing:	Row Building/Front Porch	1		
Footprint:	L-Shaped			
Number Stories:	2			
Bays Wide:	2			
Height:		Outbuild	ling Type	Contributing Status
Width:	15			
Depth/Length:	28			
SqFt:				
Volume:				
Lot Width				
Lot Depth/Length:		Outbuild	ding Notes:	
Lot SqFt:				
Acreage:				
Has Driveway:				

Queen Anne Italianate

Exterior & Architectural Notes:

October 2010: This two-story, two-bay rowhouse was constructed in 1894 by Robert Waldron for George T. Thompson and is one of six similar buildings constructed from the same permit (#1827). The dwelling shows the influence of the Queen Anne and Italianate styles and consists of a rectangular main block with a two-story ell on the rear (east) elevation. Set on a solid brick and concrete foundation, the brick building is faced with seven-course American-bond brick on the façade (west elevation). The building has a sloping roof ornamented with a molded metal cornice, brick dentils, and brick corbeling. Fenestration consists of single and paired 1/1, double-hung, vinyl-sash windows with concrete lug sills and two-course segmental brick arches with drip molding. The single-leaf entry has a one-light transom with a segmental brick arch and drip molding. A one-story, two-bay porch spans the width of the façade. It sits on a solid concrete foundation and has a shed roof of asphalt shingles supported by chamfered wood posts. It is edged by a square-post wood balustrade. Openings on the rear elevation have segmental brick arches and concrete lug sills. The two-story ell on the rear elevation is parged and has a sloping roof pierced by an interior brick chimney with a plain cap. The ell is fenestrated with 1/1, double-hung, vinyl-sash windows with concrete lug sills and segmental arches. A single-leaf door is located on the north side of the ell and is sheltered by an asphalt-shingled shed-roof hood.

Site Notes:

October 2010: This single dwelling sits on the east side of the street on a level lot. The building has a setback of approximately five feet from the public brick sidewalk. The back yard is enclosed with a metal chain-link fence.

NOTABLE FEATURES DATA

Component

Feature

EXTERIOR MATERIALS DATA

Roof Component	Material	Color	Treatment	Source	
Wall Component	Material	Color	Treatment	Source	
Structure Component	Material	Feature		Source	
Materials Notes:					

WINDOW/DOOR/INTERIOR DATA

Window Location	Aperture Shape	Туре	Lights	Material	
Door Location	Aperture Shape	Туре	Pamels	Material	
Notable Interior Pl	an(s)		Notable Interior Feature(s)		
Interior Notes:					
PLAN/SURVEY	/DESIGNATION DATA				
Neighborhood:	Capitol Hill		Historic District(s)		
Subdivision:					
Ward/ANC:					
Zoning:			Designation Event(s)		
Contributing:					

Survey((s)			Level(s) of Investigation				
Capitol Hill - Phase 1D				Permit Research				
				Reconnaissance Se	urvey			
рнот	OS - DIGITIZED							
Caption	1.							
				Undispla	ayable Image Format			
Path:	C:\Users\CHRS\Doo			_				
	Databases\Capitol							
File:	635_14th_Place_NE							
Date::	Photog							
Code::		R:	Fr:					
Caption	1:							
				Undispla	ayable Image Format			
Path:	C:\Users\CHRS\Doo	uments\CHRS			ge i ennat			
	Databases\Capitol	Hill Phase 1D - 1						
File:	St\Database\Picture 635_14th_Place_NE	-						
Date::	Photog							
Code::	-	R:	Fr:					
Caption	1:							
				Undispla	ayable Image Format			
Path:	C:\Users\CHRS\Doo			· · · ·				
	Databases\Capitol							
File:	635_14th_Place_NE	-						
Date::	Photog	:						
Code::		R:	Fr:					
PHOT	OS - B/W OR NON-	DIGITIZED						
Photo C		Frame(s)	Date	Photographer	Caption			
MISCE	ELLANEOUS NOTE	S DATA						
Notes:								
PERM	IT DATA							
	Issue Date	Number Type		Remarks				
06/11/1	894	1827 Build						

Permit Note	es:				
BIBLIOGE	RAPHIC DATA				
Short Citati	on	Туре	Date	Remarks	
Bibliograph	ic Notes:				
SIGNIFIC	ANCE DATA]
Study Unit					
Code	Criteria				

Date	Individual	Action
11/9/2010	Litowitz (DDL), Dana	Record Updated
11/9/2010	Litowitz (DDL), Dana	Record Created

ID Number: 1051-0096

BASICS DATA

ID Number	: 1051-	0096	Yea	r Built: <i>'</i>	1894	Da	ta Source:	Permit	
Number	Extended	Street				Qua	d Type of Ad	dress	
637		14th Place				NE	Current		
Name(s)					Туре	of Name	e		
Rowhouse	e, 637 14th I	Place, N.E.			Comr	non			
TaxCode1	TaxCode2	TaxCode3	3 Туре		Expla	ain			
1051/0096			Squar	e/Lot	Curr	ent			
STATUS/	PURPOSE	USE DAT	Α						
	Type: Build				St	atus Cu	rrent: Extant		
Desig. Stat	us: Histo	oric			Qı	uality:			
Purpose:	Row	house			Co	ondition:	Good		
Function/U	se		Start	So	urce	Stop)	Source	Explain
Residentia	ll (Single-Fa	amily)	1894	Pe	rmit				Historic/Current
CONSTR	UCTION D	ΑΤΑ							
Constructio	on Event	5	Start	Source	е	Stop	Sourc	е	Cost Source
Orig Cons	truction	,	1894	Permi	t				1500 Permit
Constructio	on Event		Associ	ation			Ass	ociated Na	ame
Orig Cons	truction		Builde	r			Wal	dron, Rob	pert
Orig Cons	truction		Owner				Tho	mpson, G	eorge T.
Constructio	on Notes:								
One of six	rowhouses	s constructe	ed from tl	ne same	permit	: (#1827).		

One of six rowhouses constructed from the same permit (#1827).

PEOPLE/EVENTS DATA

Racial Segregation Status:

Surroundings:	Urban	Cross Refere	nce Notes:
Streetscape:	Intact		
Relate to Othr Bldgs	E Row (1 of 6)		
Relate to Street:	Face on Line		
Massing:	Row Building/Front Porch		
Footprint:	L-Shaped		
Number Stories:	2		
Bays Wide:	2	<u>.</u>	
Height:		Outbuilding Type	Contributing Status
Width:	15		
Depth/Length:	28		
SqFt:			
Volume:			
Lot Width			
Lot Depth/Length:		Outbuilding Notes:	
Lot SqFt:			
Acreage:			
Has Driveway:			

Queen Anne Italianate

Exterior & Architectural Notes:

October 2010: This two-story, two-bay rowhouse was constructed in 1894 by Robert Waldron for George T. Thompson and is one of six similar buildings constructed from the same permit (#1827). The dwelling shows the influence of the Queen Anne and Italianate styles and consists of a rectangular main block with a two-story ell on the rear (east) elevation. Set on a solid brick and concrete foundation, the brick building is faced with seven-course American-bond brick on the façade (west elevation). The building has a sloping roof ornamented with a molded metal cornice, brick dentils, and brick corbeling. Fenestration consists of single and paired 1/1, double-hung, vinyl-sash windows with stone sills and two-course segmental brick arches with drip molding. The single-leaf entry has a one-light transom with a segmental brick arch and drip molding. A one-story, two-bay porch spans the width of the façade. It sits on a solid concrete foundation and has a shed roof of standing-seam metal supported by square wood posts. It is edged by a square-post wood balustrade. The rear elevation of the main block and the ell are parged. They are fenestrated with 1/1, double-hung, vinyl-sash windows with brick sills and segmental arches. A single-leaf entry is located on the south side of the ell and was not visible from the alley. An interior brick chimney with a plain cap pierces the sloping roof of the ell.

Site Notes:

October 2010: This rowhouse sits on the east side of the street on a level lot. The building has a setback of approximately five feet from the public brick sidewalk. The back yard is enclosed with a metal chain-link fence.

NOTABLE FEATURES DATA

Component	Fea	ature				
EXTERIOR MATE	RIALS DATA					
Roof Component	Material	Color	Treatment	Source		
Wall Component	Material	Color	Treatment	Source		
Structure Component	t Material	Feature		Source		
Materials Notes:						
WINDOW/DOOR/II	NTERIOR DATA Aperture Shape	Туре	Li	ghts	Material	
Door Location	Aperture Shape	Туре	Pa	amels	Material	
Notable Interior Plan(s)		Notable Interior F	eature(s)		
Interior Notes:						
PLAN/SURVEY/DE	ESIGNATION DATA	Δ]
Neighborhood: Ca Subdivision: Ward/ANC:	apitol Hill		Historic District(s)		

Zoning: Contributing:

Survey(s)					Level(s) of Investigation				
Capitol Hill - Phase 1D					Permit Research Reconnaissance Survey				
PHOT	OS - DIGITI	ZED							
Captior	n:								
Path:			nents\CHRS I Phase 1D - 11 t	o 15th	Undispla	ayable Image Format			
	St\Databas	se\Pictures\	Square 1051 - R	e-Sized\					
File:	637_14th_	Place_NE_f	acade_looking_	NE.JPG					
Date::		Photog:	D.	F					
Code::			R:	Fr:					
Captior	า:								
					Undispla	ayable Image Format			
Path:	Databases	Capitol Hill	nents\CHRS I Phase 1D - 11 t Square 1051 - R						
File:			acade_looking_						
Date::		Photog:	_ •						
Code::		0	R:	Fr:					
Captior	า:								
					Undisnla	ayable Image Format			
Path:			ments\CHRS		ondispla	ayable illage i offiat			
			l Phase 1D - 11 1 Square 1051 - R						
File:			ear_looking_W.						
Date::		Photog:							
Code::			R:	Fr:					
PHOT	OS - B/W O	R NON-DI	GITIZED						
Photo (Code	Roll	Frame(s)	Date	Photographer	Caption			
MISCE	ELLANEOU	S NOTES I	DATA						
Notes:									
PERM	IIT DATA								
Permit	Issue Date		Number Type		Remarks				
06/11/1			1827 Build		. toto				
Permit	INOTES:								

Short Citation	Туре	Date	Remarks	
Bibliographic Notes:				
SIGNIFICANCE DATA				
Study Unit				
Code Criteria				

Date	Individual	Action
11/9/2010	Litowitz (DDL), Dana	Record Updated
11/9/2010	Litowitz (DDL), Dana	Record Created

ID Number: 1051-0097

BASICS DATA

ID Number:	1051-0	0097	Year	Built: 18	94 Da	ta Source:	Permit	
Number E	xtended	Street			Qua	d Type of Ad	dress	
639		14th Place			NE	Current		
Name(s)				٦	Type of Name	e		
Rowhouse,	639 14th F	Place, N.E.		(Common		_	
TaxCode1	TaxCode2	TaxCode3	Туре		Explain			
1051/0097			Square	e/Lot	Current		_	
STATUS/P	URPOSE	USE DAT	4					
Resource Ty	/pe: Build	ling			Status Cu	rrent: Extant	:	
Desig. Statu	s: Histo	oric			Quality:			
Purpose:	Rowl	house			Condition:	Good		
Function/Us	e		Start	Sour	ce Stop)	Source	Explain
Residential	(Single-Fa	amily)	1894	Pern	nit			Historic/Current
CONSTRU		ΑΤΑ						
Construction	n Event	S	Start	Source	Stop	Sourc	е	Cost Source
Orig Constr	uction	1	894	Permit				1500 Permit
Construction	n Event		Associa	ation		Ass	ociated Na	me
Orig Constr	ruction		Builde	r		Wal	dron, Rob	ert
Orig Constr	ruction		Owner			Tho	mpson, G	eorge T.
Construction	Notes:							
One of six r	owhouses	s constructe	d from th	ne same p	ermit (#1827).		

PEOPLE/EVENTS DATA

Racial Segregation Status:

Surroundings:	Urban	Cross Reference No	otes:
Streetscape:	Intact		
Relate to Othr Bldgs	s: Row (1 of 6)		
Relate to Street:	Face on Line		
Massing:	Row Building/Front Porch		
Footprint:	L-Shaped		
Number Stories:	2		
Bays Wide:	2		
Height:		Outbuilding Type	Contributing Status
Width:	15		
Depth/Length:	28		
SqFt:			
Volume:			
Lot Width			
Lot Depth/Length:		Outbuilding Notes:	
Lot SqFt:			
Acreage:			
Has Driveway:			

Queen Anne Italianate

Exterior & Architectural Notes:

October 2010: This two-story, two-bay rowhouse was constructed in 1894 by Robert Waldron for George T. Thompson and is one of six similar buildings constructed from the same permit (#1827). The dwelling shows the influence of the Queen Anne and Italianate styles and consists of a rectangular main block with a two-story ell on the rear (east) elevation. Set on a solid brick and concrete foundation, the brick building is faced with seven-course American-bond brick on the façade (west elevation). The building has a sloping roof ornamented with a molded metal cornice, brick dentils, and brick corbeling. Fenestration consists of single and paired 1/1, double-hung, vinyl-sash windows with concrete sills and two-course segmental brick arches with drip molding. The single-leaf entry has a one-light transom with a segmental brick arch and drip molding. A one-story, two-bay porch spans the width of the façade. It sits on a solid concrete foundation and has an asphalt-shingled shed roof supported by metal filigree posts. It is edged by a metal balustrade. The rear elevation of the main block and the ell are fenestrated with 1/1, double-hung, vinyl-sash windows with concrete lug sills and two-course brick segmental arches. A single-leaf entry is located on the north side of the ell and was not visible from the alley. An interior brick chimney with a plain cap pierces the sloping roof of the ell.

Site Notes:

October 2010: This rowhouse sits on the east side of the street on a level lot. The building has a setback of approximately five feet from the public brick sidewalk. The back yard is enclosed with a metal chain-link fence.

NOTABLE FEATURES DATA

Component	Feat	ure				
EXTERIOR MATE	RIALS DATA					
Roof Component	Material	Color	Treatment	Source		
Wall Component	Material	Color	Treatment	Source		
Structure Component	Material	Feature		Source		
Materials Notes:						
WINDOW/DOOR/II						
Window Location	Aperture Shape	Туре		Lights	Material	
	Aperture Shape	Туре		Pamels	Material	
Door Location		Туре	Notable Interior		Material	
Door Location		Туре			Material	

Neighborhood: Subdivision:	Capitol Hill	Historic District(s)
Ward/ANC:		
Zoning:		Designation Event(s)
Contributing:		

Survey((s)					Level(s) of Investiga	tion
Capitol	Hill - Phase 1	D				Permit Research	
						Reconnaissance S	urvey
PHOT	OS - DIGITIZI	ED					
Caption	1:						
•							
						Undiant	wable Image Formet
						Undispla	ayable Image Format
Path:	C:\Users\CH			RS D - 11 to 15th			
	St\Database	Pictures\S	quare 10	051 - Re-Sized	Ν		
File:	639_14th_Pl		cade_loo	oking_E.jpg			
Date::		Photog:	р.	Γ			
Code::			R:	Fr:			
Caption	1:						
						Undispla	ayable Image Format
Path:	C:\Users\CH	RS\Docum	ents\CH	RS		-	
				D - 11 to 15th)51 - Re-Sized	N		
File:			-	oking_NE.JPC			
Date::		Photog:		•			
Code::		0	R:	Fr:			
Caption	1.						
•							
						Undient	wable Image Format
						Unuispia	ayable Image Format
Path:	C:\Users\CH Databases\C			RS D - 11 to 15th			
	St\Database	Pictures\S	quare 10)51 - Re-Sized	Ν		
File:	639_14th_PI		ar_looki	ng_W.jpg			
Date::		Photog:	Ρ.	Γ			
Code::			R:	Fr:			
	OS - B/W OR	NON-DIG					
Photo C	Code	Roll	Frame	(s) D	late	Photographer	Caption
MISCE	LLANEOUS	NOTES D	ATA				
Notes:							
L							
PERM	IT DATA						
				F		l	
	Issue Date	N	umber 7		R	emarks	
06/11/1	034		1021	Sullu			
Permit I	Notes:						

Short Citation	Туре	Date	Remarks	
Bibliographic Notes:				
SIGNIFICANCE DATA				
Study Unit				
Code Criteria				

Date	Individual	Action
11/9/2010	Litowitz (DDL), Dana	Record Updated
11/9/2010	Litowitz (DDL), Dana	Record Created

ID Number: 1051-0098

BASICS DATA

ID Number:	1051-0	098	Year	Built: 1894	Da	ta Source:	Permit	
Number Ex	tended	Street			Qua	d Type of Add	ress	
641		14th Place			NE	Current		
Name(s)				Туре	of Name	9		
Rowhouse, 6	641 14th P	lace, N.E.		Com	mon			
TaxCode1 T	axCode2	TaxCode3	Туре	Exp	lain			
1051/0098			Square	/Lot Cur	rent			
STATUS/PL	JRPOSE/	USE DATA						
Resource Typ	e: Build	ing		S	tatus Cur	rrent: Extant		
Desig. Status	Histo	ric		Q	uality:			
Purpose:	Rowh	ouse		С	ondition:	Good		
Function/Use			Start	Source	Stop	s s	ource	Explain
Residential (Single-Fa	mily)	1894	Permit				Historic/Current
CONSTRUC		ATA						
Construction	Event	S	tart	Source	Stop	Source		Cost Source
Orig Constru	ction	1	894	Permit				1500 Permit
Construction	Event		Associa	ation		Assoc	ciated Na	me
Orig Constru	ction		Builde	r		Wald	ron, Rob	ert
Orig Constru	ction		Owner			Thom	npson, G	eorge T.
Construction I	Notes:							

One of six rowhouses constructed from the same permit (#1827).

PEOPLE/EVENTS DATA

Racial Segregation Status:

Surroundings:	Urban	Cross Reference Notes:	
Streetscape:	Intact		
Relate to Othr Bldgs	E Row (1 of 6)		
Relate to Street:	Face on Line		
Massing:	Row Building/Front Porch		
Footprint:	L-Shaped		
Number Stories:	2		
Bays Wide:	2		
Height:		Outbuilding Type	Contributing Status
Width:	15		
Depth/Length:	28		
SqFt:			
Volume:			
Lot Width			
Lot Depth/Length:		Outbuilding Notes:	
Lot SqFt:			
Acreage:			
Has Driveway:			

Queen Anne Italianate

Exterior & Architectural Notes:

October 2010: This two-story, two-bay rowhouse was constructed in 1894 by Robert Waldron for George T. Thompson and is one of six similar buildings constructed from the same permit (#1827). The dwelling shows the influence of the Queen Anne and Italianate styles and consists of a rectangular main block with a two-story ell on the rear (east) elevation. Set on a solid brick and concrete foundation, the brick building is faced with seven-course American-bond brick on the façade (west elevation). The building has a sloping roof ornamented with a molded metal cornice, brick dentils, and brick corbeling. Fenestration consists of single and paired 1/1, double-hung, vinyl-sash windows with stone sills and two-course segmental brick arches with drip molding. The single-leaf entry has a one-light transom with a segmental brick arch and drip molding. A one-story, two-bay porch spans the width of the façade. It sits on a solid concrete foundation and has a shed roof of standing-seam metal supported by square wood posts. It is edged by a square-post wood balustrade. The rear elevation of the main block and the ell are fenestrated with 1/1, double-hung, vinyl-sash windows with brick sills and two-course segmental brick arches. A single-leaf entry is located on the south side of the ell and was not visible from the alley. An interior brick chimney with a plain cap pierces the sloping roof of the ell.

A one-story enclosed porch is located on the rear of the ell. The wood-frame structure is clad with vinyl German siding and has a shed roof covered with asphalt. It is fenestrated with paired one-light vinyl sliding windows.

Site Notes:

October 2010: This rowhouse sits on the east side of the street on a level lot. The building has a setback of approximately five feet from the public brick sidewalk. The back yard is enclosed with a metal chain-link fence.

NOTABLE FEATURES DATA

Feature

EXTERIOR MATERIALS DATA

Roof Component	Material	Color	Treatment	Source
Wall Component	Material	Color	Treatment	Source
Structure Component	Material	Feature		Source
Materials Notes:				

WINDOW/DOOR/INTERIOR DATA

Window Location	Aperture Shape	Туре	Lights	Material	
Door Location	Aperture Shape	Туре	Pamels	Material	
Notable Interior Plar	n(s)		Notable Interior Feature(s)		
Interior Notes:					
PLAN/SURVEY/D	ESIGNATION DATA				

Neighborhood:	Capitol Hill
Subdivision:	
Ward/ANC:	

Historic District(s)

Zoning: Contributing:

Survey(s)

Capitol Hill - Phase 1D

Designation Event(s)

Level(s) of Investigation

Permit Research Reconnaissance Survey

- -

- -

PHOTOS - DIGITIZED

Caption:

U	aisp	nayai	nage i	ormat

_

Path: File:	C:\Users\CHRS\Documents\CHRS Databases\Capitol Hill Phase 1D - 11 to 15th St\Database\Pictures\Square 1051 - Re-Sized\ 641_14th_Place_NE_facade_looking_NE.JPG
Date::	Photog:
Code::	R: Fr:

Caption:

Undisplayable Image Format

Path:	C:\Users\CHRS\Document Databases\Capitol Hill Pha St\Database\Pictures\Squa	ase 1D -	11 to 15th	
File:	641_14th_Place_NE_facad	de_looki	ng_SE.JPG	
Date::	Photog:			
Code::		R:	Fr:	
Caption:				
				Undisplayable Image Format
Path:	C:\Users\CHRS\Document Databases\Capitol Hill Pha St\Database\Pictures\Squa	ase 1D -	11 to 15th	
File:	641_14th_Place_NE_facad G	de_looki	ng_SE_2.JP	
Date::	Photog:			
Code::		R:	Fr:	
Caption:				

Undisplayable Image Format

Path:	C:\Users\CHRS\Docume Databases\Capitol Hill F St\Database\Pictures\Sc	hase 1D -	11 to 15th
File:	641_14th_Place_NE_rea	ar_looking	_W.JPG
Date::	Photog:		
Code::		R:	Fr:

PHOTOS - B/W OR NON-DIGITIZED								
Photo Code	Roll	Fram	ie(s)	Date	Photogra	apher	Caption	
MISCELLANEC		S DATA						
Notes:								
PERMIT DATA								
Permit Issue Date)	Number	Туре		Remarks			
06/11/1894		1827	Build					
Permit Notes:								
BIBLIOGRAPH	IC DATA							
Short Citation				Туре	Date	Remarks		
Bibliographic Note	es:							
SIGNIFICANCE	DATA							
Study Unit								
Code C	riteria						_	

Date	Individual	Action
11/9/2010	Litowitz (DDL), Dana	Record Updated
11/9/2010	Litowitz (DDL), Dana	Record Created

ID Number: 1051-0099

BASICS DATA

ID Number:	1051-	0099	Yea	r Built: 189	4 Da	ta Source:	Permit	:
Number E	Extended	Street			Qua	d Type of Ad	dress	
643		14th Plac	e		NE	Current		
Name(s)				Ту	/pe of Name	e		
Rowhouse,	, 643 14th	Place, N.E.		Co	ommon			
TaxCode1	TaxCode2	2 TaxCode	e3 Type	E	xplain			
1051/0099			Square	e/Lot C	Current			
STATUS/F	PURPOSE	E/USE DA	ТА					
Resource T					Status Cu	rrent: Extant	:	
Desig. Statu	us: Hist e	oric			Quality:			
Purpose:	Row	house			Condition:	Poor		
Function/Us	e		Start	Source	e Stop)	Source	Explain
Residential	(Single-F	amily)	1894	Permi	t			Historic/Current
CONSTRU		ΑΤΑ						
Construction	n Event		Start	Source	Stop	Sourc	е	Cost Source
Orig Const	ruction		1894	Permit				1500 Permit
Construction	n Event		Associ	ation		Ass	ociated Na	ame
Orig Construction		Builde	r		Wal	dron, Ro	bert	
Orig Const	ruction		Owner			Tho	mpson, C	George T.
Construction	n Notes:							
One of six	rowhouse	s construc	ted from th	ne same per	rmit (#1827).		

PEOPLE/EVENTS DATA

Racial Segregation Status:

Surroundings:	Urban	Cross Reference	Notes:
Streetscape:	Intact		
Relate to Othr Bldg	s: Row End (1 of 6)		
Relate to Street:	Face on Setback Line		
Massing:	Row Building/Flat Front		
Footprint:	L-Shaped		
Number Stories:	2		
Bays Wide:	2		
Height:		Outbuilding Type	Contributing Status
Width:	15		
Depth/Length:	28		
SqFt:			
Volume:			
Lot Width			
Lot Depth/Length:		Outbuilding Notes:	
Lot SqFt:			
Acreage:			
Has Driveway:			

Queen Anne Italianate

Exterior & Architectural Notes:

October 2010: This two-story, two-bay rowhouse was constructed in 1894 by Robert Waldron for George T. Thompson and is one of six similar buildings constructed from the same permit (#1827). The dwelling shows the influence of the Queen Anne and Italianate styles and consists of a rectangular main block with a two-story ell on the rear (east) elevation. Set on a solid brick and concrete foundation, the brick building is faced with seven-course American-bond brick on the façade (west elevation). The building has a sloping roof ornamented with a molded metal cornice, brick dentils, and brick corbeling. An interior brick chimney with a plain cap pierces the roof. Fenestration consists of single and paired 1/1, double-hung, wood- and vinyl-sash windows with concrete sills and two-course segmental brick arches with drip molding. The single-leaf entry has a one-light transom with a segmental brick arch and drip molding. The twostory ell is fenestrated with 1/1, double-hung, vinyl-sash windows with concrete lug sills and two-course segmental brick arches. A single-leaf entry on the rear of the ell has a one-light transom and segmental brick arch. An interior brick chimney with a plain cap pierces the sloping roof of the ell.

A one-story pop-up addition was constructed on the roof of the main block ca. 1985. The wood-frame structure is clad with T-111 siding and has a shed roof with wide overhanging boxed eaves. Fenestration was not visible.

Site Notes:

October 2010: This rowhouse sits on the east side of the street on a level lot. The building has a setback of approximately five feet from the public brick sidewalk. The back yard is enclosed with a wood privacy fence.

NOTABLE FEATURES DATA

Com	non	ont
Com	pon	ent

Feature

EXTERIOR MATERIALS DATA

Roof Component	Material	Color	Treatment	Source	
Wall Component	Material	Color	Treatment	Source	
Structure Component	Material	Feature		Source	
	Material	reature		Source	

Materials Notes:

WINDOW/DOOR/INTERIOR DATA

Window Location	Aperture Shape	Туре	Lights	Material
Door Location	Aperture Shape	Туре	Pamels	Material
Notable Interior P	lan(s)		Notable Interior Feature(s)	
Interior Notes:]
PLAN/SURVEY	/DESIGNATION DATA			
Neighborhood:	Capitol Hill		Historic District(s)	
Subdivision:	•			
Ward/ANC:				
Zoning:			Designation Event(s)	
				<u> </u>

Survey	(s)			Level(s) of Investigation			
Capitol	Hill - Phase 1D			Permit Research			
				Reconnaissance Su	ırvey		
PHOT	OS - DIGITIZED						
Caption	1:						
				Undiente	ayable Image Format		
Path:	C:\Users\CHRS\Do	cuments\CHRS		Unuispie	ayable image i brinat		
		Hill Phase 1D - 11 f es\Square 1051 - R					
File:		E_facade_looking_					
Date:: Code::	Photog	-	Fr:				
Caption	ı.	κ.					
Caption							
				Undispla	ayable Image Format		
Path:	C:\Users\CHRS\Do	cuments\CHRS Hill Phase 1D - 11 t	o 15th				
	St\Database\Pictur	es\Square 1051 - R	e-Sized\				
File: Date::		E_facade_looking_	SE.jpg				
Code::	Photo	-	Fr:				
Caption	1:						
				Undispla	ayable Image Format		
Path:	C:\Users\CHRS\Do Databases\Capitol	cuments\CHRS Hill Phase 1D - 11 f	o 15th				
File:		es\Square 1051 - R E_rear_looking_SW					
Date::	Photog	-	Ibâ				
Code::		-	Fr:				
рнот	OS - B/W OR NON-	-DIGITIZED					
Photo C		Frame(s)	Date	Photographer	Caption		
MISCE	ELLANEOUS NOTE	S DATA					
Notes:							
PERM	IT DATA						
	Issue Date	Number Type		Remarks			
06/11/1	894	1827 Build					

Contributing:

Permit Note	es:				
BIBLIOGE	RAPHIC DATA				
Short Citati	on	Туре	Date	Remarks	
Bibliograph	ic Notes:				
SIGNIFIC	ANCE DATA]
Study Unit					
Code	Criteria				

Date	Individual	Action
11/9/2010	Litowitz (DDL), Dana	Record Updated
11/9/2010	Litowitz (DDL), Dana	Record Created

ID Number: 1051-0196

BASICS DATA

ID Numbe	r: 10 5	1-0196	Year Built:	1940	Da	ta Source:	Perm
Number	Extended	Street			Qua	d Type of Ad	dress
608		14th Plac	ce		NE	Current	
Name(s)				Туре с	of Name)	
Multiple D	Owelling,	608 14th Pla	ice, N.E.	Comm	non		
608 Lofts				Currer	nt		
TaxCode1	TaxCoo	e2 TaxCoo	le3 Type	Expla	in		
1051/0196	5		Square/Lot	Curre	ent		

STATUS/PURPOSE/USE DATA

Resource Type:	Building		Sta	atus Currer	nt: Extant	
Desig. Status:	Historic		Qu	ality:		
Purpose:	Residential		Co	ndition:	Good	
Function/Use		Start	Source	Stop	Source	Explain
Residential (Mu	ulti-Family)	1940	Permit			Historic/Current

CONSTRUCTION DATA

Construction Event	Start	Source	Stop	Source	Cost Source		
Orig Construction	1940	Permit			6000 Permit		
Construction Event	Asso	ciation		Associated Name			
Orig Construction	Archi	tect		Santmyers, George T.			
Orig Construction	Build	er		H & J Construction Company			
Orig Construction	Owne	er		H & J Construction Company			
Construction Notes:							
One of five buildings cons	tructed from t	he same perm	it (#234960)				

PEOPLE/EVENTS DATA

Racial Segregation Status:

SETTING/SHAPE/SIZE DATA

Surroundings:	Urban	Cross Reference N	Notes:
Streetscape:	Intact		
Relate to Othr Bldgs	Attached		
Relate to Street:	Face on Setback Line		
Massing:	Row Building/Flat Front		
Footprint:	T-Shaped		
Number Stories:	2		
Bays Wide:	3		
Height:		Outbuilding Type	Contributing Status
Width:			
Depth/Length:			
SqFt:			
Volume:			
Lot Width			
Lot Depth/Length:		Outbuilding Notes:	
Lot SqFt:			
Acreage:			
Has Driveway:			

STYLE/EXTERIOR DATA

Architectural Style(s)

Modern

Exterior & Architectural Notes:

October 2010: This two-story, three-bay apartment building was constructed in 1940 by owner/builder H&J Construction Company. Designed by George T. Santmyers, the building is one of five similar apartment buildings constructed from the same permit (#234960). Evoking the Modern Movement, this four-unit building sits on a solid concrete-block foundation and is constructed of concrete blocks faced with six-course, American-bond brick. It has a flat roof edged with a molded denticulated metal cornice and a large exterior brick chimney with a plain cap is located on the rear (west) elevation. Ornamentation is limited to pressed brick panels on the frieze and multiple single-course stringcourses on the outer edges of the façade. Fenestration consists of paired 1/1, double-hung, vinyl-sash windows with brick rowlock sills and a three-course continuous brick lintel. The single-leaf entry is framed by brick pilasters and capped by a stacked brick panel. The center bay above the entry contains a window opening infilled with a concrete panel. The rear elevation is fenestrated with paired 1/1, double-hung, vinyl-sash windows with brick rowlock sills and single-leaf doors. A two-story concrete deck is located on the rear and is supported by brick posts. It is edged by a metal railing and has a spiral metal stair.

Site Notes:

October 2010: This apartment building sits on the west side of the street on a level lo	ot edged by a low brick wall. The
building has a setback of approximately five feet from the public brick sidewalk. The	e back yard is paved with concrete
and serves as a parking area.	

NOTABLE FEATURES DATA

Component	Fea	ature			
EXTERIOR MATERIA	LS DATA				
Roof Component	Material	Color	Treatment	Source	
Wall Component	Material	Color	Treatment	Source	
Structure Component	Material	Feature		Source	
Materials Notes:					

WINDOW/DOOR/INTERIOR DATA

Window Location	Aperture Shape	Туре	Lights	Material				
Door Location	Aperture Shape	Туре	Pamels	Material				
		.,,,,,,,,,,,,,,,,,,,,,,,,,,,,,,,,,,,,,,						
Notable Interior Plar	n(s)		Notable Interior Feature(s)					
Interior Notes:								
PLAN/SURVEY/D	ESIGNATION DATA							
Neighborhood:	Capitol Hill		Historic District(s)					
Subdivision: Ward/ANC:								
Zoning:			Designation Event(s)					
Contributing:								
Survey(s)			Level(s) of Investigation					
Capitol Hill - Phase	e 1D		Permit Research					
			Reconnaissance Survey					

PHOTOS - DIGITIZED

Caption:

Undisplayable Image Format

C	Path: C:\Users\CHRS\Documents\CHRS Databases\Capitol Hill Phase 1D - 11 to 15th St\Database\Pictures\Square 1051 - Re-Sized\			
File: 6	608_14th_Place_NE_fa	acade_looki	ng_NW.JPG	
Date::	Photog:			
Code::		R:	Fr:	

Caption:

Path:	C:\Users\CHRS\Documer Databases\Capitol Hill Ph St\Database\Pictures\Squ	nase 1D -	11 to 15th
File:	608_14th_Place_NE_faca	de_looki	ng_SW.JPG
Date::	Photog:		
Code::		R:	Fr:

Undisplayable Image Format

Path:	Databases\Capitol Hill Phase 1D - 11 to 15th St\Database\Pictures\Square 1051 - Re-Sized\										
File:	608_14th	_Place_NE_	rear_looking_N	NE.JPG							
Date::		Photog:									
Code::			R:	Fr:							
PHOT	OS - B/W (DR NON-DI	IGITIZED								
Photo C	Code	Roll	Frame(s)	Date	Photogra	apher	Caption				
MISCE	ELLANEOU	JS NOTES	DATA								
Notes:											
PERM	IT DATA										
Permit	Issue Date		Number Type		Remarks						
07/27/1	940		234960 Build	I							
Permit	Notes:										
BIBLIC	OGRAPHIC	C DATA									
Short C	litation			Туре	Date	Remarks					
Bibliogr	aphic Notes										
Dibilogi											
SIGNII	FICANCE	DATA									
Study L											
Code	Crit	teria					_				

Date	Individual	Action
11/9/2010	Litowitz (DDL), Dana	Record Updated
11/9/2010	Litowitz (DDL), Dana	Record Created

ID Number: 1051-0194

BASICS DATA

ID Numbe	er: 1051-	0194	Year Built:	1940	Dat	a Source:	Permit	
Number	Extended	Street			Quad	Type of Add	Iress	
612		14th Place			NE	Current		
Name(s)				Type of N	lame			
Multiple I	Owelling, 61	2 14th Place,	N.E.	Common	۱			
TaxCode1	TaxCode2	2 TaxCode3	Туре	Explain				
1051/0194	4		Square/Lot	Current				

STATUS/PURPOSE/USE DATA

Resource Type:	Building		Sta	atus Currer	nt: Extant	
Desig. Status:	Historic		Qu	ality:		
Purpose:	Residential		Co	ndition:	Good	
Function/Use		Start	Source	Stop	Source	Explain
Residential (Mu	ılti-Family)	1940	Permit			Historic/Current

CONSTRUCTION DATA

Construction Event	Start	Source	Stop	Source	Cost Source			
Orig Construction	1940	Permit			6000 Permit			
Construction Event	Asso	ciation		Associated	Name			
Orig Construction	Architect			Santmyers, George T.				
Orig Construction	Build	er		H & J Construction Company				
Orig Construction	Owne	er		H & J Construction Company				
Construction Notes:								
One of five dwellings con	structed from t	he same perm	it (#234960)					

PEOPLE/EVENTS DATA

Racial Segregation Status:

SETTING/SHAPE/SIZE DATA

Surroundings:	Urban	Cross Reference	Notes:
Streetscape:	Intact		
Relate to Othr Bldgs	Attached		
Relate to Street:	Face on Setback Line		
Massing:	Row Building/Flat Front		
Footprint:	T-Shaped		
Number Stories:	2		
Bays Wide:	3		
Height:		Outbuilding Type	Contributing Status
Width:			
Depth/Length:			
SqFt:			
Volume:			
Lot Width			
Lot Depth/Length:		Outbuilding Notes:	
Lot SqFt:			
Acreage:			
Has Driveway:			

Architectural Style(s)

Modern

Exterior & Architectural Notes:

October 2010: This two-story, three-bay apartment building was constructed in 1940 by owner/builder H&J Construction Company. Designed by George T. Santmyers, the building is one of five similar apartment buildings constructed from the same permit (#234960). Evoking the Modern Movement, this four-unit building sits on a solid concrete-block foundation and is constructed of concrete blocks faced with six-course, American-bond brick. It has a flat roof edged with a molded denticulated metal cornice and a large exterior brick chimney with a plain cap is located on the rear (west) elevation. Ornamentation is limited to pressed brick panels on the frieze and multiple single-course stringcourses on the outer edges of the façade. Fenestration consists of paired 1/1, double-hung, vinyl-sash windows with brick rowlock sills and a three-course continuous brick lintel. The single-leaf entry is framed by brick plasters and capped by a stacked brick panel. The center bay above the entry contains a small window opening that holds a 1/1, double-hung, vinyl-sash windows with brick rowlock sills and single-leaf doors. A two-story concrete deck is located on the rear and is supported by brick posts. It is edged by a metal railing and has a spiral metal stair.

Site Notes:

October 2010: This apartment building sits on the west side of the street on a level lot edged by a low brick wall. The building has a setback of approximately five feet from the public brick sidewalk. The back yard is paved with concrete and serves as a parking area.

NOTABLE FEATURES DATA

Component

Feature

EXTERIOR MATERIALS DATA

Roof Component	Material	Color	Treatment	Source	
Wall Component	Material	Color	Treatment	Source	
Structure Component	Material	Feature		Source	
Materials Notes:					

WINDOW/DOOR/INTERIOR DATA

Window Location	Aperture Shape	Туре	Lights	Material	
Door Location	Aperture Shape	Туре	Pamels	Material	
Notable Interior Pla	an(s)		Notable Interior Feature(s)		
Interior Notes:					
PLAN/SURVEY	DESIGNATION DATA				
Neighborhood: Subdivision: Ward/ANC:	Capitol Hill		Historic District(s)		
Zoning: Contributing:			Designation Event(s)		

Survey(s)			Level(s) of Investigation				
Capitol Hill - Phase 1D				Permit Research Reconnaissance St	urvey			
РНОТ	OS - DIGITIZED							
Caption	:							
				Undispla	ayable Image Format			
Path: File:	C:\Users\CHRS\Do Databases\Capitol St\Database\Pictur 612_14th_Place_NI	Hill Phase 1D - 11 es\Square 1051 - I	Re-Sized\					
Date::	Photog	•	_					
Code:: Caption	:	R:	Fr:					
				Undispla	ayable Image Format			
Path:	C:\Users\CHRS\Do	cuments\CHRS		ondisple	iyable image i ofmat			
	Databases\Capitol St\Database\Pictur	Hill Phase 1D - 11 es\Square 1051 - I	Re-Sized\					
File:	612_14th_Place_N	-	_SW.JPG					
Date:: Code::	Photog	g: R:	Fr:					
Caption	:							
				Undiand	wahla Imaga Farmat			
Path:	C:\Users\CHRS\Do	cuments\CHPS		Undispla	ayable Image Format			
i atri.	Databases\Capitol St\Database\Pictur	Hill Phase 1D - 11						
File:	612_14th_Place_N	•						
Date::	Photog							
Code::		R:	Fr:					
PHOT	OS - B/W OR NON-	DIGITIZED						
Photo C	Code Roll	Frame(s)	Date	Photographer	Caption			
MISCE	LLANEOUS NOTE	S DATA						
Notes:								
PERM	IT DATA							
Permit	ssue Date	Number Type		Remarks				
07/27/1	940	234960 Build						

Permit Note	es:				
BIBLIOGE	RAPHIC DATA				
Short Citati	on	Туре	Date	Remarks	
Bibliograph	ic Notes:				
SIGNIFIC	ANCE DATA				
Study Unit					
Code	Criteria				

Date	Individual	Action
11/9/2010	Litowitz (DDL), Dana	Record Updated
11/9/2010	Litowitz (DDL), Dana	Record Created

ID Number: 1051-0812

BASICS DATA

ID Numbe	er: 1	051-0	812	Year	Built: 1924	Da	ta Source:	Permit		
Number	Extend	led	Street			Qua	d Type of Add	dress		
1401			G Street			NE	Current			
Name(s)					Тур	e of Name	e			
Single D	welling,	1401	G Street, N.I	Ε.	Сог	nmon				
TaxCode	1 TaxC	ode2	TaxCode3	Туре	Ex	plain				
1051/081	2			Square	/Lot Cu	rrent				
STATUS	S/PURP	OSE/	USE DATA							
Resource	e Type:	Buildi	ing			Status Cu	rrent: Extant			
Desig. St	atus:	Histo	ric			Quality:				
Purpose:		Resid	ential			Condition:	Good			
Function/	'Use			Start	Source	Stop	, ;	Source	Explain	
Resident	tial (Sing	gle-Fa	mily)	1924	Permit				Historic/Current	
CONST	RUCTIC	DN DA	ATA							
Construct	tion Ever	nt	St	art	Source	Stop	Source	e	Cost Source	
Orig Con	structio	on	19	924	Permit				9500 Permit	_
Construct	tion Evo	nt		Accorio	tion		A	vaiatad Na	m.a.	

Construction Event	Association	Associated Name
Orig Construction	Architect	Herbert, Joseph
Orig Construction	Builder	Hess, R.C.
Orig Construction	Owner	Reier, Howard J. and Mary J.
Construction Notes:		

PEOPLE/EVENTS DATA

Racial Segregation Status:

SETTING/SHAPE/SIZE DATA

Surroundings:	Urban	Cross Reference	Notes:
Streetscape:	Intact		
Relate to Othr Blo	lgs: Attached (1 side)		
Relate to Street:	Face on Setback Line		
Massing:	Row Building/Front Porch		
Footprint:	Rectangular		
Number Stories:	2 plus basement		
Bays Wide:	2	L	
Height:		Outbuilding Type	Contributing Status
Width:	20	Garage	Contributing
Depth/Length:	38		
SqFt:			
Volume:			
Lot Width			
Lot Depth/Length		Outbuilding Notes:	
Lot SqFt:		October 2010: This one-s	story, two-bay garage was constructed
Acreage:			constructed of five-course, American-
Has Driveway:			d by a shed roof. It is fenestrated with ors with lights and a single-leaf door

STYLE/EXTERIOR DATA

Architectural Style(s)

Classical Revival

Exterior & Architectural Notes:

October 2010: This two-story, two-bay single dwelling was constructed in 1924 by R.C. Hess for owners Howard J. and Mary J. Reier (permit #8062). Designed by Joseph Herbert, the building reflects a restrained interpretation of the Classical Revival style. The building sits on a solid concrete foundation and is constructed of five-course, Americanbond brick. The sloping roof is edged by a stepped parapet with metal coping. The dwelling is fenestrated with single and paired 1/1, double-hung, vinyl-sash windows with concrete lug sills and continuous soldier-brick lintels. The singleleaf entry has a one-light transom and is sheltered by a one-story, two-bay porch. Set on a solid brick foundation, the porch has a flat roof supported by brick posts on brick piers. It is edged by a brick balustrade. A two-story porch is located on the rear (south) elevation. The porch sits on a brick pier foundation and is open on the first story. The upper story is enclosed and is fenestrated with paired one-light vinyl sliding windows with an enclosed balustrade of plywood. The porch is supported by square wood posts.

Site Notes:

October 2010: This single dwelling is located on the southeast corner of G Street, N.E. and 14th Street, N.E. The building sits on a grassy sloping lot and is edged by a low concrete wall and a metal fence. It is set back approximately 15 feet from the public brick sidewalk. A concrete paved driveway enters the property from 14th Street, N.E. and extends to a garage.

NOTABLE FEATURES DATA

Component

Feature

EXTERIOR MATERIALS DATA

Roof Component	Material	Color	Treatment	Source	
Wall Component	Material	Color	Treatment	Source	
Structure Component	Material	Feature		Source	
Materials Notes:					
WINDOW/DOOR/II	NTERIOR DATA				
Window Location	Aperture Shape	Туре		Lights	Material
Door Location	Aperture Shape	Туре		Pamels	Material

Notable Interior Plan(s)

Notable Interior Feature(s)

Interior Notes:

PLAN/SURVEY/DESIGNATION DATA

Neighborhood: Subdivision:	Capitol Hill	Historic District(s)
Ward/ANC:		
Zoning:		Designation Event(s)
Contributina:		

Date:: Code::	Photog: R	: Fr:	
File:	1401_G_Street_NE_garage_l		
Path:	C:\Users\CHRS\Documents\C Databases\Capitol Hill Phase St\Database\Pictures\Square	e 1D - 11 to 15th	
			Undisplayable Image Format
Caption	:		
Code::	R	: Fr:	
File: Date::	1401_G_Street_NE_rear_look Photog:	king_NE.JPG	
Path:	C:\Users\CHRS\Documents\C Databases\Capitol Hill Phase St\Database\Pictures\Square	1D - 11 to 15th 1051 - Re-Sized\	
			Undisplayable Image Format
Caption	:		
Code::	R	t: Fr:	
File: Date::	1401_G_Street_NE_facade_lo Photog:	ooking_SW.JPG	
Path:	C:\Users\CHRS\Documents\C Databases\Capitol Hill Phase St\Database\Pictures\Square	e 1D - 11 to 15th 1051 - Re-Sized\	Undisplayable Image Format
·			
Caption		•••	
Date:: Code::	Photog:	-	
File:	Databases\Capitol Hill Phase St\Database\Pictures\Square 1401_G_Street_NE_facade_lo	1051 - Re-Sized\	
Path:	C:\Users\CHRS\Documents\C	CHRS	Undisplayable Image Format
·			
Caption	DS - DIGITIZED		
DUOT			
Capitol	Hill - Phase 1D		Permit Research Reconnaissance Survey

MISCELLANEOUS NOTES DATA

Notes:					
PERMIT DATA					
Permit Issue Date	Number Type	9	Remarks		
04/03/1924	8062 Buil	d			
Permit Notes:					
BIBLIOGRAPHIC DATA					
Short Citation		Туре	Date	Remarks	
Bibliographic Notes:					
bibliographic Notes.					
SIGNIFICANCE DATA					
Study Unit					
Code Criteria					

Date	Individual	Action
11/9/2010	Litowitz (DDL), Dana	Record Updated
11/9/2010	Litowitz (DDL), Dana	Record Created

ID Number: 1051-0811

BASICS DATA

ID Numbe	r: 1051	-0811	Year	Built: 1935	Dat	a Source:	Permit		
Number	Extended	Street			Quad	Type of Ad	ldress		
1403		G Street			NE	Current			
Name(s)				Туре	e of Name				
Multiple D	Dwelling, 14	03 G Street,	N.E.	Con	nmon				
TaxCode1	TaxCode	2 TaxCode3	Туре	Exp	olain				
1051/0811			Square	/Lot Cur	rrent				
07.07110									
		E/USE DATA	4						
	Type: Buil	ding		S	Status Cur	rent: Extant	t		
Desig. Sta	tus: Hist	oric		G	Quality:				
Purpose:	Res	idential		C	Condition:	Good			
Function/L	Jse		Start	Source	Stop		Source	Explain	
Residenti	al (Multi-Fa	mily)	1935	Permit				Historic/Current	
CONSTR		ΔΑΤΑ							
Constructi			itart	Source	Stop	Sourc	e	Cost Source	
Orig Cons	struction	1	935	Permit				7500 Permit	
Constructi	on Event		Associa	ition		Ass	ociated Na	me	
Orig Cons	struction		Archite	ct		Reie	er, Mary J.		
Orig Cons	struction		Builder	,		Mar	tin Brothe	rs	

Reier, Mary J.

Orig Construction Construction Notes:

PEOPLE/EVENTS DATA

Racial Segregation Status:

SETTING/SHAPE/SIZE DATA

Owner

0	Urban	Cross	Reference Notes:	
•	Intact			
Relate to Othr Bldgs:	Attached			
Relate to Street:	Face on Setback Line			
Massing:	Row Building/Flat Front			
Footprint:	Rectangular			
Number Stories:	2 plus basement			
Bays Wide:	2			
Height:		Outbuilding Ty	ре	Contributing Status
Width:	16			
Depth/Length:	55			
SqFt:				
Volume:				
Lot Width				
Lot Depth/Length:		Outbuilding No	otes:	
Lot SqFt:		_		
Acreage:				
Has Driveway:				

STYL	E/EX	FERIOR	DATA
------	------	---------------	------

Architectural Style(s)

Colonial Revival

Exterior & Architectural Notes:

October 2010: This two-story, two-bay duplex was constructed in 1935 by Martin Brothers for owner/architect Mary J. Reier (permit #185939). The Colonial Revival-style building sits on a solid raised concrete-block foundation. The concreteblock structure is faced with stretcher-bond brick. A slate-shingled pent roof with a molded metal cornice obscures the sloping roof of the main block. The dwelling is fenestrated with single and tripled 6/1, double-hung, wood-sash windows with concrete lug sills and soldier-brick lintels. The single-leaf entry with a blind transom has a soldier-brick lintel and is accessed by a concrete stoop with a metal railing. Window openings on the west (side) elevation hold paired eight-light metal casements edged with four-light fixed metal windows and capped by a multiple-light fixed transom. Basementlevel openings hold two-light fixed metal windows and all openings have brick rowlock sills. A two-story ell is located on the rear elevation and has the same material treatment as the main block. No fenestration was visible from the right-ofway.

Site Notes:

October 2010: This duplex is located on the south side of the street on a grassy level lot enclosed by a metal chain-link fence. The dwelling is set back approximately 15 feet from the public brick sidewalk. The back yard is enclosed by a wood privacy fence.

NOTABLE FEATURES DATA

Component

Feature

EXTERIOR MATERIALS DATA

Wall Component Material Color Treatment Source
Structure Component Material Feature Source

Materials Notes:

WINDOW/DOOR/INTERIOR DATA

Window Location	Aperture Shape	Туре	Lights	Material	
Door Location	Aperture Shape	Туре	Pamels	Material	

Notable Interior Plan(s)

Notable Interior Feature(s)

Interior Notes:

PLAN/SURVEY/DESIGNATION DATA

Neighborhood: Subdivision:	Capitol Hill	Historic District(s)
Ward/ANC: Zoning: Contributing:		Designation Event(s)
Survey(s)		Level(s) of Investigation

PHOTOS - DIGITIZED

Caption:

Undisplayable Image Format

Path:	th: C:\Users\CHRS\Documents\CHRS Databases\Capitol Hill Phase 1D - 11 to 15th St\Database\Pictures\Square 1051 - Re-Sized\								
File:	1403_G_Str	eet_NE_fa	acade_lo	oking	_SW.jp	g			
Date:: Code::		Photog:	R	:	Fr:				
Caption	:								
							Undispla	ayable Image F	ormat
Path:	C:\Users\CHRS\Documents\CHRS Databases\Capitol Hill Phase 1D - 11 to 15th St\Database\Pictures\Square 1051 - Re-Sized\								
File:	1403_G_Str	eet_NE_fa	acade_lo	oking	SE.JF	G			
Date::		Photog:							
Code::			R		Fr:				
Path: File: Date:: Code::	Databases\Capitol Hill Phase 1D - 11 to 15th St\Database\Pictures\Square 1051 - Re-Sized\ e: 1403_G_Street_NE_facade_looking_E.jpg ate:: Photog:					Undispla	ayable Image F	Format	
РНОТ	OS - B/W OR	NON-DI	GITIZE	D					
Photo C	Code	Roll	Fran	ne(s)		Date	Photographer	Caption	
		NOTES	DATA						
Notes:									
PERM	IT DATA								
	ssue Date		Number				Remarks		
10/30/1	935		185939	Build					
Permit I	Notes:								

BIBLIOGRAPHIC DATA

Short Citation	Туре	Date	Remarks	
Bibliographic Notes:				
SIGNIFICANCE DATA				
Study Unit				

Date	Individual	Action
11/9/2010	Litowitz (DDL), Dana	Record Updated
11/9/2010	Litowitz (DDL), Dana	Record Created

ID Number: 1051-0199

BASICS DATA

ID Number:	1051	-0199	Year	Built: 1936	Dat	ta Source:	Permit	
Number E	xtended	Street			Quad	d Type of Addr	ess	
1409		G Street			NE	Current		
Name(s)				Туре	e of Name			
Apartment E	Building,	1409 G Stree	t, N.E.	Con	nmon			
TaxCode1	TaxCode	2 TaxCode3	Туре	Exp	lain			
1051/0199			Square	/Lot Cur	rent			
		E/USE DAT						
			•					
Resource Ty	•	•				rent: Extant		
Desig. Statu		oric			Quality:			
Purpose:	Res	idential		C	Condition:	Good		
Function/Use	e		Start	Source	Stop	S	ource	Explain
Residential	(Multi-Fa	mily)	1936	Permit				Historic/Current
CONSTRU		ΔΤΛ						
Construction			tart	Source	Stop	Source		Cost Source
					Stop	Source		
Orig Constr	uction	1	936	Permit				26000 Permit
Construction	Event		Associa	tion		Assoc	iated Na	ame
Orig Constr	uction		Archite	ct		Santn	nyers, G	eorge T.
Orig Constr	uction		Builder			Koerb	er & Pla	atshon
Orig Construction		Owner			Koerb	er & Pla	atshon	

Construction Notes:

PEOPLE/EVENTS DATA

Racial Segregation Status:

SETTING/SHAPE/SIZE DATA

Surroundings:	Urban	Cross Reference N	lotes:
Streetscape:	Intact		
Relate to Othr Bldg			
Relate to Street:	Face on Setback Line		
Massing:	Block		
Footprint:	T-Shaped		
Number Stories:	2 plus basement		
Bays Wide:	5	<u> </u>	
Height:		Outbuilding Type	Contributing Status
Width:	64		
Depth/Length:	81		
SqFt:			
Volume:			
Lot Width			
Lot Depth/Length:		Outbuilding Notes:	
Lot SqFt:			
Acreage:			
Has Driveway:			

STYLE/EXTERIOR DATA

Architectural Style(s)

Art Deco

Classical Revival

Exterior & Architectural Notes:

October 2010: This two-story, five-bay apartment building was constructed in 1936 by owner/builder Anton Koerber & Morris Platshon. Designed by George T. Santmyers, the twelve-unit building displays elements of the Art Deco and Classical Revival styles. Circa 2010, the T-shaped building was altered with the addition of a third story. The dwelling sits on a solid raised concrete-block foundation faced with brick. Constructed of six-course, American-bond brick, the building was capped by a flat roof edged with concrete coping. Molded concrete rosettes highlight the frieze of the main block and the two-story flat-roofed projecting bays on the façade (north elevation). They have a molded concrete water table and are ornamented with pilasters and geometric motifs on the outermost pilasters. The window openings on the bays are capped by molded zig-zag concrete lintels. The flat roofs of the bays serve as decks for the third story and are edged with a metal balustrade. Window openings of the center bay are capped by a continuous molded zig-zag concrete lintel. The center double-leaf entry is capped by a large one-light transom and has a wide molded concrete surround and a zig-zag concrete lintel.

The wood-frame third story is faced with stretcher-bond brick on the façade and vinyl German siding on the secondary elevations. It has a cross-gabled roof with overhanging boxed eaves and is fenestrated with single and paired 1/1, double-hung, vinyl-sash windows with brick rowlock sills and double-leaf doors.

Site Notes:

October 2010: This apartment building is located on the south side of the street on a sloping lot edged by a concrete retaining wall and a metal fence with brick posts. The dwelling is set back approximately 15 feet from the public brick sidewalk. The back yard is enclosed by a wood privacy fence.

NOTABLE FEATURES DATA

ature

EXTERIOR MATERIALS DATA

Roof Component	Material	Color	Treatment	Source	
Wall Component	Material	Color	Treatment	Source	
Structure Componen	t Material	Feature		Source	
Materials Notes:					
WINDOW/DOOR/I	NTERIOR DATA				
Window Location	Aperture Shape	Туре		Lights	Material
Door Location	Aperture Shape	Туре		Pamels	Material
Notable Interior Plan	(\$)		Notable Interio	r Feature(s)	
Interior Notes:					

PLAN/SURVEY/DESIGNATION DATA

Neighborhood:	Capitol Hill	Historic District(s)	
Subdivision:			
Ward/ANC:			
Zoning:		Designation Event(s)	
Contributing:			
Survey(s)		Level(s) of Investigation	
Capitol Hill - Ph	ase 1D	Permit Research	
		Reconnaissance Survey	
PHOTOS - DIG	GITIZED		

Caption:

Undisplayable Image Format

Path:	C:\Users\CHRS\Documents\CHRS Databases\Capitol Hill Phase 1D - 11 to 15th St\Database\Pictures\Square 1051 - Re-Sized\					
File:	1409_G_Street_NE_fac	ade_lookin	g_S.JPG			
Date::	Photog:					
Code::		R:	Fr:			

Caption:

Undisplayable Image Format

Path:	C:\Users\CHRS\Docum Databases\Capitol Hill St\Database\Pictures\S	Phase 1D -	- 11 to 15th
File:	1409_G_Street_NE_fac	ade_lookir	ng_SE.JPG
Date::	Photog:		
Code::		R:	Fr:
Caption:			

Undisplayable Image Format

Path:	C:\Users\CHRS\Docum Databases\Capitol Hill St\Database\Pictures\S	Phase 1D -	
File:	1409_G_Street_NE_fac	ade_looking	g_SW.JPG
Date::	Photog:		
Code::		R:	Fr:

Caption:

Undisplayable Image Format

Path:	C:\Users\CHRS\Documents\CHRS Databases\Capitol Hill Phase 1D - 11 to 15th St\Database\Pictures\Square 1051 - Re-Sized\
File:	1409_G_Street_NE_rear_looking_NW.JPG
Date::	Photog:
Code::	R: Fr:

PHOTOS - B/W	OR NON-	DIGITIZE)					
Photo Code	Roll	Fram	ne(s)	Date	Photogra	apher	Caption	
MISCELLANEC	DUS NOTE	S DATA						
Notes:								
PERMIT DATA								
Permit Issue Date	e	Number	Туре		Remarks			
11/09/1936		197207	Build					
Permit Notes:								
BIBLIOGRAPH	IC DATA							
Short Citation				Туре	Date	Remarks		
Bibliographic Note	es:							
SIGNIFICANCE	E DATA							
Study Unit								
Code C	riteria						_	

Date	Individual	Action
11/9/2010	Litowitz (DDL), Dana	Record Updated
11/9/2010	Litowitz (DDL), Dana	Record Created

ID Number: 1051-0060

BASICS DATA

ID Numbe	er: 1051-	0060	Year Built:	1892	Data Source:	Permit	
Number	Extended	Street			Quad Type of Ad	dress	
1415		G Street			NE Current		
Name(s)							
Rowhouse, 1415 G Street, N.E.				Comm	on		
TaxCode1	TaxCode2	2 TaxCode3	Туре	Explai	n		
1051/006)		Square/Lot	Curre	nt		

STATUS/PURPOSE/USE DATA

Resource Type:	Building		Sta	tus Currer	nt: Extant	
Desig. Status:	Historic		Qu	ality:		
Purpose:	Rowhouse		Co	ndition:	Good	
Function/Use		Start	Source	Stop	Source	Explain
Residential (Sin	ngle-Family)	1892	Permit			Historic/Current

CONSTRUCTION DATA

Construction Event	Start	Source	Stop	Source	Cost Source	
Orig Construction	1892	Permit			1750 Permit	
Construction Event	Asso	ciation		Associated	Name	
Drig Construction	Archi	tect		Mindeleff,	Victor O.	
Orig Construction	Build	er		Stewart & V	Walters	
orig Construction	Owne	er		Johnson, George H.		
Construction Notes:						
one of 8 rowhouses const	ructed from th	e same permi	t (#0220).			

PEOPLE/EVENTS DATA

Racial Segregation Status:

SETTING/SHAPE/SIZE DATA

Surroundings:	Urban	Cross Reference N	lotes:
Streetscape:	Intact		
Relate to Othr Bldgs:	Row (1 of 6)		
Relate to Street:	Face on Setback Line		
Massing:	Row Bldg (Rect. Bay)		
Footprint:	L-Shaped		
Number Stories:	2		
Bays Wide:	2		
Height:		Outbuilding Type	Contributing Status
Width:	16	Carport	Non-Contributing
Depth/Length:	32		
SqFt:			
Volume:			
Lot Width			
Lot Depth/Length:		Outbuilding Notes:	
Lot SqFt:			tory, one-bay carport was constructed
Acreage:			e structure is capped by a low-pitched
Has Driveway:		front-gabled roof (materia	iis not visidiej.
Acreage:			structure is capped by a low-pitch

Architectural Style(s)

Queen Anne

Exterior & Architectural Notes:

October 2010: This two-story, two-bay rowhouse was constructed in 1892 by Stewart & Walters for owner George H. Johnson. Designed by Victor Mindeleff, the Queen-Anne-style rowhouse is one of eight similar buildings constructed from the same permit (#0220). The dwelling is composed of a rectangular main block with a two-story rectangular projecting bay on the facade (north elevation) and a two-story ell on the rear (south) elevation. The brick building sits on a solid brick foundation and is faced with stretcher-bond brick on the facade (north elevation). It is capped by a sloping roof with a molded metal cornice and a checkerboard brick frieze. An interior brick chimney with a plain cap pierces the roof. The bay is capped by a pyramidal slate-shingled roof with a metal finial. The roof of the bay is edged with concrete coping. Window openings hold 1/1, double-hung, vinyl-sash windows with concrete lug sills. A two-course brick stringcourse served as a continuous lintel on the second story and a checkerboard brick stringcourse extends above the first-story openings. Window openings on the bay have a concrete lintel, while the opening above the main entry on the main block has a three-course rowlock brick segmental arch. The single-leaf entry is capped by a one-light transom and is edged by a one-light vinyl casement window. A metal awning supported by metal filigree posts shelters the entry. The rear elevation of the main block and the ell are fenestrated with 1/1, double-hung, vinyl-sash windows with brick rowlock sills and two-course segmental brick arches. A one-story, one-bay enclosed porch is located on the rear of the ell. The wood-frame structure is clad with vinyl German siding and has a half-hipped roof of asphalt shingles. Fenestration was not visible.

Site Notes:

October 2010: This rowhouse sits on the south side of the street on a grassy sloping lot edged by a metal chain-link fence. The dwelling is set back approximately 15 feet from the public brick sidewalk. The back yard is enclosed by a wood privacy fence and contains a carport.

NOTABLE FEATURES DATA

Component Feature

EXTERIOR MATERIALS DATA

-						
Roof Component	Material	Color	Treatment	Source		
Wall Component	Material	Color	Treatment	Source		
Structure Componer	nt Material	Feature		Source		
Materials Notes:						
WINDOW/DOOR/	INTERIOR DATA					
Window Location	Aperture Shape	Туре	Li	ights	Material	
Door Location	Aperture Shape	Туре	P	amels	Material	
Notable Interior Plan	b(s)		Notable Interior F	Feature(s)		
Interior Notes:						
PLAN/SURVEY/D	ESIGNATION DATA					
Neighborhood: C	Capitol Hill		Historic District(s	3)		

Subdivision:

Ward/ANC:
Zoning:
Contributing:

Survey(s)

Capitol Hill - Phase 1D

PHOTOS - DIGITIZED

Caption:

Designation Event(s)

Level(s) of Investigation

Permit Research

Reconnaissance Survey

Undisplayable Image Format

Path:	C:\Users\CHRS\Documents\CHRS Databases\Capitol Hill Phase 1D - 11 to 15th St\Database\Pictures\Square 1051 - Re-Sized\								
File:	1415_G_Street_NE_faca	de_lookiı	ng_SE.JPG						
Date::	Photog:								
Code::		R:	Fr:						

Caption:

Undisplayable Image Format

Path:	C:\Users\CHRS\Documents\CHRS Databases\Capitol Hill Phase 1D - 11 to 15th St\Database\Pictures\Square 1051 - Re-Sized\							
File:	1415_G_Street_NE_facade_looking_SW.JPG							
Date::	Photog:							
Code::	R: Fr:							

Caption:

Undisplayable Image Format

Path: File:	C:\Users\CH Databases\C St\Database 1415_G_Stre						
Date::		Photog:					
Code::			R:	Fr:			
РНОТС	DS - B/W OR	NON-DIG	ITIZED				
Photo C	ode	Roll	Frame(s)	Date	Photographer	Caption	
MISCE	LLANEOUS	NOTES D	ΑΤΑ				
Notes:							
PERMI	T DATA						
Permit I	ssue Date	Ν	lumber Type		Remarks		

07/27/1892		0220 Bu	uild			
Permit Notes	:					
BIBLIOGR	APHIC DATA					
Short Citation	1		Туре	Date	Remarks	 _
Bibliographic	Notes:					
SIGNIFICA	NCE DATA					
Study Unit						
Code	Criteria					

Date	Individual	Action
11/9/2010	Litowitz (DDL), Dana	Record Updated
11/9/2010	Litowitz (DDL), Dana	Record Created

ID Number: 1051-0061

BASICS DATA

ID Numbe	er: 1051-	0061	Year Built:	1 892 Da	ata Source:	Permit
Number	Extended	Street		Qua	ad Type of Add	dress
1417		G Street		NE	Current	
Name(s)				Type of Nam	е	
Rowhous	Rowhouse, 1417 G Street, N.E.			Common		
TaxCode1	TaxCode2	2 TaxCode3	Туре	Explain		
1051/0061			Square/Lot	Current		

STATUS/PURPOSE/USE DATA

Resource Type:	Building		Sta	tus Currer	nt: Extant	
Desig. Status:	Historic		Qu	ality:		
Purpose:	Rowhouse		Condition: Good			
Function/Use		Start	Source	Stop	Source	Explain
Residential (Single-Family) 1892			Permit			Historic/Current

CONSTRUCTION DATA

Construction Event	Start	Source	Stop	Source	Cost Source		
Orig Construction	1892	Permit			1750 Permit		
construction Event	Asso	ciation		Associated	Name		
orig Construction	Archi	tect		Mindeleff,	Victor O.		
rig Construction	Builder			Johnson, George H.			
orig Construction	Owne	Owner Johnson,		Johnson, C	n, George H.		
onstruction Notes:							
one of 8 rowhouses const	tructed from th	e same permi	t (#0220).				

PEOPLE/EVENTS DATA

Racial Segregation Status:

SETTING/SHAPE/SIZE DATA

Surroundings:	Urban		Cross Reference N	Notes:
Streetscape:				
Relate to Othr Bldgs:				
Relate to Street:	Face on Setback Line			
Massing:	Row Bldg (Circular Bay)			
Footprint:	L-Shaped			
Number Stories:	2 plus basement			
Bays Wide:	2			
Height:		Outbuild	ding Type	Contributing Status
Width:	16			
Depth/Length:	32			
SqFt:				
Volume:				
Lot Width				
Lot Depth/Length:		Outbuild	ding Notes:	
Lot SqFt:				
Acreage:				
Has Driveway:]			

Architectural Style(s)

Queen Anne

Exterior & Architectural Notes:

October 2010: This two-story, two-bay rowhouse was constructed in 1892 by Stewart & Walters for owner George H. Johnson. Designed by Victor Mindeleff, the Queen-Anne-style rowhouse is one of eight similar buildings constructed from the same permit (#0220). The dwelling is composed of a rectangular main block with a two-story circular projecting bay on the façade (north elevation) and a two-story ell on the rear (south) elevation. The brick building sits on a solid brick foundation and is faced with stretcher-bond brick on the facade (north elevation). It is capped by a sloping roof with a molded metal cornice and a checkerboard brick frieze. An interior brick chimney with a plain cap pierces the roof. Window openings hold 1/1, double-hung, wood sash with concrete lug sills. First-story openings have a continuous concrete lintel capped by a checkerboard brick stringcourse. Second-story openings have a rowlock brick stringcourse over a checkerboard stringcourse that serves as a continuous sill. A continuous lintel is created by a checkerboard brick stringcourse above a three-course rowlock brick stringcourse. The opening above the main entry on the main block has a three-course rowlock brick segmental arch. The single-leaf entry is edged by a multiple-light wood casement window. A metal awning supported by metal filigree posts shelters the entry. The rear elevation of the main block and the ell are fenestrated with 1/1, double-hung, vinyl-sash windows with two-course segmental brick arches. A one-story, one-bay enclosed porch is located on the rear of the ell. The wood-frame structure is clad with vinyl German siding and has a shed roof of asphalt shingles with overhanging boxed eaves. Visible fenestration consists of a single-leaf entry on the south elevation.

Site Notes:

October 2010: This rowhouse sits on the south side of the street on a grassy sloping lot edged by a metal fence. The dwelling is set back approximately 15 feet from the public brick sidewalk. A concrete ramp edged with a metal railing provides access to the entry. The back yard is enclosed by a wood privacy fence.

NOTABLE FEATURES DATA

EXTERIOR MATERIALS DATA

Roof Component	Material	Color	Treatment	Source		
Wall Component	Material	Color	Treatment	Source		
Structure Component	Material	Feature		Source		
Materials Notes:						
WINDOW/DOOR/IN	NTERIOR DATA					
Window Location	Aperture Shape	Туре		Lights	Material	
Door Location	Aperture Shape	Туре	I	Pamels	Material	
Notable Interior Plan(s	s)		Notable Interior	Feature(s)		
Interior Notes:						
PLAN/SURVEY/DE	SIGNATION DATA					
Neighborhood: Ca	apitol Hill		Historic District	(s)		

Subdivision:

Ward/ANC:
Zoning:
Contributing:

Survey(s)

Capitol Hill - Phase 1D

PHOTOS - DIGITIZED

Caption:

Designation Event(s)

Level(s) of Investigation

Permit Research

Reconnaissance Survey

Undisplayable Image Format

					Ondispic	ayable intage i ormat
Path:	Database St\Databa	CHRS\Docume es\Capitol Hill I ase\Pictures\Se	Phase 1D - 1 quare 1051 ·	· Re-Sized\		
File:	1417_G_	Street_NE_faca	ade_looking	_S.jpg		
Date::		Photog:				
Code::			R:	Fr:		
Caption	:					
					Undispla	ayable Image Format
Path:	Database	CHRS\Docume es\Capitol Hill I ase\Pictures\Se	Phase 1D - 1			
File:	1417_G_	Street_NE_faca	ade_looking	_SE.JPG		
Date::		Photog:				
Code::			R:	Fr:		
Path: File:	Database St\Databa	CHRS\Docum es\Capitol Hill I ase\Pictures\S Street_NE_rea	Phase 1D - 1 quare 1051 ·	Re-Sized	Undispla	ayable Image Format
Date::		Photog:				
Code::			R:	Fr:		
PHOT	OS - B/W	OR NON-DIG	ITIZED			
Photo C	Code	Roll	Frame(s)	Date	Photographer	Caption
MISCE		US NOTES D	ATA			
Notes:						
PERM	IT DATA					

Permit Issue Date

Remarks

07/27/1892		0220 Bu	uild			
Permit Notes	:					
BIBLIOGR	APHIC DATA					
Short Citation	1		Туре	Date	Remarks	 _
Bibliographic	Notes:					
SIGNIFICA	NCE DATA					
Study Unit						
Code	Criteria					

Date	Individual	Action
11/9/2010	Litowitz (DDL), Dana	Record Updated
11/9/2010	Litowitz (DDL), Dana	Record Created

ID Number: 1051-0800

BASICS DATA

ID Numbe	er: 1051-	0800	Year Built:	1892	Dat	a Source:	Permit		
Number Extended Street Quad Type of Address									
1419		G Street			NE	Current		-	
Name(s) Type of Name									
Rowhouse, 1419 G Street, N.E.			Common						
TaxCode1	TaxCode2	2 TaxCode3	Туре	Explair	n				
1051/080	D		Square/Lot	Currer	nt				

STATUS/PURPOSE/USE DATA

Resource Type:	Building		Sta	tus Currer	nt: Extant	
Desig. Status:	Historic		Qu	ality:		
Purpose:	Rowhouse		Co	ndition:	Good	
Function/Use		Start	Source	Stop	Source	Explain
Residential (Single-Family)		1892	Permit			Historic/Current

CONSTRUCTION DATA

Construction Event	Start	Source	Stop	Source	Cost Source	
Orig Construction	1892	Permit			1750 Permit	
onstruction Event	Asso	ciation		Associated	Name	
rig Construction	Archi	tect		Mindeleff,	Victor O.	
Orig Construction Builder		Stewart & Walters				
Orig Construction Owner		er	Johnson, George H.			
onstruction Notes:						
ne of 8 rowhouses const	tructed from th	e same permi	t (#0220).			

PEOPLE/EVENTS DATA

Racial Segregation Status:

SETTING/SHAPE/SIZE DATA

Surroundings:	Urban	Cross Refe	erence Notes:
Streetscape:	Intact		
Relate to Othr Bldgs:			
Relate to Street:	Face on Setback Line		
Massing:	Row Bldg (Circular Bay)		
Footprint:	L-Shaped		
Number Stories:	2 plus basement		
Bays Wide:	2		
Height:		Outbuilding Type	Contributing Status
Width:	16		
Depth/Length:	32		
SqFt:			
Volume:			
Lot Width			
Lot Depth/Length:		Outbuilding Notes:	
Lot SqFt:			
Acreage:			
Has Driveway:			

Architectural Style(s)

Queen Anne

Exterior & Architectural Notes:

October 2010: This two-story, two-bay rowhouse was constructed in 1892 by Stewart & Walters for owner George H. Johnson. Designed by Victor Mindeleff, the Queen-Anne-style rowhouse is one of eight similar buildings constructed from the same permit (#0220). The dwelling is composed of a rectangular main block with a two-story circular projecting bay on the façade (north elevation) and a two-story ell on the rear (south) elevation. The brick building sits on a solid brick foundation and is faced with stretcher-bond brick on the façade (north elevation). It is capped by a sloping roof with a molded metal cornice and a checkerboard brick frieze. An interior brick chimney with a plain cap pierces the roof. Window openings hold 1/1, double-hung, vinyl sash with concrete lug sills. First-story openings have a continuous concrete lintel capped by a checkerboard brick stringcourse. Second-story openings have a rowlock brick stringcourse over a checkerboard stringcourse that serves as a continuous sill. A continuous lintel is created by a checkerboard brick stringcourse. The opening above the main entry on the main block has a jack brick arch. Basement-level openings contain one- and two-light wood windows with concrete lug lintels. The single-leaf entry is edged by a one-light vinyl casement window. A metal awning shelters the entry and concrete stoop. The rear elevation of the main block and the ell are fenestrated with 1/1, and 8/8, double-hung, vinyl-sash windows with two-course segmental brick arches. Fenestration of the first story has been altered and partially infilled. A single-leaf entry is centrally located on the rear.

Site Notes:

October 2010: This rowhouse sits on the south side of the street on a grassy sloping lot edged by a metal fence. The dwelling is set back approximately 15 feet from the public brick sidewalk. The back yard is enclosed by a wood privacy fence.

NOTABLE FEATURES DATA

Component

Feature

EXTERIOR MATERIALS DATA

Roof Component	Material	Color	Treatment	Source	
Wall Component	Material	Color	Treatment	Source	
Structure Component	Material	Feature		Source	
Materials Notes:					

WINDOW/DOOR/INTERIOR DATA

Window Location	Aperture Shape	Туре	Lights	Material	
Door Location	Aperture Shape	Туре	Pamels	Material	
Notable Interior Plar	n(s)		Notable Interior Feature(s)		
Interior Notes:					
PLAN/SURVEY/D	ESIGNATION DATA				

Neighborhood:	Capitol Hill
Subdivision:	
Ward/ANC:	

Historic District(s)

Zoning:	
Contributing:	

Survey(s)

Capitol Hill - Phase 1D

Designation Event(s)

Level(s) of Investigation

Permit Research Reconnaissance Survey

PHOTOS - DIGITIZED

C:\Users\CHRS\Documents\CHRS

Photog:

Databases\Capitol Hill Phase 1D - 11 to 15th St\Database\Pictures\Square 1051 - Re-Sized\ 1419_G_Street_NE_facade_looking_SE.JPG

R:

Fr:

Caption:

Path:

File: Date::

Code::

Caption:

Undisplayable Image Format

	C:\Users\CHRS\Documents\CHRS Databases\Capitol Hill Phase 1D - 11 to 15th St\Database\Pictures\Square 1051 - Re-Sized\					Undisplayable Image Format				
Path:										
File:	-									
Date::		Photog:								
Code::			R		Fr:					
Caption	:									
						Undical	wabla Imaga Format			
Path: File:	C:\Users\C Databases\ St\Databas 1419_G_St	Capitol Hil	I Phase Square	1D - 11 (1051 - R	e-Sized\	Undispla	ayable Image Format			
Date:: Code::		Photog:	R		Fr:					
PHOT	OS - B/W OI	r non-di	GITIZE	כ						
Photo C	Code	Roll	Fran	ne(s)	Date	Photographer	Caption			
MISCE		S NOTES	DATA							
Notes:										
PERM	IT DATA									
Permit	ssue Date		Number	Туре		Remarks				
07/27/1	892		0220	Build						

Permit Notes:				
BIBLIOGRAPHIC DATA				
Short Citation	Туре	Date	Remarks	
Bibliographic Notes:				
SIGNIFICANCE DATA				
Study Unit				
Code Criteria				

Date	Individual	Action
11/9/2010	Litowitz (DDL), Dana	Record Updated
11/9/2010	Litowitz (DDL), Dana	Record Created

ID Number: 1051-0801

BASICS DATA

ID Numbe	r: 1051-	0801	Year Built:	1892 Da	ta Source:	Permit
Number	Extended	Street		Qua	d Type of Add	Iress
1421		G Street		NE	Current	
Name(s)				Type of Name	;	
Rowhous	e, 1421 G St	reet, N.E.		Common		
TaxCode1	TaxCode2	TaxCode3	Туре	Explain		
1051/0801			Square/Lot	Current		

STATUS/PURPOSE/USE DATA

Resource Type: Building Status Current: Ext					nt: Extant	
Desig. Status:	Historic		Qu	ality:		
Purpose:	Rowhouse		Co	ndition:	Good	
Function/Use		Start	Source	Stop	Source	Explain
Residential (Sin	ngle-Family)	1892	Permit			Historic/Current

CONSTRUCTION DATA

Construction Event	Start	Source	Stop	Source	Cost Source	
Orig Construction	1892	Permit			1750 Permit	
Construction Event	Asso	ciation		Associated	Name	
orig Construction	Archi	tect		Mindeleff,	Victor O.	
Drig Construction	Build	er		Stewart & V	Walters	
orig Construction	Owne	er		Johnson, C	George H.	
Construction Notes:						
one of 8 rowhouses const	tructed from th	e same permi	t (#0220).			

PEOPLE/EVENTS DATA

Racial Segregation Status:

SETTING/SHAPE/SIZE DATA

Surroundings: Streetscape:	Urban Intact	Cros	s Reference Notes:	
Relate to Othr Bldgs:				
Relate to Street:	Row (1 of 6) Face on Setback Line			
Massing:	Row Bldg (Rect. Bay)			
Footprint:	L-Shaped			
Number Stories:	2			
Bays Wide:	2			
Height:		Outbuilding T	уре	Contributing Status
Width:	16			
Depth/Length:	32			
SqFt:				
Volume:				
Lot Width				
Lot Depth/Length:		Outbuilding N	lotes:	
Lot SqFt:				
Acreage:				
Has Driveway:				

Architectural Style(s)

Queen Anne

Exterior & Architectural Notes:

October 2010: This two-story, two-bay rowhouse was constructed in 1892 by Stewart & Walters for owner George H. Johnson. Designed by Victor Mindeleff, the Queen-Anne-style rowhouse is one of eight similar buildings constructed from the same permit (#0220). The dwelling is composed of a rectangular main block with a two-story rectangular projecting bay on the façade (north elevation) and a two-story ell on the rear (south) elevation. The brick building sits on a solid brick foundation and is faced with stretcher-bond brick on the façade. It is capped by a sloping roof with a molded metal cornice and a checkerboard brick frieze. An interior brick chimney with a plain cap pierces the roof. Window openings hold single and paired 1/1, double-hung, vinyl sash with concrete lug sills. A rowlock brick stringcourse served as a continuous sill on the second story and a checkerboard brick stringcourse extends below the window opening above the main entry. It has a three-course segmental rowlock brick arch. First-story openings on the bay have concrete lug lintels and second-story openings have jack brick arches. The single-leaf entry is edged by a small 1/1, double-hung, vinyl-sash window. A metal awning supported by metal filigree posts shelters the entry. Stucco covers the rear elevation of the ell, which is fenestrated with 1/1, double-hung, vinyl-sash windows with segmental arches. Fenestration of the first story was obscured by a full-width metal awning.

Site Notes:

October 2010: This rowhouse sits on the south side of the street on a grassy sloping lot edged by a metal chain-link fence. The dwelling is set back approximately 15 feet from the public brick sidewalk. The back yard is enclosed by a wood privacy fence.

NOTABLE FEATURES DATA

Component

Feature

EXTERIOR MATERIALS DATA

Roof Component	Material	Color	Treatment	Source	
Wall Component	Material	Color	Treatment	Source	
Structure Component	Material	Feature		Source	
Materials Notes:					

WINDOW/DOOR/INTERIOR DATA

Window Location	Aperture Shape	Туре	Lights	Material		
Deer Leastion	Anortura Shana	Turce	Pamels	Material		
Door Location	Aperture Shape	Туре	Pameis	Material		
Notable Interior Plan(s)			Notable Interior Feature(s)			
Interior Notes:						
PLAN/SURVEY	/DESIGNATION DATA					
Neighborhood:	Capitol Hill		Historic District(s)			
Subdivision:						
Ward/ANC:						
Zoning:			Designation Event(s)			
Contribution						

Contrib	uting:					
Survey((s)		Level(s) of Investigation			
Capitol	Hill - Phase 1D		Permit Research Reconnaissance Survey			
PHOT	OS - DIGITIZED					
Caption	Ľ					
Path:	C:\Users\CHRS\Documents\CHRS		Undispla	yable Image Format		
File:	Databases\Capitol Hill Phase 1D - St\Database\Pictures\Square 1051 1421_G_Street_NE_facade_lookin	- Re-Sized\				
Date:: Code::	Photog: R:	Fr:				
Caption	Ľ					
			Undispla	yable Image Format		
Path: File:	C:\Users\CHRS\Documents\CHRS Databases\Capitol Hill Phase 1D - St\Database\Pictures\Square 1051 1421_G_Street_NE_facade_lookin	11 to 15th - Re-Sized\				
Date:: Code::	Photog:	Fr:				
Caption	:					
			Undispla	yable Image Format		
Path: File:	C:\Users\CHRS\Documents\CHRS Databases\Capitol Hill Phase 1D - St\Database\Pictures\Square 1051 1421_G_Street_NE_rear_looking_	11 to 15th - Re-Sized\				
Date:: Code::	Photog: R:	Fr:				
РНОТ	OS - B/W OR NON-DIGITIZED					
Photo C	Code Roll Frame(s)	Date	Photographer	Caption		
MISCE	ELLANEOUS NOTES DATA					
Notes:						
PERM	IT DATA					
	Issue Date Number Typ		Remarks			
07/27/1	892 0220 Bu	ild				

Permit Note	es:				
BIBLIOGE	RAPHIC DATA				
Short Citati	on	Туре	Date	Remarks	
Bibliograph	ic Notes:				
SIGNIFIC	ANCE DATA]
Study Unit					
Code	Criteria				

Date	Individual	Action
11/9/2010	Litowitz (DDL), Dana	Record Updated
11/9/2010	Litowitz (DDL), Dana	Record Created

ID Number: 1051-0802

BASICS DATA

ID Numbe	er: 1051-	0802	Year Built:	1892	Data Sou	irce:	Permit		
Number	er Extended Street Quad Type of Address								
1423		G Street			NE Curr	ent			
Name(s)			Type of Name						
Rowhous	se, 1423 G S	treet, N.E.		Comm	on				
TaxCode1	TaxCode2	2 TaxCode3	Туре	Explai	n				
1051/0802	2		Square/Lot	Curre	nt				

STATUS/PURPOSE/USE DATA

Resource Type:	Building		Sta	atus Currei	nt: Extant	
Desig. Status:	Historic		Qu	ality:		
Purpose:	Rowhouse		Co	ndition:	Good	
Function/Use		Start	Source	Stop	Source	Explain
Residential (Sir	ngle-Family)	1892	Permit			Historic/Current

CONSTRUCTION DATA

Construction Event	Start	Source	Stop	Source	Cost Source	
Orig Construction	1892	Permit			1750 Permit	
Construction Event	Asso	ciation		Associated	Name	
Drig Construction	Archi	tect		Mindeleff,	Victor O.	
Orig Construction	Build	er		Stewart & V	Walters	
Drig Construction	Owne	er		Johnson, G	George H.	
Construction Notes:						
One of 8 rowhouses const	ructed from th	e same permi	t (#0220).			

PEOPLE/EVENTS DATA

Racial Segregation Status:

SETTING/SHAPE/SIZE DATA

Surroundings:	Urban	Cross Referenc	e Notes:
Streetscape: Relate to Othr Bldgs:	Intact		
Relate to Street:	Face on Setback Line		
Massing:	Row Bldg (Rect. Bay)		
Footprint:	L-Shaped		
Number Stories:	2		
Bays Wide:	2	<u></u>	
Height:		Outbuilding Type	Contributing Status
Width:	16		
Depth/Length:	32		
SqFt:			
Volume:			
Lot Width			
Lot Depth/Length:		Outbuilding Notes:	
Lot SqFt:			
Acreage:			
Has Driveway:]		

STYLE/EXTERIOR DATA

Architectural Style(s)

Queen Anne

Exterior & Architectural Notes:

October 2010: This two-story, two-bay rowhouse was constructed in 1892 by Stewart & Walters for owner George H. Johnson. Designed by Victor Mindeleff, the Queen-Anne-style rowhouse is one of eight similar buildings constructed from the same permit (#0220). The dwelling is composed of a rectangular main block with a two-story rectangular projecting bay on the façade (north elevation) and a two-story ell on the rear (south) elevation. The brick building sits on a solid brick foundation and is faced with stretcher-bond brick on the façade. It is capped by a sloping roof with a molded metal cornice and a checkerboard brick frieze. An interior brick chimney with a plain cap pierces the roof. Window openings hold single and paired 1/1, double-hung, vinyl sash with concrete lug sills. A rowlock brick stringcourse served as a continuous sill on the second story and a checkerboard brick stringcourse extends below the window opening above the main entry, which also has a three-course segmental rowlock brick arch. First-story openings on the bay have concrete lug lintels and second-story openings have jack brick arches. The single-leaf entry is edged by a one-light vinyl casement window. The sloping roof of the ell is pierced by an interior brick chimney that has been parged. The ell is fenestrated with single and paired 1/1, double-hung, vinyl-sash windows with concrete lug lintels and two-story openings have jack brick arches. A single-leaf entry on the first story was obscured by a metal awning.

Site Notes:

October 2010: This rowhouse sits on the south side of the street on a grassy sloping lot edged by a metal fence. The dwelling is set back approximately 15 feet from the public brick sidewalk. The back yard is enclosed by a wood privacy fence.

NOTABLE FEATURES DATA

Component

Feature

EXTERIOR MATERIALS DATA

Roof Component	Material	Color	Treatment	Source	
Wall Component	Material	Color	Treatment	Source	
Structure Component	Material	Feature		Source	
Materials Notes:					

WINDOW/DOOR/INTERIOR DATA

Window Location	Aperture Shape	Туре	Lights	Material	
Deer Leastion	Aporturo Shopo	Turce	Pamels	Material	
Door Location	Aperture Shape	Туре	Pameis	Material	
Notable Interior P	lan(s)		Notable Interior Feature(s)		
Interior Notes:					
PLAN/SURVEY	/DESIGNATION DATA				
Neighborhood:	Capitol Hill		Historic District(s)		
Subdivision:					
Ward/ANC:					
Zoning:			Designation Event(s)		
Cantributing					

Contrib	uting:	
Survey	(s)	Level(s) of Investigation
Capitol	l Hill - Phase 1D	Permit Research Reconnaissance Survey
PHOT	OS - DIGITIZED	
Caption		
		Undisplayable Image Format
Path:	C:\Users\CHRS\Documents\CHRS Databases\Capitol Hill Phase 1D - 11 to 15th St\Database\Pictures\Square 1051 - Re-Sized	Ν
File: Date::	1423_G_Street_NE_facade_looking_SE.JPG	
Code::	Photog: R: Fr:	
Caption	1:	
		Undisplayable Image Format
Path:	C:\Users\CHRS\Documents\CHRS Databases\Capitol Hill Phase 1D - 11 to 15th St\Database\Pictures\Square 1051 - Re-Sized	
File:	1423_G_Street_NE_facade_looking_SW.jpg	л
Date:: Code::	Photog: R: Fr:	
Caption		
		Undianteuchte Image Commet
Dath		Undisplayable Image Format
Path: File:	C:\Users\CHRS\Documents\CHRS Databases\Capitol Hill Phase 1D - 11 to 15th St\Database\Pictures\Square 1051 - Re-Sized 1423_G_Street_NE_rear_looking_NE.jpg	Ν
Date::	Photog:	
Code::	R: Fr:	
РНОТ	OS - B/W OR NON-DIGITIZED	
Photo C	Code Roll Frame(s) D	ate Photographer Caption
MISCE	ELLANEOUS NOTES DATA	
Notes:		
PERM	IT DATA	
Permit	Issue Date Number Type	Remarks
07/27/1	892 0220 Build	

Permit Note	es:				
BIBLIOGE	RAPHIC DATA				
Short Citati	on	Туре	Date	Remarks	
Bibliograph	ic Notes:				
SIGNIFIC	ANCE DATA]
Study Unit					
Code	Criteria				

Date	Individual	Action
11/9/2010	Litowitz (DDL), Dana	Record Updated
11/9/2010	Litowitz (DDL), Dana	Record Created

ID Number: 1051-0803

BASICS DATA

ID Numbe	er: 1051-	0803	Year Built:	1892	Data	a Source:	Permit		
Number Extended Street Quad Type of Address									
1425		G Street			NE	Current			
Name(s)			Type of Name						
Rowhous	e, 1425 G St	treet, N.E.		Comm	on				
TaxCode1	TaxCode2	2 TaxCode3	Туре	Explai	n				
1051/0803	3		Square/Lot	Curre	nt				

STATUS/PURPOSE/USE DATA

Resource Type:	Building		Sta	atus Currei	nt: Extant	
Desig. Status:	Historic		Qu	ality:		
Purpose:	Rowhouse		Co	ndition:	Good	
Function/Use		Start	Source	Stop	Source	Explain
Residential (Sir	ngle-Family)	1892	Permit			Historic/Current

CONSTRUCTION DATA

Construction Event	Start	Source	Stop	Source	Cost Source	
Orig Construction	1892	Permit			1750 Permit	
Construction Event	Asso	ciation		Associated	Name	
Drig Construction	Archi	tect		Mindeleff,	Victor O.	
Orig Construction	Build	er		Stewart & V	Walters	
Drig Construction	Owne	er		Johnson, G	George H.	
Construction Notes:						
One of 8 rowhouses const	ructed from th	e same permi	t (#0220).			

PEOPLE/EVENTS DATA

Racial Segregation Status:

SETTING/SHAPE/SIZE DATA

	Urban Intact Row End (1 of 6)	Cros	s Reference Note	is:
Relate to Street:	Face on Setback Line			
Massing:	Row Bldg (Rect. Bay)			
Footprint:	L-Shaped			
Number Stories:	2 plus basement			
Bays Wide:	2			
Height:		Outbuilding T	уре	Contributing Status
Width:	16			
Depth/Length:	32			
SqFt:				
Volume:				
Lot Width				
Lot Depth/Length:		Outbuilding N	lotes:	
Lot SqFt:				
Acreage:				
Has Driveway:				
, L		L		

Architectural Style(s)

Queen Anne

Exterior & Architectural Notes:

October 2010: This two-story, two-bay rowhouse was constructed in 1892 by Stewart & Walters for owner George H. Johnson. Designed by Victor Mindeleff, the Queen-Anne-style rowhouse is one of eight similar buildings constructed from the same permit (#0220). The dwelling is composed of a rectangular main block with a two-story rectangular projecting bay on the façade (north elevation). The brick building sits on a solid brick foundation and is faced with stretcher-bond brick. It is capped by a sloping roof with a molded metal cornice and a checkerboard brick frieze. An interior parged brick chimney with a plain cap pierces the roof. Window openings hold single and paired 1/1, doublehung, vinyl sash with concrete lug sills and a rowlock brick stringcourse that serves as a continuous lintel. Openings on the bay and the first story of the main block have concrete lug lintels, while the opening above the main entry and those on the upper story of the side (east) elevation have three-course rowlock brick segmental arches. The main entry is located on the facade and the opening has been enlarged. It holds a wide single-leaf door. The rear elevation has been parged and is fenestrated with 1/1, double-hung, vinyl-sash windows with brick rowlock sills and a single-leaf door.

Site Notes:

October 2010: This rowhouse sits on the southwest corner of G Street, N.E. and 14th Place, N.E. on a concrete-paved sloping lot edged by a metal fence. The dwelling is set back approximately 15 feet from the public brick sidewalk. The back yard is enclosed by a tall brick wall with a metal gate. A brick patio is located to the rear of the dwelling.

NOTABLE FEATU	IRES DATA					
Component	F	Feature				
EXTERIOR MATE	RIALS DATA					
Roof Component	Material	Color	Treatment	Source		
Wall Component	Material	Color	Treatment	Source		
Structure Componen	t Material	Feature		Source		
Materials Notes:						
WINDOW/DOOR/I	NTERIOR DATA					
Window Location	Aperture Shape	Туре	L	ights	Material	
Door Location	Aperture Shape	Туре	F	Pamels	Material	

Notable Interior Plan(s)

Notable Interior Feature(s)

Interior Notes:

PLAN/SURVEY/DESIGNATION DATA

Neighborhood: Subdivision:	Capitol Hill	Historic District(s)
Ward/ANC:		
Zoning:		Designation Event(s)
Contributing:		

Survey(s)	Level(s) of Investigation				
Capitol	Hill - Phase 1D	Permit Research Reconnaissance Survey				
рното	OS - DIGITIZED					
Caption	:					
		Undisplayable Image Format				
Path:	C:\Users\CHRS\Documents\CHRS Databases\Capitol Hill Phase 1D - 11 to 15th St\Database\Pictures\Square 1051 - Re-Sized\					
File:	1425_G_Street_NE_facade_looking_S.JPG					
Date::	Photog:					
Code::	R: Fr:					
Caption	:					
		Undisplayable Image Format				
		Undisplayable Image Format				
Path:	C:\Users\CHRS\Documents\CHRS Databases\Capitol Hill Phase 1D - 11 to 15th					
File:	St\Database\Pictures\Square 1051 - Re-Sized\ 1425_G_Street_NE_facade_looking_SE.JPG					
Date::	Photog:					
Code::	R: Fr:					
Caption						
		Undisplayable Image Format				
Path:	C:\Users\CHRS\Documents\CHRS					
	Databases\Capitol Hill Phase 1D - 11 to 15th St\Database\Pictures\Square 1051 - Re-Sized\					
File:	1425_G_Street_NE_facade_looking_SW.JPG					
Date::	Photog:					
Code::	R: Fr:					
Caption						
		Undisplayable Image Format				
Path:	C:\Users\CHRS\Documents\CHRS Databases\Capitol Hill Phase 1D - 11 to 15th					
	St\Database\Pictures\Square 1051 - Re-Sized\					
File:	1425_G_Street_NE_rear_looking_NW.JPG					
Date:: Code::	Photog: R: Fr:					
Coue.	R: Fr:					

Undisplayable Image Format

Path:	n: C:\Users\CHRS\Documents\CHRS Databases\Capitol Hill Phase 1D - 11 to 15th St\Database\Pictures\Square 1051 - Re-Sized\									
File:			de_looking_S							
Date::		Photog:								
Code::			R:	Fr:						
PHOT	OS - B/W (DR NON-DI	GITIZED							
Photo (Code	Roll	Frame(s)	Date	Photogra	pher	Caption			
MISCE	ELLANEOU	IS NOTES [ΑΤΑ							
Notes:										
PERM	IT DATA									
Permit	Issue Date		Number Type		Remarks					
07/27/1	892		0220 Build	l					_	
Permit	Notes:									
BIBLIC	OGRAPHIC	DATA								
Short C	Citation			Туре	Date	Remarks			_	
Bibliogr	aphic Notes	:							-	
SIGNI	FICANCE I	DATA								
Study L	Jnit									
Code	Crit	eria					_			

Date	Individual	Action
11/9/2010	Litowitz (DDL), Dana	Record Updated
11/9/2010	Litowitz (DDL), Dana	Record Created

ID Number: 1051-0147

BASICS DATA

ID Number:	: 1051-	0147	Year	Built: 1892	Da	ta Source:	Permit		
Number	Extended	Street			Qua	d Type of Ad	dress		
642		14th Place			NE	Current			
Name(s)				Туре	e of Name	9			
Single Dwo	elling, 642	14th Place, N	N.E.	Con	nmon				
TaxCode1	TaxCode2	2 TaxCode3	Туре	Exp	lain				
1051/0147			Square/	Lot Cu	rent				
etatue/		E/USE DATA	•						
Resource 1			۹	ç	Status Cur	rrent: Extant			
Desig. Stat		•			Quality:				
Purpose:	Resi	dential		C	Condition:	Good			
Function/U	se		Start	Source	Stop	, :	Source	Explain	
Residentia	l (Single-F	amily)	1892	Permit				Historic/Current	
CONSTRU		ΑΤΑ							
Constructio	on Event	S	Start	Source	Stop	Source	e	Cost Source	
Orig Const	truction	1	892	Permit				1750 Permit	
Constructio	on Event		Associa	tion		Asso	ciated Na	ime	
Orig Const	truction		Archited	ct		Mino	deleff, Vic	ctor O.	
Orig Const	truction		Builder			Stev	vart & Wa	lters	
Orig Const	truction		Owner			Johi	nson, Geo	orge H.	
Constructio	on Notes:								
One of 8 d	wellings co	onstructed fr	om the sa	me permit (#0220).				

PEOPLE/EVENTS DATA

Racial Segregation Status:

SETTING/SHAPE/SIZE DATA

Surroundings: Streetscape:	Urban Intact	Cross Reference	ce Notes:
Relate to Othr Bldgs:			
Relate to Street:	Face on Line		
Massing:	Row Building/Oriel		
Footprint:	L-Shaped		
Number Stories:	2 plus basement		
Bays Wide:	2	L	
Height:		Outbuilding Type	Contributing Status
Width:	16		
Depth/Length:	32		
SqFt:			
Volume:			
Lot Width			
Lot Depth/Length:		Outbuilding Notes:	
Lot SqFt:			
Acreage:			
Has Driveway:			

STYLE/EXTERIOR DATA

Architectural Style(s)

Queen Anne

Romanesque Revival

Exterior & Architectural Notes:

October 2010: This two-story, two-bay rowhouse was constructed in 1892 by Stewart & Walters for owner George H. Johnson. Designed by Victor Mindeleff, the rowhouse is one of eight similar buildings constructed from the same permit (#0220). The dwelling exhibits influences from the Queen Anne and Romanesque Revival styles. It consists of a rectangular main block with a two-story ell on the rear (west) elevation. Set on a solid brick foundation, the building is constructed of five-course, American-bond brick and is faced with stretcher-bond brick. The sloping roof is edged by a molded metal cornice with a checkerboard brick frieze. Fenestration consists of 1/1, double-hung, vinyl-sash windows with concrete lug sills and a recessed single-leaf entry. The entry is framed by a three-course rowlock brick semicircular arch. The first-story window openings on the façade (east elevation) have jack brick arches. The second-story opening and the openings on the secondary elevations have two-course rowlock brick segmental arches. A three-sided canted oriel is located on the southernmost bay of the upper story of the façade. The oriel has a parged spandrel and is capped by a half-hipped metal roof with a molded metal cornice. Brick pilasters frame the oriel, which sits on a checkerboard brick stringcourse. Openings on the rear elevation of the ell have header-brick sills.

Site Notes:

October 2010: This rowhouse sits on the west side of the street and directly fronts the public brick sidewalk. The back yard is enclosed with a wood privacy fence.

NOTABLE FEATURES DATA

Component

Feature

EXTERIOR MATERIALS DATA

Roof Component	Material	Color	Treatment	Source	
Wall Component	Material	Color	Treatment	Source	
Structure Component	Material	Feature		Source	
Structure Component	Material	Feature		Source	

Materials Notes:

WINDOW/DOOR/INTERIOR DATA

Window Location	Aperture Shape	Туре	Lights	Material			
	Apendre Shape	туре	Lights	Watenai			
Door Location	Aperture Shape	Туре	Pamels	Material			
Notable Interior Plan(s)			Notable Interior Feature(s)				
Interior Notes:							
PLAN/SURVEY	DESIGNATION DATA						
Neighborhood:	Capitol Hill		Historic District(s)				
Subdivision:							
Ward/ANC:							
Zoning:			Designation Event(s)				
Contributina:							

Survey((s)				Level(s) of Investigation			
Capitol	Hill - Phas	se 1D			Permit Research Reconnaissance Survey			
РНОТ	OS - DIGI	TIZED						
Caption	:							
					Undispla	yable Image Format		
Path:	Database		ments\CHRS II Phase 1D - 11 to Square 1051 - Re					
File:			acade_looking_N					
Date:: Code::		Photog:	R: I	=r:				
Caption	1:							
					Undienla	yable Image Format		
Path:	C:\Llsors	\CHRS\Docu	ments\CHRS		Undispla	lyable image i ormat		
1 a	Database	es\Capitol Hil	I Phase 1D - 11 to					
File:			Square 1051 - Re acade_looking_S					
Date::		Photog:	-					
Code::			R: I	Fr:				
Caption	1:							
					Undispla	yable Image Format		
Path:	Database		ments\CHRS II Phase 1D - 11 to Square 1051 - Re					
File:	642_14th	_Place_NE_r	rear_looking_NE.	JPG				
Date::		Photog:	D					
Code::			R: I	Fr:				
PHOT	0S - B/W	or Non-Di	GITIZED					
Photo C	Code	Roll	Frame(s)	Date	Photographer	Caption		
MISCF		US NOTES	DATA					
Notes:								
140163.								
PERM	IT DATA							
Permit I	Issue Date		Number Type		Remarks			
		-						

Permit Note	es:				
BIBLIOGE	RAPHIC DATA				
Short Citati	on	Туре	Date	Remarks	
Bibliograph	ic Notes:				
SIGNIFIC	ANCE DATA]
Study Unit					
Code	Criteria				

Date	Individual	Action
11/9/2010	Litowitz (DDL), Dana	Record Updated
11/9/2010	Litowitz (DDL), Dana	Record Created

ID Number: 1051-0148

BASICS DATA

ID Number:	1051·	-0148	Year	Built: 1892	Da	ta Source:	Permit	
Number E	Extended	Street			Qua	d Type of Ad	dress	
640		14th Place			NE	Current		
Name(s)				Тур	e of Name)		
Single Dwe	elling, 640	14th Place, N	N.E.	Cor	nmon			
TaxCode1	TaxCode2	2 TaxCode3	Туре	Ex	plain			
1051/0148			Square/	'Lot Cu	rrent			
CTATUC/								
Resource T		E/USE DAT/	4		Status Cu	rent: Extant		
Desig. Statu		•			Quality:			
Purpose:		idential			Condition:	Good		
Function/Us	se		Start	Source	Stop	. :	Source	Explain
Residentia	l (Single-F	amily)	1892	Permit				Historic/Current
CONSTRU		ΑΤΑ						
Constructio	n Event	S	Start	Source	Stop	Sourc	е	Cost Source
Orig Const	ruction	1	892	Permit				1750 Permit
Constructio	n Event		Associa	tion		Asso	ciated Na	ime
Orig Const	ruction		Archite	ct		Mine	deleff, Vic	tor O.
Orig Const	ruction		Builder			Stev	vart & Wa	lters
Orig Const	ruction		Owner			Joh	nson, Geo	orge H.
Constructio	n Notes:							
One of 8 dv	wellings c	onstructed fr	om the sa	me permit (#0220).			

PEOPLE/EVENTS DATA

Racial Segregation Status:

SETTING/SHAPE/SIZE DATA

Surroundings: Streetscape: Relate to Othr Bldgs: Relate to Street: Massing:	Face on Line Row Bldg (Rect. Bay)	Cross Reference	> Notes:
Footprint: Number Stories: Bays Wide: Height:	L-Shaped 2 2	Outbuilding Type	Contributing Status
Width: Depth/Length: SqFt: Volume: Lot Width Lot Depth/Length: Lot SqFt: Acreage:	16 32	Outbuilding Notes:	
Has Driveway:			

STYLE/EXTERIOR DATA

Architectural Style(s)

Queen Anne

Romanesque Revival

Exterior & Architectural Notes:

October 2010: This two-story, two-bay rowhouse was constructed in 1892 by Stewart & Walters for owner George H. Johnson. Designed by Victor Mindeleff, the rowhouse is one of eight similar buildings constructed from the same permit (#0220). The dwelling exhibits influences from the Queen Anne and Romanesque Revival styles. It consists of a rectangular main block with a one-story rectangular projecting bay on the façade (east elevation) and a two-story ell on the rear (west) elevation. Set on a solid brick foundation, the building is constructed of irregularly-coursed, Americanbond brick and is faced with stretcher-bond brick. The sloping roof is edged by a molded metal cornice with a checkerboard brick frieze and is pierced by metal flues. Fenestration consists of 1/1, double-hung, vinyl-sash windows with concrete lug sills and a recessed double-leaf entry with a semicircular transom. The entry is framed by a threecourse rowlock brick semicircular arch. The first-story window openings on the bay have a continuous concrete lintel capped by a checkerboard brick stringcourse. A rowlock brick stringcourse serves as a continuous sill. The secondstory opening above the entry and the openings on the secondary elevations have two-course rowlock brick segmental arches. The flat roof of the bay is edged by a wood and metal balustrade. Access to the roof of the bay is provided by a single-leaf entry that is capped by a three-course rowlock brick segmental arch. Openings on the rear elevation of the ell have header-brick sills. A wood deck is located on the roof top and is edged by a horizontally laid wood privacy fence. A wood pergola was barely visible from the street.

Site Notes:

October 2010: This rowhouse sits on the west side of the street and directly fronts the public brick sidewalk. The back yard is enclosed with a wood privacy fence and is accessed by a paneled vinyl roll-up door.

NOTABLE FEATURES DATA

Feature

EXTERIOR MATERIALS DATA

Roof Component	Material	Color	Treatment	Source
Wall Component	Material	Color	Treatment	Source
Structure Component	Material	Feature		Source
Materials Notes:				

WINDOW/DOOR/INTERIOR DATA

Window Location	Aperture Shape	Туре	Lights	Material	
Door Location	Aperture Shape	Туре	Pamels	Material	
Notable Interior Pla	n(s)		Notable Interior Feature(s)		
Interior Notes:					
PLAN/SURVEY/	DESIGNATION DATA				
Neighborhood:	Capitol Hill		Historic District(s)		

Tuesday, June 25, 2013

Subdivision:

Zoning: Contributing:

Survey(s)

Capitol Hill - Phase 1D

Designation Event(s)

Level(s) of Investigation

Permit Research Reconnaissance Survey

PHOTOS - DIGITIZED

Caption:

Undisplayable Image Format

Path:	C:\Users\CHRS\Documents Databases\Capitol Hill Phas St\Database\Pictures\Squar	se 1D	- 11 to 15th
File:	640_14th_Place_NE_facade	_loo	oking_NW.jpg
Date::	Photog:		
Code::		R:	Fr:

Caption:

Undisplayable Image Format

Path: File:	C:\Users\CHRS\Docume Databases\Capitol Hill P St\Database\Pictures\Sq 640_14th_Place_NE_fact G	hase 1D uare 105	- 11 to 15th 1 - Re-Sized\
Date::	Photog:		
Code::		R:	Fr:

Caption:

Undisplayable Image Format

Path: File:	C:\Users\CHRS\Documents\CHRS Databases\Capitol Hill Phase 1D - 11 to 15th St\Database\Pictures\Square 1051 - Re-Sized\ 640_14th_Place_NE_rear_looking_NE.jpg									
Date::		Photog:								
Code::			R:	Fr:						
РНОТС	PHOTOS - B/W OR NON-DIGITIZED									
Photo C	ode	Roll	Frame(s)	Date	Photographer	Caption				
MISCE	MISCELLANEOUS NOTES DATA									
Notes:										
PERMI	PERMIT DATA									
Permit I	ssue Date	Nu	mber Type		Remarks					

07/27/1892		0220 Bu	uild			
Permit Notes	:					
BIBLIOGR	APHIC DATA					
Short Citation	1		Туре	Date	Remarks	 _
Bibliographic	Notes:					
SIGNIFICA	NCE DATA					
Study Unit						
Code	Criteria					

Date	Individual	Action
11/9/2010	Litowitz (DDL), Dana	Record Updated
11/9/2010	Litowitz (DDL), Dana	Record Created

ID Number: 1051-0175

BASICS DATA

ID Numbe	r: 1051-	0175	Year Built:	1911 Da	ta Source:	Permit	
Number	Extended	Street		Qua	d Type of Add	Iress	
600		14th Place		NE	Current		
Name(s)				Type of Name)		
Rowhous	e, 600 14th	Place, N.E.		Common			
TaxCode1	TaxCode2	TaxCode3	Туре	Explain			
1051/0175	5		Square/Lot	Current			

STATUS/PURPOSE/USE DATA

Resource Type:	Building					
Desig. Status:	Historic		Qu	ality:		
Purpose:	Rowhouse	Condition: Good				
Function/Use		Start	Source	Stop	Source	Explain
Residential (Sir	ngle-Family)	1911	Permit			Historic/Current

CONSTRUCTION DATA

Construction Event	Start	Source	Stop	Source	Cost Source	
Orig Construction	1911	Permit			1250 Permit	
Construction Event	Asso	ciation		Associated	Name	
Orig Construction	Arch	itect		Turner, Sa	nuel R.	
Orig Construction	Build	ler		Burn, Jame	es D.	
Orig Construction	Owne	er		Burn, James D.		
Construction Notes:						
One of four rowhouses co	onstructed fron	n the same per	rmit (#3422).			

PEOPLE/EVENTS DATA

Racial Segregation Status:

SETTING/SHAPE/SIZE DATA

Surroundings:	Urban	Cross Reference No	otes:
Streetscape: Relate to Othr Bldgs:	Intact		
Relate to Street:	Face on Setback Line		
Massing:	Row Building/Flat Front		
Footprint:	Rectangular		
Number Stories:	2		
Bays Wide:	2	<u> </u>	
Height:		Outbuilding Type	Contributing Status
Width:	12		
Depth/Length:	32		
SqFt:			
Volume:			
Lot Width			
Lot Depth/Length:		Outbuilding Notes:	
Lot SqFt:			
Acreage:			
Has Driveway:]		
	-	L	

STYLE/EXTERIOR DATA

Architectural Style(s)

Classical Revival

Exterior & Architectural Notes:

October 2010: This two-story, two-bay rowhouse was constructed in 1911 by owner/builder James D. Burn. Designed by Samuel R. Turner, the building is one of four similar rowhouses constructed from the same permit (#3422). The building reflects a restrained interpretation of the Classical Revival style. It sits on a solid concrete foundation and is constructed of five-course, American-bond brick. The sloping roof is ornamented with a molded metal cornice and brick corbeling and is pierced by an interior parged brick chimney with a plain cap. The first story is fenestrated with a single-leaf entry and a 1/1, double-hung, vinyl-sash window; both with blind transoms. The upper story holds a paired one-light vinyl sliding window. All openings have concrete lug sills and are capped by segmental brick arches. Secondary elevations are fenestrated with 1/1, double-hung, vinyl-sash windows with concrete lug sills and two-course segmental brick arches. A single-leaf entry with a blind transom and segmental brick arch is located on the rear (west) elevation.

Site Notes:

October 2010: This rowhouse sits on the west side of the street and is set back approximately three feet from the public brick sidewalk. The back yard is enclosed with a wood privacy fence.

NOTABLE FEATURES DATA

Component	Feature
-----------	---------

EXTERIOR MATERIALS DATA

Roof Component	Material	Color	Treatment	Source		
Wall Component	Material	Color	Treatment	Source		
Structure Component	Material	Feature		Source		
Materials Notes:						
WINDOW/DOOR/IN						
Window Location	Aperture Shape	Туре	Lig	phts	Material	
Door Location	Aperture Shape	Туре	Ра	mels	Material	
Notable Interior Plan(s)		Notable Interior Fe	eature(s)		
Interior Notes:						
PLAN/SURVEY/DE	SIGNATION DATA					
Neighborhood: Ca	pitol Hill		Historic District(s)			
Subdivision:						
Ward/ANC:						
Zoning:			Designation Even	t(s)		
Contributing:						
Survey(s)			Level(s) of Investi	gation		

Permit Research

Capitol Hill - Phase 1D

PHOTOS - DIGITIZED

Caption:

Undisplayable Image Format

Path:	C:\Users\CH Databases\(St\Database	Capitol Hill	Phase 1 Square 1	ID - 11 051 - R	e-Sized\			
File:	600_14th_P		acade_lo	ooking_	NW.jpg			
Date::		Photog:	Γ.		F			
Code::			R:		Fr:			
Caption	.:							
						Undispla	ayable Image Forma	t
Path:	C:\Users\CH Databases\(St\Database	Capitol Hill	Phase 1	ID - 11 1				
File:	600_14th_P		-					
Date::		Photog:						
Code::			R:		Fr:			
Caption	:							
						Undispla	ayable Image Forma	t
Path:	C:\Users\CH Databases\(St\Database	Capitol Hill	Phase 1	ID - 11		enciopic		
File:	600_14th_P		-					
Date::		Photog:		•				
Code::		-	R:		Fr:			
РНОТС	OS - B/W OF	R NON-DIC	GITIZED)				
Photo C	Code	Roll	Fram	e(s)	Date	Photographer	Caption	
MISCE			ΔΤΔ					
Notes:								
PERMI	IT DATA							
				_				
	ssue Date		Number			Remarks		
02/04/1	911		3422	Build				
Permit I	Notes:							

BIBLIOGRAPHIC DATA

Short Citation	Туре	Date	Remarks	
Bibliographic Notes:				
SIGNIFICANCE DATA				
Study Unit				
Code Criteria				

Date	Individual	Action
11/9/2010	Litowitz (DDL), Dana	Record Updated
11/9/2010	Litowitz (DDL), Dana	Record Created

ID Number: 1051-0814

BASICS DATA

ID Numbe	r: 1051-	0814	Year Built:	1911 C	ata Source:	Permit	
Number	Extended	Street		Qu	ad Type of Ad	ldress	
602		14th Place		NE	Current		
Name(s)				Type of Nar	ne		
Rowhous	e, 602 14th	Place, N.E.		Common			
TaxCode1	TaxCode2	2 TaxCode3	Туре	Explain			
1051/0814	ļ		Square/Lot	Current			

STATUS/PURPOSE/USE DATA

Resource Type:	Building					
Desig. Status:	Historic		Qu	ality:		
Purpose:	Rowhouse	Condition: Good				
Function/Use		Start	Source	Stop	Source	Explain
Residential (Sir	ngle-Family)	1911	Permit			Historic/Current

CONSTRUCTION DATA

Construction Event	Start	Source	Stop	Source	Cost Source		
Orig Construction	1911	Permit			1250 Permit		
Construction Event	Asso	ciation	Associated Name				
Orig Construction	Architect			Turner, Samuel R.			
Orig Construction	Builder			Burn, James D.			
Orig Construction	Owner			Burn, James D.			
Construction Notes:							
One of four rowhouses co	onstructed from	the same per	rmit (#3422).				

PEOPLE/EVENTS DATA

Racial Segregation Status:

SETTING/SHAPE/SIZE DATA

Surroundings: Urban	Cross Reference No	ites:
Streetscape: Intact		
Relate to Othr Bldgs: Row (1 of 4)		
Relate to Street: Face on Setback Line		
Massing: Row Building/Flat Front		
Footprint: L-Shaped		
Number Stories: 2		
Bays Wide: 2		
Height:	Outbuilding Type	Contributing Status
Width: 12		
Depth/Length: 32		
SqFt:		
Volume:		
Lot Width		
Lot Depth/Length:	Outbuilding Notes:	
Lot SqFt:		
Acreage:		
Has Driveway:		

Architectural Style(s)

Classical Revival

Exterior & Architectural Notes:

October 2010: This two-story, two-bay rowhouse was constructed in 1911 by owner/builder James D. Burn. Designed by Samuel R. Turner, the building reflects a restrained interpretation of the Classical Revival style and is one of four similar rowhouses constructed from the same permit (#3422). The building consists of a rectangular main block with a twostory, one-bay ell on the rear (west) elevation. It sits on a solid concrete foundation and is constructed of five-course, American-bond brick. The sloping roof is ornamented with a molded metal cornice and brick corbeling and is pierced by an interior brick chimney with a plain cap. Fenestration consists of a single-leaf entry with a blind transom and single and paired 1/1, double-hung, vinyl-sash windows with concrete lug sills. All openings on the main block have segmental brick arches. The rear of the main block and the ell are parged. Window openings on the ell have brick rowlock sills and the single-leaf entry is sheltered by a one-story, one-bay porch with a shed roof of asphalt shingles supported by a square wood post.

Site Notes:

October 2010: This rowhouse sits on the west side of the street and is set back approximately three feet from the public brick sidewalk on a sloping yard paved with bricks. The back yard is enclosed with a wood privacy fence.

NOTABLE FEATURES DATA

Feature

EXTERIOR MATERIALS DATA

Roof Component	Material	Color	Treatment	Source		
Wall Component	Material	Color	Treatment	Source		
Structure Componer	nt Material	Feature		Source		
Materials Notes:						
WINDOW/DOOR/I	INTERIOR DATA					
Window Location	Aperture Shape	Туре		Lights	Material	
Door Location	Aperture Shape	Туре		Pamels	Material	
Notable Interior Plan	(S)		Notable Interio	or Feature(s)		

Interior Notes:

PLAN/SURVEY/DESIGNATION DATA

Neighborhood: Subdivision: Ward/ANC:	Capitol Hill	Historic District(s)
Zoning:		Designation Event(s)
Contributing:		
Survey(s)		Level(s) of Investigation

PHOTOS - DIGITIZED

Caption:

Undisplayable Image Format

Path:	C:\Users\CH Databases\(St\Database	Capitol Hil	I Phase	1D - 11			
File:	602_14th_P	lace_NE_f	acade_l	ooking	_NW.JPG		
Date::		Photog:					
Code::			R:		Fr:		
Caption	n:						
						Undisplayable Image Format	
Path:	C:\Users\CH Databases\(St\Database	Capitol Hil	l Phase	1D - 11			
File:	602_14th_P	lace_NE_f	acade_le	ooking	_SW.JPG		
Date::		Photog:	_				
Code::			R:		Fr:		
Caption Path: File: Date::	C:\Users\CF Databases\(St\Database 602_14th_P	Capitol Hil Pictures lace_NE_r	l Phase Square '	1D - 11 1051 -	Re-Sized\	Undisplayable Image Format	
Code::		Photog:	R:		Fr:		
PHOT Photo (OS - B/W OF Code	Roll	GITIZEI Fram		Date	Photographer Caption	
MISCE	ELLANEOUS	NOTES	DATA				
Notes:							
PERM							
Permit	Issue Date		Number	Туре		Remarks	
02/04/1	1911		3422	Build			
Permit	Notes:						

BIBLIOGRAPHIC DATA

Short Citation	Туре	Date	Remarks	
D'hl's were his Nation				
Bibliographic Notes:				
SIGNIFICANCE DATA				
Study Unit				

Date	Individual	Action
11/9/2010	Litowitz (DDL), Dana	Record Updated
11/9/2010	Litowitz (DDL), Dana	Record Created

ID Number: 1051-0173

BASICS DATA

ID Number:	1051-	0173	Year Built:	1911	Dat	a Source:	Permit
Number I	Extended	Street			Quad	Type of Add	dress
604		14th Place			NE	Current	
Name(s)				Type of	Name		
Rowhouse, 604 14th Place, N.E.				Commo	n		
TaxCode1	TaxCode2	TaxCode3	Туре	Explain			
1051/0173			Square/Lot	Curren	t		

STATUS/PURPOSE/USE DATA

Resource Type:	Building		Sta	atus Currer	nt: Extant	
Desig. Status:	Desig. Status: Historic Quality:					
Purpose:	Rowhouse	Condition: Good				
Function/Use		Start	Source	Stop	Source	Explain
Residential (Sin	ngle-Family)	1911	Permit			Historic/Current

CONSTRUCTION DATA

Construction Event	Start	Source	Stop	Source	Cost Source	
Orig Construction	1911	Permit			1250 Permit	
Construction Event	Asso	ciation	Associated Name			
Orig Construction	Architect			Turner, Samuel R.		
Orig Construction	Builder			Burn, James D.		
Orig Construction	Owner			Burn, James D.		
Construction Notes:						
One of four rowhouses co	onstructed fron	n the same per	rmit (#3422)			

PEOPLE/EVENTS DATA

Racial Segregation Status:

SETTING/SHAPE/SIZE DATA

Surroundings:	Urban	Cross R	eference Notes:	
Streetscape:				
Relate to Othr Bldgs: Relate to Street:	Row (1 of 4) Face on Setback Line			
Massing: Footprint:	Row Building/Flat Front L-Shaped			
Number Stories:	2			
Bays Wide:	2	L		
Height:		Outbuilding Type	9	Contributing Status
Width:	12			
Depth/Length:	32			
SqFt:				
Volume:				
Lot Width				
Lot Depth/Length:		Outbuilding Note	s:	
Lot SqFt:				
Acreage:				
Has Driveway:				

STYLE/EXTERIOR DATA

Architectural Style(s)

Classical Revival

Exterior & Architectural Notes:

October 2010: This two-story, two-bay rowhouse was constructed in 1911 by owner/builder James D. Burn. Designed by Samuel R. Turner, the building reflects a restrained interpretation of the Classical Revival style and is one of four similar rowhouses constructed from the same permit (#3422). The building consists of a rectangular main block with a two-story, one-bay ell on the rear (west) elevation. It sits on a solid concrete foundation and is constructed of five-course, American-bond brick. The sloping roof is ornamented with a molded metal cornice and brick corbeling Fenestration consists of a single-leaf entry with a one-light transom and single and paired 1/1, double-hung, vinyl-sash windows with concrete lug sills. All openings on the main block have segmental brick arches. A one-story, one-bay addition was constructed on the south side of the ell. Faced with stretcher-bond brick, the addition has a shed roof of asphalt that is pierced by an interior metal flue. Fenestration of the addition and the ell was not visible.

Site Notes:

October 2010: This rowhouse sits on the west side of the street and is set back approximately three feet from the public brick sidewalk on a sloping yard edged by a low brick retaining wall. The back yard is enclosed with a wood privacy fence.

NOTABLE FEATURES DATA

Component

Feature

EXTERIOR MATERIALS DATA

Roof Component	Material	Color	Treatment	Source		
Wall Component	Madarial	Color	Treatment	Cauraa		
Wall Component	Material	Color	Treatment	Source		
Structure Componen	t Material	Feature		Source		
Materials Notes:						
WINDOW/DOOR/I	NTERIOR DATA					
Window Location	Aperture Shape	Туре	Lig	phts	Material	
Door Location	Aperture Shape	Туре	Pa	mels	Material	
Notable Interior Plan	(\$)		Notable Interior F	eature(s)		
Interior Notes:						
PLAN/SURVEY/D	ESIGNATION DATA					
Neighborhood: C Subdivision:	capitol Hill		Historic District(s)			
Ward/ANC: Zoning: Contributing:			Designation Even	t(s)		

Level(s) of Investigation

Survey(s)

PHOTOS - DIGITIZED

Caption:

Undisplayable Image Format

Path: File:	Databases St\Databa	CHRS\Docu s\Capitol Hi se\Pictures _Place_NE_	ill Phase Square	1D - 11 1051 - F	Re-Sized\		
Date::	004_1411_	Photog:	_iuouuc_i	coning	_011.01 0		
Code::		Thotog.	R	:	Fr:		
Caption	:						
Path:		CHRS\Docu				Undisplayable Image Format	
		s\Capitol Hi se\Pictures					
File:		Place_NE_					
Date::		Photog:					
Code::			R		Fr:		
Caption						Undisplayable Image Format	
Path:	Databases	CHRS\Docu s\Capitol Hi se\Pictures	ill Phase	1D - 11			
File:	604_14th_ E.JPG	Place_NE_	side_and	d_rear_	looking_N		
Date::		Photog:					
Code::			R	:	Fr:		
рното	os - B/W c	DR NON-D	IGITIZEI	D			
Photo C	ode	Roll	Fran	ne(s)	Date	Photographer Caption	
	LLANEOU	IS NOTES	DATA				
Notes:							
PERMI	T DATA						
Permit I	ssue Date		Number	Туре		Remarks	
02/04/19	911		3422	Build			
Permit N	Notes:						

BIBLIOGRAPHIC DAT	ΓΑ			
Short Citation	Туре	Date	Remarks	
Bibliographic Notes:				
SIGNIFICANCE DATA	<u> </u>			
Study Unit				
Code Criteria				

ID Number: 1051-0172

BASICS DATA

ID Numbe	r: 1051-	0172	Year Built:	1911	Dat	a Source:	Permit
Number	Extended	Street			Quad	Type of Add	dress
606		14th Place		I	NE	Current	
Name(s)				Type of N	lame		
Rowhous	e, 606 14th	Place, N.E.		Common	1		
TaxCode1	TaxCode2	2 TaxCode3	Туре	Explain			
1051/0172	2		Square/Lot	Current			

STATUS/PURPOSE/USE DATA

Resource Type:	Building		Sta	atus Currer	nt: Extant	
Desig. Status:	Historic		Qu	ality:		
Purpose:	Rowhouse		Co	ndition:	Good	
Function/Use		Start	Source	Stop	Source	Explain
Residential (Sin	ngle-Family)	1911	Permit			Historic/Current

CONSTRUCTION DATA

Construction Event	Start	Source	Stop	Source	Cost Source
Orig Construction	1911	Permit			1250 Permit
Construction Event	Asso	ciation		Associated	Name
Orig Construction	Archi	itect		Turner, Sar	nuel R.
Orig Construction	Build	ler		Burn, James D.	
Orig Construction	Owne	er		Burn, James D.	
Construction Notes:					
One of four rowhouses co	onstructed from	n the same per	rmit (#3422)		

PEOPLE/EVENTS DATA

Racial Segregation Status:

SETTING/SHAPE/SIZE DATA

Surroundings: Urban	Cross Reference No	ites:
Streetscape: Intact		
Relate to Othr Bldgs: Row (1 of 4)		
Relate to Street: Face on Setback Line		
Massing: Row Building/Flat Front		
Footprint: L-Shaped		
Number Stories: 2		
Bays Wide: 2		
Height:	Outbuilding Type	Contributing Status
Width: 12		
Depth/Length: 32		
SqFt:		
Volume:		
Lot Width		
Lot Depth/Length:	Outbuilding Notes:	
Lot SqFt:		
Acreage:		
Has Driveway:		

STYLE/EXTERIOR DATA

Architectural Style(s)

Classical Revival

Exterior & Architectural Notes:

October 2010: This two-story, two-bay rowhouse was constructed in 1911 by owner/builder James D. Burn. Designed by Samuel R. Turner, the building reflects a restrained interpretation of the Classical Revival style and is one of four similar rowhouses constructed from the same permit (#3422). The building consists of a rectangular main block with a two-story, one-bay ell on the rear (west) elevation. It sits on a solid concrete foundation and is constructed of five-course, American-bond brick. The sloping roof is ornamented with a molded metal cornice and brick corbeling Fenestration consists of a single-leaf entry with a one-light transom, 1/1, double-hung, vinyl-sash windows, and paired one-light vinyl sliders. All window openings have concrete lug sills and all openings on the main block and ell have segmental brick arches. A single-leaf entry is located on the rear elevation of the ell.

Site Notes:

October 2010: This rowhouse sits on the west side of the street and is set back approximately three feet from the public brick sidewalk on a sloping yard edged by a low brick retaining wall. The back yard is enclosed with a wood privacy fence.

NOTABLE FEATURES DATA

Component	Feature
-----------	---------

EXTERIOR MATERIALS DATA

Roof Component	Material	Color	Treatment	Source		
Wall Component	Material	Color	Treatment	Source		
Structure Component	Material	Feature		Source		
Materials Notes:						
WINDOW/DOOR/IN						
Window Location	Aperture Shape	Туре	Lig	phts	Material	
Door Location	Aperture Shape	Туре	Pa	mels	Material	
Notable Interior Plan(s)		Notable Interior Fe	eature(s)		
Interior Notes:						
PLAN/SURVEY/DE	SIGNATION DATA					
	pitol Hill		Historic District(s)			
Subdivision:						
Ward/ANC:						
Zoning:			Designation Even	t(s)		
Contributing:						
Survey(s)			Level(s) of Investi	gation		

Permit Research

Capitol Hill - Phase 1D

PHOTOS - DIGITIZED

Caption:

Undisplayable Image Format

Path:	C:\Users\CHF Databases\Ca St\Database\I	apitol Hill	Phase 1	ID - 11						
File:	606_14th_Pla	ce_NE_fa	cade_lo	ooking	_SW.	IPG				
Date::	F	Photog:								
Code::			R:		Fr:					
Caption	:									
							Undispla	yable Image	e Format	
Path:	C:\Users\CHF Databases\Ca St\Database\I	apitol Hill	Phase 1	ID - 11						
File:	606_14th_Pla	ce_NE_fa	cade_lo	oking	_W.jp	9				
Date::	F	Photog:								
Code::			R:		Fr:					
Caption	:						Undispla	ayable Image	e Format	
Path:	C:\Users\CHF Databases\Ca St\Database\I	apitol Hill	Phase 1	ID - 11						
File:	606_14th_Pla	ce_NE_re	ear_look	ing_S	E.jpg					
Date::	F	Photog:	_		_					
Code::			R:		Fr:					
РНОТС	DS - B/W OR	NON-DIG	SITIZED)						
Photo C	ode	Roll	Fram	e(s)		Date	Photographer	Caption		
MISCE		NOTES D	ΑΤΑ							
Notes:										
PERMI	T DATA									
Permit I	ssue Date	١	Number	Туре			Remarks			
02/04/1	911		3422	Build						-
Permit I	Notes:]

BIBLIOGRAPHIC DATA

Short Citati	on	Туре	Date	Remarks	 -
Bibliograph	ic Notes:				
SIGNIFIC	ANCE DATA				
Study Unit					
Code	Criteria				

Date	Individual	Action
11/9/2010	Litowitz (DDL), Dana	Record Updated
11/9/2010	Litowitz (DDL), Dana	Record Created

ID Number: 1051-0073

BASICS DATA

ID Number:	1051-0073	Year Built:	1910 Da	ta Source:	Permit
Number Exten	ded Street		Qua	d Type of A	ddress
614	14th Place		NE	Current	
Name(s)			Type of Name	e	
Single Dwelling	I, 614 14th Place, N	l.E.	Common		
TaxCode1 Tax	Code2 TaxCode3	Туре	Explain		
1051/0073		Square/Lot	Current		
STATUS/PUR	POSE/USE DATA	۱.			
Resource Type:	Building		Status Cu	rrent: Extar	nt
Desig. Status:	Historic		Quality:		
Purpose:	Residential		Condition:	Good	I

— () ())	0 / /	•	0.	0	-
Function/Use	Start	Source	Stop	Source	Explain
Residential (Single-Family)	1910	Permit			Historic/Current

CONSTRUCTION DATA

Construction Event	Start	Source	Stop	Source	Cost Source	
Orig Construction	1910	Permit			1400 Permit	
Construction Event	Asso	ciation		Associated	Name	
Orig Construction	Archi	itect		Wood, A.F.		
Orig Construction	Build	ler		Wood, A.F.		
Orig Construction	ig Construction Owner			Stockett, Martha E.		
Construction Notes:						
One of two dwellings con	structed from t	he same perm	nit (#1597).			

PEOPLE/EVENTS DATA

Racial Segregation Status:

SETTING/SHAPE/SIZE DATA

Surroundings: Streetscape: Relate to Othr Bldg: Relate to Street: Massing: Footprint:	Urban Intact ^{S:} Attached Face on Setback Line Row Building/Flat Front L-Shaped	Cross Reference No	tes:
Number Stories:	2		
Bays Wide:	3		
Height:		Outbuilding Type	Contributing Status
Width:	15		
Depth/Length: SqFt:	28		
Volume:			
Lot Width			
Lot Depth/Length:		Outbuilding Notes:	
Lot SqFt:			
Acreage:			
Has Driveway: [

Architectural Style(s)

Classical Revival

Exterior & Architectural Notes:

October 2010: This two-story, three-bay single dwelling was constructed in 1910 by architect/builder A.F. Wood for owner Martha E. Stockett. The building is two similar Classical Revival-style dwellings constructed from the same permit (#1597). The building is composed of a rectangular main block with a two-story ell on the rear (west) elevation. Set on a solid concrete foundation, the building is constructed of five-course, American-bond brick and is capped by a sloping roof ornamented with a molded metal cornice and brick corbeling. An interior brick chimney with a plain cap pierces the roof. The dwelling is fenestrated with 1/1, double-hung, vinyl-sash windows with concrete lug sills. Two-course brick stringcourses are located at the water table and the sill level. The single-leaf entry is capped by a narrow one-light transom. All openings on the building have two-course rowlock brick segmental arches with drip molding. Window openings on the rear elevation of the main block and the ell have brick rowlock sills. A single-leaf entry with a narrow one-light transom is located on the rear of the ell. The sloping roof is pierced by an interior-side brick chimney with a plain cap.

Site Notes:

October 2010: This rowhouse sits on the west side of the street and is set back approximately three feet from the public brick sidewalk on a sloping yard edged by a low brick retaining wall. The back yard is enclosed with a wood privacy fence.

NOTABLE FEATURES DATA

Component

Feature

EXTERIOR MATERIALS DATA

Roof Component	Material	Color	Treatment	Source	
Wall Component	Material	Color	Treatment	Source	
Structure Component	Material	Feature		Source	

Materials Notes:

WINDOW/DOOR/INTERIOR DATA

Window Location	Aperture Shape	Туре	Lights	Material	
Door Location	Aperture Shape	Туре	Pamels	Material	

Notable Interior Plan(s)

Notable Interior Feature(s)

Interior Notes:

PLAN/SURVEY/DESIGNATION DATA

Neighborhood: Subdivision:	Capitol Hill	Historic District(s)
Ward/ANC:		
Zoning:		Designation Event(s)
Contributing:		

Survey(s	5)				Level(s) of Investigation Permit Research Reconnaissance Survey			
Capitol	Hill - Phase 1D)						
<u>РНОТС</u>	S - DIGITIZE	D						
Caption:								
Path:	C:\Users\CHR	S\Docum	ents\CHRS		Undispla	ayable Image Format		
File:	Databases\Ca St\Database\F 614_14th_Pla	Pictures\Se	quare 1051 - F	Re-Sized\				
Date:: Code::		Photog:	R:	Fr:				
Caption:								
					Undispla	ayable Image Format		
Path:	C:\Users\CHR Databases\Ca St\Database\F	pitol Hill F	Phase 1D - 11					
File:	614_14th_Pla							
Date::		Photog:	-					
Code::		5	R:	Fr:				
Caption:								
					Undispla	ayable Image Format		
Path:	C:\Users\CHR Databases\Ca St\Database\F	pitol Hill F Pictures\Se	Phase 1D - 11 quare 1051 - F	Re-Sized				
File:	614_14th_Pla		ar_looking_E.	JPG				
Date:: Code::	F	Photog:	R:	Fr:				
	os - B/W or I							
Photo C	ode	Roll	Frame(s)	Date	Photographer	Caption		
MISCE			ATA					
Notes:								
DEBWI	T DATA							
	ssue Date	N	umber Type		Remarks			
09/29/19	910		1597 Build					
Permit N	lotes:							

BIBLIOGRAPHIC DATA

Short Citation	Туре	Date	Remarks	
Bibliographic Notes:				
SIGNIFICANCE DATA				
SIGNIFICANCE DATA Study Unit				

Date	Individual	Action
11/9/2010	Litowitz (DDL), Dana	Record Updated
11/9/2010	Litowitz (DDL), Dana	Record Created

ID Number: 1051-0072

BASICS DATA

ID Numbe	er: 105	1-0072	Year Built:	1910	Dat	a Source:	Permit
Number	Extended	Street			Quad	Type of Ade	dress
616		14th Place			NE	Current	
Name(s)				Type of N	lame		
Single Dv	velling, 61	6 14th Place, N	I.E.	Commor	۱		
TaxCode1	TaxCod	e2 TaxCode3	Туре	Explain			
1051/0072	2		Square/Lot	Current			
STATUS	/PURPOS	E/USE DATA	L .				
Resource	Туре: Ви	ilding		Status	s Curr	rent: Extant	
Desig. Sta	atus: His	storic		Qualit	y:		
Purpose:	Re	sidential		Condi	tion:	Good	

Function/Use	Start	Source	Stop	Source	Explain
Residential (Single-Family)	1910	Permit			Historic/Current

CONSTRUCTION DATA

Construction Event	Start	Source	Stop	Source	Cost Source	
Orig Construction	1910	Permit			1400 Permit	
Construction Event	Asso	ciation		Associated	Name	
Orig Construction	Archi	tect		Wood, A.F.		
Orig Construction	Build	er		Wood, A.F.		
Orig Construction	Owne	er		Stockett, M	artha E.	
construction Notes:						
One of two dwellings cons	structed from t	he same perm	it (#1597).			

PEOPLE/EVENTS DATA

Racial Segregation Status:

SETTING/SHAPE/SIZE DATA

Relate to Othr Bldgs: Attached Relate to Street: Face on Setback Line Massing: Row Building/Flat Front Footprint: L-Shaped Number Stories: 2 Bays Wide: 3 Height: Outbuilding Type Nidth: 15 Depth/Length: 28 SqFt: Volume: Lot Depth/Length: Outbuilding Notes: Lot SqFt: Outbuilding Notes:	Surroundings: Streetscape:	Urban Intact	Cross Re	eference Notes:	
Massing: Row Building/Flat Front Footprint: L-Shaped Number Stories: 2 Bays Wide: 3 Height: Outbuilding Type Contributing Status Width: 15 Depth/Length: 28 SqFt: /olume: Lot Width Lot Depth/Length: Outbuilding Notes: Lot SqFt: Acreage:					
Footprint: L-Shaped Number Stories: 2 Bays Wide: 3 Height: Outbuilding Type Contributing Status Width: 15 Depth/Length: 28 SqFt: Volume: Lot Width Lot Depth/Length: Outbuilding Notes: Lot SqFt: Acreage:	Relate to Street:	Face on Setback Line			
Number Stories: 2 Bays Wide: 3 Height: Outbuilding Type Contributing Status Width: 15 Depth/Length: 28 SqFt: Volume: Lot Width Lot Depth/Length: Outbuilding Notes: Lot SqFt: Acreage:	Massing:	Row Building/Flat Front			
Bays Wide: 3 Height: Outbuilding Type Contributing Status Width: 15 Depth/Length: 28 SqFt: Volume: Lot Width Lot Depth/Length: Outbuilding Notes: Lot SqFt: Acreage:	Footprint:	L-Shaped			
Height: Outbuilding Type Contributing Status Width: 15 Depth/Length: 28 SqFt: /olume: Lot Width	Number Stories:	2			
Width: 15 Depth/Length: 28 SqFt: /olume: Lot Width	Bays Wide:	3	<u> </u>		
Depth/Length: 28 SqFt: /olume: _ot Width _ot Depth/Length: Outbuilding Notes: _ot SqFt: Acreage:	Height:		Outbuilding Type	e Contributing Status	
SqFt: /olume: _ot Width _ot Depth/Length: Outbuilding Notes: _ot SqFt: Acreage:	Width:	15			
Volume: _ot Width _ot Depth/Length: Outbuilding Notes: _ot SqFt: Acreage:	Depth/Length:	28			
Lot Width Lot Depth/Length: Outbuilding Notes: Lot SqFt: Acreage:	SqFt:				
Lot Depth/Length: Outbuilding Notes: Lot SqFt: Acreage:	Volume:				
Lot SqFt: Acreage:	Lot Width				
Acreage:	Lot Depth/Length:		Outbuilding Notes	s:	
	Lot SqFt:				
Has Driveway:	Acreage:				
	Has Driveway:				

Architectural Style(s)

Classical Revival

Exterior & Architectural Notes:

October 2010: This two-story, three-bay single dwelling was constructed in 1910 by architect/builder A.F. Wood for owner Martha E. Stockett. The building is two similar Classical Revival-style dwellings constructed from the same permit (#1597). The building is composed of a rectangular main block with a two-story ell on the rear (west) elevation. Set on a solid concrete foundation, the building is constructed of five-course, American-bond brick and is capped by a sloping roof ornamented with a molded metal cornice and brick corbeling. An interior brick chimney with a plain cap pierces the roof. The dwelling is fenestrated with 1/1, double-hung, vinyl-sash windows with concrete lug sills. Two-course brick stringcourses are located at the water table and the sill level. The single-leaf entry is capped by a one-light transom. All openings on the building have two-course rowlock brick segmental arches with drip molding. Window openings on the rear elevation of the main block and the ell hold double-hung windows that include 1/1 vinyl sash and 2/2 wood sash. All window openings on the rear of the main block and on the ell have brick rowlock sills. A single-leaf entry with a one-light transom is located on the rear of the ell. The sloping roof is pierced by an interior-side brick chimney with a plain cap.

Site Notes:

October 2010: This rowhouse sits on the west side of the street and is set back approximately three feet from the public brick sidewalk on a sloping yard edged by a low brick retaining wall. The back yard is enclosed with a wood privacy fence.

NOTABLE FEATURES DATA

Feature

EXTERIOR MATERIALS DATA

Roof Component	Material	Color	Treatment	Source	
Wall Component	Material	Color	Treatment	Source	
Structure Component	Material	Feature		Source	

Materials Notes:

WINDOW/DOOR/INTERIOR DATA

Door Location Aperture Shape Type Pamels Material	

Notable Interior Plan(s)

Notable Interior Feature(s)

Interior Notes:

PLAN/SURVEY/DESIGNATION DATA

Neighborhood: Subdivision:	Capitol Hill	Historic District(s)
Ward/ANC:		
Zoning:		Designation Event(s)
Contributing:		

Survey	(s)				Level(s) of Investiga	ation			
Capito	l Hill - Phase 1D				Permit Research Reconnaissance Survey				
РНОТ	OS - DIGITIZED								
Captior	n:								
Path:	C:\Users\CHRS Databases\Cap			1 to 15th	Undispla	ayable Image Format			
	St\Database\Pic	tures\Sq	uare 1051 -	Re-Sized\					
File:	616_14th_Place	_NE_faca	ade_looking	g_SE.JPG					
Date:: Code::	Ph	otog:	R:	Fr:					
Captior	n:								
					Undispla	ayable Image Format			
Path:	C:\Users\CHRS Databases\Cap St\Database\Pic	itol Hill P	hase 1D - 1						
File:	616_14th_Place								
Date::		otog:	_	_					
Code::			R:	Fr:					
Captior	1:								
					Undispla	ayable Image Format			
Path:	C:\Users\CHRS Databases\Cap St\Database\Pic	itol Hill P ctures\Sq	hase 1D - 1 uare 1051 -	Re-Sized\	-				
File:	616_14th_Place		r_looking_l	NE.JPG					
Date:: Code::	Ph	otog:	R:	Fr:					
РНОТ	OS - B/W OR NO	ON-DIGI	FIZED						
Photo (Code Ro	oll	Frame(s)	Date	Photographer	Caption			
MISCE	ELLANEOUS NO	DTES DA	ТА						
Notes:									
PERM	IIT DATA								
Permit	Issue Date	Nu	mber Type		Remarks				
09/29/1	1910		1597 Build	1					
Permit	Notes:								

BIBLIOGRAPHIC DATA

Short Citation	Туре	Date	Remarks	
Bibliographic Notes:				
SIGNIFICANCE DATA				
Study Unit				
Code Criteria				

Date	Individual	Action
11/9/2010	Litowitz (DDL), Dana	Record Updated
11/9/2010	Litowitz (DDL), Dana	Record Created

ID Number: 1051-0071

BASICS DATA

ID Numbe	r: 1051-	0071	Year Built:	1910	Dat	ta Source:	Permit	
Number	Extended	Street			Quad	d Type of Add	dress	
618		14th Place			NE	Current		
Name(s)				Type of	Name	1		
Rowhous	e, 618 14th	Place, N.E.		Commo	on			
TaxCode1	TaxCode2	TaxCode3	Туре	Explair	ו			
1051/0071			Square/Lot	Currer	nt			

STATUS/PURPOSE/USE DATA

Resource Type:	Building		Sta	atus Currer	nt: Extant	
Desig. Status:	Historic		Qu	ality:		
Purpose:	Rowhouse		Co	ndition:	Good	
Function/Use		Start	Source	Stop	Source	Explain
Residential (Sin	gle-Family)	1910	Permit			Historic/Current

CONSTRUCTION DATA

Construction Event	Start	Source	Stop	Source	Cost Source
Orig Construction	1910	Permit			1500 Permit
Construction Event	Asso	ciation		Associated	Name
Orig Construction	Archi	itect		Wood, A.F.	
Orig Construction	Build	ler		Wood, A.F.	
Orig Construction	Owne	er		Stockett, C	harles A.
Construction Notes:					
One of five rowhouses co	onstructed from	the same per	mit (#2561).		

PEOPLE/EVENTS DATA

Racial Segregation Status:

SETTING/SHAPE/SIZE DATA

Relate to Othr Bldgs: Row (1 of 5) Relate to Street: Face on Setback Line Massing: Row Building/Flat Front Footprint: L-Shaped Number Stories: 2 Bays Wide: 3 Height: Outbuilding Type Width: 15 Depth/Length: 25 SqFt: Volume: Lot Depth/Length: Outbuilding Notes: Lot SqFt: Outbuilding Notes:	Surroundings: Streetscape:	Urban Intact	Cross Reference	Notes:
Relate to Street: Face on Setback Line Massing: Row Building/Flat Front Footprint: L-Shaped Number Stories: 2 Bays Wide: 3 Height: Outbuilding Type Width: 15 Depth/Length: 25 SqFt: Volume: Lot Width Outbuilding Notes: Lot SqFt: Outbuilding Notes:	•			
Massing: Row Building/Flat Front Footprint: L-Shaped Number Stories: 2 Bays Wide: 3 Height: Outbuilding Type Contributing Status Width: 15 Depth/Length: 25 SqFt: Volume: Lot Width Lot Depth/Length: Outbuilding Notes: Lot SqFt: Acreage:	0			
Footprint: L-Shaped Number Stories: 2 Bays Wide: 3 Height: Outbuilding Type Width: 15 Depth/Length: 25 SqFt: Volume: Lot Width Outbuilding Notes: Lot SqFt: Outbuilding Notes:				
Bays Wide: 3 Height: Outbuilding Type Contributing Status Width: 15 Depth/Length: 25 SqFt: Volume: Lot Width Lot Depth/Length: Lot SqFt: Outbuilding Notes:	Footprint:	-		
Height: Outbuilding Type Contributing Status Width: 15 Depth/Length: 25 SqFt: Volume: Lot Width Lot Depth/Length: Outbuilding Notes: Lot SqFt: Acreage:	Number Stories:	2		
Width: 15 Depth/Length: 25 SqFt: Volume: Lot Width Lot Depth/Length: Outbuilding Notes: Lot SqFt: Acreage:	Bays Wide:	3		
Depth/Length: 25 SqFt: Volume: Lot Width Lot Depth/Length: Outbuilding Notes: Lot SqFt: Acreage:	Height:		Outbuilding Type	Contributing Status
SqFt: Volume: Lot Width Lot Depth/Length: Outbuilding Notes: Lot SqFt: Acreage:	Width:	15		
Volume: Lot Width Lot Depth/Length: Outbuilding Notes: Lot SqFt: Acreage:	Depth/Length:	25		
Lot Width Lot Depth/Length: Outbuilding Notes: Lot SqFt: Acreage:	SqFt:			
Lot Depth/Length: Outbuilding Notes: Lot SqFt: Acreage:	Volume:			
Lot SqFt: Acreage:	Lot Width			
Acreage:	Lot Depth/Length:		Outbuilding Notes:	
	Lot SqFt:			
	Acreage:			
	Has Driveway:]		

Architectural Style(s)

Classical Revival

Exterior & Architectural Notes:

October 2010: This two-story, three-bay rowhouse was constructed in 1910 by architect/builder A.F. Wood for owner Charles A. Stockett. The building is five similar Classical Revival-style rowhouses constructed from the same permit (#2561). The building is composed of a rectangular main block with a two-story ell on the rear (west) elevation. Set on a solid concrete foundation, the building is constructed of five-course, American-bond brick and is capped by a sloping roof ornamented with a molded metal cornice and brick corbeling. An interior brick chimney with a plain cap pierces the roof. The dwelling is fenestrated with one-light vinyl casements with concrete lug sills. Two-course brick stringcourses are located at the water table and the sill level. The single-leaf entry is capped by a one-light transom. All openings on the building have two-course rowlock brick segmental arches with drip molding. In addition to casement windows, openings on the rear elevation of the main block and the ell contain 1/1 double-hung vinyl sash. All window openings on the rear of the main block and on the ell have brick rowlock sills. A single-leaf entry with a blind transom is located on the rear of the ell.

Site Notes:

October 2010: This rowhouse sits on the west side of the street and is set back approximately three feet from the public brick sidewalk on a sloping yard edged by a low brick retaining wall. The back yard is paved with bricks.

NOTABLE FEATURES DATA

Compon	ent
--------	-----

Feature

EXTERIOR MATERIALS DATA

Roof Component Material Color Treatment Source	
Wall Component Material Color Treatment Source	
Structure Component Material Feature Source	

Materials Notes:

WINDOW/DOOR/INTERIOR DATA

Window Location	Aperture Shape	Туре	Lights	Material	
Door Location	Aperture Shape	Туре	Pamels	Material	

Notable Interior Plan(s)

Notable Interior Feature(s)

Interior Notes:

PLAN/SURVEY/DESIGNATION DATA

Neighborhood: Subdivision: Ward/ANC:	Capitol Hill	Historic District(s)
Zoning: Contributing:		Designation Event(s)
Survey(s)		Level(s) of Investigation

PHOTOS - DIGITIZED

Caption:

Undisplayable Image Format

Path:	Databases	CHRS\Docur s\Capitol Hil se\Pictures\	l Phase 11	D - 11 to	o 15th -Sized\			
File:	618_14th_	Place_NE_f	acade_loo	oking_N	IW.jpg			
Date::		Photog:						
Code::			R:	F	Fr:			
Caption:	:							
Path:	C:\Users\(CHRS\Docur	nents\CH	RS		Undispla	ayable Image F	ormat
		Capitol Hilse\Pictures						
File:	618_14th_	Place_NE_f	acade_loo	oking_S	SW.JPG			
Date::		Photog:						
Code::			R:	F	Fr:			
Path: File: Date:: Code::	Databases St\Databas	CHRS\Docur s\Capitol Hil se\Pictures\ Place_NE_r Photog:	l Phase 11 Square 10	D - 11 to)51 - Re ng_E.jp	-Sized\	Undispla	ayable Image F	ormat
рнотс	DS - B/W C	R NON-DI	GITIZED					
Photo C	ode	Roll	Frame	(s)	Date	Photographer	Caption	
MISCE Notes:	LLANEOU	S NOTES I	DATA					
PERMI	T DATA							
Permit Is	ssue Date		Number 1	Гуре		Remarks		
11/22/19			2561 E			-		
Permit N	lotes:							

BIBLIOGRAPHIC DATA

Short Citation	Туре	Date	Remarks	
Bibliographic Notes:				
SIGNIFICANCE DATA				
OIOINII IOANOL DATA				
Study Unit				

Date	Individual	Action
11/10/2010	Litowitz (DDL), Dana	Record Updated
11/10/2010	Litowitz (DDL), Dana	Record Created

ID Number: 1051-0070

BASICS DATA

ID Numbe	r: 1051-	0070	Year Built:	1910 D	ata Source:	Permit	
Number Extended Street Quad Type of Address							
620		14th Place		NE	Current		
Name(s)				Type of Nam	e		
Rowhous	e, 620 14th	Place, N.E.		Common			
TaxCode1	TaxCode2	TaxCode3	Туре	Explain			
1051/0070)		Square/Lot	Current			

STATUS/PURPOSE/USE DATA

Resource Type: Building				Status Current: Extant					
Desig. Status:	Historic		Qu	ality:					
Purpose:	Rowhouse		Co	ndition:	Good				
Function/Use		Start	Source	Stop	Source	Explain			
Residential (Sin	gle-Family)	1910	Permit			Historic/Current			

CONSTRUCTION DATA

Construction Event	Start	Source	Stop	Source	Cost Source	
Orig Construction	1910	Permit			1500 Permit	
Construction Event	Asso	ciation		Associated	Name	
Orig Construction	Archi	itect		Wood, A.F.		
Orig Construction	5			Wood, A.F. Stockett, Charles A.		
Orig Construction						
Construction Notes:						
One of five rowhouses co	onstructed from	the same per	mit (#2561).			

PEOPLE/EVENTS DATA

Racial Segregation Status:

SETTING/SHAPE/SIZE DATA

Surroundings: Urban Streetscape: Intact	Cross Reference N	lotes:
Relate to Othr Bldgs: Row (1 of 5)		
Relate to Street: Face on Setback Line	•	
Massing: Row Building/Flat Fro	ont	
Footprint: L-Shaped		
Number Stories: 2		
Bays Wide: 3	L	
Height:	Outbuilding Type	Contributing Status
Width: 15		
Depth/Length: 25		
SqFt:		
Volume:		
Lot Width		
Lot Depth/Length:	Outbuilding Notes:	
Lot SqFt:		
Acreage:		
Has Driveway:		

Architectural Style(s)

Classical Revival

Exterior & Architectural Notes:

October 2010: This two-story, three-bay rowhouse was constructed in 1910 by architect/builder A.F. Wood for owner Charles A. Stockett. The building is five similar Classical Revival-style rowhouses constructed from the same permit (#2561). The building is composed of a rectangular main block with a two-story ell on the rear (west) elevation. Set on a solid concrete foundation, the building is constructed of five-course, American-bond brick and is faced with permastone. The building is capped by a sloping roof ornamented with a molded metal cornice. An interior brick chimney with a plain cap pierces the roof. The dwelling is fenestrated with 1/1, double-hung, vinyl-sash windows with permastone sills. The single-leaf entry is capped by a one-light transom. All openings on the façade (east elevation) have flat permastone arches with keystones. The window opening on the second story of the rear elevation has a concrete lug sill and two-course segmental brick arch. The rear elevation of the ell is parged and is fenestrated with 1/1, double-hung, vinyl-sash windows and a single-leaf entry.

Site Notes:

October 2010: This rowhouse sits on the west side of the street and is set back approximately three feet from the public brick sidewalk on a sloping yard edged by a low brick retaining wall. The back yard is paved with concrete and is edged with a wood privacy fence.

NOTABLE FEATURES DATA

Component

Feature

EXTERIOR MATERIALS DATA

Roof Component	Material	Color	Treatment	Source	
Wall Component	Material	Color	Treatment	Source	
Structure Component	Material	Feature		Source	

Materials Notes:

WINDOW/DOOR/INTERIOR DATA

Window Location A	perture Shape	Туре	Lights	Material
Door Location A	perture Shape	Туре	Pamels	Material

Notable Interior Plan(s)

Notable Interior Feature(s)

Interior Notes:

PLAN/SURVEY/DESIGNATION DATA

Neighborhood: Subdivision: Ward/ANC:	Capitol Hill	Historic District(s)
Zoning:		Designation Event(s)
Contributing:		
Survey(s)		Level(s) of Investigation

PHOTOS - DIGITIZED

Caption:

Undisplayable Image Format

Path:	C:\Users\CHRS\Documents\CHRS Databases\Capitol Hill Phase 1D - 11 to 15th St\Database\Pictures\Square 1051 - Re-Sized\								
File:		Place_NE_							
Date:: Code::		Photog:	F	R:	Fr:				
Caption	:								
Path:		:HRS\Docu	(monte)	CUDE			Undispla	ayable Image I	Format
r aui.	Databases	Capitol Hise	ill Phase	e 1D - 1					
File:	620_14th_	Place_NE_	facade_	looking	g_SW.	JPG			
Date::		Photog:							
Code::			F	R:	Fr:				
Path: File: Date:: Code::	Databases St\Databas	CHRS\Docu \Capitol Hi se\Pictures Place_NE_ Photog:	ill Phase SSquare rear_loo	e 1D - 1 e 1051 -	Re-Siz		Undispla	ayable Image I	Format
РНОТ	OS - B/W O	R NON-D	IGITIZE	D					
Photo C	Code	Roll	Fra	me(s)		Date	Photographer	Caption	
	LLANEOU	S NOTES	DATA						
Notes:									1
PERM	IT DATA								
Permit I	ssue Date		Numbe	er Type			Remarks		
11/22/1	910			1 Build					
Permit I	Notes:								

BIBLIOGRAPHIC DATA

Short Citation	Туре	Date	Remarks	
Bibliographic Notes:				
SIGNIFICANCE DATA				
OIOINII IOANOL DATA				
Study Unit				

Date	Individual	Action
11/10/2010	Litowitz (DDL), Dana	Record Updated
11/10/2010	Litowitz (DDL), Dana	Record Created

ID Number: 1051-0069

BASICS DATA

ID Numbe	r: 1051-	0069	Year Built:	1910 Da	ta Source:	Permit	
Number	Extended	Street		Qua	d Type of Add	Iress	
622		14th Place		NE	Current		
Name(s)				Type of Name)		
Rowhous	e, 622 14th	Place, N.E.		Common			
TaxCode1	TaxCode2	2 TaxCode3	Туре	Explain			
1051/0069)		Square/Lot	Current			

STATUS/PURPOSE/USE DATA

Resource Type:	Building		Sta	atus Currer	nt: Extant	
Desig. Status:	Historic		Qu	ality:		
Purpose:	Rowhouse		Co	ndition:	Good	
Function/Use		Start	Source	Stop	Source	Explain
Residential (Sin	gle-Family)	1910	Permit			Historic/Current

CONSTRUCTION DATA

Construction Event	Start	Source	Stop	Source	Cost Source	
Orig Construction	1910	Permit			1500 Permit	
Construction Event	Asso	Association		Associated	Name	
Orig Construction	Architect			Wood, A.F.		
Orig Construction	Builder			Wood, A.F.		
Orig Construction	Owner			Stockett, C	harles A.	
Construction Notes:						
One of five rowhouses co	onstructed from	the same per	mit (#2561).			

PEOPLE/EVENTS DATA

Racial Segregation Status:

SETTING/SHAPE/SIZE DATA

Surroundings:	Urban	Cross Reference N	otes:
Streetscape:			
Relate to Othr Bldgs:			
Relate to Street:	Face on Setback Line		
Massing:	Row Building/Flat Front		
Footprint:	L-Shaped		
Number Stories:	2		
Bays Wide:	3	L	
Height:		Outbuilding Type	Contributing Status
Width:	15		
Depth/Length:	25		
SqFt:			
Volume:			
Lot Width			
Lot Depth/Length:		Outbuilding Notes:	
Lot SqFt:			
Acreage:			
Has Driveway:			
-)	,		

Architectural Style(s)

Classical Revival

Exterior & Architectural Notes:

October 2010: This two-story, three-bay rowhouse was constructed in 1910 by architect/builder A.F. Wood for owner Charles A. Stockett. The building is five similar Classical Revival-style rowhouses constructed from the same permit (#2561). The building is composed of a rectangular main block with a two-story ell on the rear (west) elevation. Set on a solid concrete foundation, the building is constructed of five-course, American-bond brick and is capped by a sloping roof ornamented with a molded metal cornice and brick corbeling. An interior brick chimney with a plain cap pierces the roof. The dwelling is fenestrated with 1/1, double-hung, vinyl-sash windows with concrete lug sills. Two-course brick stringcourses are located at the water table and the sill level. The single-leaf entry is capped by a one-light transom. All openings on the façade (east elevation) have two-course rowlock brick segmental arches with drip molding. The rear of the main block and the ell have been parged and all window openings have brick rowlock sills. The second-story opening on the rear of the main block has been infilled with bricks. A single-leaf entry with a one-light transom and segmental arch is located on the rear of the ell.

Site Notes:

October 2010: This rowhouse sits on the west side of the street and is set back approximately five feet from the public brick sidewalk on a sloping yard edged by a brick retaining wall with a metal fence. A stone patio is located to the rear of the dwelling and is partially enclosed with a wood privacy fence. The remainder of the back yard is covered with concrete pavers.

NOTABLE FEATURES DATA

Component

Feature

EXTERIOR MATERIALS DATA

Roof Component	Material	Color	Treatment	Source	
Wall Component	Material	Color	Treatment	Source	
Structure Component	Material	Feature		Source	
Materials Notes:					

WINDOW/DOOR/INTERIOR DATA

Window Location	Aperture Shape	Туре	Lights	Material	
Door Location	Aperture Shape	Туре	Pamels	Material	
Notable Interior Pl	an(s)		Notable Interior Feature(s)		
Interior Notes:					
PLAN/SURVEY	DESIGNATION DATA				
Neighborhood:	Capitol Hill		Historic District(s)		
Subdivision:					
Ward/ANC:					
Zoning:			Designation Event(s)		
Contributing:					

Survey	(s)	Level(s) of Investigation			
Capitol	l Hill - Phase 1D	Permit Research Reconnaissance Survey			
PHOT	OS - DIGITIZED				
Caption	1.				
Path:	C:\Users\CHRS\Documents\CHRS	Undisplayable Image Format			
. uni	Databases\Capitol Hill Phase 1D - 11 to 15th St\Database\Pictures\Square 1051 - Re-Sized\				
File:	622_14th_Place_NE_facade_looking_NW.JPG				
Date::	Photog:				
Code::	R: Fr:				
Caption	1:				
Path: File:	C:\Users\CHRS\Documents\CHRS Databases\Capitol Hill Phase 1D - 11 to 15th St\Database\Pictures\Square 1051 - Re-Sized\ 622_14th_Place_NE_facade_looking_SW.JPG	Undisplayable Image Format			
Date::	Photog:				
Code::	R: Fr:				
Caption Path: File:	:: C:\Users\CHRS\Documents\CHRS Databases\Capitol Hill Phase 1D - 11 to 15th St\Database\Pictures\Square 1051 - Re-Sized\ 622_14th_Place_NE_facade_looking_W.JPG	Undisplayable Image Format			
Date::	Photog:				
Code::	R: Fr:				
Caption	r:	Undisplayable Image Format			
Path:	C:\Users\CHRS\Documents\CHRS Databases\Capitol Hill Phase 1D - 11 to 15th St\Database\Pictures\Square 1051 - Re-Sized\	g			
File:	622_14th_Place_NE_rear_looking_E.JPG				
Date:: Code::	Photog: R: Fr:				
PHOT	OS - B/W OR NON-DIGITIZED				
Photo C	Code Roll Frame(s) Date	Photographer Caption			

MISCELLANEOUS NOTES DATA

Notes:						
PERMIT DATA						
Permit Issue Date	Number Type		Remarks			
11/22/1910	2561 Build					-
Permit Notes:]
BIBLIOGRAPHIC DATA						
Short Citation		Туре	Date	Remarks		-
Bibliographic Notes:]
SIGNIFICANCE DATA						
Study Unit						
Code Criteria						

Date	Individual	Action
11/10/2010	Litowitz (DDL), Dana	Record Updated
11/10/2010	Litowitz (DDL), Dana	Record Created

ID Number: 1051-0068

BASICS DATA

ID Numbe	r: 1051-	0068	Year Built:	1910	Da	ta Source:	Permit	
Number	Extended	Street		C	lua	d Type of Add	lress	
624		14th Place		Ν	IE	Current		
Name(s)				Type of Na	ame	1		
Rowhous	e, 624 14th	Place, N.E.		Common				
TaxCode1	TaxCode2	TaxCode3	Туре	Explain				
1051/0068	3		Square/Lot	Current				

STATUS/PURPOSE/USE DATA

Resource Type: Building			Status Current: Extant			
Desig. Status:	Historic		Qu	ality:		
Purpose:	Rowhouse		Co	ndition:	Good	
Function/Use		Start	Source	Stop	Source	Explain
Residential (Sin	gle-Family)	1910	Permit			Historic/Current

CONSTRUCTION DATA

Construction Event	Start	Source	Stop	Source	Cost Source	
Orig Construction	1910	Permit			1500 Permit	
Construction Event	Asso	Association		Associated Name		
Orig Construction	Architect			Wood, A.F.		
Orig Construction	Builder			Wood, A.F.		
Orig Construction	Owner			Stockett, C	harles A.	
Construction Notes:						
One of five rowhouses co	onstructed from	the same per	mit (#2561).			

PEOPLE/EVENTS DATA

Racial Segregation Status:

SETTING/SHAPE/SIZE DATA

Surroundings:	Urban	Cross Reference N	otes:
Streetscape:	Intact		
Relate to Othr Bldgs:	Row (1 of 5)		
Relate to Street:	Face on Setback Line		
Massing:	Row Building/Flat Front		
Footprint:	L-Shaped		
Number Stories:	2		
Bays Wide:	3	L	
Height:		Outbuilding Type	Contributing Status
Width:	15	Shed	Non-Contributing
Depth/Length:	25		
SqFt:			
Volume:			
Lot Width			
Lot Depth/Length:		Outbuilding Notes:	
Lot SqFt: Acreage:		constructed ca. 1995. The	ory, one-bay prefabricated shed was wood-frame structure is clad with T-
Has Driveway:		fenestrated with a single-	halt-shingled shed roof. It is eaf door.

STYLE/EXTERIOR DATA

Architectural Style(s)

Classical Revival

Exterior & Architectural Notes:

October 2010: This two-story, three-bay rowhouse was constructed in 1910 by architect/builder A.F. Wood for owner Charles A. Stockett. The building is five similar Classical Revival-style rowhouses constructed from the same permit (#2561). The building is composed of a rectangular main block with a two-story ell on the rear (west) elevation. Set on a solid concrete foundation, the building is constructed of five-course, American-bond brick and is capped by a sloping roof ornamented with a molded metal cornice and brick corbeling. An interior brick chimney with a plain cap pierces the roof. The dwelling is fenestrated with 1/1, double-hung, vinyl-sash windows with concrete lug sills. Two-course brick stringcourses are located at the water table and the sill level. The single-leaf entry is capped by a one-light transom. All openings on the façade (east elevation) have two-course rowlock brick segmental arches with drip molding. The rear of the main block and the ell have been parged and openings have segmental arches. A single-leaf entry with a one-light transom is located on the rear of the ell. To the south of the entry is a one-light vinyl casement.

Site Notes:

October 2010: This rowhouse sits on the west side of the street and is set back approximately five feet from the public brick sidewalk on a sloping yard paved with concrete. The back yard is lined with a wood privacy fence and contains a prefabricated shed located just west of the dwelling.

NOTABLE FEATURES DATA

Feature

EXTERIOR MATERIALS DATA

Roof Component	Material	Color	Treatment	Source
Wall Component	Material	Color	Treatment	Source
Structure Component	Material	Feature		Source

Materials Notes:

WINDOW/DOOR/INTERIOR DATA

Window Location	Aperture Shape	Туре	Lights	Material	
Door Location	Aperture Shape	Туре	Pamels	Material	

Notable Interior Plan(s)

Notable Interior Feature(s)

Interior Notes:

PLAN/SURVEY/DESIGNATION DATA

Neighborhood:	Capitol Hill	Historic District(s)
Subdivision:		
Ward/ANC:		
Zoning:		Designation Event(s)
Contributing:		

Survey(s)					Level(s) of Investigation		
Capito	l Hill - Phase	1D			Permit Research Reconnaissance Survey		
PHOT	OS - DIGITI	ZED					
Captior	ו:						
Path:			nents\CHRS I Phase 1D - 11 t	o 15th	Undispla	ayable Image Format	
			Square 1051 - R				
File:	624_14th_l	Place_NE_f	acade_looking_	NW.jpg			
Date::		Photog:					
Code::			R:	Fr:			
Captior	n:						
					Undispla	ayable Image Format	
Path:	Databases	Capitol Hill	nents\CHRS I Phase 1D - 11 t Square 1051 - R		Charleph		
File:			acade_looking_				
Date::		Photog:					
Code::		-	R:	Fr:			
Captior	n:						
Path: File:	Databases St\Databas	\Capitol Hill se\Pictures\	nents\CHRS I Phase 1D - 11 t Square 1051 - Ri ear_looking_E.jj	e-Sized\	Undispla	ayable Image Format	
Date::		Photog:	_ 0_ /	0			
Code::		0	R:	Fr:			
РНОТ	OS - B/W O	R NON-DI	GITIZED				
Photo (Code	Roll	Frame(s)	Date	Photographer	Caption	
MISCE	ELLANEOU	S NOTES I	DATA				
Notes:							
PERM	IT DATA						
Permit 11/22/1	Issue Date 910		Number Type 2561 Build		Remarks		
Permit	Notes:						

BIBLIOGRAPHIC DATA

Short Citation	Туре	Date	Remarks	
Bibliographic Notes:				
SIGNIFICANCE DATA				
SIGNIFICANCE DATA Study Unit				

Date	Individual	Action
11/10/2010	Litowitz (DDL), Dana	Record Updated
11/10/2010	Litowitz (DDL), Dana	Record Created

ID Number: 1051-0067

BASICS DATA

ID Numbe	r: 1051-	0067	Year Built:	1910	Da	ta Source:	Permit	
Number	Extended	Street		C	Quad	d Type of Add	lress	
626		14th Place		1	١E	Current		
Name(s)				Type of N	ame	•		
Rowhous	e, 626 14th	Place, N.E.		Common				
TaxCode1	TaxCode2	2 TaxCode3	Туре	Explain				
1051/0067	7		Square/Lot	Current				

STATUS/PURPOSE/USE DATA

Resource Type: Building			Sta	Status Current: Extant			
Desig. Status:	Historic		Qu	ality:			
Purpose:	Rowhouse		Co	ndition:	Good		
Function/Use		Start	Source	Stop	Source	Explain	
Residential (Sin	gle-Family)	1910	Permit			Historic/Current	

CONSTRUCTION DATA

Construction Event	Start	Source	Stop	Source	Cost Source	
Orig Construction	1910	Permit			1500 Permit	
Construction Event	Asso	ciation		Associated	Name	
Orig Construction	Archi	tect		Wood, A.F.		
Orig Construction	Build	er		Wood, A.F.		
Orig Construction	Owne	er		Stockett, C	harles A.	
Construction Notes:						
One of five rowhouses co	onstructed from	the same per	mit (#2561).			

PEOPLE/EVENTS DATA

Racial Segregation Status:

SETTING/SHAPE/SIZE DATA

Surroundings:	Urban	Cross Reference N	otes:
Streetscape:	Intact		
Relate to Othr Bldgs:	Row (1 of 5)		
Relate to Street:	Face on Setback Line		
Massing:	Row Building/Flat Front		
Footprint:	L-Shaped		
Number Stories:	2		
Bays Wide:	3	L	
Height:		Outbuilding Type	Contributing Status
Width:	15		
Depth/Length:	25		
SqFt:			
Volume:			
Lot Width			
Lot Depth/Length:		Outbuilding Notes:	
Lot SqFt:			
Acreage:			
Has Driveway:			
		L	

STYL	E/EX	FERIOR	DATA
------	------	---------------	------

Architectural Style(s)

Classical Revival

Exterior & Architectural Notes:

October 2010: This two-story, three-bay rowhouse was constructed in 1910 by architect/builder A.F. Wood for owner Charles A. Stockett. The building is five similar Classical Revival-style rowhouses constructed from the same permit (#2561). The building is composed of a rectangular main block with a two-story, full-width ell on the rear (west) elevation. Set on a solid concrete foundation, the building is constructed of five-course, American-bond brick and is capped by a sloping roof ornamented with a molded metal cornice and brick corbeling. An interior brick chimney with a plain cap pierces the roof. The dwelling is fenestrated with 1/1, double-hung, vinyl-sash windows with concrete lug sills. Twocourse brick stringcourses are located at the water table and the sill level. The single-leaf entry is capped by a one-light transom. All openings on the façade (east elevation) have two-course rowlock brick segmental arches with drip molding. The rear of the dwelling has been parged and is fenestrated with 1/1, double-hung, vinyl-sash windows and a single-leaf entry.

Site Notes:

October 2010: This rowhouse sits on the west side of the street and is set back approximately five feet from the public brick sidewalk on a sloping yard edged by a brick retaining wall with a metal fence. The back yard contains a wood deck adjacent to the house.

NOTABLE FEATURES DATA

Component

Feature

EXTERIOR MATERIALS DATA

Roof Component	Material	Color	Treatment	Source	
Wall Component	Material	Color	Treatment	Source	
Structure Component	Material	Feature		Source	

Materials Notes:

WINDOW/DOOR/INTERIOR DATA

Window Location	Aperture Shape	Туре	Lights	Material	
Door Location	Aperture Shape	Туре	Pamels	Material	

Notable Interior Plan(s)

Notable Interior Feature(s)

Interior Notes:

PLAN/SURVEY/DESIGNATION DATA

Neighborhood: Subdivision: Ward/ANC:	Capitol Hill	Historic District(s)
Zoning:		Designation Event(s)
Contributing:		
Survey(s)		Level(s) of Investigation

PHOTOS - DIGITIZED

Caption:

Undisplayable Image Format

Path:	C:\Users\CHRS\Documents\CHRS Databases\Capitol Hill Phase 1D - 11 to 15th St\Database\Pictures\Square 1051 - Re-Sized\								
File:	626_14th_F								
Date:: Code::		Photog:	I	R:	Fr:				
Caption	:								
Path:	C:\Users\C	HRS\Docu	iments)	CHRS			Undisplayable	Image F	Format
r an.	Databases St\Databas	Capitol Hi	II Phas	e 1D - 1					
File:	626_14th_F	Place_NE_	facade	_looking	g_SW.	JPG			
Date::		Photog:							
Code::				R:	Fr:				
Caption Path: File: Date:: Code::	C:\Users\C Databases\ St\Databas 626_14th_F	Capitol Hi e\Pictures	II Phas \Square rear_lo	e 1D - 1 e 1051 -	Re-Siz		Undisplayable	Image F	Format
РНОТС	DS - B/W O	r Non-Di	IGITIZI	ED					
Photo C	ode	Roll	Fra	ame(s)		Date	Photographer Capt	ion	
MISCE		S NOTES	DATA						_
PERMI	T DATA								1
Permit I	ssue Date		Numbe	er Type			Remarks		
11/22/19	910		256	61 Build	ł				
Permit N	Notes:								

BIBLIOGRAPHIC DATA

Short Citation	Туре	Date	Remarks	
Bibliographic Notes:				
SIGNIFICANCE DATA				
Study Unit				
Code Criteria				

Date	Individual	Action
11/10/2010	Litowitz (DDL), Dana	Record Updated
11/10/2010	Litowitz (DDL), Dana	Record Created

ID Number: 1051-0066

BASICS DATA

ID Number:	1051-0	0066	Year Built:	1904	Data Source:	Permit
Number I	Extended	Street			Quad Type of Add	dress
636		14th Place			NE Current	
Name(s)				Type of	Name	
Duplex, 63	6 14th Plac	e, N.E.		Commo	n	
TaxCode1	TaxCode2	TaxCode3	Туре	Explain		
1051/0066			Square/Lot	Curren	t	

STATUS/PURPOSE/USE DATA

Resource Type:	Building		Sta	atus Currei	nt: Extant	
Desig. Status:	Historic		Qu	ality:		
Purpose:	Residential		Co	ndition:	Good	
Function/Use		Start	Source	Stop	Source	Explain
Residential (Mu	ulti-Family)	1904	Permit			Historic/Current

CONSTRUCTION DATA

Construction Event	Start	Source	Stop	Source	Cost Source
Orig Construction	1904	Permit			3000 Permit
Construction Event	Asso	ciation		Associated	Name
Orig Construction	Archi	tect		Lloyd, G.H.	
Orig Construction	Owne	er		Peale, A. C	
Construction Notes:					

PEOPLE/EVENTS DATA

Racial Segregation Status:

SETTING/SHAPE/SIZE DATA

Surroundings:	Urban	Cross Reference Note	S:
Streetscape:	Intact		
Relate to Othr Bldgs:	Attached (1 side)		
Relate to Street:	Face on Setback Line		
Massing:	Row Building/Flat Front		
Footprint:	Rectangular		
Number Stories:	2		
Bays Wide:	3		
Height:		Outbuilding Type	Contributing Status
Width:	15		
Depth/Length:	58		
SqFt:			
Volume:			
Lot Width			
Lot Depth/Length:		Outbuilding Notes:	
Lot SqFt:			
Acreage:			
Has Driveway:]		

Architectural Style(s)

Exterior & Architectural Notes:

October 2010: This two-story, three-bay duplex was constructed in 1904 by builder G.H. Lloyd for owner Albert C. Peale (permit #1058). The dwelling is a restrained interpretation of the Classical Revival style. Set on a solid concrete foundation, the building is constructed of five-course, American-bond brick and is capped by a sloping roof ornamented with a molded metal cornice and brick corbeling. Two interior brick chimneys with plain caps pierce the roof. The dwelling is fenestrated with 1/1, double-hung, vinyl-sash windows with pressed brick sills and two-course rowlock brick segmental arches. The two single-leaf entries are recessed within a semicircular arch composed of two courses of rowlock brick. The rear of the dwelling has been parged and has single-leaf entries on the first and second stories. The upper story has a blind transom over the entry. A two-story wood deck with a square-post wood balustrade is located on the rear.

Site Notes:

October 2010: This duplex is located on the west side of the street and is set back approximately five feet from the public brick sidewalk. It sits on a sloping yard edged by a parged retaining wall. The back yard is enclosed with a wood privacy fence.

NOTABLE FEATURES DATA

Component	Feature

EXTERIOR MATERIALS DATA

Roof Component	Material	Color	Treatment	Source		
Wall Component	Material	Color	Treatment	Source		
Structure Component	Material	Feature		Source		
Materials Notes:						
WINDOW/DOOR/IN	ITERIOR DATA					
Window Location	Aperture Shape	Туре		Lights	Material	
Door Location	Aperture Shape	Туре		Pamels	Material	
Notable Interior Plan(s)		Notable Interi	or Feature(s)		
Interior Notes:						

PLAN/SURVEY/DESIGNATION DATA

Neighborhood: Capitol Hill Subdivision:		Historic District(s)
Ward/ANC:		
Zoning:		Designation Event(s)
Contributing:		
Survey(s)		Level(s) of Investigation
Capitol Hill - Pha	ase 1D	Permit Research

PHOTOS - DIGITIZED

Caption:

Undisplayable Image Format

Path: File:	Databases St\Databas	CHRS\Docum s\Capitol Hill se\Pictures\S Place_NE_fa	Phase 1D - 1 quare 1051 -	Re-Sized\		
Date:: Code::		Photog:	R:	E <i>r</i> :		
			к.	Fr:		
Caption	:				Undisplay	yable Image Format
Path:	Databases St\Databas	CHRS\Docum S\Capitol Hill se\Pictures\S	Phase 1D - 1 quare 1051 -	Re-Sized\	enalepia;	Jable mager ermat
File:	636_14th_	Place_NE_fa	cade_looking	g_NW.JPG		
Date:: Code::		Photog:	R:	Fr:		
Caption	:				Undisplay	yable Image Format
Path:	Databases	CHRS\Docum s\Capitol Hill se\Pictures\S	Phase 1D - 1			, J
File:	636_14th_	Place_NE_fa	cade_looking	g_SW.JPG		
Date:: Code::		Photog:	R:	Fr:		
Caption	:					
					Undisplay	yable Image Format
Path:	Databases St\Databas	CHRS\Docum S\Capitol Hill Se\Pictures\S	Phase 1D - 1 quare 1051 -	Re-Sized\		
File:	636_14th_	Place_NE_re	ar_looking_E	E.JPG		
Date:: Code::		Photog:	R:	Fr:		
рното	OS - B/W 0	R NON-DIG	ITIZED			
Photo C		Roll	Frame(s)	Date	Photographer	Caption
MISCE	LLANEOU	S NOTES D	ΑΤΑ			

notes.

PERMIT DATA

Permit Issue Date	Number	Type		Remarks		
11/09/1904		Build		Kontaiko		
Permit Notes:						
BIBLIOGRAPHIC DATA						
Short Citation			Туре	Date	Remarks	
Bibliographic Notes:						
SIGNIFICANCE DATA						
Study Unit						
Code Criteria						

Date	Individual	Action
11/10/2010	Litowitz (DDL), Dana	Record Updated
11/10/2010	Litowitz (DDL), Dana	Record Created

ID Number: 1051-0165

BASICS DATA

ID Number	n 1051-	0165	Year Built:	1907	Data Source:	Permit
Number	Extended	Street			Quad Type of Ad	dress
1412		F Street			NE Current	
Name(s)				Type of	Name	
Single Dw	elling, 1412	F Street, N.E		Commo	n	
TaxCode1	TaxCode2	TaxCode3	Туре	Explain		
1051/0165			Square/Lot	Curren	t	

STATUS/PURPOSE/USE DATA

Resource Type:	Building		Sta	atus Currer	nt: Extant	
Desig. Status:	Historic		Qu	ality:		
Purpose:	Residential		Co	ndition:	Good	
Function/Use		Start	Source	Stop	Source	Explain
Residential (Sin	ngle-Family)	1907	Permit			Historic/Current

CONSTRUCTION DATA

Construction Event	Start	Source	Stop	Source	Cost Source
Orig Construction	1907	Permit			2500 Permit
Construction Event	Association		Associated Name		
Orig Construction	Arch	itect		Volland, E	dward
Orig Construction	Build	ler		Haislip, J.	R.
Orig Construction	Owner			Haislip, J. R.	
Construction Notes:					
One of two dwellings con	structed from t	he same perm	nit (#3998).		

PEOPLE/EVENTS DATA

Racial Segregation Status:

SETTING/SHAPE/SIZE DATA

Surroundings:	Urban	Cross Reference N	Notes:
Streetscape:	Intact		
Relate to Othr Bldgs:	Attached (1 side)		
Relate to Street:	Face on Setback Line		
Massing:	Row Building/Canted Bay		
Footprint:	Rectangular		
Number Stories:	2 plus basement		
Bays Wide:	2	L	
Height:		Outbuilding Type	Contributing Status
Width:	16	Garage	Contributing
Depth/Length:	33		
SqFt:			
Volume:			
Lot Width			
Lot Depth/Length:		Outbuilding Notes:	
Lot SqFt:		October 2010: This one-s	tory, one-bay garage was constructed
Acreage:			uilding is parged and has a flat roof
Has Driveway:]	edged with metal coping. roll-up door.	It is fenestrated with a paneled vinyl

STYLE/EXTERIOR DATA

Architectural Style(s)

Queen Anne

Italianate

Exterior & Architectural Notes:

October 2010: This two-story, two-bay single dwelling was constructed in 1907 by owner/builder J.R. Haislip. Designed by E. Volland, the building is one of two similar dwellings constructed from the same permit (#3998). The building reflects the Queen Anne and Italianate styles. The building is composed of a rectangular main block with a two-story, three-sided canted projecting bay on the façade. It sits on a solid raised concrete foundation and is constructed of five-course, American-bond brick faced with stretcher-bond brick on the façade (south elevation). The sloping roof is ornamented with overhanging eaves, a molded metal cornice with modillions, and a frieze with checkerboard brick panels. An interior parged brick chimney pierces the roof. The dwelling is fenestrated with 1/1, double-hung, vinyl-sash windows with concrete lug sills. Two-course brick stringcourses serve as continuous sills on the façade. The single-leaf entry is capped by a one-light transom and all openings on the façade have a rock-faced concrete lintel. The basement level of the façade contains a single-leaf entry and 1/1, double-hung, vinyl-sash windows. Openings on secondary elevations have concrete lug sills and segmental brick arches. The single-leaf entry on the rear elevation has a one-light transom and is sheltered by a one-story, one-bay porch. The shed roof of asphalt is supported by square wood posts.

Site Notes:

October 2010: This single dwelling is located on the north side of the street and is set back approximately ten feet from the public brick sidewalk. It sits on a sloping yard edged by a concrete and brick retaining wall with a metal fence. The back yard is enclosed with a brick wall and wood privacy fence. A garage is located north of the dwelling.

NOTABLE FEATURES DATA

Com	non	ent
COIII	μυπ	CIII

Feature

EXTERIOR MATERIALS DATA

Roof Component	Material	Color	Treatment	Source	
Wall Component	Material	Color	Treatment	Source	
Structure Component	Material	Feature		Source	
Materials Notes:					

WINDOW/DOOR/INTERIOR DATA

Window Location	Aperture Shape	Туре	Lights	Material	
Door Location	Aperture Shape	Туре	Pamels	Material	
Notable Interior Plan(s)			Notable Interior Feature(s)		
Interior Notes:					
PLAN/SURVEY/	DESIGNATION DATA				
Neighborhood: Subdivision: Ward/ANC:	Capitol Hill		Historic District(s)		
Zoning:			Designation Event(s)		

Contributing:

Survey(s)

Capitol Hill - Phase 1D

Level(s) of Investigation

Permit Research Reconnaissance Survey

PHOTOS - DIGITIZED

Caption:

Path:

Undisplayable Image Format

File:	Databases\Capitol Hill P St\Database\Pictures\Sq 1412_F_Street_NE_faca	uare 1051	- Re-Sized\	
Date::	Photog:			
Code::		R:	Fr:	

C:\Users\CHRS\Documents\CHRS

Caption:

Undisplayable Image Format

St	St\Database\Pictures\S		· 11 to 15th 1 - Re-Sized\
File: 14	1412_F_Street_NE_fac	ade_lookin	Ig_NW.JPG
Date::	Photog:		
Code::		R:	Fr:

Undisplayable Image Format

Path: File:	C:\Users\CHRS\Documents\CHRS Databases\Capitol Hill Phase 1D - 11 to 15th St\Database\Pictures\Square 1051 - Re-Sized\ 1412_F_Street_NE_garage_looking_SE.JPG	
Date::	Photog:	
Code::	R: Fr:	
Captior		Undisplayable Image Format
Path:	C:\Users\CHRS\Documents\CHRS Databases\Capitol Hill Phase 1D - 11 to 15th St\Database\Pictures\Square 1051 - Re-Sized\	

File: 1412_	_F_Street_NE_rea	r_looking_SE	JPG			
Date::	Photog:					
Code::		R:	Fr:			
PHOTOS - B	/W OR NON-DIG	ITIZED				
Photo Code	Roll	Frame(s)	Date	Photographer	Caption	

MISCELLANEOUS NOTES DATA

Notes:					
PERMIT DATA					
Permit Issue Date	Number	Туре	Remarks		
06/13/1907	3998	Build			
Permit Notes:					
BIBLIOGRAPHIC DATA					
Short Citation		Туре	Date	Remarks	
Bibliographic Notes:					
SIGNIFICANCE DATA					
Study Unit					
Code Criteria					

Date	Individual	Action
11/10/2010	Litowitz (DDL), Dana	Record Updated
11/10/2010	Litowitz (DDL), Dana	Record Created

ID Number: 1051-0164

BASICS DATA

ID Number	° 1051-	0164	Year Built:	1907	Data Source:	Permit
Number	Extended	Street			Quad Type of Ad	dress
1414		F Street			NE Current	
Name(s)				Type of N	lame	
Single Dw	elling, 1414	F Street, N.E		Commor	۱	
TaxCode1	TaxCode2	TaxCode3	Туре	Explain		
1051/0164			Square/Lot	Current		

STATUS/PURPOSE/USE DATA

Resource Type:	Building		Sta	atus Currer	nt: Extant	
Desig. Status:	Historic		Qu	ality:		
Purpose:	Residential		Co	ndition:	Good	
Function/Use		Start	Source	Stop	Source	Explain
Residential (Sir	ngle-Family)	1907	Permit			Historic/Current

CONSTRUCTION DATA

Construction Event	Start	Source	Stop	Source	Cost Source	
Orig Construction	1907	Permit			2500 Permit	
Construction Event	Asso	ciation		Associated	Name	
Orig Construction	Arch	itect		Volland, Ed	dward	
Orig Construction	Build	ler		Haislip, J.	R.	
Orig Construction	Owne	er		Haislip, J.	R.	
Construction Notes:						
One of two dwellings con	structed from t	he same perm	nit (#3998).			

PEOPLE/EVENTS DATA

Racial Segregation Status:

SETTING/SHAPE/SIZE DATA

Surroundings:	Urban	Cross Reference	Notes:
Streetscape: Relate to Othr Bldgs:	Intact Attached		
Relate to Street:	Face on Setback Line		
Massing:	Row Building/Canted Bay		
Footprint:	L-Shaped		
Number Stories:	2 plus basement		
Bays Wide:	2	L	
Height:		Outbuilding Type	Contributing Status
Width:	16		
Depth/Length:	33		
SqFt:			
Volume:			
Lot Width			
Lot Depth/Length:		Outbuilding Notes:	
Lot SqFt:			
Acreage:			
Has Driveway:]		

STYLE/EXTERIOR DATA

Architectural Style(s)

Queen Anne Italianate

Exterior & Architectural Notes:

October 2010: This two-story, two-bay single dwelling was constructed in 1907 by owner/builder J.R. Haislip. Designed by E. Volland, the building is one of two similar dwellings constructed from the same permit (#3998). The building reflects the Queen Anne and Italianate styles and is composed of a rectangular main block with a two-story, three-sided canted projecting bay on the façade and a two-story ell on the rear (north) elevation. It sits on a solid raised concrete foundation and is constructed of five-course, American-bond brick faced with stretcher-bond brick on the façade (south elevation). The sloping roof is ornamented with overhanging eaves, a molded metal cornice with modillions, and a frieze with checkerboard brick panels. The dwelling is fenestrated with 1/1, double-hung, vinyl-sash windows with concrete lug sills. Two-course brick stringcourses serve as continuous sills on the façade. The single-leaf entry is capped by a one-light transom and all openings on the façade have a rock-faced concrete lintel. Windows on the basement level of the façade were obscured from view. The rear elevation and the ell are parged. A parged brick chimney with a plain cap pierces the roof of the ell. All openings on the rear have concrete lug sills and segmental arches. First-story fenestration was not visible. A one-story wood deck is located on the rear of the ell and has a square-post wood balustrade.

Site Notes:

October 2010: This single dwelling is located on the north side of the street and is set back approximately ten feet from the public brick sidewalk. It sits on a sloping yard edged by a brick retaining wall with a metal fence. The back yard is paved with concrete and is enclosed with a wood privacy fence.

NOTABLE FEATURES DATA

Com	nor	ont
Com	нжя	еп

Feature

EXTERIOR MATERIALS DATA

Roof Component	Material	Color	Treatment	Source
Wall Component	Material	Color	Treatment	Source
Structure Component	Material	Feature		Source
Materials Notes:				

WINDOW/DOOR/INTERIOR DATA

Window Location	Aperture Shape	Туре	Lights	Material	
Door Location	Aperture Shape	Туре	Pamels	Material	
Notable Interior Plan(s)			Notable Interior Feature(s)		
Interior Notes:					
PLAN/SURVEY/	DESIGNATION DATA				
Neighborhood:	Capitol Hill		Historic District(s)		
Subdivision:					
Ward/ANC:					
Zoning:			Designation Event(s)		

Contributing:

Survey(s)

Capitol Hill - Phase 1D

Level(s) of Investigation

Permit Research Reconnaissance Survey

PHOTOS - DIGITIZED

Caption:

Undisplayable Image Format

Path:	C:\Users\CHRS\Documents\CHRS				
	Databases\Capitol Hill Phase 1D - 11 to 15th				
	St\Database\Pictures\Square 1051 - Re-Sized\				
File:	1414_F_Street_NE_facade_looking_NE.jpg				
Date::	Photog:				

Fr:

Code:: R:

Caption:

Undisplayable Image Format

Path:	Databases\Capitol Hill F St\Database\Pictures\S	hase 1D -	11 to 15th	
File:	1414_F_Street_NE_facade_looking_NW.JPG			
Date::	Photog:			
Code::		R:	Fr:	

Caption:

				Undisplayable Image Format				
Databas St\Datab	Databases\Capitol Hill Phase 1D - 11 to 15th St\Database\Pictures\Square 1051 - Re-Sized\							
Date::	Photog:		<u>3.]þ</u> g					
Code::	Fhotog.	R:	Fr:					
PHOTOS - B/W	OR NON-DI	GITIZED						
Photo Code	Roll	Frame(s) Date	Photographer	Caption			
MISCELLANEC	OUS NOTES I	DATA						
Notes:								
PERMIT DATA								
Permit Issue Date		Number Ty	ре	Remarks				
06/13/1907		3998 Bu	ild					

Permit Note	es:				
BIBLIOGE	RAPHIC DATA				
Short Citati	on	Туре	Date	Remarks	
Bibliograph	ic Notes:				
SIGNIFIC	ANCE DATA				
Study Unit					
Code	Criteria				

Date	Individual	Action
11/10/2010	Litowitz (DDL), Dana	Record Updated
11/10/2010	Litowitz (DDL), Dana	Record Created

ID Number: 1051-0029

BASICS DATA

ID Number	° 1051-	0029	Year Built:	1906	Data Source:	Permit
Number	Extended	Street			Quad Type of A	ddress
1416		F Street			NE Current	
Name(s)				Туре о	f Name	
Rowhouse	e, 1416 F St	reet, N.E.		Comm	on	
TaxCode1	TaxCode2	TaxCode3	Туре	Explai	n	
1051/0029			Square/Lot	Curre	nt	

STATUS/PURPOSE/USE DATA

Resource Type:	Building		Sta	atus Currer	nt: Extant	
Desig. Status:	Historic		Qu	ality:		
Purpose:	Rowhouse		Co	ndition:	Good	
Function/Use		Start	Source	Stop	Source	Explain
Residential (Sin	ngle-Family)	1906	Permit			Historic/Current

CONSTRUCTION DATA

Construction Event	Start	Source	Stop	Source	Cost Source
Orig Construction	1906	Permit			2500 Permit
Construction Event	Asso	ciation		Associated	Name
Orig Construction	Arch	itect		Brink (E.P.)) & Son
Orig Construction	Build	ler		Brink, Edw	in P.
Orig Construction	Owne	er		Brink, Edw	in P.
Construction Notes:					
One of five rowhouses co	nstructed from	the same per	mit (#0331).		

PEOPLE/EVENTS DATA

Racial Segregation Status:

SETTING/SHAPE/SIZE DATA

Surroundings: Streetscape:	Urban Intact	Cross Reference N	otes:
Relate to Othr Bldgs			
Relate to Street:	Front Yard w/ Setback		
Massing:	Row Bldg (Rect. Bay)		
Footprint:	L-Shaped		
Number Stories:	2		
Bays Wide:	2		
Height:		Outbuilding Type	Contributing Status
Width:	16		
Depth/Length:	27		
SqFt:			
Volume:			
Lot Width			
Lot Depth/Length:		Outbuilding Notes:	
Lot SqFt:			
Acreage:			
Has Driveway:			

Architectural Style(s)

Queen Anne

Exterior & Architectural Notes:

October 2010: This two-story, two-bay rowhouse was constructed in 1906 by owner/builder E.P. Brink. Designed by Brink & Son, the Queen Anne-style building is one of five similar rowhouses constructed from the same permit (#0331). The dwelling consists of a rectangular main block with a two-story rectangular projecting bay on the façade (south elevation) and a two-story ell on the rear (north) elevation. Set on a solid concrete foundation, the building is constructed of five-course, American-bond brick faced with stretcher-bond brick on the façade. A four-course bring stringcourse decorates the water table. A false mansard roof of standing-seam metal obscures the sloping roof of the main block. The roof is ornamented with a molded metal cornice with dentils and a paneled metal frieze. The bay is capped by a flat-on-hip roof of standing-seam metal. Fenestration consists of 1/1, double-hung, vinyl-sash windows and large one-light fixed vinyl windows with concrete lug sills and a single-leaf entry with a one-light transom. All openings on the façade have a concrete lug lintel. Openings on the rear elevation and the ell have concrete lug sills and two-course segmental brick arches. An interior brick chimney with a plain cap pierces the roof of the ell. A two-story enclosed porch is located on the rear of the ell. The wood-frame structure is clad with plywood and has a sloping roof. It is fenestrated with 1/1, double-hung, vinyl-sash windows and a single-leaf entry with a one-light transom. A one-story wood deck is located off the porch. It is edged by a square-post balustrade.

Site Notes:

October 2010: This single dwelling is located on the north side of the street and is set back approximately ten feet from the public brick sidewalk. It sits on a sloping yard edged by a wood picket fence. The back yard is enclosed with a wood privacy fence.

NOTABLE FEATURES DATA

Component	Fe	ature				
EXTERIOR MATE	ριαι ς πατα					
Roof Component	Material	Color	Treatment	Source		
Wall Component	Material	Color	Treatment	Source		
Structure Component	Material	Feature		Source		
Materials Notes:						
WINDOW/DOOR/II						
Window Location	Aperture Shape	Туре	Lig	ghts	Material	
Door Location	Aperture Shape	Туре	Pa	amels	Material	
Notable Interior Plan(s)		Notable Interior F	eature(s)		
Interior Notes:						
PLAN/SURVEY/DE	ESIGNATION DAT	4				
Subdivision:	apitol Hill		Historic District(s))		
Ward/ANC: Zoning:			Designation Even	t(s)		

∠ormiy.
Contributing:

Survey(s)

Capitol Hill - Phase 1D

Level(s) of Investigation

Permit Research **Reconnaissance Survey**

PHOTOS - DIGITIZED

C:\Users\CHRS\Documents\CHRS

Photog:

Databases\Capitol Hill Phase 1D - 11 to 15th St\Database\Pictures\Square 1051 - Re-Sized\ 1416_F_Street_NE_facade_looking_NE.JPG

R:

Fr:

Caption:

Path:

File:

Date:: Code::

Caption:

Undisplayable Image Format

15th
Sized\ .JPG
.01 0

Caption:

Undisplayable Image Format

Undisplayable Image Format

Path: File:	C:\Users\CH Databases\C St\Database [\] 1416_F_Stre	apitol Hill Pl Pictures\Sq	nase 10 uare 10	D - 11 to)51 - Re-S	Sized\			
Date::		Photog:						
Code::			R:	Fr				
РНОТС)S - B/W OR	NON-DIGIT	IZED					
Photo C	ode	Roll	Frame	(s)	Date	Photographer	Caption	
MISCE	LLANEOUS	NOTES DA	ТА					
Notes:								
PERMI	T DATA							
Permit I	ssue Date	Nu	mber 1	Гуре		Remarks		
07/31/19	906		0331 E	Build				

Permit Note	es:				
BIBLIOGE	RAPHIC DATA				
Short Citati	on	Туре	Date	Remarks	
Bibliograph	ic Notes:				
SIGNIFIC	ANCE DATA				
Study Unit					
Code	Criteria				

Date	Individual	Action
11/10/2010	Litowitz (DDL), Dana	Record Updated
11/10/2010	Litowitz (DDL), Dana	Record Created

ID Number: 1051-0028

BASICS DATA

ID Number: 1051-0028			Year Built:	Year Built: 1906 Data Source: Pern				
Number	dress							
1418		F Street			NE Current			
Name(s)			Type of Name					
Rowhouse	e, 1418 F St	reet, N.E.		Comm	on			
TaxCode1	TaxCode2	TaxCode3	Туре	Explai	n			
1051/0028			Square/Lot	Curre	nt			

STATUS/PURPOSE/USE DATA

Resource Type: Building				Status Current: Extant			
Desig. Status:	Historic		Qu	ality:			
Purpose:	Rowhouse		Co	ndition:	Good		
Function/Use		Start	Source	Stop	Source	Explain	
Residential (Sin	ngle-Family)	1906	Permit			Historic/Current	

CONSTRUCTION DATA

Construction Event	Start	Source	Stop	Source	Cost Source			
Orig Construction	1906	Permit			2500 Permit			
Construction Event	Asso	Association		Associated Name				
Orig Construction	Architect			Brink (E.P.) & Son				
Drig Construction Builder			Brink, Edwin P.					
Orig Construction Owner			Brink, Edwin P.					
Construction Notes:								
One of five rowhouses constructed from the same permit (#0331).								

PEOPLE/EVENTS DATA

Racial Segregation Status:

SETTING/SHAPE/SIZE DATA

Surroundings:	Urban	Cross Reference N	otes:
Streetscape:	Intact		
Relate to Othr Bldgs:	Row (1 of 5)		
Relate to Street:	Front Yard w/ Setback		
Massing:	Row Bldg (Rect. Bay)		
Footprint:	L-Shaped		
Number Stories:	2		
Bays Wide:	2	L	
Height:		Outbuilding Type	Contributing Status
Width:	16		
Depth/Length:	27		
SqFt:			
Volume:			
Lot Width			
Lot Depth/Length:		Outbuilding Notes:	
Lot SqFt:			
Acreage:			
Has Driveway:			

Architectural Style(s)

Queen Anne

Exterior & Architectural Notes:

October 2010: This two-story, two-bay rowhouse was constructed in 1906 by owner/builder E.P. Brink. Designed by Brink & Son, the Queen Anne-style building is one of five similar rowhouses constructed from the same permit (#0331). The dwelling consists of a rectangular main block with a two-story rectangular projecting bay on the façade (south elevation) and a two-story ell on the rear (north) elevation. Set on a solid concrete foundation, the building is constructed of five-course, American-bond brick faced with stretcher-bond brick on the façade. A four-course bring stringcourse decorates the water table. A false mansard roof of standing-seam metal obscures the sloping roof of the main block. The roof is ornamented with a molded metal cornice with dentils, metal cresting, and a paneled metal frieze. The bay is capped by a flat-on-hip roof of standing-seam metal with cresting. Fenestration consists of paired 4/4 and single 6/6, double-hung, wood-sash windows with concrete lug sills and a single-leaf entry with a one-light transom. The paired opening on the first story of the bay holds a large one-light window. All openings on the façade have a concrete lug lintel. The single-leaf entry on the rear of the ell has a one-light transom. Openings on the rear elevation and the ell have concrete lug sills and two-course segmental brick arches.

Site Notes:

October 2010: This single dwelling is located on the north side of the street and is set back approximately ten feet from the public brick sidewalk and sits on a sloping yard. The back yard is enclosed with a wood privacy fence.

NOTABLE FEATURES DATA

Component

Feature

EXTERIOR MATERIALS DATA

Roof Component	Material	Color	Treatment	Source	
Wall Component	Material	Color	Treatment	Source	
Structure Component	Material	Feature		Source	

Materials Notes:

WINDOW/DOOR/INTERIOR DATA

Door Location Aperture Shape	Туре	Pamels	Material	

Notable Interior Plan(s)

Notable Interior Feature(s)

Interior Notes:

PLAN/SURVEY/DESIGNATION DATA

Neighborhood:	Capitol Hill	Historic District(s)	
Subdivision:			
Ward/ANC:			
Zoning:		Designation Event(s)	
Contributing:			

Survey(s)					Level(s) of Investigation				
Capito	l Hill - Phase	• 1D			Permit Research Reconnaissance Survey				
PHOT	OS - DIGITI	ZED							
Captior	ו:								
Path:			nents\CHRS Phase 1D - 11	to 15th	Undispla	ayable Image Format			
			Square 1051 - R						
File:	1418_F_St	reet_NE_fac	ade_looking_N	IE.JPG					
Date::		Photog:							
Code::			R:	Fr:					
Captior	n:								
					Undispla	ayable Image Format			
Path:	Databases	Capitol Hill	nents\CHRS Phase 1D - 11 Square 1051 - R						
File:			ade_looking_N						
Date::		Photog:							
Code::		0	R:	Fr:					
Captior	ו:								
Path: File:	Databases St\Databas	<pre>\Capitol Hill se\Pictures\?</pre>	nents\CHRS Phase 1D - 11 Square 1051 - R ar_looking_S.JI	e-Sized\	Undispla	ayable Image Format			
Date::		Photog:							
Code::			R:	Fr:					
PHOT	OS - B/W O	R NON-DI	GITIZED						
Photo (Code	Roll	Frame(s)	Date	Photographer	Caption			
MISCE	ELLANEOU	S NOTES I	DATA						
Notes:									
PERM									
	Issue Date		Number Type 0331 Build		Remarks				
Permit	Notes								
rennit	110165.								

BIBLIOGRAPHIC DATA

Short Citation	Туре	Date	Remarks	
Bibliographic Notes:				
SIGNIFICANCE DATA				
Study Unit				
Code Criteria				

Date	Individual	Action
11/10/2010	Litowitz (DDL), Dana	Record Updated
11/10/2010	Litowitz (DDL), Dana	Record Created

ID Number: 1051-0027

BASICS DATA

ID Number	n 1051-	0027	Year Built:	1906	Data Source:	Permit	
Number	Extended	Street			Quad Type of Ad	dress	
1420		F Street			NE Current		
Name(s)			Type of Name				
Rowhouse	e, 1420 F St	reet, N.E.		Comm	ion		
TaxCode1	TaxCode2	TaxCode3	Туре	Explai	in		
1051/0027			Square/Lot	Curre	nt		

STATUS/PURPOSE/USE DATA

Resource Type:	Building		Sta	atus Currer	nt: Extant		
Desig. Status:	Historic		Qu	Quality:			
Purpose:	Rowhouse		Co	Condition: Good			
Function/Use		Start	Source	Stop	Source	Explain	
Residential (Sir	ngle-Family)	1906	Permit			Historic/Current	

CONSTRUCTION DATA

Construction Event	Start	Source	Stop	Source	Cost Source	
Orig Construction	1906	Permit			2500 Permit	
Construction Event	Association		Associated Name			
Orig Construction	Architect			Brink (E.P.) & Son		
Orig Construction	Build	ler		Brink, Edwin P.		
Orig Construction	Owne	er		Brink, Edwin P.		
Construction Notes:						
One of five rowhouses co	nstructed from	the same per	mit (#0331).			

PEOPLE/EVENTS DATA

Racial Segregation Status:

SETTING/SHAPE/SIZE DATA

Surroundings: Urban	Cross Reference Notes:	
Streetscape: Intact		
Relate to Othr Bldgs: Row (1 of 5)		
Relate to Street: Front Yard w/ Setback		
Massing: Row Bldg (Rect. Bay)		
Footprint: L-Shaped		
Number Stories: 2		
Bays Wide: 2		
Height:	Outbuilding Type	Contributing Status
Width: 16		
Depth/Length: 27		
SqFt:		
Volume:		
Lot Width		
Lot Depth/Length:	Outbuilding Notes:	
Lot SqFt:		
Acreage:		
Has Driveway:		

Architectural Style(s)

Queen Anne

Exterior & Architectural Notes:

October 2010: This two-story, two-bay rowhouse was constructed in 1906 by owner/builder E.P. Brink. Designed by Brink & Son, the Queen Anne-style building is one of five similar rowhouses constructed from the same permit (#0331). The dwelling consists of a rectangular main block with a two-story rectangular projecting bay on the façade (south elevation) and a two-story ell on the rear (north) elevation. Set on a solid concrete foundation, the building is constructed of five-course, American-bond brick faced with stretcher-bond brick on the façade. A four-course bring stringcourse decorates the water table. A false mansard roof of standing-seam metal obscures the sloping roof of the main block. The roof is ornamented with a molded metal cornice with dentils and a paneled metal frieze. The bay is capped by a flat-on-hip roof of standing-seam metal with a molded metal pediment. Fenestration consists of 1/1, double-hung, wood-sash windows with concrete lug sills and a single-leaf entry with a one-light transom. Basement-level openings contain paired one-light vinyl sliders. All openings on the façade have a concrete lug lintel. The rear elevation and the ell are parged. An interior brick chimney with a parged cap pierces the roof of the ell. All openings on the rear have segmental arches and windows have concrete lug sills. The single-leaf entries in the basement and first story of the ell have one-light transoms. A one-story wood deck with a square-post balustrade is located off the ell.

Site Notes:

October 2010: This single dwelling is located on the north side of the street and is set back approximately ten feet from the public brick sidewalk. It sits on a sloping yard edged with a metal fence. The back yard is enclosed with a metal chain-link fence.

NOTABLE FEATURES DATA

Component

Feature

EXTERIOR MATERIALS DATA

Roof Component	Material	Color	Treatment	Source
Wall Component	Material	Color	Treatment	Source
Structure Component	Material	Feature		Source
Materials Notes:				

WINDOW/DOOR/INTERIOR DATA

Window Location	Aperture Shape	Туре	Lights	Material	
Door Location	Aperture Shape	Туре	Pamels	Material	
Notable Interior P	lan(s)		Notable Interior Feature(s)		
Interior Notes:					
PLAN/SURVEY	/DESIGNATION DATA				
Neighborhood:	Capitol Hill		Historic District(s)		
Subdivision:					
Ward/ANC:					
Zoning:			Designation Event(s)		
Cantributing					

Contrib	uting:							
Survey	(s)			Level(s) o	f Investigation			
Capito	l Hill - Phase 1D			Permit Re Reconna	esearch issance Surve	у		
PHOT	OS - DIGITIZED							
Captior	1:							
				Un	displaya	able Imag	e Format	
Path:	St\Database\Pictu	l Hill Phase 1D - 11 t res\Square 1051 - Re	e-Sized\					
File:		_facade_looking_N	E.JPG					
Date:: Code::	Photo		Fr:					
Captior	1:							
				11.	dianley	blo luco	o Format	
Path:		ocuments\CHRS I Hill Phase 1D - 11 t res\Square 1051 - Ro		Un	laispiaya	able imag	e Format	
File:	1420_F_Street_NE	_rear_looking_S.jp	3					
Date:: Code::	Photo	-	Fr:					
РНОТ	OS - B/W OR NON	-DIGITIZED						
Photo (Code Roll	Frame(s)	Date	Photogra	pher	Caption		
MISCE		ES DATA						
Notes:								
PERM	IT DATA							
Permit	Issue Date	Number Type		Remarks				
07/31/1	906	0331 Build						
Permit	Notes:							
BIBLIC	OGRAPHIC DATA							
Short C	litation		Туре	Date	Remarks			
Bibliogr	aphic Notes:							
SIGN	FICANCE DATA							

Code Criteria

Date	Individual	Action
11/10/2010	Litowitz (DDL), Dana	Record Updated
11/10/2010	Litowitz (DDL), Dana	Record Created

ID Number: 1051-0026

BASICS DATA

ID Number	n 1051-	0026	Year Built:	1906	Data Source:	Permit
Number	Extended	Street			Quad Type of Ad	dress
1422		F Street			NE Current	
Name(s)				Туре с	of Name	
Rowhouse	e, 1422 F St	reet, N.E.		Comm	ion	
TaxCode1	TaxCode2	2 TaxCode3	Туре	Expla	in	
1051/0026			Square/Lot	Curre	nt	

STATUS/PURPOSE/USE DATA

Resource Type:	Building		Sta	Status Current: Extant			
Desig. Status:	Historic		Qu	ality:			
Purpose:	Rowhouse		Co	Condition: Good			
Function/Use		Start	Source	Stop	Source	Explain	
Residential (Sin	ngle-Family)	1906	Permit			Historic/Current	

CONSTRUCTION DATA

Construction Event	Start	Source	Stop	Source	Cost Source	
Orig Construction	1906	Permit			2500 Permit	
Construction Event	Association			Associated Name		
Orig Construction	Archi	itect		Brink (E.P.)) & Son	
Orig Construction	Build	ler		Brink, Edwin P.		
Orig Construction	Owne	er		Brink, Edwin P.		
Construction Notes:						
One of five rowhouses co	nstructed from	the same per	mit (#0331).			

PEOPLE/EVENTS DATA

Racial Segregation Status:

SETTING/SHAPE/SIZE DATA

Surroundings:	Urban	Cross Reference N	otes:
Streetscape:	Intact		
Relate to Othr Bldgs:			
Relate to Street:	Front Yard w/ Setback		
Massing:	Row Bldg (Rect. Bay)		
Footprint:	L-Shaped		
Number Stories:	2		
Bays Wide:	2		
Height:		Outbuilding Type	Contributing Status
Width:	16		
Depth/Length:	27		
SqFt:			
Volume:			
Lot Width			
Lot Depth/Length:		Outbuilding Notes:	
Lot SqFt:			
Acreage:			
Has Driveway:			

STYLE/EXTERIOR DATA

Architectural Style(s)

Queen Anne

Exterior & Architectural Notes:

October 2010: This two-story, two-bay rowhouse was constructed in 1906 by owner/builder E.P. Brink. Designed by Brink & Son, the Queen Anne-style building is one of five similar rowhouses constructed from the same permit (#0331). The dwelling consists of a rectangular main block with a two-story rectangular projecting bay on the façade (south elevation) and a two-story ell on the rear (north) elevation. Set on a solid concrete foundation, the building is constructed of five-course, American-bond brick faced with stretcher-bond brick on the façade. A four-course bring stringcourse decorates the water table. A false mansard roof of standing-seam metal obscures the sloping roof of the main block. The roof is ornamented with a molded metal cornice with dentils and a paneled metal frieze. The bay is capped by a flat-on-hip roof of standing-seam metal. Fenestration consists of 1/1, double-hung, vinyl-sash windows with concrete lug sills and a single-leaf entry with a one-light transom. All openings on the façade have a concrete lug lintel, with the exception of the basement-level opening, which holds a multiple-light fixed window with a jack brick arch. The rear elevation and the ell are parged. All openings on the rear have segmental arches and windows have concrete lug sills. The single-leaf entries in the basement and first story of the ell have one-light transoms. A one-story, one-bay screened porch is located off the rear of the ell. Set on a brick pier foundation, the porch has a shed roof and a balustrade of vertical board.

Site Notes:

October 2010: This single dwelling is located on the north side of the street and is set back approximately ten feet from the public brick sidewalk. It sits on a sloping yard edged with a metal fence. The back yard is enclosed with a metal chain-link fence.

NOTABLE FEATURES DATA

Component

Feature

EXTERIOR MATERIALS DATA

Roof Component	Material	Color	Treatment	Source
Wall Component	Material	Color	Treatment	Source
Structure Component	Material	Feature		Source
Materials Notes:				

WINDOW/DOOR/INTERIOR DATA

Window Location	Aperture Shape	Туре	Lights	Material	
Door Location	Aperture Shape	Туре	Pamels	Material	
		1,720		Matorial	
Notable Interior P	lan(s)		Notable Interior Feature(s)		
Interior Notes:					
PLAN/SURVEY	/DESIGNATION DATA				
Neighborhood:	Capitol Hill		Historic District(s)		
Subdivision:					
Ward/ANC:					
Zoning:			Designation Event(s)		
Cantributing					

Contribu	uting:	
Survey(Level(s) of Investigation
Capitol	Hill - Phase 1D	Permit Research Reconnaissance Survey
РНОТС	OS - DIGITIZED	
Caption	:	
		Undisplayable Image Format
Path:	C:\Users\CHRS\Documents\CHRS Databases\Capitol Hill Phase 1D - 11 to 15th St\Database\Pictures\Square 1051 - Re-Sized\	
File: Date::	1422_F_Street_NE_facade_looking_N.JPG Photog:	
Code::	R: Fr:	
Caption	:	
		Undisplayable Image Format
Path:	C:\Users\CHRS\Documents\CHRS	Undisplayable image i Unnat
	Databases\Capitol Hill Phase 1D - 11 to 15th St\Database\Pictures\Square 1051 - Re-Sized\	
File:	1422_F_Street_NE_facade_looking_NW.JPG	
Date:: Code::	Photog: R: Fr:	
Caption		
		Undisplayable Image Format
Path:	C:\Users\CHRS\Documents\CHRS Databases\Capitol Hill Phase 1D - 11 to 15th St\Database\Pictures\Square 1051 - Re-Sized\	
File: Date::	1422_F_Street_NE_rear_looking_S.JPG Photog:	
Code::	R: Fr:	
рното	OS - B/W OR NON-DIGITIZED	
Photo C		e Photographer Caption
MISCE	LLANEOUS NOTES DATA	
Notes:		
PERMI	ΙΤ ΔΑΤΑ	
	ssue Date Number Type	Remarks
07/31/1		

Permit Note	es:				
BIBLIOGE	RAPHIC DATA				
Short Citati	on	Туре	Date	Remarks	
Bibliograph	ic Notes:				
SIGNIFIC	ANCE DATA				
Study Unit					
Code	Criteria				

Date	Individual	Action
11/10/2010	Litowitz (DDL), Dana	Record Updated
11/10/2010	Litowitz (DDL), Dana	Record Created

ID Number: 1051-0025

BASICS DATA

ID Number	n 1051-	0025	Year Built:	1906	Data Source:	Permit
Number	Extended	Street			Quad Type of Ad	dress
1424		F Street			NE Current	
Name(s)				Туре о	f Name	
Rowhouse	e, 1424 F St	reet, N.E.		Comm	on	
TaxCode1	TaxCode2	TaxCode3	Туре	Explai	n	
1051/0025			Square/Lot	Curre	nt	

STATUS/PURPOSE/USE DATA

Resource Type:	Building		Sta	atus Currer	nt: Extant	
Desig. Status:	Historic		Qu	ality:		
Purpose:	Rowhouse		Co	ndition:	Good	
Function/Use		Start	Source	Stop	Source	Explain
Residential (Sir	ngle-Family)	1906	Permit			Historic/Current

CONSTRUCTION DATA

Construction Event	Start	Source	Stop	Source	Cost Source	
Orig Construction	1906	Permit			2500 Permit	
Construction Event	Asso	ciation		Associated	Name	
Drig Construction	Archi	itect		Brink (E.P.)) & Son	
Drig Construction	Build	ler		Brink, Edw	in P.	
Drig Construction	Owne	er		Brink, Edw	in P.	
Construction Notes:						
One of five rowhouses co	nstructed from	the same per	mit (#0331).			

PEOPLE/EVENTS DATA

Racial Segregation Status:

SETTING/SHAPE/SIZE DATA

Surroundings: Streetscape:	Urban Intact	Cross Reference N	otes:
Relate to Othr Bldgs:	Row End (1 of 5)		
Relate to Street:	Front Yard w/ Setback		
Massing:	Row Bldg (Rect. Bay)		
Footprint:	L-Shaped		
Number Stories:	2 plus basement		
Bays Wide:	2	L	
Height:		Outbuilding Type	Contributing Status
Width:	16		
Depth/Length:	27		
SqFt:			
Volume:			
Lot Width			
Lot Depth/Length:		Outbuilding Notes:	
Lot SqFt:			
Acreage:			
Has Driveway:]		

Architectural Style(s)

Queen Anne

Exterior & Architectural Notes:

October 2010: This two-story, two-bay rowhouse was constructed in 1906 by owner/builder E.P. Brink. Designed by Brink & Son, the Queen Anne-style building is one of five similar rowhouses constructed from the same permit (#0331). The dwelling consists of a rectangular main block with a two-story rectangular projecting bay on the façade (south elevation) and a two-story ell on the rear (north) elevation. Set on a solid concrete foundation, the building is constructed of five-course, American-bond brick faced with stretcher-bond brick on the façade. A four-course bring stringcourse decorates the water table. A false mansard roof of standing-seam metal obscures the sloping roof of the main block. An interior parged brick chimney pierces the sloping roof. The false mansard is ornamented with a molded metal cornice with dentils and a paneled metal frieze. The bay is capped by a flat-on-hip roof of standing-seam metal. Fenestration consists of 1/1, double-hung, vinyl-sash windows with concrete lug sills and a single-leaf entry with a one-light transom. All openings on the façade have a concrete lug lintel, with the exception of the basement-level opening, which holds paired one-light vinyl sliders with a jack brick arch. All openings on secondary elevations have segmental arches and windows have concrete lug sills. The single-leaf entry on the first story of the ell has a one-light transom. The basement level was not visible from the alley.

Site Notes:

October 2010: This single dwelling is located on the north side of the street and is set back approximately ten feet from the public brick sidewalk. It sits on a sloping yard edged with a brick retaining wall with concrete coping and a metal chain-link fence. The back yard is enclosed with a wood privacy fence.

NOTABLE FEATURES DATA

Component

Feature

EXTERIOR MATERIALS DATA

Roof Component	Material	Color	Treatment	Source	
Wall Component	Material	Color	Treatment	Source	
Structure Component	Material	Feature		Source	
Materials Notes:					

WINDOW/DOOR/INTERIOR DATA

Window Location	Aperture Shape	Туре	Lights	Material	
Door Location	Aperture Shape	Туре	Pamels	Material	
		.,,,,,,,,,,,,,,,,,,,,,,,,,,,,,,,,,,,,,,			
Notable Interior Pl	an(s)		Notable Interior Feature(s)		
Interior Notes:					
PLAN/SURVEY	/DESIGNATION DATA				
Neighborhood:	Capitol Hill		Historic District(s)		
Subdivision:					
Ward/ANC:					
Zoning:			Designation Event(s)		

1 On	Trir		na.
Con	un	Juli	ng.

Survey(s)

Capitol Hill - Phase 1D

Level(s) of Investigation

Permit Research Reconnaissance Survey

PHOTOS - DIGITIZED

Caption:

			Undisplayable Image Format
Path:	C:\Users\CHRS\Documents\ Databases\Capitol Hill Phase St\Database\Pictures\Square	e 1D - 11 to 15th	
File:	1424_F_Street_NE_facade_a NW.JPG		
Date::	Photog:		
Code::	I	R: Fr:	
Caption	:		
			Undisplayable Image Format
Path:	C:\Users\CHRS\Documents\ Databases\Capitol Hill Phase St\Database\Pictures\Square	e 1D - 11 to 15th	
File:	1424_F_Street_NE_facade_I		
Date::	Photog:		
	r	R: Fr:	
Code:: Caption		<u> </u>	Undisplayable Image Format
	: C:\Users\CHRS\Documents\ Databases\Capitol Hill Phase	CHRS e 1D - 11 to 15th	Undisplayable Image Format
Caption	C:\Users\CHRS\Documents\ Databases\Capitol Hill Phase St\Database\Pictures\Square	CHRS e 1D - 11 to 15th e 1051 - Re-Sized\	Undisplayable Image Format
Caption Path:	: C:\Users\CHRS\Documents\ Databases\Capitol Hill Phase	CHRS e 1D - 11 to 15th e 1051 - Re-Sized\	Undisplayable Image Format
Caption Path: File:	: C:\Users\CHRS\Documents\ Databases\Capitol Hill Phas St\Database\Pictures\Square 1424_F_Street_NE_facade_I Photog:	CHRS e 1D - 11 to 15th e 1051 - Re-Sized\	Undisplayable Image Format
Caption Path: File: Date::	: C:\Users\CHRS\Documents\ Databases\Capitol Hill Phase St\Database\Pictures\Square 1424_F_Street_NE_facade_I Photog:	CHRS e 1D - 11 to 15th e 1051 - Re-Sized\ looking_NW.JPG	Undisplayable Image Format
Caption Path: File: Date:: Code::	: C:\Users\CHRS\Documents\ Databases\Capitol Hill Phase St\Database\Pictures\Square 1424_F_Street_NE_facade_I Photog:	CHRS e 1D - 11 to 15th e 1051 - Re-Sized\ looking_NW.JPG	Undisplayable Image Format Undisplayable Image Format
Caption Path: File: Date:: Code::	: C:\Users\CHRS\Documents\ Databases\Capitol Hill Phase St\Database\Pictures\Square 1424_F_Street_NE_facade_I Photog:	CHRS e 1D - 11 to 15th e 1051 - Re-Sized\ looking_NW.JPG R: Fr: CHRS e 1D - 11 to 15th	
Caption Path: File: Date:: Code:: Caption	C:\Users\CHRS\Documents\ Databases\Capitol Hill Phase St\Database\Pictures\Square 1424_F_Street_NE_facade_I Photog:	CHRS e 1D - 11 to 15th e 1051 - Re-Sized\ looking_NW.JPG R: Fr: CHRS e 1D - 11 to 15th e 1051 - Re-Sized\	
Caption Path: File: Date:: Code:: Caption Path:	C:\Users\CHRS\Documents\ Databases\Capitol Hill Phase St\Database\Pictures\Square 1424_F_Street_NE_facade_I Photog: C:\Users\CHRS\Documents\ Databases\Capitol Hill Phase St\Database\Pictures\Square 1424_F_Street_NE_rear_loo Photog:	CHRS e 1D - 11 to 15th e 1051 - Re-Sized\ looking_NW.JPG R: Fr: CHRS e 1D - 11 to 15th e 1051 - Re-Sized\	

MISCELLANEOUS NOTES DATA

Notes:								٦	
PERMIT DAT	4								
Permit Issue Da	te I	Number	Туре		Remarks				
07/31/1906		0331	Build						
Permit Notes:									
BIBLIOGRAP	HIC DATA								
Short Citation				Туре	Date	Remarks			
Bibliographic No	ites:								
SIGNIFICANC	E DATA								
Study Unit									
Code	Criteria						-		
DATA PROCE	SSING EVENT	S DAT	A						

Date	Individual	Action
11/10/2010	Litowitz (DDL), Dana	Record Updated
11/10/2010	Litowitz (DDL), Dana	Record Created

ID Number: 1051-0166

BASICS DATA

ID Number: 1051-0166	Year Bu	uilt: 1923	Da	ta Source:	Permit		
Number Extended Street			Qua	d Type of Addre	SS		
601 14th Stre	eet		NE	Current			
Name(s)		Туре	of Name)			
Single Dwelling, 601 14th Stree	et, N.E.	Com	mon				
TaxCode1 TaxCode2 TaxCod	de3 Type	Expl	ain				
1051/0166	Square/Lo	ot Curr	rent				
	TA						
STATUS/PURPOSE/USE DA Resource Type: Building		C+	totus Cur	rent: Extant			
Desig. Status: Historic		-	uality:				
Purpose: Residential			ondition:	Good			
Function/Use	Start	Source	Stop	So	urce	Explain	
Residential (Single-Family)	1923	Permit	Otop		uice	Historic/Current	
CONSTRUCTION DATA							
Construction Event		Source	Stop	Source		Cost Source	
Orig Construction	1923 F	Permit					
Construction Event	Associatio	Association			Associated Name		
Orig Construction	ction Architect			Simpson & Son			
Orig Construction	Builder		Heflin (R. H.) & Bro.			& Bro.	
Orig Construction	Owner			Heflin	(R. H.) 8	& Bro.	
Construction Notes:							

PEOPLE/EVENTS DATA

Racial Segregation Status:

SETTING/SHAPE/SIZE DATA

Surroundings:	Urban		Cross Reference N	lotes:	
Streetscape:	Intact				
Relate to Othr Bldgs:	Attached (1 side)				
Relate to Street:	Face on Setback Line				
Massing:	Row Building/Front Porch				
Footprint:	Rectangular				
Number Stories:	2				
Bays Wide:	3				
Height:		Outbuild	ding Type	Contributing Status	
Width:	20				
Depth/Length:	34				
SqFt:					
Volume:					
Lot Width					
Lot Depth/Length:		Outbuild	ding Notes:		
Lot SqFt:					
Acreage:					
Has Driveway:					

STYLE/EXTERIOR DATA

Architectural Style(s)

Classical Revival

Craftsman

Exterior & Architectural Notes:

October 2010: This two-and-a-half-story, three-bay dwelling was constructed in 1923 as a single-family dwelling by owner/builder Heflin & Bro. Designed by Simpson & Son, the building reflects the Craftsman and Classical Revival styles (permit #9869). The building is now used as a multiple dwelling with a basement-level apartment. The dwelling sits on a solid concrete foundation and is constructed of five-course, American-bond brick. A two-story projecting bay with the same material treatment is located on the south (side) elevation. The dwelling is capped by an asphalt-shingled false mansard roof with flared overhanging eaves and exposed rafter ends. A shed-roof dormer is located on the western slope of the roof and holds paired six-light wood awning windows. The roof has wide overhanging eaves. Fenestration consists of 6/1, double-hung, wood-sash windows with concrete lug sills and continuous soldier-brick lintels. The single-leaf entry is capped by a one-light transom and is sheltered by a one-story, full-width porch. Set on a brick pier foundation covered with lattice, the porch has a flat roof with overhanging eaves and a molded wood cornice that is supported by brick posts on brick piers. A two-story, full-width porch is located on the rear (east) elevation. Set on a brick pier foundation, the porch has a shed roof supported by square wood posts. Both stories are edged with square-post balustrades. Single-leaf entries on both stories of the rear elevation provide access to the porch. A garage is integrated into the basement level of the porch. Accessed from the south elevation, the vehicular opening has been enclosed with T-111 siding and now holds a single-leaf door that leads to a basement-level apartment.

Site Notes:

October 2010: This dwelling sits on the northeast corner of 14th Street, N.E. and F Street, N.E. on a gently sloping lot enclosed with a metal fence. The house has a setback of approximately 15 feet from the public brick sidewalk. The back yard is enclosed with a wood privacy fence. A concrete driveway enters the property from F Street, N.E. and extends to the basement-level garage.

NOTABLE FEATURES DATA

|--|

EXTERIOR MATERIALS DATA

Roof Component	Material	Color	Treatment	Source	
Wall Component	Material	Color	Treatment	Source	
Structure Componen	t Material	Feature		Source	
Materials Notes:					
WINDOW/DOOR/I	NTERIOR DATA				
Window Location	Aperture Shape	Туре	L	ights	Material
Door Location	Aperture Shape	Туре	F	Pamels	Material
Notable Interior Plan(s)			Notable Interior	Feature(s)	
Interior Notes:					

PLAN/SURVEY/DESIGNATION DATA

Neighborhood:	Capitol Hill	Historic District(s)	
Subdivision:			
Ward/ANC:			
Zoning:		Designation Event(s)	
Contributing:			
Survey(s)		Level(s) of Investigation	
Capitol Hill - Phase 1D		Permit Research	
		Reconnaissance Survey	
PHOTOS - DIO	GITIZED		
Caption:			

Undisplayable Image Format

Path:	C:\Users\CHRS\Documer Databases\Capitol Hill PI St\Database\Pictures\Squ	hase 1D	- 11 to 15th				
File:	601_14th_Street_NE_facade_looking_NE.JPG						
Date::	Photog:						
Code::		R:	Fr:				

Caption:

Undisplayable Image Format

Path:	C:\Users\CHRS\Documents\CHRS Databases\Capitol Hill Phase 1D - 11 to 15th St\Database\Pictures\Square 1051 - Re-Sized\							
File:	601_14th_Street_NE_facade_looking_SE.JPG							
Date::	Photog:							
Code::	R: Fr:							

Caption:

Undisplayable Image Format

Path: File:	Databases\Capitol Hill Phase 1D - 11 to 15th St\Database\Pictures\Square 1051 - Re-Sized\							
Date::		Photog:						
Code::			R:	Fr:				
РНОТС	PHOTOS - B/W OR NON-DIGITIZED							
Photo C	ode	Roll	Frame(s)	Date	Photographer	Caption		
MISCE	LLANEOU	S NOTES D	ΑΤΑ					
Notes:								
PERMI	T DATA							

Permit Issue Date	Number	Туре		Remarks			
05/01/1923	9869	Build					_
Permit Notes:							 _
BIBLIOGRAPHIC DATA							
Short Citation			Туре	Date	Remarks		 _
Bibliographic Notes:							 7
SIGNIFICANCE DATA							
Study Unit							
Code Criteria						-	

Date	Individual	Action
11/10/2010	Litowitz (DDL), Dana	Record Updated
11/10/2010	Litowitz (DDL), Dana	Record Created

ID Number: 1051-0167

BASICS DATA

ID Number: 1051-0167		Year Built:	1907	Data Source:	Permit	
Number	Extended	Street		dress		
603		14th Street			NE Current	
Name(s)				Туре с	of Name	
Rowhouse, 603 14th Street, N.E.				Comm	ion	
TaxCode1	TaxCode2	2 TaxCode3	Туре	Expla	in	
1051/0167	7		Square/Lot	Curre	nt	

STATUS/PURPOSE/USE DATA

Resource Type:	Building		Sta	atus Currer	nt: Extant		
Desig. Status:	Historic		Qu	ality:			
Purpose:	Rowhouse		Co	Condition: Good			
Function/Use		Start	Source	Stop	Source	Explain	
Residential (Single-Family)		1907	Permit			Historic/Current	

CONSTRUCTION DATA

Construction Event	Start	Source	Stop	Source	Cost Source
Orig Construction	1907	Permit			2500 Permit
Construction Event	Asso	ciation		Associated	Name
Orig Construction	rig Construction Architect		Volland, Edward		
Orig Construction	Build	Builder		Haislip, J. R.	
Orig Construction	Own	er		Haislip, J. R.	
Construction Notes:					
One of five rowhouses co	Instructed from	the same per	mit (#3999).		

PEOPLE/EVENTS DATA

Racial Segregation Status:

SETTING/SHAPE/SIZE DATA

Surroundings: Streetscape:	Urban Intact	Cross Reference No	otes:
Relate to Othr Bldgs:			
Relate to Street:	Face on Setback Line		
Massing:	Row Building/Canted Bay		
Footprint:	L-Shaped		
Number Stories:	2 plus basement		
Bays Wide:	2	L	
Height:		Outbuilding Type	Contributing Status
Width:	16		
Depth/Length:	33		
SqFt:			
Volume:			
Lot Width Lot Depth/Length:		Outbuilding Notes:	
Lot SqFt:			
Acreage:			
Has Driveway:			

STYLE/EXTERIOR DATA

Architectural Style(s)

Queen Anne Italianate

Exterior & Architectural Notes:

October 2010: This two-story, two-bay rowhouse was constructed in 1907 by owner/builder J.R. Haislip. Designed by E. Volland, the building is one of five similar dwellings constructed from the same permit (#3999). The building reflects the Queen Anne and Italianate styles and is composed of a rectangular main block with a two-story, three-sided canted projecting bay on the facade (west elevation) and a two-story ell on the rear (east) elevation. It sits on a solid raised concrete foundation and is constructed of five-course, American-bond brick faced with stretcher-bond brick on the facade (west elevation). The sloping roof is ornamented with overhanging eaves, a molded metal cornice with modillions, and a frieze with checkerboard brick panels. The dwelling is fenestrated with 1/1, double-hung, vinyl-sash windows with concrete lug sills. Two-course brick stringcourses serve as continuous sills on the façade. The single-leaf entry is capped by a one-light transom and all openings on the façade have a rock-faced concrete lintel. Windows on the basement level of the facade contain paired one-light vinyl sliders. Window openings on the rear elevation and ell have concrete lug sills and those on the main block have two-course segmental arches. A double-leaf door is located on the first story of the ell, while a single-leaf entry with a one-light transom and a segmental brick arch is located on the second story. A two-story wood deck is located on the rear of the ell. The upper story is edged with a solid wood balustrade.

Site Notes:

October 2010: This dwelling sits on the east side of the street on a gently sloping lot enclosed with a metal fence. The house has a setback of approximately 15 feet from the public brick sidewalk. The back yard is enclosed with a wood privacy fence.

NOTABLE FEATURES DATA

Comp	onent
------	-------

Feature

EXTERIOR MATERIALS DATA

Roof Component	Material	Color	Treatment	Source
Wall Component	Material	Color	Treatment	Source
Structure Component	Material	Feature		Source
Materials Notes:				

WINDOW/DOOR/INTERIOR DATA

Window Location	Aperture Shape	Туре	Lights	Material			
Door Location	Aperture Shape	Туре	Pamels	Material			
Notable Interior Plan(s)			Notable Interior Feature(s)				
Interior Notes:							
PLAN/SURVEY/DESIGNATION DATA							
Neighborhood:	Capitol Hill		Historic District(s)				

Tuesday, June 25, 2013			
Ward/ANC:			
Subdivision:			

Zoning: Contributing:

Survey(s)

Capitol Hill - Phase 1D

Designation Event(s)

Level(s) of Investigation

Permit Research Reconnaissance Survey

PHOTOS - DIGITIZED

C:\Users\CHRS\Documents\CHRS

Photog:

Databases\Capitol Hill Phase 1D - 11 to 15th St\Database\Pictures\Square 1051 - Re-Sized\

603_14th_Street_NE_facade_looking_E.jpg

R:

Fr:

Caption:

Path:

File:

Date::

Code::

Undisplayable Image Format

Caption	:					
Path: File:	Databases\Capitol Hill Phase 1D - 11 to 15th St\Database\Pictures\Square 1051 - Re-Sized\			Re-Sized\	Undispla	ayable Image Format
Date::	003_14tl1_		facade_lookin	y_NE.JFG		
Code::		Photog:	R:	Fr:		
Caption	:					
					Undispla	ayable Image Format
Path: File:	Databases St\Databas	<pre>S\Capitol Hil se\Pictures\</pre>	nents\CHRS I Phase 1D - 1 Square 1051 - rear_looking_`	Re-Sized\		
Date::		Photog:	3 _			
Code::		0	R:	Fr:		
рното	DS - B/W 0	R NON-DI	GITIZED			
Photo C	ode	Roll	Frame(s)	Date	Photographer	Caption
MISCE	LLANEOU	S NOTES	DATA			
Notes:						
PERMI	T DATA					
Permit I	ssue Date		Number Type		Remarks	
06/13/1	907		3999 Build	l		
Tuesda	ay, June 25	5, 2013				ID_Number: 1051-0167 Page 3

Permit Notes:					
BIBLIOGRA	PHIC DATA				
Short Citation		Туре	Date	Remarks	
Bibliographic	Notes:				
SIGNIFICAN					
Study Unit					
Code	Criteria				

Date	Individual	Action
11/10/2010	Litowitz (DDL), Dana	Record Updated
11/10/2010	Litowitz (DDL), Dana	Record Created

ID Number: 1051-0168

BASICS DATA

ID Number: 1051-0168		Year Built:	1907	Da	ta Source:	Permit			
Number	Extended	Street	Quad Type of Address						
605		14th Street			NE	Current			
Name(s)	Name(s) Type of Name								
Rowhouse, 605 14th Street, N.E.			Common						
TaxCode	1 TaxCode2	2 TaxCode3	Туре	Explai	n				
1051/016	8		Square/Lot	Curre	nt				

STATUS/PURPOSE/USE DATA

Resource Type:	BuildingStatus Current: ExtantHistoricQuality:					
Desig. Status:						
Purpose:	Rowhouse					
Function/Use		Start	Source	Stop	Source	Explain
Residential (Sir	ngle-Family)	1907	Permit			Historic/Current

CONSTRUCTION DATA

Construction Event	Start	Source	Stop	Source	Cost Source			
Orig Construction	1907	Permit			2500 Permit			
Construction Event	Association			Associated Name				
Orig Construction	Architect			Volland, Edward				
Orig Construction	Build	ler		Haislip, J. R.				
Orig Construction	Own	er		Haislip, J. R.				
Construction Notes:								
One of five rowhouses constructed from the same permit (#3999).								

PEOPLE/EVENTS DATA

Racial Segregation Status:

SETTING/SHAPE/SIZE DATA

Surroundings:	Urban	Cross	Reference Notes:	
Streetscape:	Intact			
Relate to Othr Bldgs:	Row (1 of 5)			
Relate to Street:	Face on Setback Line			
Massing:	Row Building/Canted Bay			
Footprint:	L-Shaped			
Number Stories:	2 plus basement			
Bays Wide:	2			
Height:		Outbuilding Ty	ре	Contributing Status
Width:	16			
Depth/Length:	33			
SqFt:				
Volume:				
Lot Width				
Lot Depth/Length:		Outbuilding No	otes:	
Lot SqFt:				
Acreage:				
Has Driveway:]			

STYLE/EXTERIOR DATA

Architectural Style(s)

Queen Anne

Italianate

Exterior & Architectural Notes:

October 2010: This two-story, two-bay rowhouse was constructed in 1907 by owner/builder J.R. Haislip. Designed by E. Volland, the building is one of five similar dwellings constructed from the same permit (#3999). The building reflects the Queen Anne and Italianate styles and is composed of a rectangular main block with a two-story, three-sided canted projecting bay on the façade (west elevation) and a two-story ell on the rear (east) elevation. It sits on a solid raised concrete foundation and is constructed of five-course, American-bond brick faced with stretcher-bond brick on the façade (west elevation). The sloping roof is ornamented with overhanging eaves, a molded metal cornice with modillions, and a frieze with checkerboard brick panels. The dwelling is fenestrated with 1/1, double-hung, vinyl-sash windows with concrete lug sills. Two-course brick stringcourses serve as continuous sills on the façade. The single-leaf entry is capped by a one-light transom and all openings on the façade have a rock-faced concrete lintel. Windows on the basement level of the façade contain one-light vinyl windows. A two-story enclosed porch is located on the rear of the ell. The rear elevation of the main block, the ell, and the porch are all clad with vinyl German siding. Window openings are single and tripled and the single-leaf entry on the rear of the porch has a one-light transom. The porch sits on a brick pier foundation infilled with bricks and pierced concrete blocks. An interior parged brick chimney with a plain cap is located on the ell.

Site Notes:

October 2010: This dwelling sits on the east side of the street on a gently sloping lot enclosed with a metal fence. The house has a setback of approximately 15 feet from the public brick sidewalk. The back yard is paved with concrete and is partially edged by brick retaining walls.

NOTABLE FEATURES DATA

Component	Feature

EXTERIOR MATERIALS DATA

Roof Component	Material	Color	Treatment	Source
Wall Component	Material	Color	Treatment	Source
Structure Component	Material	Feature		Source
Materials Notes:				

WINDOW/DOOR/INTERIOR DATA

Window Location	Aperture Shape	Туре	Lights	Material	
Door Location	Aperture Shape	Туре	Pamels	Material	
Notable Interior Pla	in(s)		Notable Interior Feature(s)		
Interior Notes:					
PLAN/SURVEY/	DESIGNATION DATA				
Neighborhood:	Capitol Hill		Historic District(s)		

Tuesday, June 25, 2013

Subdivision:

Zoning: Contributing:

Survey(s)

Capitol Hill - Phase 1D

Designation Event(s)

Level(s) of Investigation

Permit Research Reconnaissance Survey

PHOTOS - DIGITIZED

C:\Users\CHRS\Documents\CHRS

Photog:

Databases\Capitol Hill Phase 1D - 11 to 15th St\Database\Pictures\Square 1051 - Re-Sized\ 605_14th_Street_NE_facade_looking_NE.JPG

R:

Fr:

Caption:

Path:

File: Date::

Code:: Caption:

Undisplayable Image Format

					Undispla	ayable Image Format	
Path: File:	C:\Users\CHRS\/ Databases\Capit St\Database\Pict 605_14th_Street	tol Hill Phase f tures\Square 1	ID - 11 to 1 051 - Re-S	ized\	onalopic	yable inage i erinat	
Date::		etog:	J				
Code::		R:	Fr:				
Caption	:						
					Undispla	ayable Image Format	
Path: File:	C:\Users\CHRS\ Databases\Capit St\Database\Pict 605_14th_Street	tol Hill Phase f tures\Square 1	ID - 11 to 1 051 - Re-S	ized\			
Date:: Code::		otog: R:	-				
)				
рното	OS - B/W OR NO	N-DIGITIZED					
				Date	Photographer	Caption	
Photo C		ll Fram		Date	Photographer	Caption	
Photo C	Code Ro	ll Fram		Date	Photographer	Caption	
Photo C	Code Ro	ll Fram		Date	Photographer	Caption	
Photo C MISCE Notes:	Code Ro	ll Fram		Date	Photographer	Caption	
Photo C MISCE Notes: PERMI	Code Ro	ll Fram	e(s)	Date	Photographer	Caption	

Permit Notes:				
BIBLIOGRAPHIC DATA				
Short Citation	Туре	Date	Remarks	
Bibliographic Notes:				
SIGNIFICANCE DATA				
Study Unit				
Code Criteria				

Date	Individual	Action
11/10/2010	Litowitz (DDL), Dana	Record Updated
11/10/2010	Litowitz (DDL), Dana	Record Created

ID Number: 1051-0169

BASICS DATA

ID Numbe	er: 1051.	0169	Year Built:	1907	Da	ta Source:	Permit
Number	Extended	Street			Qua	d Type of Ad	dress
607		14th Street			NE	Current	
Name(s)				Type of	f Name)	
Rowhous	se, 607 14th	Street, N.E.		Comm	on		
TaxCode	1 TaxCode2	2 TaxCode3	Туре	Explai	n		
1051/016	9		Square/Lot	Curre	nt		

STATUS/PURPOSE/USE DATA

Resource Type:	Building	Building Status Current: Extant				
Desig. Status:	Historic	Historic Quality:				
Purpose:	Rowhouse	Condition: Good				
Function/Use		Start	Source	Stop	Source	Explain
Residential (Sir	ngle-Family)	1907	Permit			Historic/Current

CONSTRUCTION DATA

Construction Event	Start	Source	Stop	Source	Cost Source			
Orig Construction	1907	Permit			2500 Permit			
Construction Event	Association		Associated Name					
Orig Construction	Architect			Volland, Edward				
Orig Construction	Build	ler		Haislip, J. R.				
Orig Construction	Owne	er		Haislip, J. R.				
Construction Notes:								
One of five rowhouses constructed from the same permit (#3999).								

PEOPLE/EVENTS DATA

Racial Segregation Status:

SETTING/SHAPE/SIZE DATA

Streetscape: Intact Relate to Othr Bldgs: Row (1 of 5) Relate to Street: Face on Setback Line Massing: Row Building/Canted Bay	
Relate to Street: Face on Setback Line	
° ° '	
Footprint: L-Shaped	
Number Stories: 2	
Bays Wide: 2	
Height: Outbuilding Type Contributing Status	
Width: 16	
Depth/Length: 33	
SqFt:	
Volume:	
Lot Width	
Lot Depth/Length: Outbuilding Notes:	
Lot SqFt:	
Acreage:	
Has Driveway:	

STYLE/EXTERIOR DATA

Architectural Style(s)

Queen Anne Italianate

Exterior & Architectural Notes:

October 2010: This two-story, two-bay rowhouse was constructed in 1907 by owner/builder J.R. Haislip. Designed by E. Volland, the building is one of five similar dwellings constructed from the same permit (#3999). The building reflects the Queen Anne and Italianate styles and is composed of a rectangular main block with a two-story, three-sided canted projecting bay on the façade (west elevation) and a two-story ell on the rear (east) elevation. It sits on a solid raised concrete foundation and is constructed of five-course, American-bond brick faced with stretcher-bond brick on the façade (west elevation). The sloping roof is ornamented with overhanging eaves, a molded metal cornice with modillions, and a frieze with checkerboard brick panels. The dwelling is fenestrated with 1/1, double-hung, vinyl-sash windows with concrete lug sills. Two-course brick stringcourses serve as continuous sills on the façade. The single-leaf entry is capped by a one-light transom and all openings on the façade have a rock-faced concrete lintel. Windows on the basement level of the façade contain paired one-light vinyl sliders. A parged brick chimney with a plain cap pierces the roof of the ell. Openings on the rear elevation and ell have two-course segmental arches and windows have concrete lug sills. A two-story wood deck with a square-post wood balustrade is located on the rear of the ell.

Site Notes:

October 2010: This dwelling sits on the east side of the street on a gently sloping lot enclosed with a metal fence. The house has a setback of approximately 15 feet from the public brick sidewalk. The back yard is enclosed with a wood privacy fence.

NOTABLE FEATURES DATA

Feature

EXTERIOR MATERIALS DATA

Roof Component	Material	Color	Treatment	Source	
Wall Component	Material	Color	Treatment	Source	
Structure Component	Material	Feature		Source	
Materials Notes:					

WINDOW/DOOR/INTERIOR DATA

Window Location	Aperture Shape	Туре	Lights	Material	
Door Location	Aperture Shape	Туре	Pamels	Material	
Notable Interior Pla	in(s)		Notable Interior Feature(s)		
Interior Notes:					
PLAN/SURVEY/	DESIGNATION DATA				
Neighborhood:	Capitol Hill		Historic District(s)		

Subdivision: Ward/ANC: **Tuesday, June 25, 2013**

ID_Number: 1051-0169 Page 2

Zoning: Contributing:

Survey(s)

Capitol Hill - Phase 1D

Designation Event(s)

Level(s) of Investigation

Permit Research Reconnaissance Survey

PHOTOS - DIGITIZED

Caption:

Undisplayable Image Format

Path:	C:\Users\CHRS\Documents\CHRS Databases\Capitol Hill Phase 1D - 11 to 15th St\Database\Pictures\Square 1051 - Re-Sized\
File:	607_14th_Street_NE_facade_looking_NE.JPG
Date::	Photog:
Code::	R: Fr

Caption:

Undisplayable Image Format

Path:	Path: C:\Users\CHRS\Documents\CHRS Databases\Capitol Hill Phase 1D - 11 to 15th St\Database\Pictures\Square 1051 - Re-Sized\									
File:	607_14th_St	reet_NE_rear	_lookin	g_W.JI	PG					
Date::		Photog:								
Code::			R:	Fr	1					
РНОТС	OS - B/W OR	NON-DIGIT	ZED							
Photo C	ode	Roll	Frame(s	5)	Date	Photogr	apher	Caption	 	
MISCE		NOTES DAT	A							
Notes:										
PERMI	T DATA									
Permit I	ssue Date	Nun	nber Ty	pe		Remarks				
06/13/19	907	3	999 Bi	uild						_
Permit N	Notes:									
BIBLIC	OGRAPHIC D	ΑΤΑ								
Short Ci	itation				Туре	Date	Remarks			-
Bibliogra	aphic Notes:]

SIGNIFIC	ANCE DATA			
Study Unit		 		
Code	Criteria			

Date	Individual	Action
11/10/2010	Litowitz (DDL), Dana	Record Updated
11/10/2010	Litowitz (DDL), Dana	Record Created

ID Number: 1051-0170

BASICS DATA

ID Numbe	r: 1051-	0170	Year Built:	1907	Data Source:	Permit
Number	Extended	Street			Quad Type of Ad	dress
609		14th Street			NE Current	
Name(s)				Type of	Name	
Rowhous	e, 609 14th	Street, N.E.		Comm	on	
TaxCode1	TaxCode2	2 TaxCode3	Туре	Explair	า	
1051/0170)		Square/Lot	Curre	nt	

STATUS/PURPOSE/USE DATA

Resource Type:	esource Type: Building				nt: Extant				
Desig. Status:	tatus: Historic Qualit				Quality:				
Purpose:	Rowhouse	Condition: Good			Good				
Function/Use		Start	Source	Stop	Source	Explain			
Residential (Sir	ngle-Family)	1907	Permit			Historic/Current			

CONSTRUCTION DATA

Construction Event	Start	Source	Stop	Source	Cost Source
Orig Construction	1907	Permit			2500 Permit
Construction Event	Asso	ciation		Associated	Name
Orig Construction	Arch	itect		Volland, Ed	dward
Orig Construction	Build	ler		Haislip, J.	R.
Orig Construction	Own	er		Haislip, J.	R.
Construction Notes:					
One of five rowhouses co	onstructed from	the same per	mit (#3999).		

PEOPLE/EVENTS DATA

Racial Segregation Status:

SETTING/SHAPE/SIZE DATA

Surroundings: Streetscape:	Urban Intact	Cross Reference N	otes:
Relate to Othr Bldgs:			
Relate to Street:	Face on Setback Line		
Massing:	Row Building/Canted Bay		
Footprint:	L-Shaped		
Number Stories:	2 plus basement		
Bays Wide:	2	L	
Height:		Outbuilding Type	Contributing Status
Width:	16		
Depth/Length: SqFt:	33		
Volume:			
Lot Width			
Lot Depth/Length:		Outbuilding Notes:	
Lot SqFt:			
Acreage:			
Has Driveway:]		

Architectural Style(s)

Queen Anne Italianate

Exterior & Architectural Notes:

October 2010: This two-story, two-bay rowhouse was constructed in 1907 by owner/builder J.R. Haislip. Designed by E. Volland, the building is one of five similar dwellings constructed from the same permit (#3999). The building reflects the Queen Anne and Italianate styles and is composed of a rectangular main block with a two-story, three-sided canted projecting bay on the facade (west elevation) and a two-story ell on the rear (east) elevation. It sits on a solid raised concrete foundation and is constructed of five-course, American-bond brick faced with stretcher-bond brick on the facade (west elevation). The sloping roof is ornamented with overhanging eaves, a molded metal cornice with modillions, and a frieze with checkerboard brick panels. The dwelling is fenestrated with 1/1, double-hung, vinyl-sash windows with concrete lug sills. Two-course brick stringcourses serve as continuous sills on the facade. The single-leaf entry is capped by a one-light transom and all openings on the facade have a rock-faced concrete lintel. Windows on the basement level of the facade contain paired one-light vinyl sliders. Openings on the rear elevation and ell have twocourse segmental arches and windows have concrete lug sills. An exterior-side brick chimney with a plain cap is located on the ell. Single-leaf entries with blind transoms are located on the first and second stories. A two-story wood deck with a solid wood balustrade is located on the rear of the ell.

Site Notes:

7~~:~~

October 2010: This dwelling sits on the east side of the street on a gently sloping lot enclosed with a metal fence. The house has a setback of approximately 15 feet from the public brick sidewalk. The back yard is enclosed with a wood privacy fence.

Ν

NOTABLE FEATU	RES DATA					
Component	Feat	ure				
EXTERIOR MATE	RIALS DATA					
Roof Component	Material	Color	Treatment	Source		
Wall Component	Material	Color	Treatment	Source		
Structure Component	Material	Feature		Source		
Materials Notes:						
WINDOW/DOOR/II	NTERIOR DATA					
Window Location	Aperture Shape	Туре		Lights	Material	
Door Location	Aperture Shape	Туре		Pamels	Material	
Notable Interior Plan(s)		Notable Interior	Feature(s)		
Interior Notes:						
PLAN/SURVEY/DE	ESIGNATION DATA					
Neighborhood: Ca Subdivision: Ward/ANC:	apitol Hill		Historic District	(s)		

Designation Event(a)

∠oning: Contributing:

Survey(s)

Capitol Hill - Phase 1D

Designation Event(s)

Level(s) of Investigation

Permit Research Reconnaissance Survey

PHOTOS - DIGITIZED

C:\Users\CHRS\Documents\CHRS

Photog:

Databases\Capitol Hill Phase 1D - 11 to 15th St\Database\Pictures\Square 1051 - Re-Sized\

609_14th_Street_NE_facade_looking_E.jpg

R:

Fr:

Caption:

Path:

File:

Date:: Code::

Caption:

Undisplayable Image Format

				Undispla	ayable Image Format
Path:	Databases\Capi	Documents\CHRS tol Hill Phase 1D tures\Square 105	11 to 15th		
File:	609_14th_Stree	t_NE_facade_lool	ing_SE.JPG		
Date:: Code::	Ph	otog: R:	Fr:		
Caption	:				
				Undispla	ayable Image Format
Path:	Databases\Capi	Documents\CHRS tol Hill Phase 1D tures\Square 105	11 to 15th		
File:	609_14th_Stree	t_NE_rear_looking	g_W.jpg		
Date:: Code::	Ph	otog: R:	Fr:		
РНОТС	DS - B/W OR NO	ON-DIGITIZED			
Photo C	Code Ro	oll Frame(s	Date	Photographer	Caption
MISCE		TES DATA			
Notes:					
Notes:					
L					
PERMI	IT DATA				
Permit I	ssue Date	Number Ty	De	Remarks	
06/13/19	907	3999 Bi	ild		

Permit Note	es:				
BIBLIOGE	RAPHIC DATA				
Short Citati	on	Туре	Date	Remarks	
Bibliograph	ic Notes:				
SIGNIFIC	ANCE DATA				
Study Unit					
Code	Criteria				

Date	Individual	Action
11/10/2010	Litowitz (DDL), Dana	Record Updated
11/10/2010	Litowitz (DDL), Dana	Record Created

ID Number: 1051-0171

BASICS DATA

ID Numbe	r: 1051-	0171	Year Built:	1907	Dat	a Source:	Permit
Number	Extended	Street			Quad	Type of Ad	dress
611		14th Street			NE	Current	
Name(s)				Туре с	of Name		
Rowhous	e, 611 14th 3	Street, N.E.		Comm	non		
TaxCode1	TaxCode2	TaxCode3	Туре	Expla	in		
1051/0171			Square/Lot	Curre	ent		

STATUS/PURPOSE/USE DATA

Resource Type:	source Type: Building				nt: Extant				
Desig. Status:	sig. Status: Historic				Quality:				
Purpose:	Rowhouse		Co	ndition:					
Function/Use		Start	Source	Stop	Source	Explain			
Residential (Sir	ngle-Family)	1907	Permit			Historic/Current			

CONSTRUCTION DATA

Construction Event	Start	Source	Stop	Source	Cost Source
Orig Construction	1907	Permit			2500 Permit
Construction Event	Asso	ciation		Associated	Name
Orig Construction	Arch	itect		Volland, Ed	dward
Orig Construction	Build	Builder		Haislip, J. R.	
Orig Construction	Own	er		Haislip, J.	R.
Construction Notes:					
One of five rowhouses co	Instructed from	the same per	mit (#3999).		

PEOPLE/EVENTS DATA

Racial Segregation Status:

SETTING/SHAPE/SIZE DATA

Surroundings:	Urban	Cross	Reference Notes:	
Streetscape:	Intact			
Relate to Othr Bldgs:	Row (1 of 5)			
Relate to Street:	Face on Setback Line			
Massing:	Row Building/Canted Bay			
Footprint:	L-Shaped			
Number Stories:	2			
Bays Wide:	2	·		
Height:		Outbuilding Ty	/pe	Contributing Status
Width:	16			
Depth/Length:	33			
SqFt:				
Volume:				
Lot Width				
Lot Depth/Length:		Outbuilding No	otes:	
Lot SqFt:				
Acreage:				
Has Driveway:				

Architectural Style(s)

Queen Anne

Italianate

Exterior & Architectural Notes:

October 2010: This two-story, two-bay rowhouse was constructed in 1907 by owner/builder J.R. Haislip. Designed by E. Volland, the building is one of five similar dwellings constructed from the same permit (#3999). The building reflects the Queen Anne and Italianate styles and is composed of a rectangular main block with a two-story, three-sided canted projecting bay on the façade (west elevation) and a two-story ell on the rear (east) elevation. It sits on a solid raised concrete foundation and is constructed of five-course, American-bond brick faced with stretcher-bond brick on the façade. The sloping roof is ornamented with overhanging eaves, a molded metal cornice with modillions, and a frieze with checkerboard brick panels. The dwelling is fenestrated with 1/1, double-hung, vinyl-sash windows with concrete lug sills. Two-course brick stringcourses serve as continuous sills on the façade. The single-leaf entry is capped by a one-light transom and all openings on the façade have a rock-faced concrete lintel. Windows on the basement level of the façade were not visible. Openings on the rear elevation and ell have two-course segmental arches and windows have concrete lug sills. A single-leaf entry with a blind transom is located on the first story of the ell.

Site Notes:

October 2010: This dwelling sits on the east side of the street on a gently sloping lot enclosed with a metal fence. The house has a setback of approximately 15 feet from the public brick sidewalk. The back yard is enclosed with a wood privacy fence.

NOTABLE FEATURES DATA

Component

Feature

EXTERIOR MATERIALS DATA

Roof Component	Material	Color	Treatment	Source	
Wall Component	Material	Color	Treatment	Source	
Structure Component	Material	Feature		Source	
Materials Notes:					

WINDOW/DOOR/INTERIOR DATA										
Window Location	Aperture Shape	Туре	Lights	Material						
Door Location	Aperture Shape	Туре	Pamels	Material						
Notable Interior Plan(s)			Notable Interior Feature(s)							
Interior Notes:										
PLAN/SURVEY	DESIGNATION DATA									
Neighborhood:	Capitol Hill		Historic District(s)							
Subdivision:										
Ward/ANC:										
Zoning:			Designation Event(s)							
Contributina:										

Survey(s)				Level(s) of Investigation		
Capitol Hill - Phase 1D				Permit Research Reconnaissance Survey		
рното	DS - DIGITIZED					
Caption						
eaption						
				Undisplayable Image Format		
Path:	C:\Users\CHRS\D					
	Databases\Capito St\Database\Pictu					
File:	611_14th_Street_		ng_NE.JPG			
Date:: Code::	Photo	og: R:	Fr:			
		К.	FI.			
Caption	:					
				Undisplayable Image Format		
Path:	C:\Users\CHRS\D	ocumonts\CUPS		Undisplayable image i Unhat		
r ain.	Databases\Capito	I Hill Phase 1D - 1				
File:	St\Database\Pictu 611_14th_Street_					
Date::	Photo		0			
Code::		R:	Fr:			
Caption	:					
				Undisplayable Image Format		
Path:	C:\Users\CHRS\D		14 to 45th			
	Databases\Capito St\Database\Pictu	res\Square 1051	- Re-Sized\			
File:	611_14th_Street_	_	W.JPG			
Date:: Code::	Photo	og: R:	Fr:			
рното	DS - B/W OR NON	I-DIGITIZED				
Photo C	ode Roll	Frame(s)	Date	Photographer Caption		
MISCE	LLANEOUS NOT	ES DATA				
Notes:						
PERMI	T DATA					
	ssue Date	Number Type		Remarks		
06/13/19	907	3999 Buil	d			

Permit Note	es:				
BIBLIOGE	RAPHIC DATA				
Short Citati	on	Туре	Date	Remarks	
Bibliograph	ic Notes:				
SIGNIFIC	ANCE DATA				
Study Unit					
Code	Criteria				

Date	Individual	Action
11/10/2010	Litowitz (DDL), Dana	Record Updated
11/10/2010	Litowitz (DDL), Dana	Record Created

ID Number: 1051-0037

BASICS DATA

ID Numbe	er: 1051-	0037	Year Built:	1897	Da	ta Source:	Permit	
Number	Extended	Street			Qua	d Type of Ad	dress	
613		14th Street			NE	Current		
Name(s)				Туре о	f Name	•		
Single Dwelling, 613 14th Street, N.E.			Comm	on				
TaxCode1	TaxCode2	2 TaxCode3	Туре	Explai	n			
1051/003	7		Square/Lot	Curre	nt			

STATUS/PURPOSE/USE DATA

Resource Type:	Building		Sta	atus Currer	nt: Extant	
Desig. Status:	Historic		Qu	ality:		
Purpose:	Residential		Co	ndition:	Good	
Function/Use		Start	Source	Stop	Source	Explain
Residential (Sir	ngle-Family)	1897	Permit			Historic/Current

CONSTRUCTION DATA

Construction Event	Start	Source	Stop	Source	Cost Source	
Orig Construction	1897	Permit			1750 Permit	
Construction Event	Asso	ciation		Associated	Name	
Moxley, J.T.	Build	ler		Moxley, J.T	•	
Orig Construction	Arch	itect		Moxley		
Orig Construction	Own	er		Moxley, Ro	salier	
Construction Notes:						
One of two buildings con	structed from t	he same perm	it (#0856).			

PEOPLE/EVENTS DATA

Racial Segregation Status:

SETTING/SHAPE/SIZE DATA

Surroundings:	Urban	Cross Reference N	lotes:
Streetscape:	Intact		
Relate to Othr Bldg			
Relate to Street:	Face on Setback Line		
Massing:	Row Bldg (Rect. Bay)		
Footprint:	L-Shaped		
Number Stories:	2 plus basement		
Bays Wide:	2	L	
Height:		Outbuilding Type	Contributing Status
Width:	16		
Depth/Length:	31		
SqFt:			
Volume:			
Lot Width			
Lot Depth/Length:		Outbuilding Notes:	
Lot SqFt:			
Acreage:			
Has Driveway:			

Architectural Style(s)

Queen Anne

Exterior & Architectural Notes:

October 2010: This two-story, two-bay single dwelling was constructed in 1897 by J.T. Moxley for Rosalier Moxley. Designed by Moxley, the building is one of two similar dwellings constructed from the same permit (#0856). The building reflects the Queen Anne and Italianate styles and is composed of a rectangular main block with a two-story, rectangular projecting bay on the façade (west elevation) and a two-story ell on the rear (east) elevation. The brick house sits on a solid raised brick and concrete foundation and is faced with stretcher-bond brick on the façade. The sloping roof is ornamented with a molded metal cornice, brick corbeling, and brick dentils. The dwelling is fenestrated with single and paired 1/1, double-hung, vinyl-sash windows with concrete lug sills and segmental soldier-brick arches with drip molding. Two-course brick stringcourses serve as continuous sills on the façade and a four-course brick stringcourse serves as the water table. The single-leaf entry is capped by a one-light transom and is sheltered by a metal awning. Openings on the basement level of the façade contain paired one-light vinyl sliding windows. The window openings on the rear elevation have concrete lug sills and two-course segmental brick arches. The ell is obscured by a two-story addition on the rear of the ell. The wood-frame addition is clad with aluminum siding and is capped by a shed roof. It is fenestrated with single and paired 6/6, double-hung, vinyl-sash windows and a single-leaf entry. A one-story porch spans the width of the addition. The metal awning is supported by metal posts.

Site Notes:

October 2010: This dwelling sits on the east side of the street on a gently sloping lot enclosed with a metal fence. The house has a setback of approximately 15 feet from the public brick sidewalk. The back yard is enclosed with a wood privacy fence.

NOTABLE FEATURES DATA

Component	Feat	ure				
EXTERIOR MATE	RIALS DATA					
Roof Component	Material	Color	Treatment	Source		
Wall Component	Material	Color	Treatment	Source		
Structure Component	Material	Feature		Source		
Materials Notes:						
WINDOW/DOOR/II	ITERIOR DATA					
Window Location	Aperture Shape	Туре	Lig	phts	Material	
Door Location	Aperture Shape	Туре	Pa	mels	Material	
Notable Interior Plan(6)		Notable Interior Fe	eature(s)		
Interior Notes:						
PLAN/SURVEY/DE	SIGNATION DATA					
Subdivision:	apitol Hill		Historic District(s)			
Ward/ANC: Zoning:			Designation Even	t(s)		

Contributing:

Survey(s)

Capitol Hill - Phase 1D

Designation Event(s)

Level(s) of Investigation

Permit Research Reconnaissance Survey

PHOTOS - DIGITIZED

C:\Users\CHRS\Documents\CHRS

Photog:

Databases\Capitol Hill Phase 1D - 11 to 15th St\Database\Pictures\Square 1051 - Re-Sized\

613_14th_Street_NE_facade_looking_NE.JPG

R:

Fr:

Caption:

Path:

File:

Date::

Code::

Caption:

Undisplayable Image Format

Undisplayable Image Format

Path:	C:\Users\CHRS\Docum Databases\Capitol Hill St\Database\Pictures\S	Phase 1D -	11 to 15th
St\Database	e\Pictures\S	quare 1051	- Re-Sized\
	613_14th_Street_NE_fa	acade_looki	ing_SE.JPG
Date::	Photog:		
Code::		R:	Fr:

Caption:

Undisplayable Image Format

Path: File:	Databases\Capitol Hill Phase 1D - 11 to 15th St\Database\Pictures\Square 1051 - Re-Sized\							
Date::		Photog:						
Code::			R:		Fr:			
РНОТС	DS - B/W OF	R NON-DIG	ITIZEC)				
Photo C	ode	Roll	Fram	e(s)	Date	Photographer	Caption	
MISCE	LLANEOUS	NOTES D	ΑΤΑ					
Notes:								
								_
PERMI	T DATA							
Permit I	ssue Date	١	Number	Туре		Remarks		
11/30/18	397		0856	Build				-

Permit Note	es:				
BIBLIOGE	RAPHIC DATA				
Short Citati	on	Туре	Date	Remarks	
Bibliograph	ic Notes:				
SIGNIFIC	ANCE DATA				
Study Unit					
Code	Criteria				

Date	Individual	Action
11/10/2010	Litowitz (DDL), Dana	Record Updated
11/10/2010	Litowitz (DDL), Dana	Record Created

ID Number: 1051-0038

BASICS DATA

ID Numbe	r: 1051-	0038	Year Built:	1897	Dat	a Source:	Permit
Number	Extended	Street			Quad	Type of Add	dress
615		14th Street			NE	Current	
Name(s)				Type of N	lame		
Single Dv	velling, 615	14th Street, N	.E.	Common)		
TaxCode1	TaxCode2	TaxCode3	Туре	Explain			
1051/0038	}		Square/Lot	Current			

STATUS/PURPOSE/USE DATA

Resource Type:	Building		Sta	atus Currer	nt: Extant	
Desig. Status:	Historic		Qu	ality:		
Purpose:	Residential		Co	ndition:	Good	
Function/Use		Start	Source	Stop	Source	Explain
Residential (Sin	gle-Family)	1897	Permit			Historic/Current

CONSTRUCTION DATA

Construction Event	Start	Source	Stop	Source	Cost Source	
Orig Construction	1897	Permit			856 Permit	
Construction Event	Asso	ciation		Associated	Name	
Orig Construction	Archi	tect		Moxley		
Orig Construction	Build	er		Moxley, J.T	2	
Orig Construction	Owne	er		Moxley, Rosalier		
Construction Notes:						
One of two dwellings cons	structed from t	he same perm	nit (#0856).			

PEOPLE/EVENTS DATA

Racial Segregation Status:

SETTING/SHAPE/SIZE DATA

Surroundings: Streetscape: Relate to Othr Bldgs: Relate to Street:	Urban Intact Attached Face on Setback Line	Cross F	Reference Notes:	
Massing:	Row Bldg (Rect. Bay)			
Footprint:	L-Shaped			
Number Stories:	2			
Bays Wide:	2			
Height:		Outbuilding Typ	e	Contributing Status
Width:	16			
Depth/Length:	31			
SqFt:				
Volume:				
Lot Width				
Lot Depth/Length:		Outbuilding Not	es:	
Lot SqFt:				
Acreage:				
Has Driveway:]			

Architectural Style(s)

Queen Anne Italianate

Exterior & Architectural Notes:

October 2010: This two-story, two-bay single dwelling was constructed in 1897 by J.T. Moxley for Rosalier Moxley. Designed by Moxley, the building is one of two similar dwellings constructed from the same permit (#0856). The building reflects the Queen Anne and Italianate styles and is composed of a rectangular main block with a two-story, rectangular projecting bay on the façade (west elevation) and a two-story ell on the rear (east) elevation. The brick house sits on a solid raised brick and concrete foundation and is faced with stretcher-bond brick on the façade. The sloping roof is ornamented with a molded metal cornice, brick corbeling, and brick dentils. The dwelling is fenestrated with single and paired 1/1, double-hung, vinyl-sash windows with concrete lug sills and segmental soldier-brick arches with drip molding. Two-course brick stringcourses serve as continuous sills on the façade and a four-course brick stringcourse serves as the water table. The single-leaf entry is capped by a one-light transom and is sheltered by a metal awning. Openings on the basement level of the façade have been infilled. The rear elevation has been parged. The window openings on the rear elevation and the ell have concrete lug sills and segmental arches. A single-leaf entry with a onelight transom and segmental arch is located on the first story of the ell. A two-story porch set on a brick pier foundation with a shed roof is located on the rear of the ell. The first story is open and edged with a square-post wood balustrade. The second story is enclosed with paired one-light vinyl sliding windows and vertical-board wood spandrels.

Site Notes:

October 2010: This dwelling sits on the east side of the street on a gently sloping lot enclosed with a metal fence. The house has a setback of approximately 15 feet from the public brick sidewalk. The back yard is paved with concrete and is edged with a metal chain-link fence.

NOTABLE FEATURES DATA

Component

Feature

EXTERIOR MATERIALS DATA

Roof Component	Material	Color	Treatment	Source
Wall Component	Material	Color	Treatment	Source
Structure Component	Material	Feature		Source
Materials Notes:				

WINDOW/DOOR/INTERIOR DATA

Window Location	Aperture Shape	Туре	Lights	Material	
Door Location	Aperture Shape	Туре	Pamels	Material	
Notable Interior Pla	an(s)		Notable Interior Feature(s)		
Interior Notes:					
	DESIGNATION DATA				
Neighborhood:	Capitol Hill		Historic District(s)		

Tuesday, June 25, 2013

Subdivision:

Zoning: Contributing:

Survey(s)

Capitol Hill - Phase 1D

Designation Event(s)

Level(s) of Investigation

Permit Research Reconnaissance Survey

PHOTOS - DIGITIZED

C:\Users\CHRS\Documents\CHRS

Photog:

Databases\Capitol Hill Phase 1D - 11 to 15th St\Database\Pictures\Square 1051 - Re-Sized\ 615_14th_Street_NE_facade_looking_NE.JPG

R:

Fr:

Caption:

Path:

File: Date::

Code:: Caption:

Undisplayable Image Format

				Undisola	ayable Image Format
Path: C:\Users\CHRS\Documents\CHRS Databases\Capitol Hill Phase 1D - 11 to 15th St\Database\Pictures\Square 1051 - Re-Sized\ File: 615_14th_Street_NE_facade_looking_SE.jpg				Undispit	ayable image i ormat
Date::	Photog:	_			
Code::		R: F	ir:		
Caption:					
				Undispla	ayable Image Format
Datab		ments\CHRS I Phase 1D - 11 to Square 1051 - Re			
File: 615_1	4th_Street_NE_	rear_looking_W.j	pg		
Date:: Code::	Photog:	R: F	ir:		
PHOTOS - B/	W OR NON-DI	GITIZED			
Photo Code	Roll	Frame(s)	Date	Photographer	Caption
MISCELLAN		DATA			
Notes:					
PERMIT DAT	A				
Permit Issue Da	ate	Number Type		Remarks	
11/30/1897		0856 Build			
Tuesday, Jur	ne 25, 2013				ID_Number: 1051-0038 Page 3

Permit Notes:					
BIBLIOGRA	PHIC DATA				
Short Citation		Туре	Date	Remarks	
Bibliographic	Notes:				
SIGNIFICAN					
Study Unit					
Code	Criteria				

Date	Individual	Action
11/10/2010	Litowitz (DDL), Dana	Record Updated
11/10/2010	Litowitz (DDL), Dana	Record Created

ID Number: 1051-0039

BASICS DATA

ID Numbe	er: 1051-	0039	Year Built:	1927	Dat	a Source:	Permit
Number	Extended	Street			Quad	Type of Add	dress
617		14th Street			NE	Current	
Name(s)				Туре о	f Name		
Single Dv	velling, 617	14th Street, N	I.E.	Comm	ion		
TaxCode1	TaxCode2	2 TaxCode3	Туре	Explai	in		
1051/0039)		Square/Lot	Curre	nt		

STATUS/PURPOSE/USE DATA

Resource Type:	Building		Sta	atus Currer	nt: Extant	
Desig. Status:	Historic		Qu	ality:		
Purpose:	Rowhouse		Co	ndition:	Good	
Function/Use		Start	Source	Stop	Source	Explain
Residential (Single Content and Content a	ngle-Family)	1927	Permit			Historic/Current

CONSTRUCTION DATA

Construction Event	Start	Source	Stop	Source	Cost Source	
Orig Construction	1927	Observatio	on		5000 Permit	
Construction Event	Asso	ciation		Associated	Name	
Drig Construction	Arch	itect		Brandt, Hai	ry Andrew	
Orig Construction	Build	ler		Sotzsky, Ja	cob	
Orig Construction	Owne	er		Sotzsky, Ja	cob	
Construction Notes:						

PEOPLE/EVENTS DATA

Racial Segregation Status:

SETTING/SHAPE/SIZE DATA

Surroundings:UrbanStreetscape:IntactRelate to Othr Bldgs:AttachedRelate to Street:Face on Setback LineMassing:Row Building/Front Porch	Cross Reference Notes:	
Footprint: L-Shaped		
Number Stories: 2		
Bays Wide: 2		
Height:	Outbuilding Type	Contributing Status
Width: 16		
Depth/Length: 28		
SqFt:		
Volume:		
Lot Width		
Lot Depth/Length:	Outbuilding Notes:	
Lot SqFt:		
Acreage:		
Has Driveway:		

Architectural Style(s)

Classical Revival

Craftsman

Exterior & Architectural Notes:

October 2010: This two-story, two-bay single dwelling was constructed in 1927 by owner/builder Jacob Stozsky (permit #6434). Designed by Harry A. Brandt, the building reflects the Craftsman and Classical Revival styles. Set on a solid concrete foundation, the dwelling is constructed of five-course American-bond brick and is capped by a sloping roof obscured by an asphalt-shingled false mansard. The mansard has flared overhanging eaves with a bracketed cornice. Fenestration consists of single and paired 1/1, double-hung, vinyl-sash windows with concrete lug sills and continuous brick lintels. The single-leaf entry has a narrow one-light transom and is sheltered by a one-story, one-bay porch. Set on a brick pier foundation infilled with pierced concrete blocks, the porch has a flat roof supported by brick posts on brick piers. A molded concrete balustrade edges the porch. The two-story ell on the rear elevation is obscured by a two-story enclosed porch. The wood-frame porch has a shed roof and is clad with vinyl siding. It is fenestrated with 1/1, double-hung, vinyl-sash windows and a single-leaf entry.

Site Notes:

October 2010: This dwelling sits on the east side of the street on a gently sloping lot enclosed with a brick retaining wall with a metal fence. The house has a setback of approximately 15 feet from the public brick sidewalk. The back yard is paved with concrete and is edged with a metal chain-link fence.

NOTABLE FEATURES DATA

EXTERIOR MATERIALS DATA

Roof Component	Material	Color	Treatment	Source	
Wall Component	Material	Color	Treatment	Source	
Structure Component	Material	Feature		Source	

Materials Notes:

WINDOW/DOOR/INTERIOR DATA

Window Location	Aperture Shape	Туре	Lights	Material	
Door Location	Aperture Shape	Туре	Pamels	Material	

Notable Interior Plan(s)

Notable Interior Feature(s)

Interior Notes:

PLAN/SURVEY/DESIGNATION DATA

Neighborhood: Subdivision:	Capitol Hill	Historic District(s)
Ward/ANC:		
Zoning:		Designation Event(s)
Contributing:		

Survey	(s)				Level(s) of Investigation			
Capito	I Hill - Phase	1D			Permit Research Reconnaissance Survey			
PHOT	OS - DIGITIZ	ED.						
Captior	1:							
Path:		Capitol Hill	nents\CHRS Phase 1D - 11 Square 1051 - R		Undispla	ayable Image Format		
File:			acade_looking_					
Date::		Photog:	_ 0-	-				
Code::		r notog.	R:	Fr:				
Captior	1:							
					Undispla	ayable Image Format		
Path:		Capitol Hill	nents\CHRS Phase 1D - 11 Square 1051 - R					
File:	617_14th_S	treet_NE_f	acade_looking_	SE.JPG				
Date::		Photog:						
Code::			R:	Fr:				
Path:	Databases\Capitol Hill Phase 1D - 11 to 15th St\Database\Pictures\Square 1051 - Re-Sized\				Undispla	ayable Image Format		
Date::		Photog:						
Code::			R:	Fr:				
PHOT	OS - B/W OF	R NON-DIC	SITIZED					
Photo (Code	Roll	Frame(s)	Date	Photographer	Caption		
MISCE	ELLANEOUS	NOTES [ΑΤΑ					
Notes:								
PERM	IT DATA							
Permit 02/17/1	Issue Date 927	I	Number Type 6434 Build		Remarks			
Permit	Notes:							

BIBLIOGRAPHIC DATA

Short Citation	١	Туре	Date	Remarks	
Bibliographic	Notes:				
SIGNIFICA	NCE DATA				
a					
Study Unit					

Date	Individual	Action
11/10/2010	Litowitz (DDL), Dana	Record Updated
11/10/2010	Litowitz (DDL), Dana	Record Created

ID Number: 1051-0040

BASICS DATA

ID Number	: 1051	-0040	Year	Built: 1924	Da	ta Source:	Permit	
Number	Extended	Street			Qua	d Type of Add	fress	
619		14th Street			NE	Current		
Name(s)				Туре	of Name	•		
Single Dw	elling, 619	9 14th Street, I	N.E.	Com	mon			
TaxCode1	TaxCode	2 TaxCode3	Туре	Exp	lain			
1051/0040			Square	/Lot Cur	rent			
CTATUS!								
		E/USE DATA	1					
Resource 1		•		-		rent: Extant		
Desig. Stat		toric			uality:			
Purpose:	Res	sidential		C	ondition:	Good		
Function/U	se		Start	Source	Stop	S	Source	Explain
Residentia	al (Single-	Family)	1924	Permit				Historic/Current
CONSTR	UCTION	DATA						
Constructio			tart	Source	Stop	Source)	Cost Source
Orig Cons	truction	1	924	Permit				5000 Permit
Constructio	on Event		Associa	tion		Asso	ciated Na	me
Orig Cons	truction		Archite	ct		Bray		
Orig Cons	truction		Builder			Bray	, Charles	Н.
Orig Cons	truction		Owner			Bray	, Charles	Н.

Construction Notes:

PEOPLE/EVENTS DATA

Racial Segregation Status:

SETTING/SHAPE/SIZE DATA

Surroundings:	Urban	Cross Refere	ence Notes:
Streetscape: Relate to Othr Bldgs:	Intact Attached		
Relate to Street:	Face on Setback Line		
Massing:	Row Building/Front Porch		
Footprint:	L-Shaped		
Number Stories:	2		
Bays Wide:	3	L	
Height:		Outbuilding Type	Contributing Status
Width:	16		
Depth/Length:	48		
SqFt:			
Volume:			
Lot Width			
Lot Depth/Length:		Outbuilding Notes:	
Lot SqFt:			
Acreage:			
Has Driveway:]		

Architectural Style(s)

Classical Revival

Craftsman

Exterior & Architectural Notes:

October 2010: This two-story, three-bay single dwelling was constructed in 1924 by owner/builder Charles H. Bray (permit #10790). The building reflects the Craftsman and Classical Revival styles and is set on a solid concrete foundation. The dwelling is constructed of five-course American-bond brick and is capped by a sloping roof obscured by an asphalt-shingled false mansard. The mansard has flared overhanging eaves with a bracketed cornice. Fenestration consists of 6/1, double-hung, wood-sash windows with concrete lug sills and soldier-brick lintels. The single-leaf entry has soldier-brick lintel and is sheltered by a one-story, one-bay porch. Set on a brick pier foundation infilled with lattice, the porch has a flat roof with a molded wood cornice and modillions. The roof is supported by brick posts on brick piers and is edged with a metal balustrade. The two-story ell on the rear elevation is obscured by a two-story enclosed porch. An exterior-side brick chimney with a plain cap is located on the south side of the ell. The wood-frame porch has a shed roof and is clad with vinyl siding. It is fenestrated with paired and tripled 1/1, double-hung, vinyl-sash windows and a single-leaf entry.

Site Notes:

October 2010: This dwelling sits on the east side of the street on a gently sloping lot edged by a low concrete retaining wall. The house has a setback of approximately 15 feet from the public brick sidewalk. The back yard is paved with concrete and serves as a parking area.

NOTABLE FEATURES DATA

Component

Feature

EXTERIOR MATERIALS DATA

Roof Component	Material	Color	Treatment	Source	
Wall Component	Material	Color	Treatment	Source	
Structure Component	Material	Feature		Source	

Materials Notes:

WINDOW/DOOR/INTERIOR DATA

Window Location	Aperture Shape	Туре	Lights	Material	
Door Location	Aperture Shape	Туре	Pamels	Material	
Notable Interior P	lan(s)		Notable Interior Feature(s)		
Interior Notes:					
PLAN/SURVEY	/DESIGNATION DATA				
Neighborhood:	Capitol Hill		Historic District(s)		
Subdivision:					
Ward/ANC:					
Zoning:			Designation Event(s)		
Contributina:					

Survey(vey(s) Level(s) of Investigation				
Capitol	Capitol Hill - Phase 1D Permit Research				
				Reconnaissance S	ırvey
PHOIC	DS - DIGITIZED				
Caption	:				
				Undispla	ayable Image Format
Path:	C:\Users\CHRS\Do Databases\Capitol		1 to 15th		
	St\Database\Pictu	res\Square 1051 -	Re-Sized\		
File:	619_14th_Street_N		g_E.JPG		
Date:: Code::	Photo	g: R:	Fr:		
		11.	•••		
Caption	:				
					weble Imeric Fermet
				Undispla	ayable Image Format
Path:	C:\Users\CHRS\Do Databases\Capitol		1 to 15th		
	St\Database\Pictu	res\Square 1051 -	Re-Sized\		
File:	619_14th_Street_N		g_NE.JPG		
Date:: Code::	Photo	g: R:	Fr:		
Caption					
Caption					
				Undisnl	ayable Image Format
Deth				Unuispid	ayable image i ormat
Path:	C:\Users\CHRS\Do Databases\Capitol	Hill Phase 1D - 1			
File:	St\Database\Picture 619_14th_Street_N	-			
Date::	Photo	-	W.JFG		
Code::	T Hoto	9. R:	Fr:		
рното	DS - B/W OR NON	-DIGITIZED			
Photo C	ode Roll	Frame(s)	Date	Photographer	Caption
MISCE	LLANEOUS NOT	ES DATA			
Notes:					
PERMI	T DATA				
Permit I	ssue Date	Number Type		Remarks	
06/10/19		10790 Build		Romano	

Permit Note	es:				
BIBLIOGE	RAPHIC DATA				
Short Citati	on	Туре	Date	Remarks	
Bibliograph	ic Notes:				
SIGNIFIC	ANCE DATA				
Study Unit					
Code	Criteria				

Date	Individual	Action
11/10/2010	Litowitz (DDL), Dana	Record Updated
11/10/2010	Litowitz (DDL), Dana	Record Created

ID Number: 1051-0041

BASICS DATA

ID Numbe	r: 1051-	0041	Year Built:	1 896 D	ata Source:	Permit
Number	Extended	Street		Qu	ad Type of Ad	dress
621		14th Street		NE	Current	
Name(s)				Type of Nan	ne	
Rowhous	e, 621 14th	Street, N.E.		Common		
TaxCode1	TaxCode2	2 TaxCode3	Туре	Explain		
1051/0041			Square/Lot	Current		

STATUS/PURPOSE/USE DATA

Resource Type:	Building		Sta	atus Currer	nt: Extant	
Desig. Status:	Historic		Qu	ality:		
Purpose:	Rowhouse		Co	ndition:	Good	
Function/Use		Start	Source	Stop	Source	Explain
Residential (Sin	ngle-Family)	1896	Permit			Historic/Current

CONSTRUCTION DATA

Construction Event	Start	Source	Stop	Source	Cost Source	
Orig Construction	1896	Permit			1500 Permit	
Construction Event	Asso	Association		Associated Name		
Orig Construction	Architect			Moxley, J.T.		
Orig Construction	Builder			Moxley, J.T.		
Orig Construction	Owner			Moxley, Rosalier		
Construction Notes:						
One of three rowhouses of	constructed fro	m the same pe	ermit (#0502).		

PEOPLE/EVENTS DATA

Racial Segregation Status:

SETTING/SHAPE/SIZE DATA

Surroundings:	Urban	(Cross Reference N	lotes:
Streetscape: Relate to Othr Bldgs:	Intact			
Relate to Street:	Face on Setback Line			
Massing:	Row Bldg (Rect. Bay)			
Footprint:	L-Shaped			
Number Stories:	2 plus basement			
Bays Wide:	2	L		
Height:		Outbuildi	ng Type	Contributing Status
Width:	16			
Depth/Length:	31			
SqFt:				
Volume:				
Lot Width				
Lot Depth/Length:		Outbuildi	ng Notes:	
Lot SqFt:				
Acreage:				
Has Driveway:				

Architectural Style(s)

Queen Anne Italianate

Exterior & Architectural Notes:

October 2010: This two-story, two-bay rowhouse was constructed in 1896 by builder/architect J.T. Moxley for Rosalier Moxley. The building is one of three similar rowhouses constructed from the same permit (#0502). It reflects the Queen Anne and Italianate styles and is composed of a rectangular main block with a two-story, rectangular projecting bay on the façade (west elevation) and a two-story ell on the rear (east) elevation. The brick house sits on a solid raised brick and concrete foundation and is faced with stretcher-bond brick on the façade. The sloping roof is ornamented with a molded metal cornice, brick corbeling, and brick dentils. The dwelling is fenestrated with single and paired 1/1, double-hung, vinyl-sash windows with concrete lug sills and segmental soldier-brick arches with drip molding. Two-course brick stringcourses serve as continuous sills on the façade and a four-course brick stringcourse serves as the water table. The single-leaf entry is capped by a one-light transom. Openings on the basement level of the façade contain one-light vinyl awning windows. The rear elevation and ell are obscured from view by a two-story enclosed porch. The wood-frame porch is clad with vinyl siding and is capped by a shed roof. It is fenestrated with paired one-light vinyl sliders and a single-leaf door.

Site Notes:

October 2010: This dwelling sits on the east side of the street on a gently sloping lot edged by a low concrete retaining wall. The house has a setback of approximately 15 feet from the public brick sidewalk. The back yard is enclosed with a wood privacy fence.

NOTABLE FEATURES DATA

Component

Feature

EXTERIOR MATERIALS DATA

Roof Component	Material	Color	Treatment	Source	
Wall Component	Material	Color	Treatment	Source	
Structure Component	Material	Feature		Source	
Materials Notes:					

WINDOW/DOOR/INTERIOR DATA

Window Location	Aperture Shape	Туре	Lights	Material	
Door Location	Aperture Shape	Туре	Pamels	Material	
Notable Interior P	lan(s)		Notable Interior Feature(s)		
Interior Notes:					
PLAN/SURVEY	DESIGNATION DATA				
Neighborhood: Subdivision: Ward/ANC:	Capitol Hill		Historic District(s)		
Zoning:			Designation Event(s)		

Contributing:

Survey(s)

Capitol Hill - Phase 1D

Level(s) of Investigation

Permit Research Reconnaissance Survey

PHOTOS - DIGITIZED

Caption:

Undisplayable Image Format

Path:	C:\Users\CHRS\Documents\CHRS
	Databases\Capitol Hill Phase 1D - 11 to 15th
	St\Database\Pictures\Square 1051 - Re-Sized\
File:	621_14th_Street_NE_facade_looking_NE.JPG
Date::	Photog:

Fr:

Code:: R:

Caption:

Undisplayable Image Format

Path:	C:\Users\CHRS\Documents\CHRS Databases\Capitol Hill Phase 1D - St\Database\Pictures\Square 1051	11 to 15th
File:	621_14th_Street_NE_facade_look	ing_SE.jpg
Date::	Photog:	
Code::	R:	Fr:

Undisplayable Image Format

Path: File:	C:\Users\Cl Databases\ St\Database 621_14th_S	Capitol Hill Pictures\\$	Phase Square 7	1D - 11 1051 - R	e-Sized\			
Date::		Photog:						
Code::			R:		Fr:			
PHOT	OS - B/W OF	R NON-DIG	SITIZED)				
Photo C	Code	Roll	Fram	ie(s)	Date	Photographer	Caption	
MISCE		NOTES E	ΑΤΑ					
Notes:								
PERM	IT DATA							
Permit	Issue Date	r	Number	Туре		Remarks		
10/17/1	896		0502	Build				

Permit Note	es:				
BIBLIOGE	RAPHIC DATA				
Short Citati	on	Туре	Date	Remarks	
Bibliograph	ic Notes:				
SIGNIFIC	ANCE DATA				
Study Unit					
Code	Criteria				

Date	Individual	Action
11/10/2010	Litowitz (DDL), Dana	Record Updated
11/10/2010	Litowitz (DDL), Dana	Record Created

ID Number: 1051-0042

BASICS DATA

ID Numbe	r: 1051-	0042	Year Built:	1 896 Da	ata Source:	Permit
Number	Extended	Street		Qua	ad Type of Add	dress
623		14th Street		NE	Current	
Name(s)				Type of Nam	e	
Rowhous	e, 623 14th	Street, N.E.		Common		
TaxCode1	TaxCode2	2 TaxCode3	Туре	Explain		
1051/0042	2		Square/Lot	Current		

STATUS/PURPOSE/USE DATA

Resource Type:	Building		Sta	atus Currer	nt: Extant	
Desig. Status:	Historic		Qu	ality:		
Purpose:	Rowhouse		Co	ndition:	Good	
Function/Use		Start	Source	Stop	Source	Explain
Residential (Sin	ngle-Family)	1896	Permit			Historic/Current

CONSTRUCTION DATA

Construction Event	Start	Source	Stop	Source	Cost Source	
Orig Construction	1896	Permit			1500 Permit	
Construction Event	Asso	Association		Associated Name		
Orig Construction	Architect			Moxley, J.T.		
Orig Construction	Builder			Moxley, J.T.		
Orig Construction	Owner			Moxley, Rosalier		
Construction Notes:						
One of three rowhouses of	constructed fro	m the same pe	ermit (#0502).		

PEOPLE/EVENTS DATA

Racial Segregation Status:

SETTING/SHAPE/SIZE DATA

Surroundings: Streetscape:	Urban Intact	Cross Reference	Notes:
Relate to Othr Bldgs:			
Relate to Street:	Face on Setback Line		
Massing:	Row Bldg (Rect. Bay)		
Footprint:	L-Shaped		
Number Stories:	2 plus basement		
Bays Wide:	2		
Height:		Outbuilding Type	Contributing Status
Width:	16		
Depth/Length:	31		
SqFt:			
Volume:			
Lot Width			
Lot Depth/Length:		Outbuilding Notes:	
Lot SqFt:			
Acreage:			
Has Driveway:]		

Architectural Style(s)

Queen Anne Italianate

Exterior & Architectural Notes:

October 2010: This two-story, two-bay rowhouse was constructed in 1896 by builder/architect J.T. Moxley for Rosalier Moxley. The building is one of three similar rowhouses constructed from the same permit (#0502). It reflects the Queen Anne and Italianate styles and is composed of a rectangular main block with a two-story, rectangular projecting bay on the façade (west elevation) and a two-story ell on the rear (east) elevation. The brick house sits on a solid raised brick and concrete foundation and is faced with stretcher-bond brick on the façade. The sloping roof is ornamented with a molded metal cornice, brick corbeling, and brick dentils. A molded metal pediment caps the projecting bay. The dwelling is fenestrated with single and paired 1/1, double-hung, wood- and vinyl-sash windows with concrete lug sills and segmental soldier-brick arches with drip molding. Two-course brick stringcourses serve as continuous sills on the façade and a four-course brick stringcourse serves as the water table. The single-leaf entry is capped by a one-light transom and is sheltered by a metal awning. Openings on the basement level of the façade contain one-light wood windows. Openings on the rear elevation and on the ell have segmental brick arches and windows have concrete lug sills. A single-leaf entry with a one-light transom is located on the first story of the ell. A two-story porch on the rear of the ell sits on a brick pier foundation. The first story of the porch is open and the second story is clad with asbestos shingles and is fenestrated with metal jalousie windows. Brick posts support the shed roof of the structure. The first story is edged with a metal balustrade.

Site Notes:

October 2010: This dwelling sits on the east side of the street on a gently sloping lot enclosed by a metal fence. The house has a setback of approximately 15 feet from the public brick sidewalk. The back yard is enclosed with a wood picket fence.

NOTABLE FEATURES DATA

Component

Feature

EXTERIOR MATERIALS DATA

EXTENSION	NIALO DATA					
Roof Component	Material	Color	Treatment	Source		
Wall Component	Material	Color	Treatment	Source		
Structure Component	t Material	Feature		Source		
Materials Notes:						
WINDOW/DOOR/II	NTERIOR DATA					
Window Location	Aperture Shape	Туре	Li	ghts	Material	
Door Location	Aperture Shape	Туре	Pa	amels	Material	
Notable Interior Plan(s)		Notable Interior F	eature(s)		
Interior Notes:						
PLAN/SURVEY/DE	ESIGNATION DATA					
Neighborhood: C Subdivision:	apitol Hill		Historic District(s)		

Ward/ANC:
Zoning:
Contributing

Survey(s)

Capitol Hill - Phase 1D

PHOTOS - DIGITIZED

Caption:

Designation Event(s)

Level(s) of Investigation

Permit Research Reconnaissance Survey

Undisplayable Image Format

Path:	C:\Users\CHRS\Documents\CHRS Databases\Capitol Hill Phase 1D - 11 to 15th St\Database\Pictures\Square 1051 - Re-Sized							
File:	623_14th_Street_NE_facade_looking_SE.JPG							
Date::	Photog:							
Code::	R: Fr:							

Caption:

Undisplayable Image Format

Path: File:	C:\Users\CHRS\Documents\CHRS Databases\Capitol Hill Phase 1D - 11 to 15th St\Database\Pictures\Square 1051 - Re-Sized\ 623_14th_Street_NE_facade_looking_NE_2.JP G
Date::	- Photog:
Code::	R: Fr:

Caption:

Undisplayable Image Format

Path:	Databases\Capitol Hill Phase 1D - 11 to 15th St\Database\Pictures\Square 1051 - Re-Sized\									
File:	File: 623_14th_Street_NE_rear_looking_SW.JPG									
Date::	Photog:									
Code::		R:	Fr:							
РНОТ	DS - B/W OR NON-DI	GITIZED								
Photo C	Code Roll	Frame(s)	Date	Photographer	Caption					
MISCE	LLANEOUS NOTES	DATA								
Notes:										
PERM	Τ ΔΑΤΑ									

10/17/1896 0502 Build Permit Notes:	
BIBLIOGRAPHIC DATA Short Citation Type Date Remarks	
Short Citation Type Date Remarks	
Short Citation Type Date Remarks	
Bibliographic Notes:	
SIGNIFICANCE DATA	
Study Unit	
Code Criteria	

Date	Individual	Action
11/10/2010	Litowitz (DDL), Dana	Record Updated
11/10/2010	Litowitz (DDL), Dana	Record Created

ID Number: 1051-0043

BASICS DATA

ID Numbe	er: 1051-	0043	Year Built:	1896 D	ata Source:	Permit
Number	Extended	Street		Qu	ad Type of Ad	dress
625		14th Street		NE	Current	
Name(s)				Type of Nan	ne	
Rowhous	se, 625 14th	Street, N.E.		Common		
TaxCode1	TaxCode2	2 TaxCode3	Туре	Explain		
1051/0043	3		Square/Lot	Current		

STATUS/PURPOSE/USE DATA

Resource Type: Building			Sta	Status Current: Extant				
Desig. Status:	Historic		Qu	ality:				
Purpose:	Rowhouse		Co	ndition:	Good			
Function/Use		Start	Source	Stop	Source	Explain		
Residential (Sin	gle-Family)	1896	Permit			Historic/Current		

CONSTRUCTION DATA

Construction Event	Start	Source	Stop	Source	Cost Source	
Orig Construction	1896	Permit			1500 Permit	
Construction Event	Asso	ciation		Associated	Name	
Orig Construction	Archi	itect		Moxley, J.T	<u>.</u>	
Orig Construction	Build	ler		Moxley, J.1	<u>.</u>	
Orig Construction	Owne	er		Moxley, Ro	salier	
Construction Notes:						
One of three rowhouses of	constructed fro	m the same pe	ermit (#0502).		

PEOPLE/EVENTS DATA

Racial Segregation Status:

SETTING/SHAPE/SIZE DATA

Surroundings:	Urban	Cross Reference No	ites:
Streetscape:	Intact		
Relate to Othr Bldgs	Row (1 of 3)		
Relate to Street:	Face on Setback Line		
Massing:	Row Bldg (Rect. Bay)		
Footprint:	L-Shaped		
Number Stories:	2 plus basement		
Bays Wide:	3	L	
Height:		Outbuilding Type	Contributing Status
Width:	16		
Depth/Length:	31		
SqFt:			
Volume:			
Lot Width			
Lot Depth/Length:		Outbuilding Notes:	
Lot SqFt:			
Acreage:			
Has Driveway:	7		

Architectural Style(s)

Queen Anne Italianate

Exterior & Architectural Notes:

October 2010: This two-story, two-bay rowhouse was constructed in 1896 by builder/architect J.T. Moxley for Rosalier Moxley. The building is one of three similar rowhouses constructed from the same permit (#0502). It reflects the Queen Anne and Italianate styles and is composed of a rectangular main block with a two-story, rectangular projecting bay on the facade (west elevation) and a two-story ell on the rear (east) elevation. The brick house sits on a solid raised brick and concrete foundation and is faced with stretcher-bond brick on the facade. The sloping roof is ornamented with a molded metal cornice, brick corbeling, and brick dentils. A stepped brick parapet with metal coping edges the projecting bay. The dwelling is fenestrated with single and paired 1/1, double-hung, vinyl-sash windows with concrete lug sills and segmental soldier-brick arches with drip molding. Two-course brick stringcourses serve as continuous sills on the facade and a four-course brick stringcourse serves as the water table. The single-leaf entry is capped by a one-light transom. A single-leaf entry is located in the basement level of the facade. Openings on the rear elevation and on the ell have segmental brick arches and windows have concrete lug sills. A single-leaf entry is located on the second story of the ell. A one-story porch on the rear of the ell sits on a brick pier foundation. Brick posts support the flat roof which is capped by a wood deck with square-post balusters.

Site Notes:

October 2010: This dwelling sits on the east side of the street on a gently sloping lot enclosed by a metal fence. The house has a setback of approximately 15 feet from the public brick sidewalk. The back yard is enclosed with a wood privacy fence.

NOTABLE FEATURES DATA

NOTABLE FEATU	RESDATA					
Component	Feat	ure				
EXTERIOR MATER	RIALS DATA					
Roof Component	Material	Color	Treatment	Source		
Wall Component	Material	Color	Treatment	Source		
Structure Component	Material	Feature		Source		
Materials Notes:						
WINDOW/DOOR/II	NTERIOR DATA					
Window Location	Aperture Shape	Туре	L	ights	Material	
Door Location	Aperture Shape	Туре	F	Pamels	Material	
Notable Interior Plan(s)		Notable Interior	Feature(s)		
Interior Notes:						
PLAN/SURVEY/DE	ESIGNATION DATA					
Neighborhood: Ca Subdivision: Ward/ANC:	apitol Hill		Historic District(s)		

Designation Event(a)

∠oning: Contributing:

Survey(s)

Capitol Hill - Phase 1D

Designation Event(s)

Level(s) of Investigation

Permit Research Reconnaissance Survey

PHOTOS - DIGITIZED

C:\Users\CHRS\Documents\CHRS

Photog:

Databases\Capitol Hill Phase 1D - 11 to 15th St\Database\Pictures\Square 1051 - Re-Sized\

625_14th_Street_NE_facade_looking_NE.JPG

R:

Fr:

Caption:

Path:

File:

Date:: Code::

Caption:

Undisplayable Image Format

Path: File:	C:\Users\CHRS\Documents\CHRS Databases\Capitol Hill Phase 1D - 11 to 15th St\Database\Pictures\Square 1051 - Re-Sized\ 625_14th_Street_NE_facade_looking_SE.JPG	Undisplayable Image Format
Date:: Code::	Photog: R: Fr:	
Caption	:	Undisplayable Image Format
Path: File:	C:\Users\CHRS\Documents\CHRS Databases\Capitol Hill Phase 1D - 11 to 15th St\Database\Pictures\Square 1051 - Re-Sized\ 625_14th_Street_NE_rear_looking_SW.JPG	enalepiayasie intage i entitat
Date:: Code::	Photog: R: Fr:	
Caption		Undisplayable Image Format
Path:	C:\Users\CHRS\Documents\CHRS Databases\Capitol Hill Phase 1D - 11 to 15th St\Database\Pictures\Square 1051 - Re-Sized\	ondisplayable inlage i orniat
File:	625_14th_Street_NE_garage_looking_NW_resi ze.JPG	
Date:: Code::	Photog: R: Fr:	

PHOTOS - B/W OR NON-DIGITIZED

Photo Code	Roll	Fram	e(s)	Date	Photogr	apher	Caption	
MISCELLANEOU	S NOTES	S DATA						
Notes:								
PERMIT DATA								
Permit Issue Date		Number	Туре		Remarks			
10/17/1896		0502	Build					
Permit Notes:								
BIBLIOGRAPHIC	DATA							
Short Citation				Туре	Date	Remarks		
Bibliographic Notes:					 			
SIGNIFICANCE D	ΑΤΑ							
Study Unit								
Code Crite	eria						-	

Date	Individual	Action
11/16/2010	User (GU), Guest	Record Updated
11/10/2010	Litowitz (DDL), Dana	Record Updated
11/10/2010	Litowitz (DDL), Dana	Record Created

ID Number: 1051-0044

BASICS DATA

ID Numbe	er: 105 1	1-0044	Year	Built: 1896	Da	ta Source:	Permit	
Number	Extended	Street			Quad	d Type of Add	dress	
627		14th Street			NE	Current		
Name(s)				Тур	e of Name	•		
Rowhous	se, 627 14th	Street, N.E.		Cor	nmon			
TaxCode	1 TaxCode	2 TaxCode3	в Туре	Exp	plain			
1051/004	4		Square	/Lot Cu	rrent			
STATUS	S/PURPOS	E/USE DAT	A					
Resource	Type: Bui	lding		ç	Status Cur	rent: Extant		
Desig. Sta	atus: His	toric		(Quality:			
Purpose:	Rov	whouse		(Condition:	Good		
Function/	Use		Start	Source	Stop	;	Source	Explain
Resident	ial (Single-	Family)	1896	Permit				Historic/Current
CONSTR	RUCTION	DATA						
Construct	ion Event	S	Start	Source	Stop	Source	е	Cost Source
Orig Con	struction	1	896	Permit				2000 Permit
Construct	ion Event		Associa	ation		Asso	ociated Na	me
Orig Con	struction		Builder			Gott	wals, Dav	id B.

Gottwals, David B.

Orig Construction Construction Notes:

One of three rowhouses constructed from the same permit (#1835).

Owner

PEOPLE/EVENTS DATA

Racial Segregation Status:

Surroundings:	Urban	Cross Reference	Notes:
Streetscape: Relate to Othr Bldgs:	Intact Row (1 of 3)		
Relate to Street:	Face on Setback Line		
Massing:	Row Bldg (Rect. Bay)		
Footprint:	L-Shaped		
Number Stories:	2 plus basement		
Bays Wide:	2		
Height:		Outbuilding Type	Contributing Status
Width:	16		
Depth/Length:	32		
SqFt:			
Volume:			
Lot Width			
Lot Depth/Length:		Outbuilding Notes:	
Lot SqFt:			
Acreage:			
Has Driveway:]		

Italianate Queen Anne

Exterior & Architectural Notes:

October 2010: This two-story, two-bay rowhouse was constructed in 1896 by owner/builder D.B. Gottwals (permit #1835). The building reflects the Queen Anne and Italianate styles and is composed of a rectangular main block with a two-story, rectangular projecting bay on the façade (west elevation) and a two-story ell on the rear (east) elevation. The brick house sits on a solid raised concrete foundation and is faced with stretcher-bond brick on the façade. The sloping roof is ornamented with a molded metal cornice, brick corbeling, and brick dentils. An asphalt-shingled pyramidal roof caps the projecting bay. The dwelling is fenestrated with single and paired 1/1, double-hung, wood-sash windows with concrete lug sills and segmental soldier-brick arches with drip molding. Two-course brick stringcourses serve as continuous sills on the façade and a four-course brick stringcourse serves as the water table. The single-leaf entry is capped by a one-light transom. Basement-level openings hold paired one-light vinyl sliders with jack brick arches. Openings on the rear elevation and on the ell have segmental brick arches. Window openings on the ell hold three-light metal fixed and casement windows with brick rowlock sills. A single-leaf entry with a one-light transom is located on the first story of the ell.

Site Notes:

October 2010: This dwelling sits on the east side of the street on a gently sloping lot. The house has a setback of approximately 15 feet from the public brick sidewalk. The back yard is enclosed with a tall metal chain-link fence.

NOTABLE FEATURES DATA

Component		Feature			
EXTERIOR MATERIA	LS DATA				
Roof Component	Material	Color	Treatment	Source	
Wall Component	Material	Color	Treatment	Source	
Structure Component	Material	Feature		Source	
Materials Notes:					

WINDOW/DOOR/INTERIOR DATA

Window Location	Aperture Shape	Туре	Lights	Material	
Door Location	Aperture Shape	Туре	Pamels	Material	

Notable Interior Plan(s)

Notable Interior Feature(s)

Interior Notes:

PLAN/SURVEY/DESIGNATION DATA

Neighborhood: Subdivision:	Capitol Hill	Historic District(s)
Ward/ANC:		
Zoning:		Designation Event(s)
Contributing:		

Survey(s)				Level(s) of Investiga	tion
Capitol	Hill - Phase 1	D			Permit Research Reconnaissance S	lirvev
РНОТ	OS - DIGITIZ	ED				
Caption	:					
					Undispla	ayable Image Format
Path:		apitol Hill	Phase 1D - 1			
File:			iquare 1051 - acade_lookin			
Date::	•=	Photog:		9169		
Code::		Ū	R:	Fr:		
Caption	:					
					Undispla	ayable Image Format
Path:	C:\Users\CH Databases\C		ents\CHRS Phase 1D - 1	1 to 15th		
- 1.	St\Database	\Pictures\S	quare 1051 -	Re-Sized\		
File:	627_14th_St		acade_lookin	g_NE.JPG		
Date:: Code::		Photog:	R:	Fr:		
Caption	:					
					Undispla	ayable Image Format
Path:	C:\Users\CH	RS\Docum	ents\CHRS			
			Phase 1D - 1 quare 1051 -			
File:			ear_looking_			
Date::		Photog:				
Code::			R:	Fr:		
РНОТ	OS - B/W OR	NON-DIG				
Photo C	Code	Roll	Frame(s)	Date	Photographer	Caption
MISCE	LLANEOUS	NOTES D	ΑΤΑ			
Notes:						
PERM	IT DATA					
	ssue Date	١	lumber Type		Remarks	
06/11/1	896		1835 Build	1		
Permit I	Notes:					

BIBLIOGRAPHIC DATA

Short Citation	Туре	Date	Remarks	
Bibliographic Notes:				
SIGNIFICANCE DATA				
SIGNIFICANCE DATA Study Unit				

Date	Individual	Action
11/10/2010	Litowitz (DDL), Dana	Record Updated
11/10/2010	Litowitz (DDL), Dana	Record Created

ID Number: 1051-0045

BASICS DATA

ID Number:	1051-0	045	Year Built	1896	Da	ta Source:	Permit	
Number Exten	nded	Street			Quad	d Type of Add	lress	
629		14th Street			NE	Current		
Name(s)				Туре	of Name			
Rowhouse, 629	14th S	treet, N.E.		Comr	non			
TaxCode1 Tax	Code2	TaxCode3	Туре	Expla	ain			
1051/0045			Square/Lot	Curr	ent			
STATUS/PUR	POSE/	USE DATA						
Resource Type:	Buildi	ing		St	atus Cur	rent: Extant		
Desig. Status:	Histor	ric		Qı	uality:			
Purpose:	Rowh	ouse		Co	ondition:	Good		
Function/Use			Start	Source	Stop	S	Source	Explain
Residential (Sir	ngle-Fa	mily)	1896	Permit				Historic/Current

CONSTRUCTION DATA

Construction Event	Start	Source	Stop	Source	Cost Source	
Orig Construction	1896	Permit			2000 Permit	
Construction Event	Asso	ciation		Associated	Name	
Orig Construction	Build	er		Gottwals, E	David B.	
Orig Construction	Owne	er		Gottwals, E	David B.	
Construction Notes:						
One of three rowhouses c	onstructed fro	m the same pe	ermit (#1835).		-

PEOPLE/EVENTS DATA

Racial Segregation Status:

Surroundings:	Urban	Cross Reference N	otes:	
Streetscape:	Intact			
Relate to Othr Bldgs	Row (1 of 3)			
Relate to Street:	Face on Setback Line			
Massing:	Row Bldg (Rect. Bay)			
Footprint:	L-Shaped			
Number Stories:	2 plus basement			
Bays Wide:	2			
Height:		Outbuilding Type	Contributing Status	
Width:	16			
Depth/Length:	35			
SqFt:				
Volume:				
Lot Width				
Lot Depth/Length:		Outbuilding Notes:		
Lot SqFt:				
Acreage:				
Has Driveway:]			

Queen Anne Italianate

Exterior & Architectural Notes:

October 2010: This two-story, two-bay rowhouse was constructed in 1896 by owner/builder D.B. Gottwals (permit #1835). The building reflects the Queen Anne and Italianate styles and is composed of a rectangular main block with a two-story, rectangular projecting bay on the façade (west elevation) and a two-story ell on the rear (east) elevation. The brick house sits on a solid raised concrete foundation and is faced with stretcher-bond brick on the façade. The sloping roof is ornamented with a molded metal cornice, brick corbeling, and brick dentils. An asphalt-shingled pyramidal roof caps the projecting bay. The dwelling is fenestrated with single and paired 1/1, double-hung, vinyl-sash windows with concrete lug sills and segmental soldier-brick arches with drip molding. Two-course brick stringcourses serve as continuous sills on the façade and a four-course brick stringcourse serves as the water table. The single-leaf entry is capped by a one-light transom. Basement-level openings hold one-light vinyl windows with jack brick arches. The rear elevation and ell were largely obscured by a large tree. A two-story enclosed porch is located on the rear of the ell. Clad with vinyl siding, the porch is fenestrated with 6/6, double-hung, wood-sash windows and a single-leaf entry.

Site Notes:

October 2010: This dwelling sits on the east side of the street on a gently sloping lot enclosed by a metal fence. The house has a setback of approximately 15 feet from the public brick sidewalk. The back yard is enclosed with a wood privacy fence.

NOTABLE FEATURES DATA

Component	Feature
EXTERIOR MATERIALS DATA	

Roof Component	Material	Color	Treatment	Source	
Wall Component	Material	Color	Treatment	Source	
Structure Component	Material	Feature		Source	

Materials Notes:

WINDOW/DOOR/INTERIOR DATA

Window Location	Aperture Shape	Туре	Lights	Material
Door Location	Aperture Shape	Туре	Pamels	Material

Notable Interior Plan(s)

Notable Interior Feature(s)

Interior Notes:

PLAN/SURVEY/DESIGNATION DATA

Neighborhood: Subdivision:	Capitol Hill	Historic District(s)
Ward/ANC:		
Zoning:		Designation Event(s)
Contributing:		

Survey(s)			Level(s) of Investigation	
Capitol	Hill - Phase 1D			Permit Research Reconnaissance Survey	
рното	OS - DIGITIZED				
Caption					
				Undersleveble Image Formet	
Path:	C:\Users\CHRS\Doo Databases\Capitol	Hill Phase 1D - ⁻		Undisplayable Image Format	
File	St\Database\Picture				
File:	629_14th_Street_N		ng_ne.jpg		
Date:: Code::	Photog	ı: R:	Fr:		
Caption					
				Undisplayable Image Format	
Path:	C:\Users\CHRS\Doc		14 40 454b	Undisplayable image i Unitat	
File:	Databases\Capitol St\Database\Picture 629_14th_Street_N	es\Square 1051	- Re-Sized\		
Date::	Photog	-	0		
Code::	Thorog	R:	Fr:		
Caption					
				Undisplayable Image Format	
Path:	C:\Users\CHRS\Doo	cumonts\CUPS		Undisplayable image Format	
rain.	Databases\Capitol	Hill Phase 1D - ⁻			
File:	St\Database\Picture 629_14th_Street_N	•			
Date::	ze.JPG Photog	r.			
Code::		R:	Fr:		
рното	DS - B/W OR NON-				
Photo C		Frame(s)	Date	Photographer Caption	
MISCE	LLANEOUS NOTE	S DATA			
Notes:					
PERMI	T DATA				
	_				
Permit I	ssue Date	Number Type	9	Remarks	

Permit Notes:				
BIBLIOGRAPHIC DATA				
Short Citation	Туре	Date	Remarks	
Bibliographic Notes:				
SIGNIFICANCE DATA				
Study Unit				
Code Criteria				

Date	Individual	Action	
11/16/2010	User (GU), Guest	Record Updated	
11/10/2010	Litowitz (DDL), Dana	Record Updated	
11/10/2010	Litowitz (DDL), Dana	Record Created	

ID Number: 1051-0046

BASICS DATA

ID Number:	1051-0	046	Year Built	1896	Da	ta Source:	Permit	
Number E	xtended	Street			Qua	d Type of Add	ress	
631		14th Street			NE	Current		
Name(s)				Туре с	of Name)		
Rowhouse,	631 14th S	street, N.E.		Comm	non			
TaxCode1	TaxCode2	TaxCode3	Туре	Expla	in			
1051/0046			Square/Lot	Curre	ent			
STATUS/P	URPOSE/	USE DATA						
Resource Ty	pe: Build	ing		Sta	atus Cu	rrent: Extant		
Desig. Status	s: Histo	ric		Qu	ality:			
Purpose:	Rowh	ouse		Co	ndition:	Good		
Function/Use	e		Start	Source	Stop	S	ource	Explain
Residential	(Single-Fa	mily)	1896	Permit				Historic/Current

CONSTRUCTION DATA

Construction Event	Start	Source	Stop	Source	Cost Source	
Orig Construction	1896	Permit			2000 Permit	
Construction Event	Asso	ciation		Associated	Name	
Orig Construction	Build	er		Gottwals, I	David B.	
Orig Construction	Owne	er	Go		David B.	
Construction Notes:						
One of three rowhouses c	onstructed from	n the same p	ermit (#1835).		

PEOPLE/EVENTS DATA

Racial Segregation Status:

Surroundings:	Urban	Cross Reference N	otes:
Streetscape:	Intact		
Relate to Othr Bldgs:	Row (1 of 3)		
Relate to Street:	Face on Setback Line		
Massing:	Row Bldg (Rect. Bay)		
Footprint:	L-Shaped		
Number Stories:	2 plus basement		
Bays Wide:	2		
Height:		Outbuilding Type	Contributing Status
Width:	16		
Depth/Length:	32		
SqFt:			
Volume:			
Lot Width			
Lot Depth/Length:		Outbuilding Notes:	
Lot SqFt:			
Acreage:			
Has Driveway:]		

Queen Anne Italianate

Exterior & Architectural Notes:

October 2010: This two-story, two-bay rowhouse was constructed in 1896 by owner/builder D.B. Gottwals (permit #1835). Originally constructed as a single-family dwelling, the building reflects the Queen Anne and Italianate styles. It is now used as a multiple dwelling with a basement-level apartment. The house is composed of a rectangular main block with a two-story, rectangular projecting bay on the façade (west elevation) and a two-story ell on the rear (east) elevation. The brick house sits on a solid raised brick and concrete foundation and is faced with stretcher-bond brick on the façade. The sloping roof is ornamented with a molded metal cornice, brick corbeling, and brick dentils. An asphalt-shingled pyramidal roof caps the projecting bay. The dwelling is fenestrated with single and paired 1/1, double-hung, vinyl-sash windows with concrete lug sills and segmental soldier-brick arches with drip molding. Two-course brick stringcourses serve as continuous sills on the façade and a four-course brick stringcourse serves as the water table. The single-leaf entry is capped by a one-light transom. A single-leaf entry is located in the basement level of the bay. Window openings on the rear of the ell. Clad with vinyl siding, the wood-frame porch is capped by a sloping roof. It is fenestrated with a single-leaf entry and 1/1, double-hung, vinyl-sash windows.

Site Notes:

October 2010: This dwelling sits on the east side of the street on a gently sloping lot enclosed by a metal fence. The house has a setback of approximately 15 feet from the public brick sidewalk. The back yard is enclosed with a wood privacy fence.

NOTABLE FEATURES DATA

Component

Feature

EXTERIOR MATERIALS DATA

Roof Component	Material	Color	Treatment	Source
Wall Component	Material	Color	Treatment	Source
Structure Component	Material	Feature		Source
Materials Notes:				

WINDOW/DOOF	WINDOW/DOOR/INTERIOR DATA					
Window Location	Aperture Shape	Туре	Lights	Material		
Door Location	Aperture Shape	Туре	Pamels	Material		
Notable Interior Pla	an(s)		Notable Interior Feature(s)			
Interior Notes:						
PLAN/SURVEY/	DESIGNATION DATA					
Neighborhood:	Capitol Hill		Historic District(s)			
Subdivision: Ward/ANC:						
Zoning:			Designation Event(s)			

Survey(s) Capitol Hill - Phase 1D			Level(s) of Investigation Permit Research Reconnaissance Survey			
РНОТС	OS - DIGITIZED					
Caption	:					
Dath				Undispla	iyable Image F	ormat
Path:	C:\Users\CHRS\Doci Databases\Capitol H St\Database\Pictures	ill Phase 1D - 11 to				
File:	631_14th_Street_NE					
Date:: Code::	Photog:	R: F	r:			
Caption	:	K. I	1.			
				Undispla	yable Image F	ormat
Path:	C:\Users\CHRS\Docu Databases\Capitol H St\Database\Pictures	ill Phase 1D - 11 to s\Square 1051 - Re	-Sized\			
File: Date::	631_14th_Street_NE	_facade_looking_f	NE.JPG			
Code::	Photog:	R: F	ir:			
Caption	:					
				Undianla	wahla Imaga F	o # 200 o 1
Dath				Undispla	yable Image F	ormat
Path: File:	C:\Users\CHRS\Doct Databases\Capitol H St\Database\Pictures 631_14th_Street_NE	ill Phase 1D - 11 to s\Square 1051 - Re	-Sized\			
Date::	Photog:	_real_looking_rra				
Code::		R: F	ir:			
РНОТ	os - B/W or Non-D	IGITIZED				
Photo C	Code Roll	Frame(s)	Date	Photographer	Caption	
MISCE	LLANEOUS NOTES	DATA				
Notes:						
PERM	IT DATA					
Permit I 06/11/1	ssue Date 896	Number Type 1835 Build		Remarks		

Contributing:

Permit Note	es:				
BIBLIOGE	RAPHIC DATA				
Short Citati	on	Туре	Date	Remarks	
Bibliograph	ic Notes:				
SIGNIFIC	ANCE DATA				
Study Unit					
Code	Criteria				

Date	Individual	Action
11/10/2010	Litowitz (DDL), Dana	Record Updated
11/10/2010	Litowitz (DDL), Dana	Record Created

ID Number: 1051-0047

BASICS DATA

ID Numbe	er: 1051-	0047	Year Built:	1900	Dat	a Source:	Permit	
Number	Extended	Street		(Quad	Type of Add	Iress	
633		14th Street		I	NE	Current		
Name(s)				Type of N	ame			
Multiple I	Dwelling, 63	3 14th Street,	N.E.	Common	l			
TaxCode1	TaxCode2	2 TaxCode3	Туре	Explain				
1051/0047	7		Square/Lot	Current				

STATUS/PURPOSE/USE DATA

Resource Type:	Building		Sta	atus Currer	nt: Extant	
Desig. Status:	Historic		Qu	ality:		
Purpose:	Residential		Co	ndition:	Good	
Function/Use		Start	Source	Stop	Source	Explain
Residential (Mu	ulti-Family)	1900	Permit			Historic/Current

CONSTRUCTION DATA

Construction Event	Start	Source	Stop	Source	Cost Source	
Orig Construction	1900	Permit			2779 Permit	
Construction Event	Asso	ciation		Associated	Name	
Orig Construction	Archi	itect		Mindeleff,	Victor O.	
Orig Construction	Build	ler		Johnson, J	John O.	
Orig Construction	Owne	er		Johnson, .	John O.	
Construction Notes:						
One of two dwellings con	structed from t	he same perm	nit (#1304).			

PEOPLE/EVENTS DATA

Racial Segregation Status:

SETTING/SHAPE/SIZE DATA

Surroundings: Streetscape: Relate to Othr Bldgs	Urban Intact Attached		Cross Reference N	lotes:
Relate to Street:	Face on Setback Line			
Massing:	Row Building/Oriel			
Footprint:	L-Shaped			
Number Stories:	2 plus basement			
Bays Wide:	2	L		
Height:		Outbuild	ling Type	Contributing Status
Width:	34			
Depth/Length:	16			
SqFt:				
Volume:				
Lot Width				
Lot Depth/Length:		Outbuild	ling Notes:	
Lot SqFt:				
Acreage:				
Has Driveway:				
		L		

Eclectic

Exterior & Architectural Notes:

October 2010: This two-story, two-bay multiple dwelling was constructed in 1900 by owner/builder John D. Johnson. Designed by Victor Mindeleff, the eclectic building is one of two multiple dwellings constructed from the same permit (#1304). The brick dwelling sits on a solid concrete foundation and is faced with stretcher-bond brick on the façade (west elevation). The sloping roof of the main block is obscured by an asphalt-shingled pent with very wide overhanging eaves with a boxed cornice. The dwelling is fenestrated with 1/1, double-hung, vinyl-sash windows with brick rowlock sills. A two-course brick stringcourse serves as a continuous sill on the first story. The paired opening on the first story has a jack brick arch. The main entry, a single-leaf door, is capped by a two-light transom and a molded lintel cap. A threesided canted oriel with an aluminum siding-clad spandrel is located on the upper story. The basement-level opening has a rock-faced concrete lintel. The rear elevation was largely obscured by a large tree. The two-story two-bay ell on the rear has a shed roof and is fenestrated with paired one-light vinyl sliding windows and a sliding glass door on the first story.

Site Notes:

October 2010: This dwelling sits on the east side of the street on a gently sloping lot enclosed by a metal fence. The house has a setback of approximately 15 feet from the public brick sidewalk. The back yard is enclosed with a wood privacy fence.

NOTABLE FEATURES DATA

Feature

EXTERIOR MATERIALS DATA

Roof Component	Material	Color	Treatment	Source	
Wall Component	Material	Color	Treatment	Source	
Structure Component	Material	Feature		Source	

Materials Notes:

WINDOW/DOOR/INTERIOR DATA

Window Location	Aperture Shape	Туре	Lights	Material	
Door Location	Aperture Shape	Туре	Pamels	Material	

Notable Interior Plan(s)

Notable Interior Feature(s)

Interior Notes:

PLAN/SURVEY/DESIGNATION DATA

Neighborhood: Subdivision: Ward/ANC:	Capitol Hill	Historic District(s)
Zoning: Contributing:		Designation Event(s)
Survey(s)		Level(s) of Investigation

PHOTOS - DIGITIZED

Caption:

Undisplayable Image Format

Path:	Databases	HRS\Docui \Capitol Hil	I Phase	1D - 1					
File:		Street_NE_							
Date::		Photog:							
Code::			R		Fr:				
Caption	:								
Path:	C:\Users\0	:HRS\Docu	ments\C	HRS			Undispla	yable Image F	ormat
	Databases	Capitol Hil	I Phase	1D - 1					
File:	633_14th_	Street_NE_	facade_	lookin	g_NE.	JPG			
Date::		Photog:							
Code::			R		Fr:				
Caption Path:	C:\Users\0	:HRS\Docur			1 to 15	th	Undispla	yable Image F	ormat
	St\Databas	se\Pictures\	Square	1051 -	Re-Siz				
File:	633_14th_	Street_NE_	rear_loc	oking_	W.jpg				
Date::		Photog:			F				
Code::			R		Fr:				
рното	OS - B/W O	R NON-DI	GITIZE	D					
Photo C	Code	Roll	Fran	ne(s)		Date	Photographer	Caption	
MISCE		S NOTES	DATA						
Notes:									
PERMI	IT DATA								
Permit I	ssue Date		Number	Туре			Remarks		
03/21/1	900			Build					
Permit N	Notes:								

BIBLIOGRAPHIC DATA

Short Citation	Туре	Date	Remarks	
Bibliographic Notes:				
SIGNIFICANCE DATA				
OIOINII IOANOL DATA				
Study Unit				

Date	Individual	Action
11/10/2010	Litowitz (DDL), Dana	Record Updated
11/10/2010	Litowitz (DDL), Dana	Record Created

ID Number: 1051-0048

BASICS DATA

ID Numbe	r: 1051-	0048	Year Built:	1900	Dat	a Source:	Permit
Number	Extended	Street		Q	Jac	Type of Add	ress
635		14th Street		Ν	Ξ	Current	
Name(s)				Type of Na	me		
Multiple D	N.E.	Common					
TaxCode1	TaxCode2	2 TaxCode3	Туре	Explain			
1051/0048	}		Square/Lot	Current			

STATUS/PURPOSE/USE DATA

Resource Type:	Building		Sta	atus Currer	nt: Extant	
Desig. Status:	Historic		Qu	ality:		
Purpose:	Residential		Co	ndition:	Good	
Function/Use		Start	Source	Stop	Source	Explain
Residential (Multi-Family)		1900	Permit			Historic/Current

CONSTRUCTION DATA

Construction Event	Start	Source	Stop	Source	Cost Source	
Orig Construction	1900	Permit			2779 Permit	
Construction Event	Asso	ciation		Associated	Name	
Orig Construction	Archi	tect		Mindeleff,	/ictor O.	
Orig Construction	Build	er		Johnson, J	ohn O.	
Orig Construction Owner			Johnson, John O.			
Construction Notes:						
One of two dwellings cons	structed from t	he same perm	it (#1304).			

PEOPLE/EVENTS DATA

Racial Segregation Status:

SETTING/SHAPE/SIZE DATA

Surroundings:	Urban	Cross Reference	Notes:
Streetscape:	Intact		
Relate to Othr Bldgs:			
Relate to Street:	Face on Setback Line		
Massing:	Row Building/Oriel		
Footprint:	L-Shaped		
Number Stories:	2 plus basement		
Bays Wide:	2	L	
Height:		Outbuilding Type	Contributing Status
Width:	34		
Depth/Length:	16		
SqFt:			
Volume:			
Lot Width			
Lot Depth/Length:		Outbuilding Notes:	
Lot SqFt:			
Acreage:			
Has Driveway:			

Eclectic

Exterior & Architectural Notes:

October 2010: This two-story, two-bay multiple dwelling was constructed in 1900 by owner/builder John D. Johnson. Designed by Victor Mindeleff, the eclectic building is one of two multiple dwellings constructed from the same permit (#1304). The brick dwelling sits on a solid concrete foundation and is faced with stretcher-bond brick on the façade (west elevation). The sloping roof of the main block is obscured by an asphalt-shingled pent with very wide overhanging eaves with a boxed cornice. The dwelling is fenestrated with 1/1, double-hung, vinyl-sash windows with brick rowlock sills. A two-course brick stringcourse serves as a continuous sill on the first story. The paired opening on the first story has a jack brick arch. The main entry, a single-leaf door, is capped by a two-light transom and a molded lintel cap. A three-sided canted oriel with an aluminum siding-clad spandrel is located on the upper story. The basement-level opening has a rock-faced concrete lintel. Openings on the rear elevation and on the two-story ell have segmental brick arches. Both stories have a single-leaf entry with a blind transom. A one-story addition is located on the rear of the ell. The wood-frame structure is clad with vinyl siding and has a shed roof. A two-story wood deck is located on the rear of the ell.

Site Notes:

October 2010: This dwelling sits on the east side of the street on a gently sloping lot enclosed by a metal fence. The house has a setback of approximately 15 feet from the public brick sidewalk. The back yard is enclosed with a wood privacy fence.

NOTABLE FEATURES DATA

Feature

EXTERIOR MATERIALS DATA

Roof Component	Material	Color	Treatment	Source	
Wall Component	Material	Color	Treatment	Source	
Structure Component	Material	Feature		Source	

Materials Notes:

WINDOW/DOOR/INTERIOR DATA

Window Location	Aperture Shape	Туре	Lights	Material	
Door Location	Aperture Shape	Туре	Pamels	Material	

Notable Interior Plan(s)

Notable Interior Feature(s)

Interior Notes:

PLAN/SURVEY/DESIGNATION DATA

Neighborhood: Subdivision:	Capitol Hill	Historic District(s)
Ward/ANC:		
Zoning:		Designation Event(s)
Contributing:		

Survey	(s)				Level(s) of Investigation			
Capito	l Hill - Phase	1D			Permit Research Reconnaissance Survey			
PHOT	OS - DIGITI	ZED						
Captior	1:							
Path:			nents\CHRS Phase 1D - 11	to 15th	Undispla	ayable Image Format		
			Square 1051 - R					
File:	635_14th_\$	Street_NE_1	acade_looking	_NE.JPG				
Date::		Photog:						
Code::			R:	Fr:				
Captior	1:							
					Undispla	ayable Image Format		
Path:	Databases	Capitol Hill	nents\CHRS Phase 1D - 11 Square 1051 - R		•	, ,		
File:			acade_looking					
Date::		Photog:	_					
Code::		5	R:	Fr:				
Captior	1:							
Path: File:	Databases St\Databas	Capitol Hill	nents\CHRS Phase 1D - 11 Square 1051 - R rear_looking_S'	e-Sized\	Undispla	ayable Image Format		
Date::		Photog:	- 0-					
Code::			R:	Fr:				
PHOT	os - B/W oi	R NON-DI	GITIZED					
Photo (Code	Roll	Frame(s)	Date	Photographer	Caption		
MISCE		S NOTES I	DATA					
Notes:								
PERM	IT DATA							
Permit 03/21/1	Issue Date 900		Number Type 1304 Build		Remarks			
Permit	Notes:							

BIBLIOGRAPHIC DATA

Short Citation	۱	Туре	Date	Remarks	
Bibliographic	Notes:				
SIGNIFICA	NCE DATA				
a					
Study Unit					

Date	Individual	Action
11/10/2010	Litowitz (DDL), Dana	Record Updated
11/10/2010	Litowitz (DDL), Dana	Record Created

ID Number: 1051-0049

BASICS DATA

ID Number:	1051-004	19	Year	Built: 1897	Da	ta Source:	Permit	
Number Exte	nded St	reet			Qua	d Type of Add	fress	
637	14	th Street			NE	Current		
Name(s)				Туре	of Name)		
Single Dwellin	g, 637 14t	h Street, N	.E.	Com	mon			
TaxCode1 Ta	xCode2	TaxCode3	Туре	Exp	lain			
1051/0049			Square	/Lot Cur	rent			
STATUS/PUF		-						
Resource Type		•		S	tatus Cur	rent: Extant		
Desig. Status:	Historic	;		Q	uality:			
Purpose:	Resider	ntial		С	ondition:	Good		
Function/Use			Start	Source	Stop	5	Source	Explain
Residential (Si	ngle-Fam	ily)	1897	Permit				Historic/Current
CONSTRUCT	ION DAT	A						
Construction Ev		St	art	Source	Stop	Source	;	Cost Source
Orig Construct	tion	18	97	Permit				1500 Permit
Construction Ex	/ent		Associa	ation		Asso	ciated Na	me
Orig Construct	tion		Builder	•		Mox	ey, J.T.	
Orig Construct	tion		Owner			MoxI	ey, Rosal	lier
Construction No	otes:							

One of two dwellings constructed from the same permit (#0537).

PEOPLE/EVENTS DATA

Racial Segregation Status:

Surroundings:	Urban	Cross Reference No	otes:	
Streetscape:	Intact			
Relate to Othr Bldgs:	Attached			
Relate to Street:	Face on Setback Line			
Massing:	Row Bldg (Rect. Bay)			
Footprint:	L-Shaped			
Number Stories:	2 plus basement			
Bays Wide:	2			
Height:		Outbuilding Type	Contributing Status	
Width:	16			
Depth/Length:	31			
SqFt:				
Volume:				
Lot Width				
Lot Depth/Length:		Outbuilding Notes:		
Lot SqFt:				
Acreage:				
Has Driveway:]			

Queen Anne Italianate

Exterior & Architectural Notes:

October 2010: This two-story, two-bay single dwelling was constructed in 1897 by builder/architect J.T. Moxley for Rosalier Moxley. The building is one of two similar dwellings constructed from the same permit (#0537). It reflects the Queen Anne and Italianate styles and is composed of a rectangular main block with a two-story, rectangular projecting bay on the façade (west elevation) and a two-story ell on the rear (east) elevation. The brick house sits on a solid raised brick and concrete foundation and is faced with stretcher-bond brick on the façade. The sloping roof is ornamented with a molded metal cornice, brick corbeling, and brick dentils. The dwelling is fenestrated with single and paired 1/1, doublehung, vinyl-sash windows with concrete lug sills and segmental soldier-brick arches with drip molding. Two-course brick stringcourses serve as continuous sills on the façade and a four-course brick stringcourse serves as the water table. The single-leaf entry is capped by a one-light transom. Basement-level openings hold paired one-light vinyl sliders. Openings on the rear elevation and on the ell have segmental brick arches and windows have concrete lug sills. Singleleaf entries are located on the first and second story of the ell. The first-story opening has a blind transom.

Site Notes:

October 2010: This dwelling sits on the east side of the street on a gently sloping lot. The house has a setback of approximately 15 feet from the public brick sidewalk. The back yard is enclosed with a wood privacy fence.

NOTABLE FEATURES DATA

Component		Feature			
EXTERIOR MATE	RIALS DATA				
Roof Component	Material	Color	Treatment	Source	
Wall Component	Material	Color	Treatment	Source	
Structure Componen	t Material	Feature		Source	
Materials Notes:					
WINDOW/DOOR/I	NTERIOR DATA				
Window Location	Aperture Shape	Туре		Lights	Material
Door Location	Aperture Shape	Туре		Pamels	Material
Notable Interior Plan	(s)		Notable Interio	or Feature(s)	

Interior Notes:

PLAN/SURVEY/DESIGNATION DATA

Neighborhood:	Capitol Hill	Historic District(s)
Subdivision:		
Ward/ANC:		
Zoning:		Designation Event(s)
Contributing:		

Survey	(s)				Level(s) of Investigat	tion
Capito	l Hill - Phase	1D			Permit Research Reconnaissance St	urvey
PHOT	OS - DIGITI	ZED				
Captior	1:					
Path:			nents\CHRS Phase 1D - 11	to 15th	Undispla	ayable Image Format
			Square 1051 - F			
File:	637_14th_9	Street_NE_f	acade_looking	_NE.JPG		
Date::		Photog:	R:	Fr:		
Code::			K.	FI.		
Captior	1:					
					Undispla	ayable Image Format
Path:	Databases	Capitol Hill	nents\CHRS Phase 1D - 11 Square 1051 - F			
File:	637_14th_9	Street_NE_f	acade_looking	_SE.JPG		
Date::		Photog:				
Code::			R:	Fr:		
Captior	1:					
Path: File:	Databases St\Databas	Capitol Hill	nents\CHRS Phase 1D - 11 Square 1051 - F rear_looking_W	Re-Sized\	Undispla	ayable Image Format
Date::		Photog:	- 0-			
Code::			R:	Fr:		
РНОТ	OS - B/W O	R NON-DI	GITIZED			
Photo (Code	Roll	Frame(s)	Date	Photographer	Caption
MISCE	ELLANEOU	S NOTES I	DATA			
Notes:						
PERM	IT DATA					
	Issue Date		Number Type 0537 Build		Remarks	
Permit	Notes:					

BIBLIOGRAPHIC DATA

Short Citation	Туре	Date	Remarks	
Bibliographic Notes:				
SIGNIFICANCE DATA				
SIGNIFICANCE DATA Study Unit				

Date	Individual	Action
11/10/2010	Litowitz (DDL), Dana	Record Updated
11/10/2010	Litowitz (DDL), Dana	Record Created

ID Number: 1051-0050

BASICS DATA

ID Number:	1051-0	050	Year	Built: 1897	Da	ta Source:	Permit	
Number Ext	ended	Street			Qua	d Type of Add	ess	
639		14th Street			NE	Current		
Name(s)				Туре	of Name	9		
Single Dwelli	ng, 639 1	4th Street, N	I.E.	Com	mon			
TaxCode1 Ta	axCode2	TaxCode3	Туре	Exp	lain			
1051/0050			Square	/Lot Cur	rent			
STATUS/PU	RPOSE/	USE DATA						
Resource Typ				S	tatus Cu	rrent: Extant		
Desig. Status:	Histor	ric		Q	uality:			
Purpose:	Resid	ential		С	ondition:	Good		
Function/Use			Start	Source	Stop	s s	ource	Explain
Residential (S	Single-Fa	mily)	1897	Permit				Historic/Current
CONSTRUC		ATA						
Construction E	Event	St	art	Source	Stop	Source		Cost Source
Orig Constru	ction	18	897	Permit				1500 Permit
Construction E	Event		Associa	ation		Assoc	iated Na	me
Orig Constru	ction		Builder	•		Moxie	ey, J.T.	
Orig Constru	ction		Owner			Moxie	ey, Rosal	lier
Construction N	lotes:							

One of two dwellings constructed from the same permit (#0537).

PEOPLE/EVENTS DATA

Racial Segregation Status:

Surroundings:	Urban	Cross Reference No	otes:
Streetscape:	Intact		
Relate to Othr Bldgs:	Attached		
Relate to Street:	Face on Setback Line		
Massing:	Row Bldg (Rect. Bay)		
Footprint:	L-Shaped		
Number Stories:	2 plus basement		
Bays Wide:	2		
Height:		Outbuilding Type	Contributing Status
Width:	16		
Depth/Length:	31		
SqFt:			
Volume:			
Lot Width			
Lot Depth/Length:		Outbuilding Notes:	
Lot SqFt:			
Acreage:			
Has Driveway:			

Queen Anne Italianate

Exterior & Architectural Notes:

October 2010: This two-story, two-bay single dwelling was constructed in 1897 by builder/architect J.T. Moxley for Rosalier Moxley. The building is one of two similar dwellings constructed from the same permit (#0537). It reflects the Queen Anne and Italianate styles and is composed of a rectangular main block with a two-story, rectangular projecting bay on the façade (west elevation) and a two-story ell on the rear (east) elevation. The brick house sits on a solid raised brick and concrete foundation and is faced with stretcher-bond brick on the façade. The sloping roof is ornamented with a molded metal cornice, brick corbeling, and brick dentils. The dwelling is fenestrated with single and paired 1/1, doublehung, wood-sash windows with concrete lug sills and segmental soldier-brick arches with drip molding. Two-course brick stringcourses serve as continuous sills on the façade and a four-course brick stringcourse serves as the water table. The single-leaf entry is capped by a one-light transom. Basement-level openings hold paired one-light vinyl sliders. Openings on the rear elevation and on the ell have segmental brick arches and windows have concrete lug sills. Singleleaf entries are located on the first and second story of the ell. The first-story opening has a one-light transom. A onestory wood deck with a square-post wood balustrade spans the width of the ell.

Site Notes:

October 2010: This dwelling sits on the east side of the street on a gently sloping lot edged by a metal fence. The house has a setback of approximately 15 feet from the public brick sidewalk. The back yard is enclosed with a wood privacy fence.

NOTABLE FEATURES DATA

Component

Feature

EXTERIOR MATERIALS DATA

Roof Component	Material	Color	Treatment	Source	
Wall Component	Material	Color	Treatment	Source	
Structure Component	Material	Feature		Source	
Materials Notes:					

WINDOW/DOOR/INTERIOR DATA

Window Location	Aperture Shape	Туре	Lights	Material	
Door Location	Aperture Shape	Туре	Pamels	Material	
Notable Interior Pla	an(s)		Notable Interior Feature(s)		
Interior Notes:					
PLAN/SURVEY/	DESIGNATION DATA				
Neighborhood:	Capitol Hill		Historic District(s)		
Subdivision: Ward/ANC:					
Zoning: Contributing:			Designation Event(s)		

Survey((s)			Level(s) of Investigati	on
Capito	Hill - Phase 1D			Permit Research	
				Reconnaissance Su	rvey
рнот	OS - DIGITIZED				
Caption					
Caption					
				Undispla	yable Image Format
Path:	C:\Users\CHRS\Do		1 to 15th		
	Databases\Capitol St\Database\Pictur				
File:	639_14th_Street_N	IE_facade_lookin	g_NE.JPG		
Date::	Photog	-	F		
Code::		R:	Fr:		
Caption					
				Undispla	yable Image Format
Path:	C:\Users\CHRS\Do				
	Databases\Capitol St\Database\Pictur				
File:	639_14th_Street_N	-			
Date::	Photog				
Code::		R:	Fr:		
Caption	:				
					vehic here as Format
				Undispla	yable Image Format
Path:	C:\Users\CHRS\Do Databases\Capitol		1 to 15th		
	St\Database\Pictur	es\Square 1051 -	Re-Sized\		
File:	639_14th_Street_N	-	W.jpg		
Date:: Code::	Photog	g: R:	Fr:		
			•••		
РНОТ	OS - B/W OR NON	DIGITIZED			
Photo C	Code Roll	Frame(s)	Date	Photographer	Caption
MISCE	LLANEOUS NOTE	S DATA			
Notes:					
PERM	IT DATA				
Permit	Issue Date	Number Type	1	Remarks	
10/09/1	897	0537 Build	ł		

Permit Note	es:				
BIBLIOGE	RAPHIC DATA				
Short Citati	on	Туре	Date	Remarks	
Bibliograph	ic Notes:				
SIGNIFIC	ANCE DATA				
Study Unit					
Code	Criteria				

Date	Individual	Action
11/10/2010	Litowitz (DDL), Dana	Record Updated
11/10/2010	Litowitz (DDL), Dana	Record Created

ID Number: 1051-0051

BASICS DATA

ID Number:	1051-0051	Year	r Built: 1902	Da	ta Source: Per	mit
Number Exten	ided Street			Qua	d Type of Address	
641	14th Stre	et		NE	Current	
Name(s)			Туре	e of Name	e	
Single Dwelling	I, 641 14th Stree	t, N.E.	Con	nmon		
TaxCode1 Tax	Code2 TaxCod	еЗ Туре	Exp	lain		
1051/0051		Square	e/Lot Cur	rent		_
STATUS/PUR	POSE/USE DA	ТА				
Resource Type:	Building		S	tatus Cu	rrent: Extant	
Desig. Status:	Historic		C	Quality:		
Purpose:	Residential		C	condition:	Good	
Function/Use		Start	Source	Stop	Source	e Explain
Residential (Sir	ngle-Family)	1902	Permit			Historic/Current
CONSTRUCT	ON DATA					
Construction Eve	ent	Start	Source	Stop	Source	Cost Source
Orig Constructi	on	1902	Permit			2300 Permit
Construction Eve	ent	Associ	ation		Associated	d Name
Orig Constructi	on	Archite	ect		Speiden &	& Speiden
Orig Constructi	on	Builde	r		Nevius, B	, L., Sr.
Orig Constructi	on	Owner			Nevius, L	.M.F.
Construction No	tes:					

PEOPLE/EVENTS DATA

Racial Segregation Status:

SETTING/SHAPE/SIZE DATA

Surroundings:	Urban	Cross Reference N	Notes:
Streetscape:	Intact		
Relate to Othr Bldgs			
Relate to Street:	Face on Setback Line		
Massing:	Row Building/Front Porch		
Footprint:	L-Shaped		
Number Stories:	2		
Bays Wide:	3		
Height:		Outbuilding Type	Contributing Status
Width:	16		
Depth/Length:	33		
SqFt:			
Volume:			
Lot Width			
Lot Depth/Length:		Outbuilding Notes:	
Lot SqFt:		_	
Acreage:			
Has Driveway:			

STYLE/EXTERIOR DATA

Architectural Style(s)

Classical Revival

Exterior & Architectural Notes:

October 2010: This two-story, three-bay single dwelling was constructed in 1902 by B.L Nevius, Sr. for L.M.F. Nevius (permit #0449). Designed by Speiden & Speiden, the building reflects the Classical Revival style. It is composed of a rectangular main block with a two-story ell on the rear (east) elevation. The brick house sits on a solid raised brick and concrete foundation and is faced with stretcher-bond brick on the façade. The sloping roof is ornamented with a molded metal cornice, brick dentils, and a molded metal stringcourse. The dwelling is fenestrated with 16/1, double-hung, wood-sash windows with concrete lug sills. All openings have segmental brick arches and second-story arches are ornamented with drip molding and keystones. The single-leaf entry is capped by a one-light transom. The entry is sheltered by a one-story, three-bay porch. Set on a brick pier foundation with lattice, the porch has a shed roof of asphalt supported by square wood posts. A metal balustrade edges the porch. Openings on the rear elevation and on the ell have segmental brick arches and windows hold 2/2, double-hung, wood sash with concrete lug sills. Single-leaf entries with one-light transoms are located on both stories of the ell. A two-story porch spans the width of the ell. The shed roof is supported by square wood posts and both stories are edged by a square-post wood balustrade.

Site Notes:

October 2010: This dwelling sits on the east side of the street on a gently sloping lot edged by a metal fence. The house has a setback of approximately 15 feet from the public brick sidewalk. The back yard is enclosed with a wood privacy fence.

NOTABLE FEATURES DATA

Component

Feature

EXTERIOR MATERIALS DATA

Roof Component	Material	Color	Treatment	Source	
Wall Component	Material	Color	Treatment	Source	
Structure Component	Material	Feature		Source	
Materials Notes:					

WINDOW/DOOR/INTERIOR DATA

Window Location	Aperture Shape	Туре	Lights	Material	
Door Location	Aperture Shape	Туре	Pamels	Material	
Notable Interior Pla	an(s)		Notable Interior Feature(s)		
Interior Notes:					
PLAN/SURVEY/	DESIGNATION DATA				
Neighborhood:	Capitol Hill		Historic District(s)		
Subdivision:					
Ward/ANC: Zoning: Contributing:			Designation Event(s)		

Survey	s)			Level(s) of Investigat	ion
Capitol	Hill - Phase 1D			Permit Research Reconnaissance Su	irvey
PHOT	OS - DIGITIZED				
Caption	:				
				Undispla	yable Image Format
Path: File:	St\Database\Pictur	cuments\CHRS Hill Phase 1D - 11 to res\Square 1051 - Re IE_facade_looking_l	-Sized\		
Date::	Photo	•	_		
Code:: Caption	:	R: F	Fr:		
				Undispla	ayable Image Format
Path:	St\Database\Pictur	Hill Phase 1D - 11 to res\Square 1051 - Re	-Sized\		
File:		IE_facade_looking_	SE.JPG		
Date:: Code::	Photo		Fr:		
Caption	:				
				Undispla	yable Image Format
Path:	St\Database\Pictur	Hill Phase 1D - 11 to res\Square 1051 - Re	-Sized\		
File:	641_14th_Street_N Photo	IE_rear_looking_NW	.JPG		
Date:: Code::	FILOLO	•	Fr:		
PHOT	OS - B/W OR NON	-DIGITIZED			
Photo C	Code Roll	Frame(s)	Date	Photographer	Caption
MISCE	LLANEOUS NOTE	ES DATA			
Notes:					
PERM					
Permit 09/05/1	ssue Date 902	Number Type 0449 Build		Remarks	

Permit Note	es:				
BIBLIOGE	RAPHIC DATA				
Short Citati	on	Туре	Date	Remarks	
Bibliograph	ic Notes:				
SIGNIFIC	ANCE DATA				
Study Unit					
Code	Criteria				

Date	Individual	Action
11/10/2010	Litowitz (DDL), Dana	Record Updated
11/10/2010	Litowitz (DDL), Dana	Record Created

ID Number: 1051-0052

BASICS DATA

ID Number: 1051-0052	Year	Built: 1897	Data	Source: Permit	
Number Extended Street			Quad ⁻	Type of Address	
643 14th Stre	et		NE	Current	
Name(s)		Туре	e of Name		
Single Dwelling, 643 14th Stree	t, N.E.	Com	nmon		
TaxCode1 TaxCode2 TaxCod	еЗ Туре	Exp	lain		
1051/0052	Square	/Lot Cur	rent		
STATUS/PURPOSE/USE DA	тл				
		c	status Curre	net: Extent	
Resource Type: Building Desig. Status: Historic			Quality:		
Purpose: Residential			Condition:	Good	
Function/Use	Start	Source	Stop	Source	Explain
Residential (Single-Family)	1897	Permit	otop		Historic/Current
CONSTRUCTION DATA					
Construction Event	Start	Source	Stop	Source	Cost Source
Orig Construction	1897	Permit			1500 Permit
Construction Event	Associa	ation		Associated Na	ame
Orig Construction	Builder	•		Moxley, J.T.	
Orig Construction	Owner			Moxley, Rosa	

Construction Notes:

One of two dwellings constructed from the same permit (#0346).

PEOPLE/EVENTS DATA

Racial Segregation Status:

Surroundings:	Urban		Cross Reference Notes:	
Streetscape:	Intact			
Relate to Othr Bldgs:	Attached			
Relate to Street:	Face on Setback Line			
Massing:	Row Bldg (Rect. Bay)			
Footprint:	L-Shaped			
Number Stories:	2 plus basement			
Bays Wide:	2			
Height:		Outbuild	ding Type	Contributing Status
Width:	17	Garage	1	Contributing
Depth/Length:	33			
SqFt:				
Volume:				
Lot Width				
Lot Depth/Length:		Outbuild	ding Notes:	
Lot SqFt:		Octobe	r 2010: Constructed ca. 19	925, this one-story, one-bay
Acreage:				capped by a shed roof. The
Has Driveway:		vehicul scrap b		ed with a single-leaf entry and

Queen Anne Italianate

Exterior & Architectural Notes:

October 2010: This two-story, two-bay single dwelling was constructed in 1897 by builder/architect J.T. Moxley for Rosalier Moxley. The building is one of two similar dwellings constructed from the same permit (#0346). It reflects the Queen Anne and Italianate styles and is composed of a rectangular main block with a two-story, rectangular projecting bay on the façade (west elevation) and a two-story ell on the rear (east) elevation. The brick house sits on a solid raised brick and concrete foundation and is faced with stretcher-bond brick on the façade. The sloping roof is ornamented with a molded metal cornice, brick corbeling, and brick dentils. The dwelling is fenestrated with single and paired 1/1, doublehung, vinyl-sash windows with concrete lug sills and segmental soldier-brick arches with drip molding. Two-course brick stringcourses serve as continuous sills on the façade and a four-course brick stringcourse serves as the water table. The single-leaf entry is capped by a one-light transom. Basement-level openings hold one-light wood windows. Openings on the rear elevation and on the ell have segmental brick arches and windows hold 1/1, double-hung, vinyl sash and 2/2, double-hung, wood sash with concrete lug sills. Single-leaf entries are located on both stories of the ell. The first-story opening has a one-light transom. A two-story porch spans the width of the ell. The shed roof is supported by square wood posts and both stories are edged by a square-post wood balustrade.

Site Notes:

October 2010: This dwelling sits on the east side of the street on a gently sloping lot edged by a low concrete retaining wall with a metal fence. The house has a setback of approximately 15 feet from the public brick sidewalk. The back yard is enclosed with a wood privacy fence and contains a garage.

NOTABLE FEATURES DATA

Feature

EXTERIOR MATERIALS DATA

Roof Component	Material	Color	Treatment	Source	
Wall Component	Material	Color	Treatment	Source	
Structure Component	Material	Feature		Source	
Materials Notes:					

WINDOW/DOOR										
Window Location	Aperture Shape	Туре	Lights	Material						
Door Location	Aperture Shape	Туре	Pamels	Material						
Notable Interior Plan(s)			Notable Interior Feature(s)							
Interior Notes:										
PLAN/SURVEY/	DESIGNATION DATA									
Neighborhood:	Capitol Hill		Historic District(s)							
Subdivision:										
Ward/ANC: Zoning:			Designation Event(s)							

Contrib	uting:						
Survey	(s)			Level(s) of Investigation Permit Research Reconnaissance Survey			
Capito	I Hill - Phase 1D						
РНОТ	OS - DIGITIZED						
Captior	1:						
				Undispla	ayable Image Format		
Path:	C:\Users\CHRS\Docu Databases\Capitol Hi St\Database\Pictures	ill Phase 1D - Square 1051	11 to 15th - Re-Sized\				
File:	643_14th_Street_NE	_facade_looki	ing_NE.JPG				
Date:: Code::	Photog:	R:	Fr:				
Captior	1:						
				Undispla	ayable Image Format		
Path:	C:\Users\CHRS\Docu Databases\Capitol Hi St\Database\Pictures	ill Phase 1D -	11 to 15th				
File:	643_14th_Street_NE	-					
Date::	Photog:						
Code::		R:	Fr:				
Captior	1:						
				Undispla	ayable Image Format		
Path:	C:\Users\CHRS\Docu Databases\Capitol Hi St\Database\Pictures	ill Phase 1D -	11 to 15th	-			
File:	643_14th_Street_NE	-					
Date::	Photog:						
Code::		R:	Fr:				
Captior	1:						
Path:	C:\Users\CHRS\Docu	Imente\CHDC		Undispla	ayable Image Format		
r an.	Databases\Capitol Hi St\Database\Pictures	ill Phase 1D -	11 to 15th				
File:	643_14th_Street_NE	-					
Date::	Photog:		_				
Code::		R:	Fr:				
РНОТ	OS - B/W OR NON-D	IGITIZED					
Photo (Frame(s)	Date	Photographer	Caption		

MISCELLANEOUS NOTES DATA

Notes:							
PERMIT DATA							
Permit Issue Date	Number	Туре		Remarks			
09/08/1897	0346	Build					
Permit Notes:							
BIBLIOGRAPHIC DATA							
Short Citation			Туре	Date	Remarks		
Bibliographic Notes:							
SIGNIFICANCE DATA							
Study Unit							
Code Criteria						-	

Date	Individual	Action
11/10/2010	Litowitz (DDL), Dana	Record Updated
11/10/2010	Litowitz (DDL), Dana	Record Created

ID Number: 1051-0053

BASICS DATA

ID Number:	1051	-0053	Year	Built: 1897	Da	ta Source:	Permit	
Number E	Extended	Street			Qua	d Type of Add	dress	
645		14th Street			NE	Current		
Name(s)				Туре	e of Name	9		
Single Dwe	elling, 645	14th Street, N	N.E.	Con	nmon			
TaxCode1	TaxCode	2 TaxCode3	Туре	Exp	olain			
1051/0053			Square	e/Lot Cu	rrent			
STATUS/		E/USE DATA						
Resource T			1		Statua Com	rrent: Extant		
Desig. Statu		0			Quality:			
Purpose:		idential			Condition:	Good		
r arpooe.	Res	luentiai		, c	Jonation.	6000		
Function/Us	se		Start	Source	Stop		Source	Explain
Residential	l (Single-F	amily)	1897	Permit				Historic/Current
CONSTRU		ΔΑΤΑ						
Construction			tart	Source	Stop	Source	9	Cost Source
Orig Const	ruction	18	897	Permit				1500 Permit
Construction	n Event		Associa	ation		Asso	ciated Na	me
Orig Const	ruction		Builde	r		Мох	ley, J.T.	
Orig Const	ruction		Owner			Mox	ley, Rosal	lier
Construction	n Notes							

One of two dwellings constructed from the same permit (#0346).

PEOPLE/EVENTS DATA

Racial Segregation Status:

Surroundings:	Urban	Cross Reference N	lotes:	
Streetscape:	Intact			
Relate to Othr Bldgs	E Attached (1 side)			
Relate to Street:	Face on Setback Line			
Massing:	Row Bldg (Rect. Bay)			
Footprint:	L-Shaped			
Number Stories:	2 plus basement			
Bays Wide:	2			_
Height:		Outbuilding Type	Contributing Status	
Width:	17			_
Depth/Length:	33			
SqFt:				
Volume:				
Lot Width				
Lot Depth/Length:		Outbuilding Notes:		
Lot SqFt:				
Acreage:				
Has Driveway:				

Queen Anne Italianate

Exterior & Architectural Notes:

October 2010: This two-story, two-bay single dwelling was constructed in 1897 by builder/architect J.T. Moxley for Rosalier Moxley. The building is one of two similar dwellings constructed from the same permit (#0346). It reflects the Queen Anne and Italianate styles and is composed of a rectangular main block with a two-story, rectangular projecting bay on the façade (west elevation) and a two-story ell on the rear (east) elevation. The brick house sits on a solid raised brick and concrete foundation and is faced with stretcher-bond brick on the façade. The sloping roof is ornamented with a molded metal cornice, brick corbeling, and brick dentils. The dwelling is fenestrated with single and paired 1/1, double-hung, vinyl-sash windows with concrete lug sills and segmental soldier-brick arches with drip molding. Two-course brick stringcourses serve as continuous sills on the façade and a four-course brick stringcourse serves as the water table. The single-leaf entry is capped by a one-light transom. Basement-level openings hold two-light wood awning windows. Openings on the rear elevation ell have segmental brick arches with concrete lug sills. The ell is obscured by a two-story enclosed porch. The wood-frame porch is clad with Bricktex and is capped by a shed roof. Fenestration includes 1/1, double-hung, vinyl-sash windows and a single-leaf door with a one-light transom.

Site Notes:

October 2010: This dwelling sits on the east side of the street on a gently sloping lot edged by a low concrete retaining wall with a metal fence. The house has a setback of approximately 15 feet from the public brick sidewalk. The back yard is enclosed with a wood privacy fence.

NOTABLE FEATURES DATA

Component

Feature

EXTERIOR MATERIALS DATA

Roof Component	Material	Color	Treatment	Source	
Wall Component	Material	Color	Treatment	Source	
Structure Component	Material	Feature		Source	
Materials Notes:					

WINDOW/DOOR/INTERIOR DATA

Window Location	Aperture Shape	Туре	Lights	Material	
Door Location	Aperture Shape	Туре	Pamels	Material	
Notable Interior Plan(s)			Notable Interior Feature(s)		
Interior Notes:					
PLAN/SURVEY	/DESIGNATION DATA				
Neighborhood:	Capitol Hill		Historic District(s)		
Subdivision: Ward/ANC:					
Zoning:			Designation Event(s)		
Contributing:					

Survey((s)			Level(s) of Investigation
Capitol	Hill - Phase 1D			Permit Research Reconnaissance Survey
РНОТС	OS - DIGITIZED			
Caption	:			
				Undisplayable Image Format
Path: File:	C:\Users\CHRS\Docur Databases\Capitol Hil St\Database\Pictures\ 645_14th_Street_NE_1	l Phase 1D - 11 1 Square 1051 - R	e-Sized\	
Date::	Photog:	-		
Code::		R:	Fr:	
Caption	:			
Path:	C:\Users\CHRS\Docur Databases\Capitol Hil St\Database\Pictures\	I Phase 1D - 11		Undisplayable Image Format
File:	645_14th_Street_NE_f	-		
Date::	Photog:			
Code::		R:	Fr:	
Caption Path: File:	: C:\Users\CHRS\Docur Databases\Capitol Hil St\Database\Pictures\ 645_14th_Street_NE_1	l Phase 1D - 11 1 Square 1051 - R	e-Sized\	Undisplayable Image Format
Date::	Photog:			
Code::		R:	Fr:	
Caption	c			Undisplayable Image Format
Path:	C:\Users\CHRS\Docur Databases\Capitol Hil St\Database\Pictures\	I Phase 1D - 11		
File:	645_14th_Street_NE_	rear_looking_W	.jpg	
Date:: Code::	Photog:	R:	Fr:	
РНОТС	OS - B/W OR NON-DI	GITIZED		
Photo C	Code Roll	Frame(s)	Date	Photographer Caption

MISCELLANEOUS NOTES DATA

					1
Number Type		Remarks			
0346 Build					
4					
	Туре	Date	Remarks		
	0346 Build				

Date	Individual	Action
11/10/2010	Litowitz (DDL), Dana	Record Updated
11/10/2010	Litowitz (DDL), Dana	Record Created